How to search and find information related to rezoning petitions on Accela Citizen Access (ACA), Charlotte Explorer and Rezoning.org

Accela Citizen Access (ACA)

Access ACA via the following link: <u>https://aca3.accela.com/CHARLOTTE/Default.aspx</u> or through links on <u>www.rezoning.org</u> or you can also search via your favorite search engine for "Charlotte Accela"

You do not need to register an account to search and view rezoning petitions just follow the instructions below

CITY of CHARLOTTE

♠Home ♀Search + + New + Return to City of Charlotte >>	
	Announcements * Register for an Account Login
	Help
	Search Q
	Home Land Development Enforcement CMCSI Planning Charlotte Water
	Advanced Search v
	Advanced search ¥
	Sign In
	USER NAME OR E-MAIL: *
	PASSWORD: *
	Forgst Passend
	Sign In
	Next Registered? CREATE AN ACCOUNT
	Welcome to Citizen Access! This ponal allows you to view an Application/Project's Review Status, Due Date, Site Inspections, General Site Info and any Violations associated with the project. From this website you can also submit your plantifications for review or register for Charloste-Mecklenburg Certified Site Inspector (CMCS) certification class.
	REQUIRED SUBMITTAL VERIFICATIONS:
	To submit a Required Submitsal Verification (RSVA) application: 1. Log in to Accela, go to the Land Development tab, and 2. Select Submits New Project 3. Complete the Disclosimer and License' requirements. 4. On the Select B Record Type page either you can either: Saarch for Required Solumital Verification or expand Land Development Applications' and select from the list of application types.
	First time users • Login is NOT required for searching any project/application information. • Registration account is required to submit plans for approval or to register for CMCSI. • If you already have an account, please use your existing login information.
	Contact Us
	for Penning - Historic Dishct, Administrative Amendment, and Rexaning, please contact Plenning Department at 704-336-2205. Ask for a Recording Staff Member (for recordings), Zoning Administrative Amendment Reviewer (for Administrative Amendments), or a Historic District Staff Member (for Historic District assistance).
	For CATS related questions call 704-617-3516.
	For other projects, please contact Land Development Customer Service at 704-336-6692.

If you know the rezoning petition number/record number, you can type it in the search bar on the upper right. The petition number/ Accela record number should look something like RZP-20XX-XXX

Announcements ~	Register for an Account	Login
RZP-20	023-010	Q·
RZP-20	023-010	Q ·

Click "Planning" tab at top of the page and use fields to narrow your search.

Help	uncements Register for an	Account Login
	RZP-2022-010	Q·
Home Land Development Enforcement CMCS Planning Charlotte Water		
Search Project		
Search for Records		
Conduct Project search by using the following:		
1. Project Number		
2. Applicant Name		
3. Tax Parcel Number/ Address		
Date ranges provided are by default. If your search returns no results, change the date range to include your project. Locate search results	sults at the bottom of page.	
To view record details click on the record and go to the record detail screen.		
General Search	General Search	•

Project Number:	Project Type:	Record	0
		Status:	*
Applicant Name:	Start Date: (7) End Date:	0	
	06/27/2019 06/26/2023		

You can search by project number (this is the same as the petition number or record number), by project type (select Rezoning Petition in the drop down), Record Status, Applicant name, by parcel number, address, property owner, etc.

		interference in the second s
Project Number: Project Type: Select	Record Status: Select	Search All Records
Applicant Name: Start Date: () 06/28/2019		
Parcel Number:		
Street No.: Direction: (7) Street	eet Name: ⑦ Street Type: Select ▼	
City: State:	Zip:	

Once you complete the search the results will appear at the bottom of the page. You can select the rezoning/record you are looking for to access additional information.

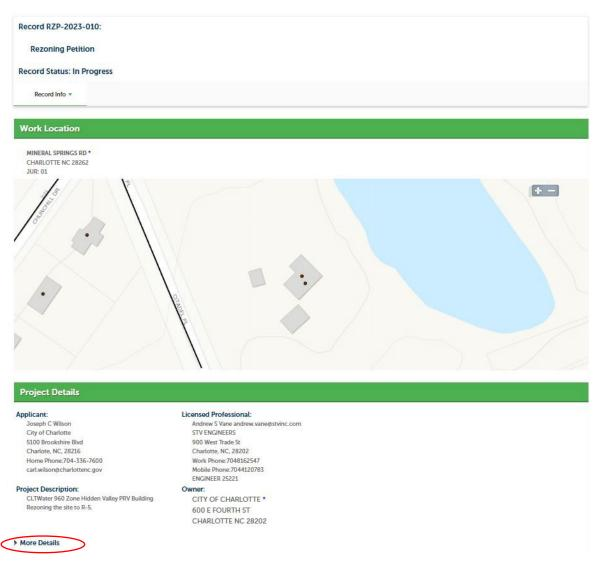


10 Record results matching your search results

Click any of the results below to view more details.

Show	ing 1-10 of 10	Download results						
	OpenDate	Record Number	Applicant Name	Status	Record Type	Action	Created By	Short Notes
	01/30/2023	RZP-2023-019	Charlotte Truck Center, Inc North Graham Street Site Rezoning Request	In Progress	Rezoning Petition		jhcarmichael24	
	01/28/2023	RZP-2023-014	Charlotte Truck Center, Inc Cannon Avenue Site Rezoning Request	In Progress	Rezoning Petition		jhcarmichael24	
	01/28/2023	RZP-2023-015	Tribek Properties Wilkinson Boulevard Site Rezoning Request	In Progress	Rezoning Petition		jhcarmichael24	
	01/28/2023	RZP-2023-016	The Charlotte-Mecklenburg Hospital Authority Baxter Street Site Rezoning Request	In Progress	Rezoning Petition		jhcarmichael24	
	01/28/2023	RZP-2023-017	Liberty Healthcare Properties of North Carolina, LLC - Providence Road West Site Rezoning Request	In Progress	Rezoning Petition		jhcarmichael24	
	01/28/2023	RZP-2023-018	NVR, Inc Ridge Road Site Rezoning Request	In Progress	Rezoning Petition		jhcarmichael24	
	01/27/2023	RZP-2023-012	City Park	In Progress	Rezoning Petition		mlangston	
	01/27/2023	RZP-2023-013	Toll - Choate Circle	In Progress	Rezoning Petition		Keithmacvean	
	01/26/2023	RZP-2023-011	Allen Road Development	In Progress	Rezoning Petition		tmcmannis_dewberry	1
	01/25/2023	RZP-2023-010	CLTWater 960 Zone Hidden Valley PRV Building	In Progress	Rezoning Petition		andrewsvane	

When you click the record number you will be redirected to a page that looks something like this:



Click and expand "More Details" at the bottom to find basic information about the rezoning.

ore Details		
Application Information		
GENERAL INFORMATION		
Site Area:		0.094
Who did you meet with?:		North Planning
Rezoning Presubmittial Date:		09/28/2022
PETITION INFORMATION		
Applicant/Petitioner Name:		City of Charlotte
OWNERSHIP INFORMATION		
Owner(s) Name:		City of Charlotte
Owner(s) Address:		600 E FOURTH ST CHARLOTTE NC 28202
Council District./Representative:		4/Reneé Johnson
ZONING REQ		
Existing Zoning:		R-12MF(CD)
Proposed Zoning:		R-5
Current Use:		NA
Request Type:		Conventional
Overlays:		NA
Additional Vesting Requested (get 2	2 by default):	No
What Place Type does the 2040 Poli site?:	icy Map show for the	Neighborhood 2
Is the proposed development aligner Policy Map recommendation?:	ed with the 2040	Unsure
PLAN ROOM ACKNOWLEDGEMENT		
I acknowledge that I will upload pla documentation, and attachments for submission of my application.:	ans, supporting blowing the	Yes
Application Information Table Parcel Information		
Parcel Number (Do not add hyphen 01501010):04708209 *	between numbers. Ex	-
Block:2		

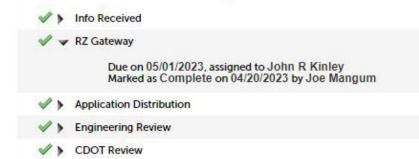
At the top, below the record number/ rezoning petition number click "Record Info" Here you will be able to access additional information such as the status of the rezoning, any related records and attachments.



Click "Processing Status" to see the status of the rezoning. You can click various statuses to view additional details.

Processing Status (Please EXPAND this to view the status of plan review.)

The status only reflects the last review status as dated. Items that have a green checkmark icon are COMPLETED tasks. Items that have an hourglass icon are ACTIVE tasks. All active tasks are currently under review.



Click "Attachments" to view documents related to the rezoning including applicant/owner signature sheets, site plans (if conditional rezoning), staff analysis, zoning committee recommendations, department memos, etc. You can click on the document name to open the document.

Attachments

EPLAN REQUIREMENTS:

. Site plan must be uploaded and saved as a PDF file.

• Do not submit separated PDFs for each sheet of the site plan set. Combine multiple PDF sheets in Acrobat, using the "Smaller file size" setting, which compresses the image more and keeps it legible. Ensure all pages are in order, and rotated properly for viewing on-screen.

For Rezoning Petition Requirements go to www.rezoning.org.

Fees: Make checks payable to the City of Charlotte and deliver to the Planning Department at 600 East Fourth Street, Charlotte, NC 28202 - 8th Floor. You have three (3) days to submit payments for applications submitted electronically

No fees apply to the pre-assessment of an application.

Please DO NOT include any apostrophe (' or ") in your document file name. Click the Save button after you attached the file.

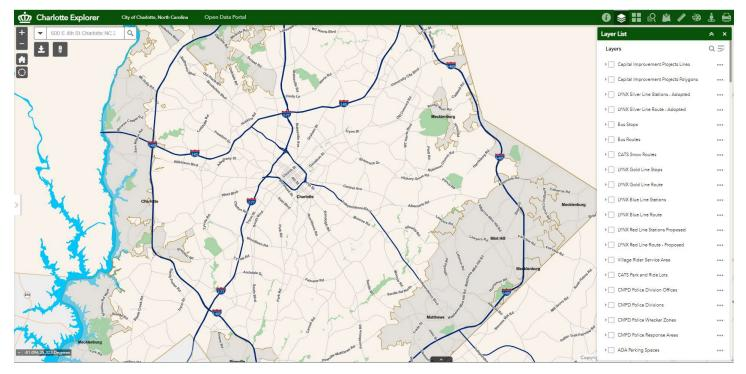
Please Note: Maximum file size allowed is 100 MB. ade;adp;bat;chm;cmd;com;cpl;exe;hta;htm;ins;isp;jar;js;jse;lib;lnk;mde;mht;mhtml;msc;msp;mst;php;pif;pleasenote:html;scr;sct;shb;sys;vb;vbe;vbs;vxd;wsc;wsf;wsh are disallowed file types to upload.

Name	Record ID	Type S					ze	Latest Update	Action
Reconing Survey_Metes_Bounds_CNWate 960 Zone Hidden Valley PRV Building.pf	RZP-2023-010	Rezoning Survey Metes Bounds 1				1.	03 MB	01/26/2023	Actions 🗸
Rezoning Proof of Ownership_CLTWater 960 Zone Hidden Valley PRV Building.pdf	RZP-2023-010	Text Amendment Doc 1.				1	90 MB	01/26/2023	Actions 🗸
Rezoning Signature Sheet_CLTWater 960 Zone Hidden Valley PRV Building.pdf	RZP-2023-010	Rezoning Signature Sheet				17	7.12 KB	01/30/2023	Actions 🗸
2023-010 map.pdf	RZP-2023-010	Rezoning map				1	17 MB	05/04/2023	Actions
Nailing List RZP-2023-010.xlsx	RZP-2023-010	Mailing List				12	2.18 KB	05/10/2023	Actions 🗸
		< P	rev	1	2	Next >			

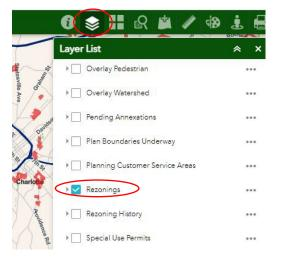
Site plan must be drawn to scale at a maximum size of 24"X 36", and scanned at a resolution of 150 dpi.

Charlotte Explorer

You can view location of rezonings on the City's mapping website Charlotte Explorer <u>www.explore.charlottenc.gov</u>. You can also use a search engine to search "Charlotte Explorer"



At the upper right click "Layer List", then check the box next to "Rezoning"



You can then either manually navigate to the rezoning on the map or use the search bar in the upper left to search for the rezoning petition/ record number. (Please note this example uses legacy petition number, petitions filed for January 2020 will be searched by 20XX-XXX naming convention)



Select the item under "Pending Rezonings" and the map will zoom to the rezoning petition and information related to the rezoning will appear on the left side. Feel free to explore the various layers and base map gallery on Charlotte Explorer there is a wide array of information here beyond just rezonings. You can see, aerials under Base Map Gallery. Zoning, land use proposed, etc. under Planning layers. Light rail, bus routes, bus stops, etc under CATS layers. Traffic signals, bike lanes, location of serious crashes etc. under CDOT layers.

			Pending Rezonings		
Pending Rezonings: 202	3-010		×		
Petition	2023-010		2023-010		
Petitioner	City of Charlotte				
Existing Zoning	R-12MFCD)	\odot			
Requested Zoning	R-5		$\langle \rangle$		
Туре	Non Conditional				
Site Plan Amendment	no			~	
Overlay	none	MI	in a		1
Innovative	NO		neral Springs Rd		
Acres	0.09		Prin		
Petition Acres	0.09		OS A.		
Water	CMUD		10		
Sewer	CMUD				
City Limit	YES				
Zoning Map	71				
ODZ					
Center Corridor Wedge	Wedge				
Service Area	North				
Land Use Staff					
Urban Design					
Rezone Staff		5			
Consistent					
Protest Petition					
Received	January 24, 2023				
Approved					
Status	Pending)	
Hyperlink	More info				
Corrective					

Rezoning.org

Information about rezoning and the rezoning process is available at <u>www.rezoning.org</u> Here you can find the following:

- Overall rezoning schedule (found under "Resources" at top right of page)
- Summary of the rezoning process (found under "For Neighbors" at center of page)
- Links to the City Council and Zoning Committee contact information (found under "Resources" at top right of page)
- City Clerk's website where you can sign up to speak at a public hearing (found by following link "City Council Information" link and clicking "speak at council meeting" under "Quick Links" at top right of page)
- Links to City Council and Zoning Committee agendas (found my clicking respective links under "Resources" at top right of page)
- Link to Planning staff contact information (found under "Ask the Planning Staff" at center of page)
- Link to the Zoning Ordinance (found under "Resources" at top right of page)
- Link to the Unified Development Ordinance (UDO) (found by clicking "Zoning Ordinance" under "Resources")
- Links to current and past rezonings (found under "Petitions by Year" at middle right of page)