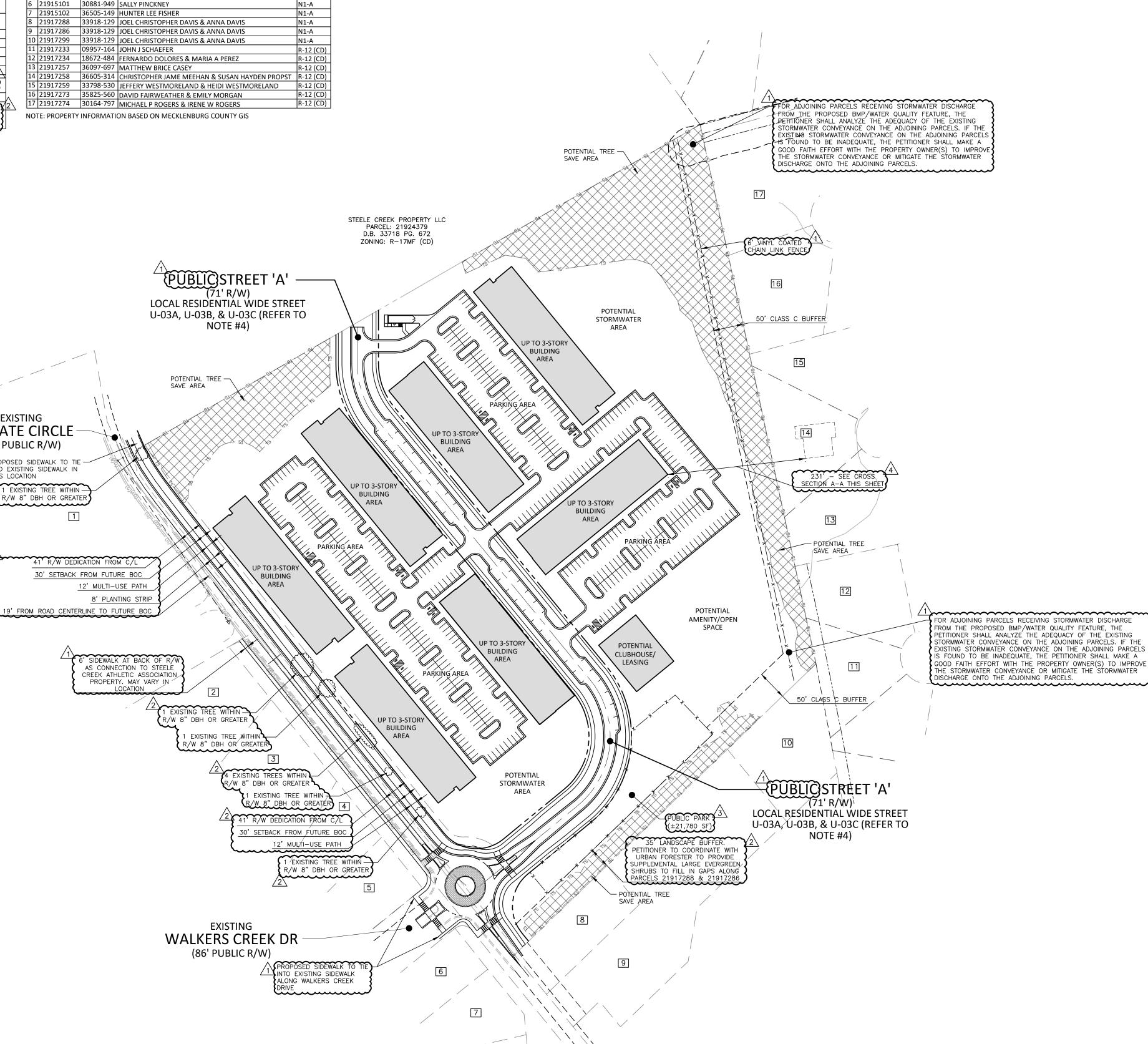


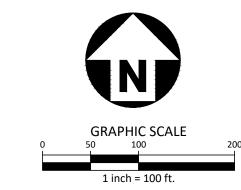
CROSS SECTION A-A FROM EXISTING ADJOINING PROPERTY RESIDENCE

SIT	E DATA	P	DJACEN	IT PRO	PERTY OWNERS
			PARCEL	DEED	OWNER
PREPARED BY:		1	21906107	04438-103	STEELE CREEK ATHLETIC ASSOCIATION INC
MCADAMS		2	21915186	30291-792	HENRY J BELL & NANCY W BELL
2100 SOUTH TRYON STREET, SUITE 400 CHARLOTTE, NC 28203		3	21915187	09890-557	GREG EDGAR MATTHEWS & JEANNE MATTHEWS
		4	21915189	07183-783	JOHNNY E GULLETT & DOROTHY E GULLETT
D:	21917287	5	21915190	31701-403	REAL ESTATE PROPERTIES HOLDING LLC
D.	21917207	6	21915101	30881-949	SALLY PINCKNEY
KISTING ZONING:	R-3	7	21915102	36505-149	HUNTER LEE FISHER
RISTING ZUINING:	h-2	8	21917288	33918-129	JOEL CHRISTOPHER DAVIS & ANNA DAVIS
ROPOSED ZONING:	UR-2(CD)	9	21917286	33918-129	JOEL CHRISTOPHER DAVIS & ANNA DAVIS
OTAL DEVELOPMENT	[UK-2(CD)	1	0 21917299	33918-129	JOEL CHRISTOPHER DAVIS & ANNA DAVIS
REA:	±19.75 AC ^	1	1 21917233	09957-164	JOHN J SCHAEFER
MULTI-FAMILY:	(UP TO 350 UNITS) 1\	1	2 21917234	18672-484	FERNARDO DOLORES & MARIA A PEREZ
LOOR AREA RATIO (NOT TO EXCEED):	(MAXIMUM OF 1.0 ALLOWED) 1	1	3 21917257	36097-697	MATTHEW BRICE CASEY
MAXIMUM BUILDING HEIGHT (3-STORY):	UP TO 50 FEET (WHEN IN COMPLIANCE	1	4 21917258	36605-314	CHRISTOPHER JAME MEEHAN & SUSAN HAYDEN PR
IAXINIONI BOILDING HEIGHT (3 310KT).	WITH 9.406(2)(A) OR REFERENCE NOTE 2 BELOW)	1	5 21917259	33798-530	JEFFERY WESTMORELAND & HEIDI WESTMORELANI
REE SAVE REQUIRED (15% OF SITE):	± 2.96 AC		6 21917273	35825-560	DAVID FAIRWEATHER & EMILY MORGAN
ARKING:	PER ORDINANCE (PETITIONER RESERVES THE 2	_ [1	7 21917274	30164-797	MICHAEL P ROGERS & IRENE W ROGERS
ARRING.	RIGHT TO INCORPORATE DETACHED GARAGES	_	OTF: PROPERT	Y INFORMATI	ION BASED ON MECKLENBURG COUNTY GIS
	WITHIN THE PARKING AREAS OUTLINED ON PLAN)		012.110.211		SIN BASED ON MESKEENBONG COOKIT GIS
	WITHIN THE PARKING AREAS GOTEINED ON FEARING				
OTF:					
SOLID WASTE FOR THE SITE SHALL COM	MPLY WITH CHAPTER 10 OF THE CITY				
CODE					
BUILDING HEIGHT: 40' MEASURED AT TH	HE REQUIRED SETBACK, SIDE, AND REAR				
IN DISTANCE THE PORTION OF THE BUIL	HEIGHT IS ALLOWED FOR EVERY 2 FEET LDING IS FROM THE REQUIRED SETBACK,				
	ALONG ALL BOUNDARY(S) ADJACENT TO A				
SINGLE FAMILY ZONING DISTRICT.	` ,				
PETITIONER RESERVES THE RIGHT TO INCORPORATE ON—STREET PARKING ALONG STREETS A AS NECESSARY, ALL POTENTIAL SPACES MAY NOT BE DEPICTED ON					
REZONING PLAN.	TIAL STACES MAT NOT DE DEPICIED UN				
PETITIONER RESERVES THE RIGHT TO PROVIDE A REDUCED R/W WIDTH OF 51'					
FOR STREETS A WITH PEDESTRIAN FASEMENTS PER U-03A, Ú-03B, AND U-03C.					

N1-A

N1-A





PRELIMINARY DRAWING - NOT RELEASED FOR CONSTRUCTION



The John R. McAdams Company, Inc. 2100 South Tryon Street Suite 400 Charlotte, NC 28203

phone 704. 527. 0800 fax 919. 361. 2269

www.mcadamsco.com

license number: C-0293, C-187

CLIENT

MR. CORY BACHSTEIN TOLL BROTHERS APARTMENT LIVING 900 PERIMETER PARK DRIVE, SUITE B3 MORRISVILLE, NORTH CAROLINA 27560

Toll Brothers APARTMENT LIVING

0

REVISIONS

NO. DATE

1 07. 17. 2023 PER CITY COMMENTS 2 08. 24. 2023 PER CITY COMMENTS

3 09. 21. 2023 PER CITY COMMENTS 4 01. 11. 2024 PER CITY COMMENTS

PLAN INFORMATION

PROJECT NO. TLA-22002 TLA-22002-RZ1 FILENAME CHECKED BY DRAWN BY

SHEET

SCALE

DATE

REZONING PLAN

04. 21. 2023

RZ.01



Toll Brothers Apartment Living Planning Development Standards (01/10/2024)4 (Rezoning Petition 2023-013)

PSite Development Data: CITY COUNCIL

--Acreage: RZP-2023-013 ± 19.75 acres 219-172-87

--Tax Parcel #: --Existing Connect: 01/16/202843

--Proposed Zoning: UR-2(CD)
--Existing Uses: Commercial

--Proposed Uses: Up to 350 multi-family residential dwelling units,

as allowed by right and under prescribed conditions in the UR-2 zoning district together with accessory uses as more specifically restricted below in

Section 2.

--Maximum FAR: A maximum FAR of 1.0 is allowed.

--Maximum Building Height: The maximum allowed building height will be limited to 50 feet (Yards will be increased as

required by the Ordinance for building heights over 40 feet). Building height will be measured as required by the Ordinance.

\ -- Parking Including Bicycle Parking: As required by the Ordinance, and with the

As required by the Ordinance, and with the following additional standards for parking spaces constructed on the Site: (i) 10% of the parking spaces will be Electrical Vehicle (EV) Capable; and (ii) 1% of the parking spaces will have EV Charging Stations Installed (EVSE-Installed).

 $\frac{EV-Capable:}{EV-Capable:}$ Reservation of space in the electrical room for a panel to serve the future EV chargers and continuous raceway from the reserved panel space to the future EV parking space.

EVSE-Installed: EV charging stations capable of providing a minimum of 32amp 7.2

1. General Provisions:

- **a. Site Location**. These Development Standards, the Technical Data Sheet, Schematic Site Plan, and other graphics set forth on attached Sheets form this rezoning plan (collectively referred to as the "Rezoning Plan") associated with the Rezoning Petition filed by Toll Brothers Apartment Living (the "Petitioner") to accommodate the development of a residential community on an approximately 19.75-acre site located on east side north of Choate Circle and the north of Walkers Creek Drive (the "Site").
- **b. Zoning Districts/Ordinance**. Development of the Site will be governed by the Rezoning Plan as well as the applicable provisions of the City of Charlotte Zoning Ordinance (the "Ordinance"). Unless the Rezoning Plan establishes more stringent standards, the regulations established under the Ordinance for the UR-2 zoning classification for the portion of the Site so designated on the Rezoning Plan shall govern all development taking place on the Site.
- c. Graphics and Alterations. The schematic depictions of the uses, parking areas, sidewalks, structures and buildings, building elevations, driveways, streets, and other development matters and site elements (collectively the "Development/Site Elements") set forth on the Rezoning Plan should be reviewed in conjunction with the provisions of these Development Standards. The layout, locations, sizes, and formulations of the Development/Site Elements depicted on the Rezoning Plan are graphic representations of the Development/Site elements proposed. Changes to the Rezoning Plan not anticipated by the Rezoning Plan will be reviewed and approved as allowed by Section 6.207 of the Ordinance.

Since the project has not undergone the design development and construction phases, it is intended that this Rezoning Plan provide for flexibility in allowing some alterations or modifications from the graphic representations of the Development/Site Elements. Therefore, there may be instances where minor modifications will be allowed without requiring the Administrative Amendment Process per Section 6.207 of the Ordinance. These instances would include changes to graphics if they are:

(i) minor and don't materially change the overall design intent generally depicted on the Rezoning Plan.

The Planning Director will determine if such minor modifications are allowed per this amended process, and if it is determined that the alteration does not meet the criteria described above, the Petitioner shall then follow the Administrative Amendment Process per Section 6.207 of the Ordinance; in each instance, however, subject to the Petitioner's appeal rights set forth in the Ordinance.

d. Number of Buildings Principal. Notwithstanding the number of buildings or lots shown on the Rezoning Plan, the number of buildings constructed on the Site is not limited by this graphic illustration of buildings indicated on the Rezoning Plan.

2. Permitted Uses & Development Area Limitation:

a. The Site may be developed with up to three hundred and fifty (350) multi-family residential dwelling units, together with accessory uses as allowed in the UR-2 zoning district.

b. Detached garages may be incorporated within the parking areas illustrated on the Rezoning Plan.

c. Diversity Housing Price Point/Workforce Housing: The Petitioner shall voluntarily provide a workforce housing program to ensure that some residential units are reasonably priced for persons earning less than area median income (as determined by HUD). The Petitioner shall ensure that no fewer than 10 units of the total number of units developed on the Site, for a period of not less than 15 years, shall maintain monthly rents as follows: (i) no less than five (5) will be income restricted for households earning 80% of less of the area median income; and (ii) no less than five (5) of the units will be income restricted for households earning 120% of less of area median income. The proposed rent limits are to be calculated using MTSP (Multi-family Tax Subsidy Projects) rent limits ((AMI x 80% or 120%) / 12 months x 30% Max % Income-to-housing).

3. Access, and Transportation Improvements:

a. Access to the Site will be from Choate Circle as generally depicted on the Rezoning Plan.

b. The Petitioner will construct a four-leg roundabout at the intersection of Choate Cr. and Walker Creek Dr. with the Site's access to Choate Cr. as generally depicted on the Rezoning Plan.

c. The location of the proposed curb and gutter along Choate Cr. will be installed a minimum of 19 feet from the existing roadway centerline per the approved streets map. The final location of the curb and gutter may be adjusted and will be determined by CDOT and the Petitioner during the land development approval process for the Site.

- d. The Petitioner will provide an eight (8) foot planting strip and a 12-foot muti-use path (MUP) along the Site's frontage along Choate Circle.
- e. An eight (8) foot planting strip and an eight (8) foot sidewalk will be provided along the internal public street as generally depicted on the Rezoning Plan.
- f. The Petitioner will also construct a six (6) foot sidewalk with an eight (8) foot planting strip on the western side of Choate Circle between Walker Creek Dr. and the southeast property line of the Steele Creek Athletic Association parcel on Choate Cr. (13530 Choate Cr.) as generally depicted on Rezoning Plan.
- g. The Petitioner will construct a network required public street as generally depicted on the Rezoning Plan. The proposed network required public street will be built to meet cross-section standards for a local residential wide street as generally depicted on the Rezoning Plan.
- h. The Petitioner shall dedicate forty-one (41) feet of right-of-way as measured from the existing centerline of Choate Circle as generally depicted on the Rezoning Plan. This additional right-of-way will be dedicated and conveyed prior to the issuance for the final certificate of occupancy.
- i. All transportation improvements shall be constructed and approved prior to the release of the first certificate of occupancy for the Site. The petitioner may phase transportation improvements if said improvements and phasing are explicitly described in site plan notes or agreed to during the land development approval process for the Site. The petitioner may request that CDOT allow a bond to be post for any improvements not completed at the time the first certificate of occupancy is requested and released.
- **j.** The location of the proposed driveways/street connection is preliminary and may change based on meeting required intersection sight distance when reviewed during the permitting process.
- **k.** The placement and configuration of the vehicular access point is subject to minor modifications required to accommodate final site development and construction plans and to any adjustments required for approval by the CDOT and NCDOT in accordance with applicable published standards.
- I. The alignment of the internal vehicular circulation and driveways may be modified by the Petitioner to accommodate changes in traffic patterns, parking layouts and any adjustments required for approval by CDOT in accordance with published standards.
- m. The Petitioner will dedicate via fee simple conveyance any additional right-of-way indicated on the Rezoning Plan as right-of-way to be dedicated, the additional right-of-way will be dedicated prior to the issuance of the first certificate of occupancy. The Petitioner will provide a permanent sidewalk easement for any of the proposed sidewalks located along the public streets located outside of the right-of-way. The permanent sidewalk easement will be located a minimum of two (2) feet behind the sidewalk where feasible. On public streets internal to the site, a sidewalk utility easement will be provided one (1) foot behind the sidewalk.
- **n.** All public roadway improvements will be subject to the standards and criteria of CDOT and NCDOT, as applicable, to the roadway improvements within their respective road system authority. It is understood that such improvements may be undertaken by the Petitioner on its own or in conjunction with other development or roadway projects taking place within the broad southwestern Mecklenburg area, by way of a private/public partnership effort or other public sector project support.
- non-standard item(s) (irrigation systems, decorative concrete pavement, brick pavers, etc.) within a proposed/existing City-maintained street right-of-way by a set individual, group, business, or homeowner's/business association. An encroachment agreement must be approved by CDOT prior to construction/installation. Contact CDOT for additional information concerning cost, submittal, and liability insurance coverage requirements.

4. Streetscape, Buffers, Yards, and Landscaping

a. A 30-foot setback as measured from the future back of curb along Choate Circle will be provided as generally depicted on the Rezoning Plan.

b. Setbacks as required by the UR-2 zoning district will be provided along the internal public streets.

c. The following buffers will be provided: (i) A fifty (50) foot Class C Buffer with a six (6) foot black vinyl chain link fence will be provided along the eastern property boundary as generally depicted on the Rezoning Plan, and (ii) along the southern property boundary, a 35-foot and a 50-foot Class C Buffer will be provided as generally depicted on the Rezoning Plan. If adjacent parcels zoning and/or use change prior to land development approvals and buffers are not typically required with that zoning and/or use, the proposed buffers may be eliminated.

d. The 35-foot Class C Buffer along the southern property boundary will be supplemented with additional large evergreen shrubs to fill in gaps in the existing vegetation. The large evergreen shrubs will also be counted toward the required shrubs required to be planted as part of a Class C Buffer. The planting of the large evergreen shrubs to be coordinate and subject to the approval of the Urban Forester.

5. General Design Guidelines:

a. The building materials used on the principal buildings constructed on Site will be a combination of portions of the following: brick, stone, precast stone, precast concrete, synthetic stone, cementitious fiber board, stucco, EIFS, decorative block and/or wood. Vinyl or aluminum as a building material may only be used on windows, soffits and on handrails/railings.

b. The following standards shall apply to the multi-family buildings to be constructed on the site.

- (i) Building Massing Buildings exceeding one hundred twenty (120) feet in length along Choate Circle shall include modulations of the building massing/façade plane (recess, projection, architectural treatment, etc.). Recesses or projections will have a minimum depth of one-foot, and a width of no less than 10-feet.
- (ii) Building elevations facing existing public streets and new network required streets shall not have expanses of blank walls greater than twenty (20) feet.
- (iii) Architectural features such as, but not limited to, banding, medallions, or design features or materials will be provided to avoid a sterile, unarticulated blank treatment of such walls along Choate Circle.
- **c.** Roof form and rooflines shall be designed to avoid the appearance of a large monolithic roof structure through the following standards:
- (i) For pitched roofs the allowed minimum pitch shall be 4:12 (four feet in vertical height for every twelve feet in horizontal length), excluding buildings with a flat roof and parapet walls.
- **d.** All mechanical and utility equipment, such as but not limited to HVAC units, shall be screened from public view and from view of adjacent properties.

e. Dumpster and recycling area will be enclosed by a solid wall or fence with one side being a decorative gate. The wall or fence used to enclose the dumpster will be architecturally compatible with the building materials and colors used on the principal buildings.

f. Meter banks will be screened from adjoining properties and from the abutting public streets.

6. Open Space and Amenity Area Improvements:

a. Open space and an amenity area(s) will be provided on the Site. A minimum of 5,000 square feet of improved open space will be provided at a location that is convenient to the future residents of the community. The proposed open space areas will be improved with at least three of the following elements: walking paths, landscaping, seating areas, and structures appropriate to the proposed open space area.

7. Environmental Features:

The Petitioner shall comply with the Charlotte City Council approved and adopted ost Construction Controls Ordinance.

- **b.** For the adjoining parcels receiving stormwater discharge form the proposed BMP/Water Quality feature(s), the Petitioner shall analyze the adequacy of the existing stormwater conveyance on the adjoining parcels. If the existing stormwater conveyance on the adjoining parcels is found to be inadequate, the Petitioner shall make a good faith effort with the property owner(s) to improve the stormwater conveyance or mitigate the stormwater discharge onto the adjoining parcels.
- c. The location, size and type of storm water management systems if depicted on the Rezoning Plan are subject to review and approval as part of the full development plan submittal and are not implicitly approved with this rezoning. Adjustments may be necessary to accommodate actual storm water treatment requirements and natural site discharge points.
- **d.** The Site will comply with the Tree Ordinance.

8. <u>Lighting</u>:

a. All new lighting shall be full cut-off type lighting fixtures excluding lower, decorative lighting that may be installed along the driveways, sidewalks, parking areas and courtyards.

b. The maximum height of detached lights will be limited to 26 feet.

Signs:

a. Reserved.

10. Dedication of a Portion of the Site to Mecklenburg County for Use as a Park.

a. The Petitioner will dedicate and convey to Mecklenburg County approximately ±21,780 square feet of the Site as generally predicted on the Rezoning Plan for use as a public park (the Public Park Area). The Petitioner will work with Mecklenburg County during the Land Development Approval process for the Site to determine how the Public Park area will be improved by the Petitioner prior to its conveyance to the County. The improved Public Park Area will be dedicated and conveyed to Mecklenburg County prior to the issuance of the final certificate of occupancy. If Mecklenburg County chooses to not accept the improved Public Park Area, the Petitioner will then retain ownership of the Public Park Area and will be responsible for its maintenance. If the Petitioner retains ownership of the Public Park Area, it will remain open to the public and a public access easement will be recorded to assure public use of the Public Park Area is maintained. If the Public Park Area is not accepted by Mecklenburg County the Petitioner reserves the right to improve the Public Park Area as a dog park.

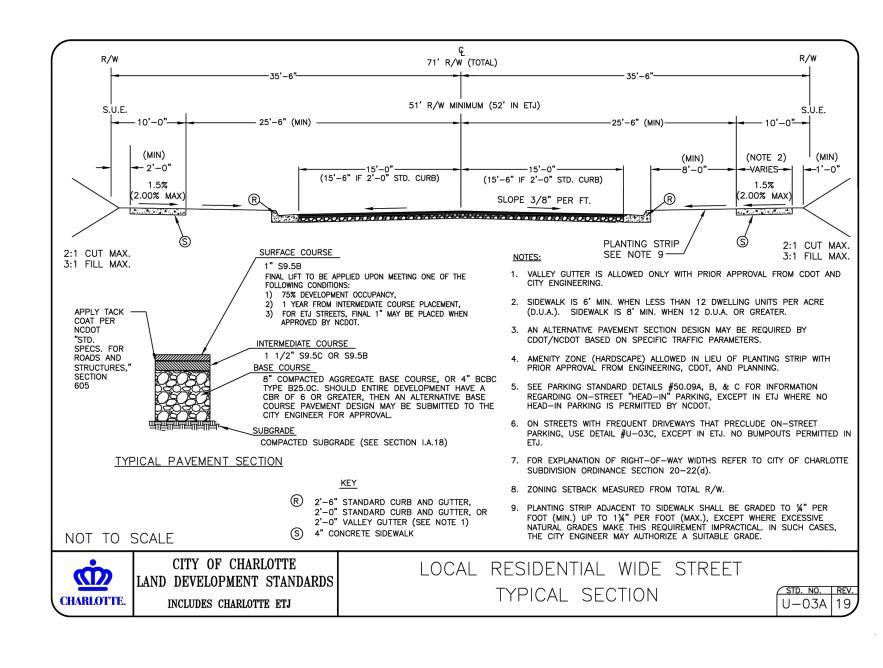
b. The use of the Public Park Area may be changed in the future by the Mecklenburg County should the Public Park Area be conveyed to Mecklenburg County, or by the Petitioner should the Petitioner retain ownership. In either case Mecklenburg County or the Petitioner will solicit input on the proposed change of use of the Public Park Area from the Steele Creek Residents Association (SCRA) or its equivalent should the SCRA no longer be in existence prior to changing the use of the Public Park Area.

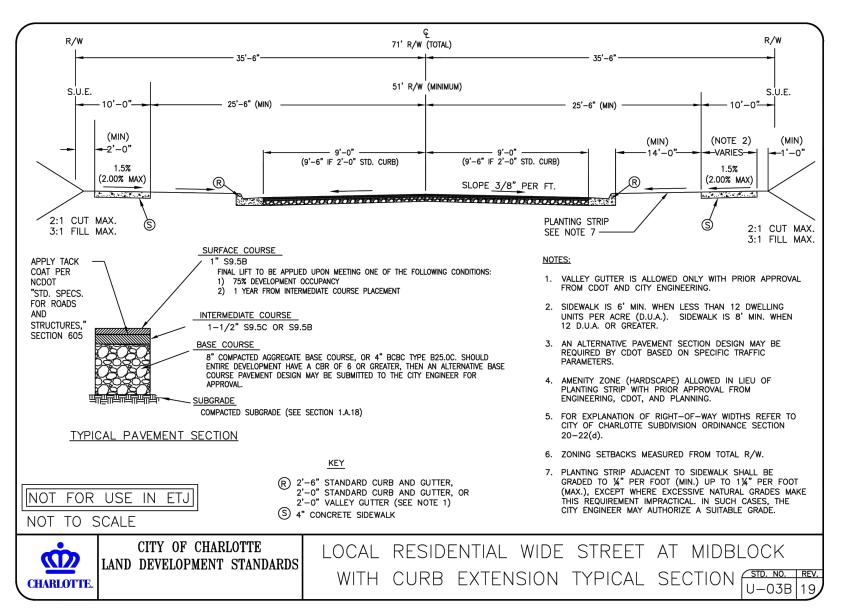
11. Amendments to the Rezoning Plan:

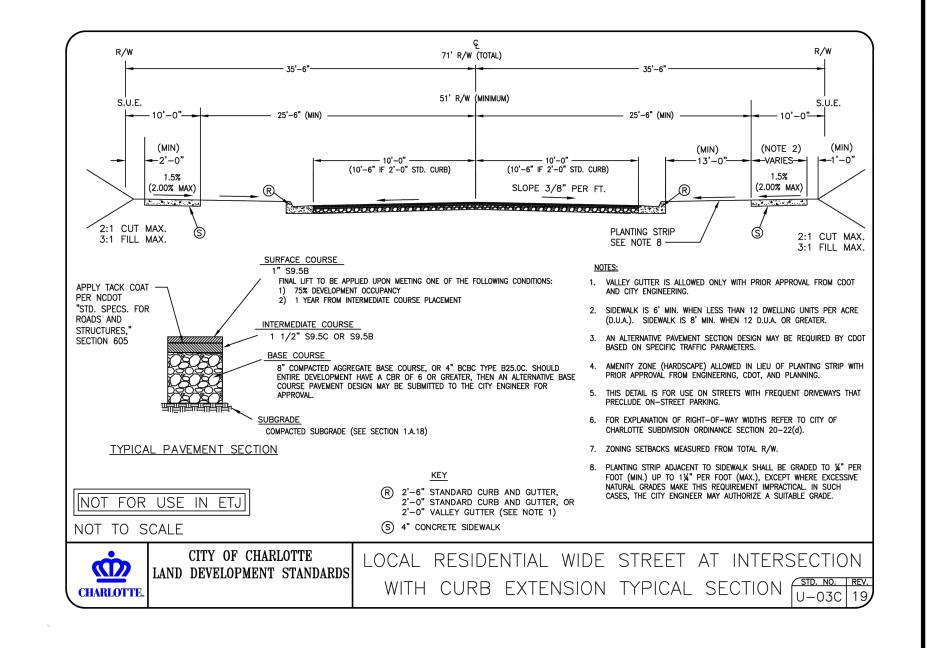
a. Future amendments to the Rezoning Plan (which includes these Development Standards) may be applied for by the then Owner or Owners of the applicable Development Area portion of the Site affected by such amendment in accordance with the provisions of Chapter 6 of the Ordinance.

12. Binding Effect of the Rezoning Application:

a. If this Rezoning Petition is approved, all conditions applicable to the development of the Site imposed under the Rezoning Plan will, unless amended in the manner provided under the Ordinance, be binding upon and inure to the benefit of the Petitioner and subsequent owners of the Site and their respective heirs, devisees, personal representatives, successors in interest or assigns.









McAdams

2100 South Tryon Street Suite 400 Charlotte, NC 28203

The John R. McAdams Company, Inc

phone 704. 527. 0800 fax 919. 361. 2269 license number: C-0293, C-187

www.mcadamsco.com

CLIENT

MR. CORY BACHSTEIN
TOLL BROTHERS APARTMENT LIVING
900 PERIMETER PARK DRIVE, SUITE B3

MORRISVILLE, NORTH CAROLINA 27560

Toll Brothers APARTMENT LIVING

CHOATE CIRCLE
ONING PETITION # 2023-0
13607 CHOATE CIRCLE

REVISIONS

NO. DATE
 1 07. 17. 2023 PER CITY COMMENTS
 2 08. 24. 2023 PER CITY COMMENTS
 3 09. 21. 2023 PER CITY COMMENTS

PLAN INFORMATION

4 01. 11. 2024 PER CITY COMMENTS

PROJECT NO. TLA-22002
FILENAME TLA-22002-RZ1
CHECKED BY EM
DRAWN BY JDS
SCALE
DATE 04. 21. 2023

SHEET

PRELIMINARY DRAWING - NOT RELEASED FOR CONSTRUCTION

REZONING NOTES

RZ.02