DEVELOPMENT STANDARDS

1. GENERAL PROVISIONS

this rezoning.

- A. These Development Standards form a part of the Rezoning Plan associated with the Rezoning Application filed by DR Horton ("Applicant") for an approximately 21 ac. site located along Mallard Creek Road and Penninger Road. This site is depicted on the Rezoning Plan (hereinafter referred to as the "Rezoning Site"). The Rezoning Site is comprised of Tax Parcel No. 04705303, 04705307, 04705313, and 04705323. This rezoning plans to add 20 additional units to permitted project number SDRMF-2021-00152. These conditional notes will govern the future development of this site. If there is a standard established in these conditional notes that is in conflict with City of Charlotte ordinances, these conditional notes will govern. Any notes from the prior rezoning of the site in RZP #2020-099 shall apply for
- B. The development and use of the Rezoning Site will be governed by the Rezoning Plan, these Development Standards and the applicable provisions of the City of Charlotte Zoning Ordinance (the "Ordinance"). Unless the Rezoning Plan establishes more stringent standards the regulations established under the Ordinance for the R-8 MF CD zoning classification shall govern.
- C. The development and uses depicted on the Rezoning Plan are schematic in nature and are intended to depict the general arrangement of the uses and improvements on the Rezoning Site. Accordingly, the ultimate layout, locations and sizes of the

PID 04705307 -

Prop. bldg (typ.)

MARGARET G. KIRK DEED:5058-121 TAX #047-053-22

ZONING:R-3

Tree Save Area -

0.42 ac

Permitted bldg (typ.) -

50' Rear R-3 setback -

Buffer reduced 25% to 37.5' with fence

> Buffer reduced 25% to 37.5' with fence

TAX #047-053-16 ZONING:R-3

Project Boundary -

Zoning: R-3

development and site elements depicted on the Rezoning Plan are graphic representations of the proposed development and site elements, and, subject to the terms of these Development Standards and the Ordinance, are subject to minor alterations or modifications during the design development and construction document phases. All changes to the approved site plan will be in accordance with Section 6.207 of the Ordinance.

2. PERMITTED USES/DEVELOPMENT LIMITATIONS

- A. The Rezoning Site may only be devoted to a residential community containing a maximum of 130 dwelling units and to any incidental or accessory uses relating thereto that are permitted in the R-8 MF CD zoning district.
- B. Development of the Rezoning Site shall generally comply with the dimensional standards of the R-8 MF CD zoning district set out in the Ordinance and the dimensional standards set out in the Site Data table.

3. TRANSPORTATION

A. All roads depicted on this plan have been approved and permitted by the Charlotte-Mecklenburg Planning Department as of 08/18/2022. The subsequent notes in this section were included in the original rezoning which was approved 9/21/21 under rezoning petition number RZ 2020-099.

- B. Vehicular access shall be as generally depicted on the Rezoning Plan. The placement and configuration of the access point is subject to any minor modifications required to accommodate final site and construction plans and designs and to any adjustments required for approval by the City of Charlotte.
- C. All transportation improvements will be approved and constructed before the site's first building certificate of occupancy is issued.
- D. Penninger Circle will be improved along the project side to include curb and gutter, sidewalks and street trees. Only curb and gutter will be provided on the off-site side of Penninger Circle. All road improvements will end at project boundary.
- E. A right turn lane shall be constructed at the proposed Mallard Creek Road right-in/right-out access point. The proposed right turn lane shall have 100 LF of storage and 100 LF of bay taper length, per NCDOT design standards.
- F. Adequate intersection sight distance, according to CDOT's Sight Distance Policy, exists for access proposed on Mallard Creek Road.
- G. Dedication and fee simple conveyance of all rights-of-way to the City must occur before the site's first building certificate of occupancy is

Tree Save Area

4.28 ac

50' Undisturbed PCSO buffer

-100' Undisturbed PCSO buffer

- issued. CDOT requests right-of-way set at 2' behind back of sidewalk where feasible.
- H. Additional 2' of right-of-way shall be dedicated from the back of the 12' multi-use path along Mallard Creek Road.
- I. New driveway aprons shall be provided along Penninger Circle for the Fang, Helms, and Petit properties.

4. ARCHITECTURAL STANDARDS

- A. The primary exterior building materials for the one-family attached dwelling units to be constructed on the Rezoning Site will include one or more of the following: brick veneer or similar masonry products, stone, manufactured stone, cementitious siding, and vinyl.
- B. EIFS or masonite may not be used as an exterior building material on the one-family attached dwelling units to be constructed on the Rezoning Site.
- C. To provide privacy, all residential entrances within 15 feet of the sidewalk must be raised from the average sidewalk grade a minimum of 12 inches.
- D. Pitched roofs, if provided, shall be symmetrically sloped no less than 5:12, except that roofs for porches and attached sheds may be no less than 2:12, unless a flat roof architectural style is employed.

TAX #047-052-12

-50' Class A buffer

- E. Usable porches and stoops shall form a predominant feature of the building design and be located on the front of the building. Usable front porches should be covered and be at least 4 feet deep. Stoops and entry level porches may be covered but should not be enclosed.
- F. All corner/end units that face a public or private street should have windows, a bay window, etc. on the front and side of the unit or provide blank wall provisions that limit the maximum blank wall
- expanse to 10 feet on all building levels. G. Sidewalks will be provided as depicted on the site plan as
- H. All units will use roll out carts. However, this plan will still show room for solid waste containers per code section 12.402.
- I. All units will be front garage access.

required by the City of Charlotte.

5. ENVIRONMENTAL FEATURES

NOW OR FORMERLY

ELOY GUZMAN RIVERIA

EUFEMIA MENDOZA ZAMORA

-Buffer reduced 25%

to 37.5' with fence

NOW OR FORMERLY AMANDA LYNN STOWERS

- A. The petitioner shall comply with the Charlotte City Council approved

 6. BINDING EFFECT OF THE REZONING APPLICATION and adopted Post Construction Stormwater Ordinance.
- B. Development within the SWIM/PCSO Buffer shall be coordinated with and subject to approval by Charlotte-Mecklenburg Storm Water Services and mitigated if required by City ordinance.

- part of the full development plan submittal and are not implicitly to accommodate actual storm water treatment requirements and
- E. The existing trees located within those portions of the Rezoning Site that are designated as Tree Preservation Areas on the Rezoning Plan shall be preserved. Notwithstanding the foregoing, dead and diseased trees may be removed from these Tree Preservation Areas.
- F. The Tree Preservation Areas shall be designated as such on the plat(s) to be recorded for this residential community.
- G. Dedication and fee simple conveyance of all ROW before site's first building certificate of occupancy is issued.

A. If this Rezoning Application is approved, all conditions applicable to the development and/or use of the Rezoning Site imposed under this Rezoning Plan will, unless amended in the manner provided under the Ordinance, be binding upon and inure to the benefit of Applicant and the current and subsequent owners of the Rezoning Site and their respective successors in interest and assigns. Throughout these Development Standards, the terms, "Applicant" and "owner" or "owners" shall be deemed to include the heirs, devisees, personal representatives, successors in interest and assigns of Applicant or the owner or owners of the Rezoning Site from time to time who may be involved in any future development thereof.

Notes

This rezoning plan was previously approved under rezoning petition number RZ 2020-099 and subsequent site plan amendment approved on 10/19/2021. This rezoning proposes to rezone parcel #04705307 from R-3 to R-8MF CD and to add an additional 4 townhome buildings for a total of 20 additional townhome units to the project. This rezoning does not propose any new roads.

- All roads depicted in this plan have been
- This rezoning proposes adding 4 townhome buildings to the site plan.
- The four new buildings will provide 20 additional townhome units to the site.
- The proposed townhomes will be of the same size, style and design as the previously permitted buildings.
- All buildings shown on plan with the exception of the 4 newly proposed buildings are permitted.
- All tree save area depicted on this plan has been permitted.

Site Data

Existing Site Area: 21.12 ac Wedge/Corridor: Wedge

Tax Parcel ID: 04705303, 04705313 & 04705323, 04705307 R-3, R-8 MF CD Current Zoning: R-8 MF CD Proposed Zoning:

Existing Use: Existing Residential

Proposed Use: Attached townhomes with land for sale Unit Size: 22'x50' Townhome Product

Permitted Units: 96 Units Proposed Units: 20 Units **Total Site Units:** 116 Units

4.11 du/ac Existing Permitted DUA: Proposed DUA: 5.5 du/ac Max DUA: 8.0 du/ac Max. Building Height: 40' at setbacks, 100' center (1:2)

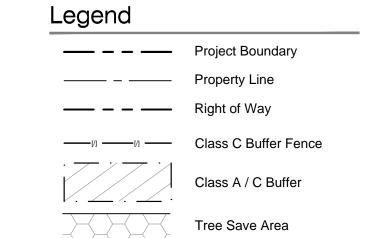
Min. Private OPS:

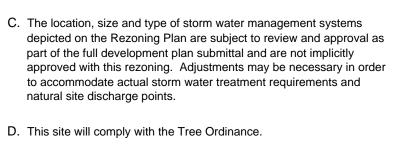
400 SF per lot, or 10% of site as COS Front Setback from ROW: 27' (local/collector) Side Property Setback: 20' (adjacent to R-3), 10' (adjacent to ROW) Rear Property Setback: 50' (adjacent to R-3) Min. Dim. Between Buildings: 16'


Proposed Floor Area Ratio: As allowed in the R-8 MF zoning district

Required Off-Street Parking: Provided Off-Street Parking: Provided Tree Save:

1.5 spaces per unit (attached dwellings) 2 spaces per unit Required Tree Save (Commercial): 3.16 ac (15% overall site) 5.21 ac (25%)







	REVISIONS:				Approvei By:
					CHECKED BY:
					DATE: CHANGED CHECKED APPROVEI BY: BY: BY:
					DATE:
ONO.					REV REVISION DESCRIPTION
					REV
PAT.	DA IE:				

Rezoning Planetition # 2022-)

Creek Mallard