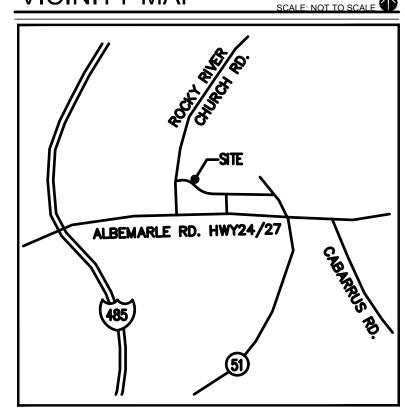
VICINITY MAP



~~~

Adams Property Group.

Development Standards

Rezoning Petition No. 2021-21

-- Proposed Uses: Warehousing within an enclosed building for a self-storage

-- Maximum Gross Square feet of Development: Up to 110,000 square feet of

gross floor area of warehousing within an enclosed building for a

a. Site Location. These Development Standards, the Technical Data Sheet, Schematic Site Plan and other graphics set forth on attached Sheets form this

rezoning plan (collectively referred to as the "Rezoning Plan") associated with the

Rezoning Petition filed by Adams Property Group ("Petitioner") to accommodate

the development of a high quality indoor climate control storage facility on an

approximately 1.95 acre site located at 11520 Rocky River Church Rd (the "Site").

b. **Zoning Districts/Ordinance**. Development of the Site will be governed by

the Rezoning Plan the associated Optional Provisions as well as the applicable provisions of the City of Charlotte Zoning Ordinance (the "Ordinance"). Unless

the Rezoning Plan establishes more stringent standards, the regulations established

under the Ordinance for the MUDD-O zoning classification together with the

c. Graphics and Alterations. The schematic depictions of the uses, parking

areas, sidewalks, structures and buildings, building elevations, driveways, streets, and other development matters and site elements (collectively the

"Development/Site Elements") set forth on the Rezoning Plan should be reviewed

in conjunction with the provisions of these Development Standards. The layout,

locations, sizes, and formulations of the Development/Site Elements depicted on

the Rezoning Plan are graphic representations of the Development/Site elements

proposed. Changes to the Rezoning Plan not anticipated by the Rezoning Plan will

Since the project has not undergone the design development and construction

phases, it is intended that this Rezoning Plan provide for flexibility in allowing

some alterations or modifications from the graphic representations of the

Development/Site Elements. Therefore, there may be instances where minor

modifications will be allowed without requiring the Administrative Amendment

Process per Section 6.207 of the Ordinance. These instances would include

minor and don't materially change the overall design intent depicted on the

The Planning Director will determine if such minor modifications are allowed per

this amended process, and if it is determined that the alteration does not meet the

criteria described above, the Petitioner shall then follow the Administrative

Amendment Process per Section 6.207 of the Ordinance; in each instance, however,

Number of Buildings Principal and Accessory. Notwithstanding the

number of buildings shown on the Rezoning Plan, the total number of principal

buildings to be developed on the Site will be limited to one (1). Accessory

on the number of buildings on the Site. Accessory buildings and structures will be

constructed utilizing similar building materials, colors, architectural elements and

a. To allow vehicular circulation between the proposed building and Rocky River Church Rd. as generally depicted on the Rezoning Plan. The vehicular circulation will be screened from Rocky River Church Rd. by a low (4-foot high)

b. To allow the non-storage related uses required to be provided along the ground floor of the building facing Rocky River Church Rd. to be located along Woodland Beaver Rd. as generally depicted on the Rezoning Plan. A minimum of

3,000 gross square feet of allowed non-residential uses, plus the storage office area will be provided along the Woodland Beaver Rd frontage as generally depicted on the Pezoning Plan

a. Subject to the restrictions and limitations listed below in b. and c, the principal building constructed on the Site may be developed with up to 110,000

square feet of gross floor area of warehousing within an enclosed building for a self-storage facility and non-residential uses as allowed by right and under

prescribed conditions together with accessory uses allowed in the MUDD-O zoning

b. The allowed square footage includes a minimum of 3,000 square feet of

gross floor area of other non-residential uses as allowed and restricted in the

MUDD zoning district when part of a self-storage facility. These proposed

non-residential uses will be located along Woodland Beaver Rd. as generally depicted on the Rezoning Plan. The square footage may be broken up into separate

d. The following uses will not be allowed on the Site; convenience stores, check cashing establishments, residential uses, and uses with accessory

drive-through windows.

For purposes of the development limitations set forth in these Development

Standards (but not to be construed as a limitation on FAR requirements), the

following items will not be counted as part of the allowed gross floor area (floor

area as defined by the Ordinance) for the Site: surface or structured parking

a. Access to the Site will be from Woodland Beaver Rd. as generally depicted

 $\overline{\mathbb{A}}$

buildings and structures located on the Site shall not be considered in any limitation

subject to the Petitioner's appeal rights set forth in the Ordinance.

The following Options Provisions shall apply to the Site:

3. <u>Permitted Uses, Development Area Limitations:</u>

spaces/tenants or consolidated into one single space.

facilities, and all loading dock areas (open or enclosed).

on the Rezoning Plan, subject to adjustments as set forth below

c. Outdoor storage will <u>not</u> be allowed.

Optional Provisions shall govern all development taking place on the Site.

be reviewed and approved as allowed by Section 6.207 of the Ordinance.

storage facility and non-residential uses as allowed by right and under

prescribed conditions in the MUDD zoning district except that

convenience stores, check cashing establishments, and residential uses

shall not be allowed. Accessory uses, as allowed in the MUDD-O zoning

self-storage facility, and non-residential uses as allowed by right and unde

gross floor area of other non-residential uses as allowed and restricted in

exceed 55 feet; building height will be measured as defined by the

prescribed conditions in the MUDD zoning district. The allowed 110,000 square feet of gross floor area includes a minimum of 3,000 square feet of

--Acreage: ± 1.95 acres

--Tax Parcel #s: 111-233-45

--Existing Zoning: B-1 (CD)

-- Existing Uses: Vacant

-- Proposed Zoning: MUDD-O

district are also allowed.

-- Parking: As required by the Ordinance.

1. **General Provisions:**

changes to graphics if they are:

designs as the principal building(s).

2. Optional Provisions:

masonry wall.

the Rezoning Plan.

4. Access:

Rezoning Plan.

c. The exact alignment, dimensions and location of the access points to the Site, the driveways on the Site may be modified from the elements shown on the Rezoning Plan provided that the overall design intent is not materially altered and

The Petitioner will improve Woodland Beaver Rd, with on-street parking as

The Petitioner will allow a minimum of 100' of separation from proposed gress access point of Woodland Beaver Road measured from right-of-way line from Rocky River Church Road.

before the Site's first certificate of occupancy is issued. The Petitioner may request that CDOT allow a bond or a letter of credit be posted with the City for any improvements not in place at the time the first certificate of occupancy is issued. the MUDD zoning district when part of a self-storage facility.

-Maximum Building Height: The maximum allowed building height will not

riteria of CDOT and NCDOT, as applicable, to the roadway improvements within their respective road system authority. It is understood that such improvements may be undertaken by the Petitioner on its own or in conjunction with other development or roadway projects taking place within the broad north eastern Mecklenburg area, by way of a private/public partnership effort or other public sector project support.

right-of-way indicated on the Rezoning Plan as right-of-way to be dedicated, the additional right-of-way will be dedicated prior to the issuance of the first certificate of occupancy. The Petitioner will provide a permanent sidewalk easement for any f the proposed sidewalks located along the public streets located outside of the right-of-way. The permanent sidewalk easement will be located a minimum of two

of curb) will be provided as generally depicted on the Rezoning Plan will be

Along Rocky River Church Rd. a 90-foot landscape setback tree save area as measured from the right-of-way of Rocky River Church Road will be provided.

Screening as required by the Ordinance and the Optional provisions above will be provided.

Architectural Standards Design Guidelines.

The principal building constructed on the Site may use a variety of building not be allowed except on windows and soffits.

b. The attached illustrative building elevation is included to reflect an architectural style and a quality of the building elevations that may be constructed (the actual building elevation for may vary in minor respects from these illustration provided that the design intent is preserved) The proposed building will comply with the design standards of the MUDD zoning district including the design standards established by the Ordinance for a climate-controlled storage facility and as modified by the Optional Provisions included above.

HVAC and related mechanical equipment will be screened from public view and from view of adjacent properties at grade.

The Site shall comply with the Charlotte City Council approved and adopted Post Construction Controls Ordinance. The location, size, and type of storm water management systems depicted on the Rezoning Plan are subject to review and approval as part of the full development plan submittal and are not implicitly approved with this rezoning. Adjustments may be necessary to accommodate actual storm water treatment requirements and natural site discharge points.

b. The Site will comply with Tree Ordiance. The required tree save area for the Site is accounted for on Lot #6 LDC-2013-0037. The tree save area plat will be recorded with the register of deeds prior to final certificate of occupancy.

Signage will be in accordance with the Ordinance.

9. <u>Lighting:</u>

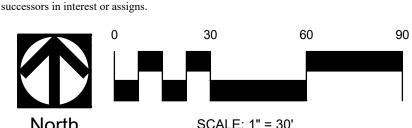
a. All new lighting shall be full cut-off type lighting fixtures excluding lower, decorative lighting that may be installed along the driveways, sidewalks, and parking areas. The maximum height of the detached lighting will be 20 feet. Lighting fixtures that are decorative, capped and downwardly directed will be allowed on the proposed building walls. Lighting attached to the building will not be located any higher on the building than 20 feet as measured from the average grade at the base of the building.

Amendments to the Rezoning Plan:

Development Standards) may be applied for by the then Owner or Owners in

Binding Effect of the Rezoning Application:

If this Rezoning Petition is approved, all conditions applicable to the development of the Site imposed under the Rezoning Plan will, unless amended in the manner provided herein and under the Ordinance, be binding upon and inure to the benefit of the Petitioner and subsequent owners of the Site or Development Areas, as applicable, and their respective heirs, devisees, personal representatives,



b. The Petitioner will install an eight (8) foot planting strip and an eight (8) foot sidewalk along Woodland Beaver as generally depicted on the Rezoning plan. Along Rocky River Church Rd. the Petitioner will install an eight (8) foot planting strip and a 12-foot multi-use path as generally depicted on the Rezoning Plan. The Petitioner commits to construct and maintain the 12-foot multi-use path on Rocky River Church Road as generally depicted on the Rezoning Plan.

requirements described in this Section 4 are met.

generally depicted on the Rezoning Plan

100Ky KIVOI CHUICH HOUGH.

The proposed roadway improvements will be approved and constructed

All public roadway improvements will be subject to the standards and

The Petitioner will dedicate via fee simple conveyance any additional (2) feet behind the sidewalk where feasible.

5. Setbacks, and Screening.

a. Along Woodland Beaver Rd. 16-foot setback as measured from the back of curb of the travel lane (not to be measured from the recessed on-street parking back

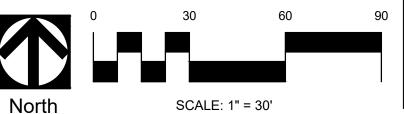
materials. The building materials used for buildings will be a combination of the following: glass, brick, stone, simulated stone, pre-cast stone, precast concrete, synthetic stone, stucco, cementitious siding (such as hardi-plank), metal panels (on north and west elevations only), EIFS or wood. Vinyl as a building material will

d. Dumpster areas and recycling areas if provided will be enclosed by a solid wall or fence with one side being a decorative gate. The wall or fence used to enclose the dumpster will be architecturally compatible with the building materials and colors used on the principal building.

7. Environmental Features:

8. <u>Signage:</u>

a. Future amendments to the Rezoning Plan (which includes these accordance with the provisions herein and of Chapter 6 of the Ordinance.



THE BOUNDARY AND TOPOGRAPHIC INFORMATION HEREIN IS FROM SURVEY DATED 4/8/2021SUPPLIED BY: STEWART, INC 101 N TRYON STREET, SUITE 1400 CHARLOTTE, NC 28202

SURVEY DISCLAIMER:

(704) 334-7925

CHARLESTON, NC 29403 (843) 941- 4027 DRAWN: 08/27/2021

21-214

SCKY JOSKY JOS

ADAM ROAD 11520 RO CHARLOT RZP - (

ADAMS PROPERTY GROUP

ZO W

CLIENT / PETITIONER:

2298 MT. PLEASANT

CIVIL ENGINEERING LAND PLANNING

www.stimmelpa.com

SEALS:

PROJECT:

UR

C

619 S. CEDAR STREET, SUITE L CHARLOTTE, NC 28202

P: 336.723.1067 F: 336.723.1069

\ 02/14/22 CITY COMMENTS

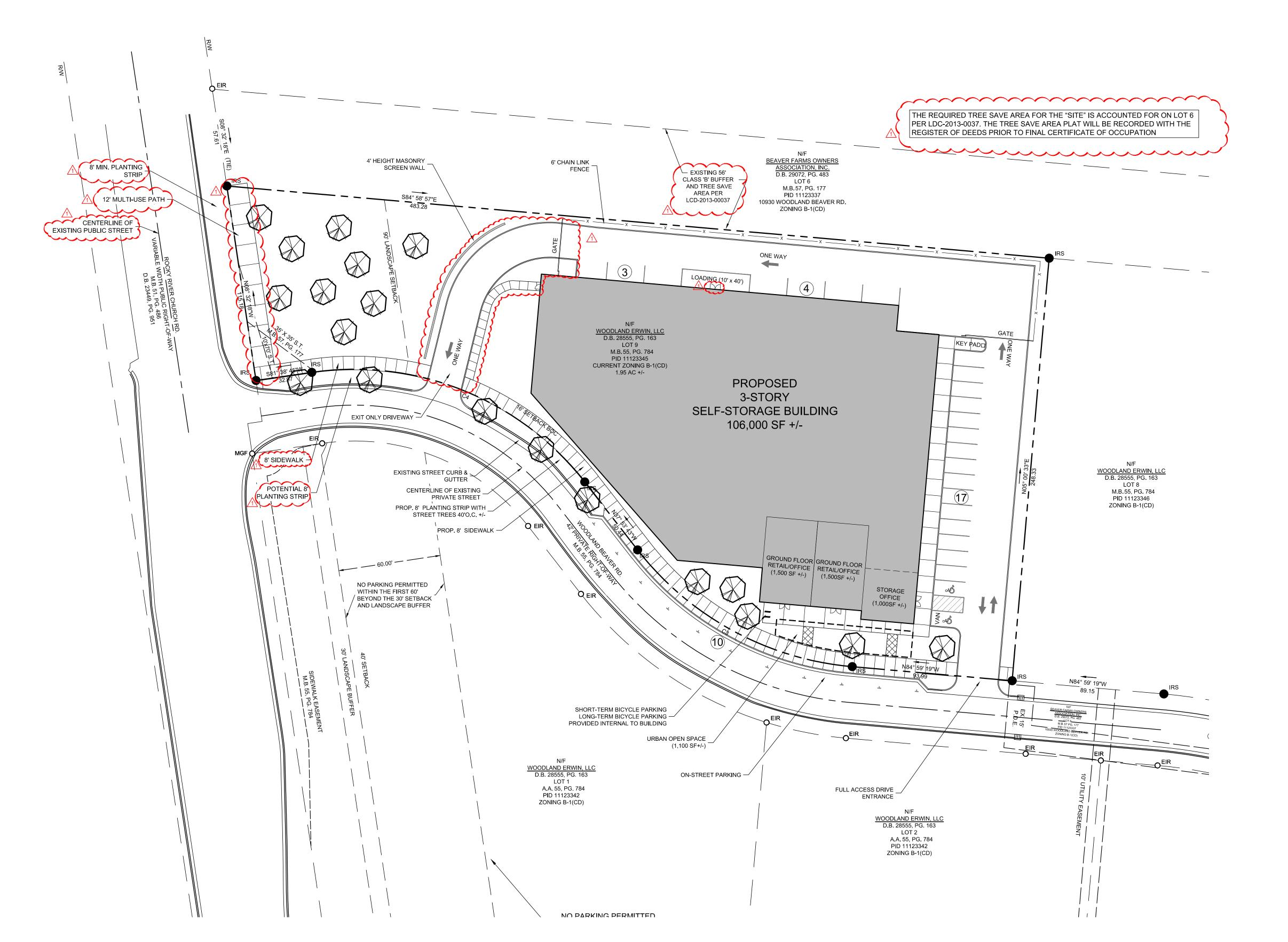
JOB. NO: 21-139 SHEET TITLE:

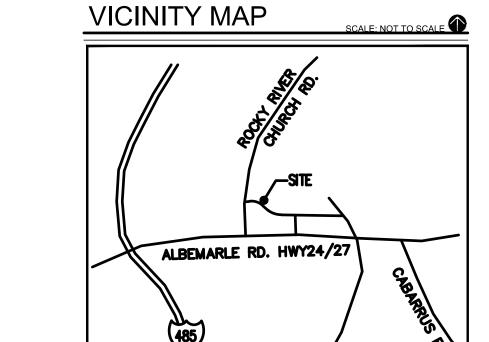
TECHNICAL DATA SHEET

1"=30'

RZ - 101

© STIMMEL ASSOCIATES, P.A.







PROJECT:

AD REZONING

CLIENT / PETITIONER:

ADAMS PROPERTY GROUP 2298 MT. PLEASANT STREET

(843) 941- 4027

CHARLESTON, NC 29403

DATE: 08/27/21

REVISIONS:

02/14/22 CITY COMMENTS

JOB. NO: 21-139

SHEET TITLE:

SCHEMATIC SITE PLAN

SCALE: 1"=30'

RZ-102

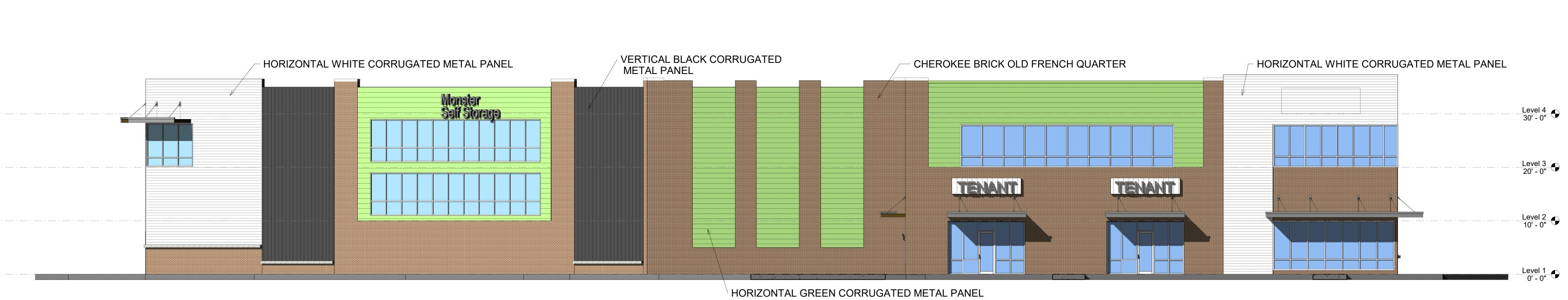
© STIMMEL ASSOCIATES, P.A.

0 30 60 orth SCALE: 1" = 30'

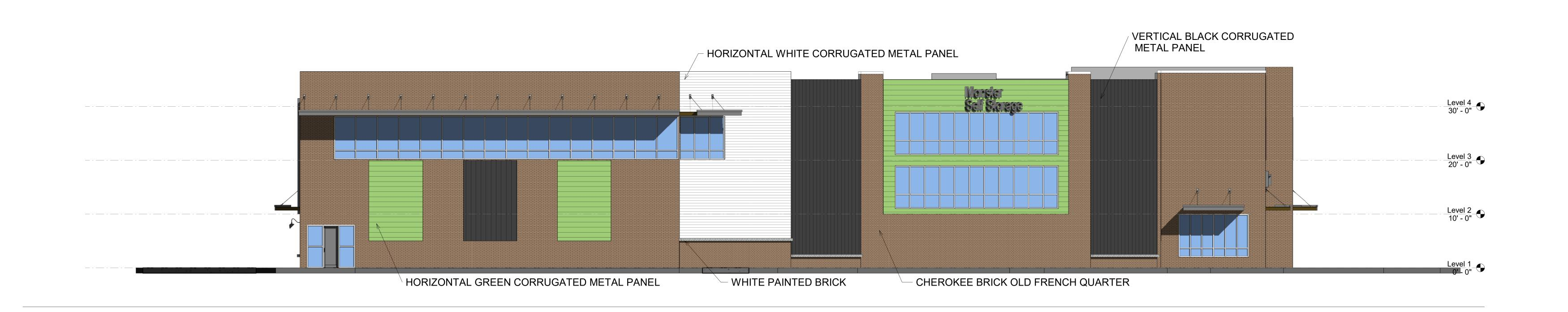
SURVEY DISCLAIMER:

CHARLOTTE, NC 28202 (704) 334-7925

THE BOUNDARY AND TOPOGRAPHIC INFORMATION HEREIN IS FROM SURVEY DATED 4/8/2021SUPPLIED BY: STEWART,INC
101 N TRYON STREET, SUITE 1400



South Elevation



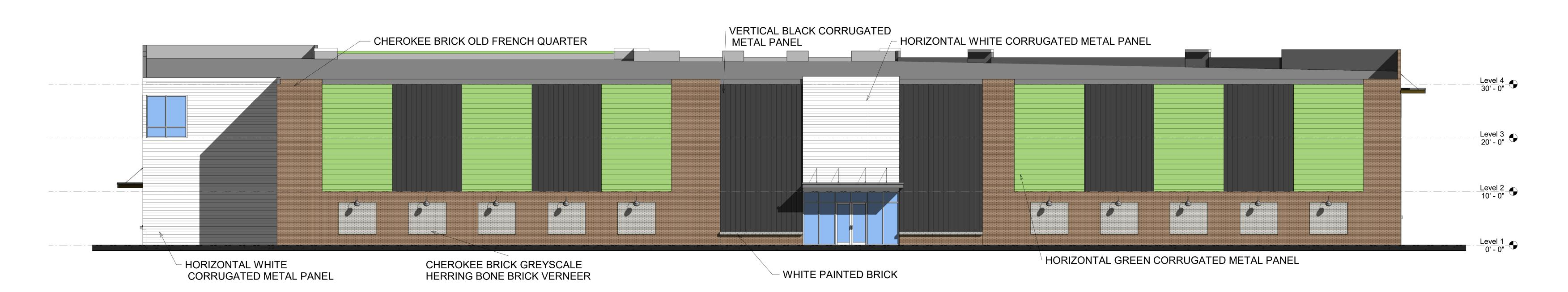
West Elevation

3655 Brookside Parkway Suite 575 Alpharetta, Georgia 30022

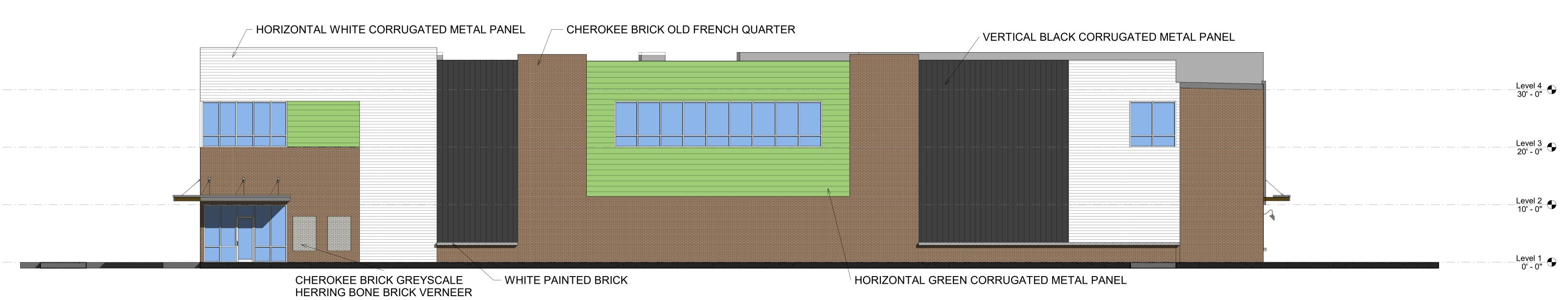
> 01/14/22 THESE DOCUMENTS ARE INSTRUMENTS OF SERVICE FOR USE SOLELY WITH RESPECT TO THIS PROJECT AND ARE NOT TO BE REPRODUCED OR USED FOR THE CONSTRUCTION OF ANOTHER PROJECT WITHOUT SPECIFIC AUTHORIZATION COPYRIGHT HISCUTT & ASSOCIATES, INC.

Web: www.hiscutt-aia.com

770.753.8787



North Elevation



East Elevation

Hiscutt
Associates
A R C H I T E C T U R E
3655 Brookside Parkway
Suite 575
Alpharetta, Georgia 30022

O2/O7/22

THESE DOCUMENTS ARE INSTRUMENTS OF SERVICE FOR USE SOLELY WITH RESPECT TO THIS PROJECT AND ARE NOT TO BE REPRODUCED OR USED FOR THE CONSTRUCTION OF ANOTHER PROJECT WITHOUT SPECIFIC AUTHORIZATION COPYRIGHT HISCUTT & ASSOCIATES, INC.

Web: www.hiscutt-aia.com

770.753.8787

Monster Self Storage
Woodland Beaver Road Charlotte, NC 28215

SHEET TITLE:

EVISIONS Exterior Elevations

mittal

1 2/1/22 CITY ELEVATION
1 2/14/2022 Elevations added to RZP s

A-4.2