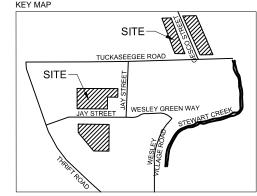


223 NORTH GRAHAM STREET CHARLOTTE, NC 28202 704.333.0325 WWW.LANDDESIGN.COM NC ENG. FIRM LICENSE # C-0658



PETITIONER: THIRD AND URBAN TUCKASEEGEE AND GESCO **REZONING PETITION NO.** 2021-196 01/17/2022

# **LOWER TUCK -929 JAY STREET & 1018 JAY STREET REZONING**

THIRD & URBAN

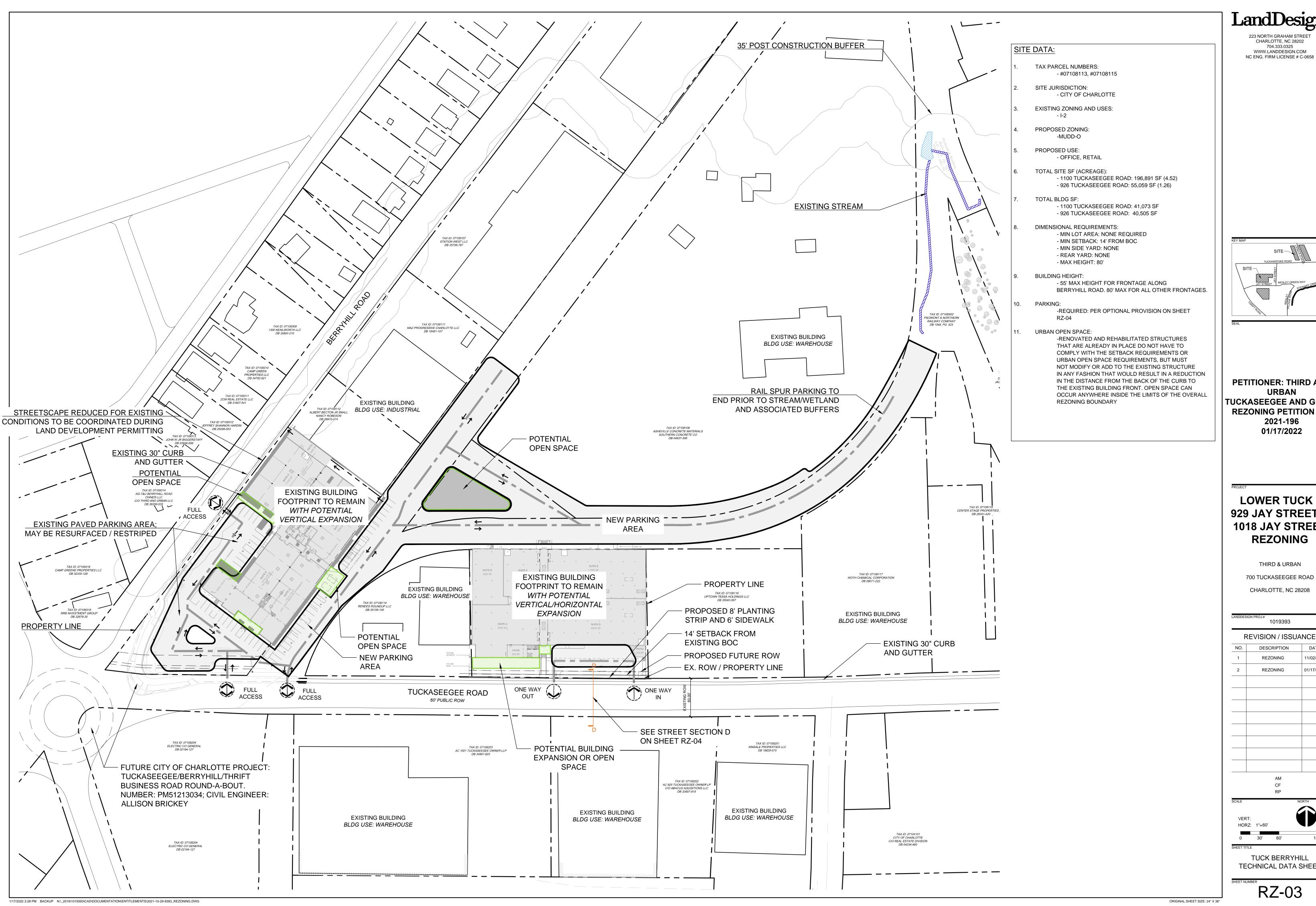
700 TUCKASEEGEE ROAD

CHARLOTTE, NC 28208

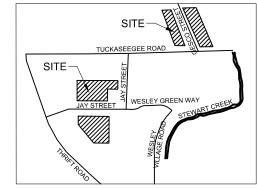
1019393 REVISION / ISSUANCE DESCRIPTION 11/02/2021 REZONING REZONING 01/17/2022 JAY STREET TECHNICAL

RZ-02

DATA SHEET



223 NORTH GRAHAM STREET CHARLOTTE, NC 28202 704.333.0325 WWW.LANDDESIGN.COM



PETITIONER: THIRD AND URBAN **TUCKASEEGEE AND GESCO REZONING PETITION NO.** 2021-196

## **LOWER TUCK -929 JAY STREET & 1018 JAY STREET REZONING**

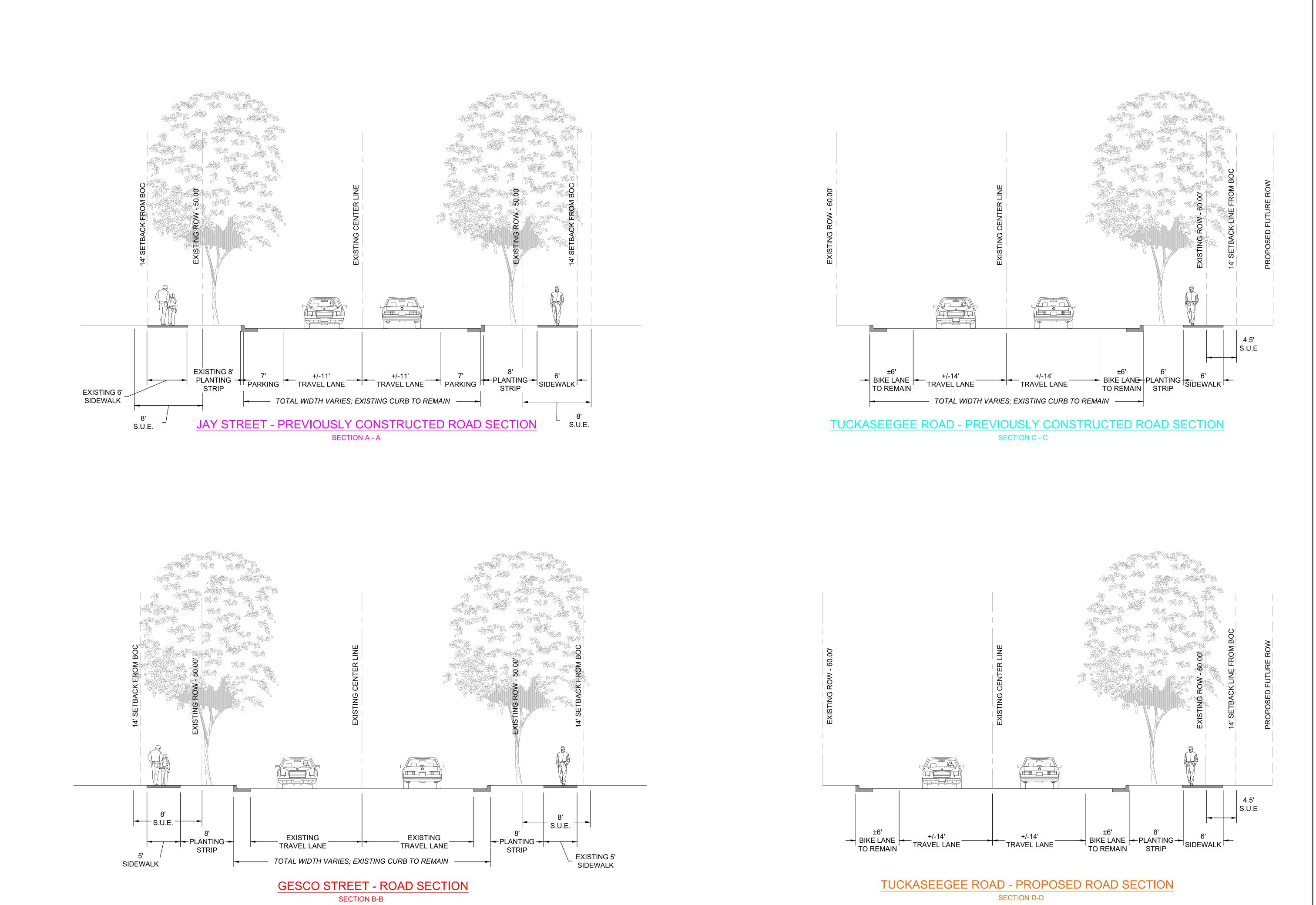
THIRD & URBAN

700 TUCKASEEGEE ROAD

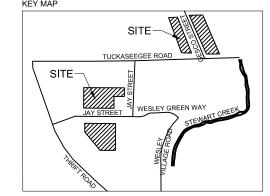
CHARLOTTE, NC 28208

1019393 REVISION / ISSUANCE DESCRIPTION 11/02/2021 01/17/2022

TUCK BERRYHILL TECHNICAL DATA SHEET



223 NORTH GRAHAM STREET CHARLOTTE, NC 28202 704.333.0325 WWW.LANDDESIGN.COM NC ENG. FIRM LICENSE # C-0658



PETITIONER: THIRD AND URBAN **TUCKASEEGEE AND GESCO REZONING PETITION NO.** 2021-196 01/17/2022

# **LOWER TUCK -929 JAY STREET & 1018 JAY STREET REZONING**

700 TUCKASEEGEE ROAD

CHARLOTTE, NC 28208 1019393 REVISION / ISSUANCE

STREET SECTIONS

RZ-04 ORIGINAL SHEET SIZE: 24" X 36"

PETITIONER: THIRD AND URBAN TUCKASEEGEE AND GESCO REZONING PETITION NO. 2021-196 01/17/2022

### **Development Data Table:**

Site Area: +/- 21.51 acres

Tax Parcel: 071-081-13, 071-081-15, 071-082-07, 071-082-08, 071-041-04, 071-081-01, and 071-078-05

Existing Zoning: I-2

Proposed Zoning: MUDD-O Existing Use: Commercial/Vacant

Proposed Uses: Commercial/Adaptive-Reuse

Maximum Building Height: Eighty (80) Feet, as measured per Ordinance standards, as further limited below

Parking: Per Optional Provisions below Open Space: Per Optional Provisions below

#### I. General Provisions

- 1. These Development Standards form a part of the Rezoning Plan associated with the Rezoning Petition filed by Third & Urban (the "Petitioner") to accommodate the adaptive reuse and enhancement of a commercial development area on Jay Street and Gesco Street, more particularly depicted on the Rezoning Plan (the "Site"). The Site is comprised of Tax Parcel Numbers 071-081-13, 071-081-15, 071-082-07, 071-082-08, 071-041-04, 071-081-01, and 071-078-05.
- 2. Development of the Site will be governed by the Rezoning Plan, these Development Standards and the applicable provisions of the City of Charlotte Zoning Ordinance (the "Ordinance").
- 3. Unless the Rezoning Plan or these Development Standards establish more stringent standards, and except where modified by the optional provisions, below, the regulations established under the Ordinance for the MUDD zoning district shall govern the development and use of the Site.
- 4. The development depicted on the Rezoning Plan is schematic in nature and is intended to depict the general arrangement of such uses and improvements on the Site. Accordingly, the ultimate layout, locations and sizes of the development and site elements depicted on the Rezoning Plan are graphic representations of the proposed development and site elements, and they may be altered or modified in accordance with the setback, yard, landscaping and tree save requirements set forth on this Rezoning Plan and the Development Standards, provided, however, that any such alterations and modifications shall be minor in nature and not materially change the overall design intent depicted on the Rezoning Plan.
- 5. Future amendments to the Rezoning Plan and/or these Development Standards may be applied for by the then owner(s) of the Site in accordance with the provisions of Chapter 6 of the Ordinance. Minor alterations to the Rezoning Plan are subject to Section 6.207 of the Ordinance.

### **II.Optional Provisions**

1. The Petitioner requests the ability to allow parking and maneuvering between building(s) and street(s) for existing parking and/or adaptive-reuse buildings, as generally depicted on the Rezoning Plan. Newly constructed buildings and parking areas shall not have parking or maneuvering between the building and street.

#### **III. Permitted Uses**

Subject to the restrictions below and Maximum Development provisions set forth under Section IV below, the Site may be devoted to any non-residential uses permitted by right or under prescribed conditions in the MUDD Zoning District, together with any incidental or accessory uses associated therewith.

<u>Prohibited Uses</u>: Car washes; Automobile Service Stations; EDEEs with accessory drive-through service windows.

## IV. Maximum Development and Restrictions

The Site shall contain a maximum of 430,000 square feet of non-residential uses, consisting of approximately 350,000 square feet of existing building area for adaptive reuse and 80,000 square feet of new building and/or building expansion area. A maximum of 68,000 square feet of the total square footage shall be devoted to retail, personal service and/or EDEE uses, the remainder shall be office and similar uses.

**a.** Building Height: The maximum building height for this Site shall be eighty (80) feet, however the maximum height for buildings fronting Berryhill Road shall be fifty-five (55) feet.

## A.Transportation

- 1. Vehicular access to the Site shall be as generally depicted on the Rezoning Plan. The placement and configuration of the vehicular access points are subject to any minor modifications required to accommodate final site and construction plans and designs and as required for approval by the Charlotte Department of Transportation (CDOT).
- 2. Petitioner shall dedicate all rights-of-way where necessary, in fee simple conveyance to the City of Charlotte prior to the issuance of the first new construction building certificate of occupancy for the development area for which the right(s)-of-way relates to. Rights-of-way shall be set at two (2) feet behind the back of sidewalk where feasible.
- 3. Unless stated otherwise herein, the Petitioner shall ensure that all transportation improvements as contemplated in this Rezoning Plan (excluding site planning and street section improvements made prior to rezoning approval) are substantially completed prior to the issuance of the first new construction building certificate of occupancy for the development area for which the transportation improvement(s) relates to.

## VI. Environmental Features

- 1. The Petitioner shall comply with the Charlotte City Council approved and adopted Post Construction Stormwater Ordinance. The location, size, and type of storm water management systems depicted on the Rezoning Plan are subject to review and approval as part of the full development plan submittal and are not implicitly approved with this rezoning. Adjustments may be necessary in order to accommodate actual storm water treatment requirements and natural site discharge points.
- 2. The Petitioner shall comply with the Charlotte Tree Ordinance.

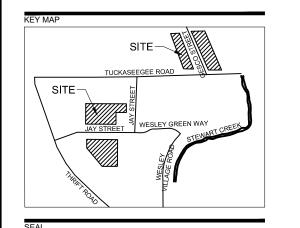
## VII. Binding Effect of the Rezoning Documents and Definitions

If this Rezoning Petition is approved, all conditions applicable to development of the Site imposed under the Rezoning Plan and these Development Standards will, unless amended in the manner provided under the Ordinance, be binding upon and inure to the benefit of the Petitioners and subsequent owners of the Site and their respective successors in interest and assigns.

Throughout these Development Standards, the terms, "Petitioner" and "Owner" or "Owners" shall be deemed to include the heirs, devisees, personal representatives, successors in interest and assigns of the Petitioner or the owner or owners of any part of the Site from time to time who may be involved in any future development thereof.

LandDesign.

223 NORTH GRAHAM STREET CHARLOTTE, NC 28202 704.333.0325 WWW.LANDDESIGN.COM NC ENG. FIRM LICENSE # C-0658



PETITIONER: THIRD AND URBAN TUCKASEEGEE AND GESCO REZONING PETITION NO. 2021-196 01/17/2022

LOWER TUCK -929 JAY STREET & 1018 JAY STREET REZONING

THIRD & URBAN

700 TUCKASEEGEE ROAD
CHARLOTTE, NC 28208

REVISION / ISSUANCE		
1	REZONING	11/02/2021
2	REZONING	01/17/2022
,	AM	
	CF RP	
SCALE NORTH		

VERT: HORZ: N/A

ORIGINAL SHEET SIZE: 24" X 36"

EEI IIILE

DEVELOPMENT STANDARDS

RZ-05