# **DEVELOPMENT STANDARDS**

April 22, 2021

#### A. General Provisions

- 1. These Development Standards form a part of the Rezoning Plan associated with the Rezoning Petition filed by Carolinas Properties, LLC (the "Petitioner") to accommodate the development of that approximately 4.801 acre site located on the east side of Marvin Road between Fruitland Road and Old Ardrey Kell Road, which site is more particularly depicted on the Rezoning Plan (the "Site"). The Site is comprised of Tax Parcel Nos. 223-271-47, 223-271-48, 223-271-49, 223-271-50, 223-271-51 and 223-271-52.
- 2. The development and use of the Site will be governed by the Rezoning Plan, these Development Standards and the applicable provisions of the City of Charlotte Zoning Ordinance (the "Ordinance").
- 3. Unless the Rezoning Plan or these Development Standards establish more stringent standards, the regulations established under the Ordinance for the UR-2 zoning district shall govern the development and 8. A minimum of 7 visitor parking spaces shall be provided on the Site. use of the Site.
- 4. The development depicted on the Rezoning Plan is schematic in nature and intended to depict the general arrangement of uses and improvements on the Site. Accordingly, the configurations, placements and sizes of the building footprints as well as the internal private drives/alleys and parking areas depicted on the Rezoning Plan are schematic in nature and, subject to the terms of these Development Standards and the Ordinance, are subject to minor alterations or modifications during the design development and construction document phases.
- 5. Future amendments to the Rezoning Plan and/or these Development Standards may be applied for by the then owner or owners of the Site in accordance with the provisions of Chapter 6 of the Ordinance. Alterations to the Rezoning Plan are subject to Section 6.207 of the Ordinance.
- B. Permitted Uses/Development Limitations

MB 30/451 VIRGINA KATZEN & DIEGO PAZO

LUT 9
MB 64/132
CHRISTINE DINOIA &
CONSTANTINE PANYOTIDIS
DB 19477/795
TAX #22327160
ZONE: R-3
USE: SF RESIDENTIAL

PROP. 8' VINYL

FRONT SETBACK-

LEFT TURN LANE-

100' STORAGE

18' FROM BACK OF CURB

EXIST. SIDEWALK WITH

PRIVACY FENCE

AT PROPERTY LINE

- 1. The Site may be devoted only to a residential community containing a maximum of 42 single family attached dwelling units and to any incidental and accessory uses relating thereto that are allowed in the UR-2 zoning district.
- 2. Single family detached dwelling units shall not be permitted on the Site.

#### C. Transportation

- Vehicular access to the Site shall be as generally depicted on the Rezoning Plan. The placement and configuration of the vehicular access points are subject to any minor modifications required to accommodate final site and construction plans and designs and to any adjustments required for approval by the Charlotte Department of Transportation ("CDOT") and/or the North Carolina Department of Transportation ("NCDOT").
- 2. As depicted on the Rezoning Plan, the Site will be served by internal private drives/alleys. Minor adjustments to the locations of the internal private drives/alleys shall be allowed during the construction permitting process.
- 3. Internal sidewalks and pedestrian connections shall be provided on the Site as generally depicted on the Rezoning Plan. The internal sidewalks may meander to save existing trees.
- 4. Prior to the issuance of a certificate of occupancy for the first new building constructed on the Site, Petitioner shall dedicate and convey to the City of Charlotte or to NCDOT as applicable (subject to a reservation for any necessary utility easements) those portions of the Site located immediately adjacent to Marvin Road as required to provide right of way measuring 35 feet from the existing centerline of Marvin Road, to the extent that such right of way does not already exist.

**STORMWATER** 

CONTROLS

- 5. Prior to the issuance of a certificate of occupancy for the first new building constructed on the Site, Petitioner shall dedicate and convey to the City of Charlotte or to NCDOT as applicable (subject to a reservation for any necessary utility easements) those portions of the Site located immediately adjacent to Old Ardrey Kell Road as required to provide right of way measuring 30 feet from the existing centerline of Old Ardrey Kell Road, to the extent that such right of way does not already exist.
- Petitioner shall install a southbound left turn lane on Marvin Road at the vehicular access point into the Site on Marvin Road as generally depicted on the Rezoning Plan. This left turn lane shall have 100 feet of
- 7. The vehicular access point on Old Ardrey Kell Road shall be limited to right-in, right-out movements. Petitioner shall construct a porkchop median within this vehicular access point and a concrete median on E. Old Ardrey Kell Road as generally depicted on the Rezoning Plan.
- Each driveway pad shall be at least 20 feet in length as measured from the back of curb to the garage face.
- 10. Petitioner will dedicate to the City of Charlotte via fee simple conveyance any additional right-of-way indicated on the Rezoning Plan as right-of-way to be dedicated, and the additional right-of-way will be dedicated prior to the issuance of a certificate of occupancy for the first new building constructed on the Site. The Petitioner will provide a permanent sidewalk easement for any of the proposed sidewalks located along the public streets located outside of the right-of-way. The permanent sidewalk easement will be located a minimum of two (2) feet behind the sidewalk where feasible.
- 11. All transportation improvements required to be constructed by Petitioner under these Development Standards, including the streetscape improvements, will be approved and constructed prior to the issuance of a certificate of occupancy for the first new building constructed on the Site.

30' LANDSCAPE AREA

PLANTED TO STANDARDS

MB 30/451 ROBERT & MARY RELLA

BLIII DING

-PROP. DRIVEWAY

TYPE II MODIFIED

- 1. The maximum height of Building 14, Building 15 and Building 16 shall be 39 feet.
- 2. The maximum height of all other buildings constructed on the Site shall be 48 feet.
- 3. Attached to the Rezoning Plan are a series of conceptual, architectural perspectives of the single family attached dwelling units to be constructed on the Site that are intended to depict the general conceptual architectural style and character of the single family attached dwelling units to be constructed on the Site. Accordingly, each single family attached dwelling unit to be constructed on the Site shall be designed and constructed so that it is substantially similar in appearance to one of the attached conceptual, architectural
- perspectives with respect to architectural style, design and character. Notwithstanding the foregoing, changes and alterations to the exterior of the single family attached dwelling units to be constructed on the Site that do not materially change the overall conceptual architectural style and character shall be permitted. 4. The side elevations of those single family attached dwelling units designated on the Rezoning Plan as Units
- 1, 10, 11, 20, 21, 28, 32 and 33 that face Marvin Road shall be substantially similar in appearance to the side elevations depicted on the elevation labeled as "Marvin Road Side Elevation" with respect to architectural style, design and character. Notwithstanding the foregoing, changes and alterations to the side elevations of these single family attached dwelling units that face Marvin Road that do not materially change the overall conceptual architectural style and character shall be permitted.
- The primary exterior building materials for the single family attached dwelling units to be constructed on the Site will be one of or a combination of portions of the following: brick veneer or similar masonry products, stone, manufactured stone and cementitious siding.
- 6. Vinyl, EIFS or masonite may not be used as an exterior building material on any single family attached

LOT 12 MB 30/451 MINA MEKHAEL

--- MAILBOX

BUILDING 6

BUILDING 5

PRIVATE ALLEY (CLDSM: 11.19B)

IMPROVED

BUILDING 4

PROP. 3.5' SCREEN WALI AT END OF ALLEY

8' PLANTING STRIP

6' SIDEWALK

- dwelling unit constructed on the Site. Notwithstanding the foregoing, vinyl may be utilized on windows, doors, garage doors, soffits, trim and railings.
- The actual sizes of the single family attached dwelling units/lots may vary from the sizes depicted on the
- 8. Each single family attached dwelling unit constructed on the Site shall have a two car garage.
- The finished floor elevation of each single family attached dwelling unit located within 15 feet of a public sidewalk shall be a minimum of 12 inches above the average sidewalk grade of the public sidewalk.
- 10. Walkways shall be provided to connect all residential entrances to sidewalks fronting public streets.

## Streetscape and Landscaping

- 1. A minimum 8 foot wide planting strip and a minimum 6 foot wide sidewalk shall be installed along the Site's frontages on Marvin Road and Old Ardrey Kell Road as generally depicted on the Rezoning Plan. The sidewalks may be located in a sidewalk utility easement.
- A minimum 30 foot wide tree save and landscape area shall be established along the Site's northern and eastern boundary lines as more particularly depicted on the Rezoning Plan. At a minimum, this 30 foot wide tree save and landscape area shall meet the tree and shrub requirements of a Class C buffer. If the existing trees and shrubs located within this 30 foot wide tree save and landscape area do not meet the tree and shrub requirements of a Class C buffer, then Petitioner shall plant and install supplemental trees and shrubs to bring the 30 foot wide tree save and landscape area into compliance with the tree and shrub requirements of a Class C buffer.
- 3. A vinyl, opaque fence will be installed along the boundary of the Site within the minimum 30 foot wide tree save and landscape area as depicted on the Rezoning Plan. The design of this vinyl, opaque fence shall be substantially similar in appearance to Option 1 or Option 2 on the fence detail on the Rezoning Plan. I Improved Open Space Areas The height of this vinyl, opaque fence shall be the maximum height allowed under the Ordinance (8 feet or 6 feet as allowed under the Ordinance).
- 4. The vinyl, opaque fence described above in paragraph E.3 shall be installed prior to the commencement of grading activities on the Site.

# Lighting

- All freestanding lighting fixtures installed on the Site by Petitioner (excluding street lights, lower, decorative lighting that may be installed along the driveways, private alleys, sidewalks and walkways and landscaping lighting) shall be fully capped and shielded and the illumination downwardly directed so that direct illumination does not extend past any property line of the Site.
- 2. The maximum height of any freestanding lighting fixture installed on the Site by Petitioner, including its 2 base, shall not exceed 16 feet.

### G. Environmental

STORMWATER

CONTROLS

MB 30/451 BRIAN & BRANDI COPE

- 1. Development of the Site shall comply with the City of Charlotte Tree Ordinance.
- 2. Petitioner shall comply with the Charlotte City Council approved and adopted Post Construction Stormwater Ordinance.
- The location, size, and type of storm water management systems depicted on the Rezoning Plan are subject to review and approval as part of the full development plan submittal and are not implicitly approved with this rezoning. Adjustments may be necessary in order to accommodate actual storm water

-PROP. 8' VINYL

PRIVACY FENCE AT PROPERTY LINE JAMES & LIŚA CANDON

PRIVATE ALLEY

(CLDSM: 11.19B)

BUILDING 11

CONCRETE

FRONT SETBACK'FROM BACK OF CURB

BUILDING 1

IMPROVED OPEN SPACE

-R/W DEDICATION

35' FROM CENTERLINE

#### treatment requirements and natural site discharge points.

- For adjoining parcels receiving storm water discharge the petitioner shall analyze the adequacy of the existing storm water conveyance on the adjoining parcels to the nearest public R/W. If the existing storm water conveyance on the adjoining parcels is found to be inadequate, the Petitioner shall make a good faith effort with the property owner(s) to improve the storm water conveyance or mitigate the storm water discharge onto the adjoining parcels.
- 5. Roll out trash and recycling containers for individual dwelling units shall be utilized. The dumpster and recycling area depicted on the Rezoning Plan is shown for the purpose of meeting the requirements for a conditional rezoning plan. The dumpster and recycling area depicted on the Rezoning Plan shall be converted to open space at the time the Site is developed.

# Construction Hours

- 1. Construction activities conducted on the Site on Mondays, Tuesdays, Wednesdays, Thursdays or Fridays may not commence prior to 7:00 AM and must cease by 7:00 PM. Notwithstanding the foregoing, these time restrictions shall not apply to interior construction activities that are conducted within an enclosed
- Construction activities conducted on the Site on Saturdays may not commence prior to 8:00 AM and must cease by 7:00 PM. Notwithstanding the foregoing, these time restrictions shall not apply to interior construction activities that are conducted within an enclosed building.
- Construction activities may not be conducted on the Site on Sundays.
- 1. Each of the three improved open space areas on the Site shall contain, at a minimum, hardscape, landscaping and seating.
- 2. The total combined size of the three improved open spaces areas on the Site shall be a minimum of 7,500
- J. Binding Effect of the Rezoning Documents and Definitions
- If this Rezoning Petition is approved, all conditions applicable to the use and development of the Site imposed under these Development Standards and the Rezoning Plan will, unless amended in the manner provided under the Ordinance, be binding upon and inure to the benefit of Petitioner and the current and subsequent owners of the Site and their respective successors in interest and assigns.
- Throughout these Development Standards, the term "Petitioner" shall be deemed to include the heirs, devisees, personal representatives, successors in interest and assigns of Petitioner or the owner or owners of the Site from time to time who may be involved in any future development thereof.

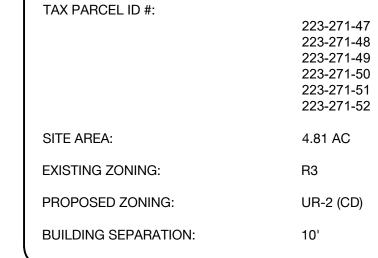
PROP DRIVEWAY TYPE II MODIFIED

2.5' CURB & GUTTER

-8' PLANTING STRIF

6' SIDEWALK





**(1)** 

DESIGN

**PARTNERS** 

P 704.334.3303

F 704.334.3305

1213 w morehead st., suite 450

charlotte, nc 28208

nc firm no: P-0418

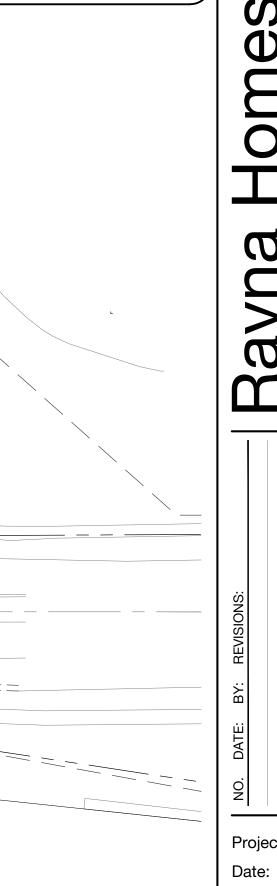
sc coa no: C-03044

Properti

as

urbandesignpartners.com

Project No: 20-067 Date: 01.25.2021 Designed By: udp Checked By: udp Sheet No:



PROP. 3.5' SCREEN WALL

IMPROVED OPEN SPACE

**BUILDING 9** 

MARVIN ROAD (SR 3635) NCDOT PUBLIC R/W SPEED LIMIT: 45 MPH

MARK & MARISA GRUMBACH

POTENTIAL SOLID WASTE &

SIDEWALK ALONG -

RECYCLING AREAS

10' REAR YARD

**REZONING PETITION: 2021-023** 

2.5' CURB & GUTTER

PROP. 3.5' SCREEN WALL
















REPRESENTATIVE IMAGES OF FENCE ALONG PROPERTY LINE

REZONING PETITION: 2021-023



Conceptual Elevations

Marvin Road Charlotte, NC



Date: 01.25.2021
Designed By: udp
Checked By: udp
Sheet No:

RZ-1.1