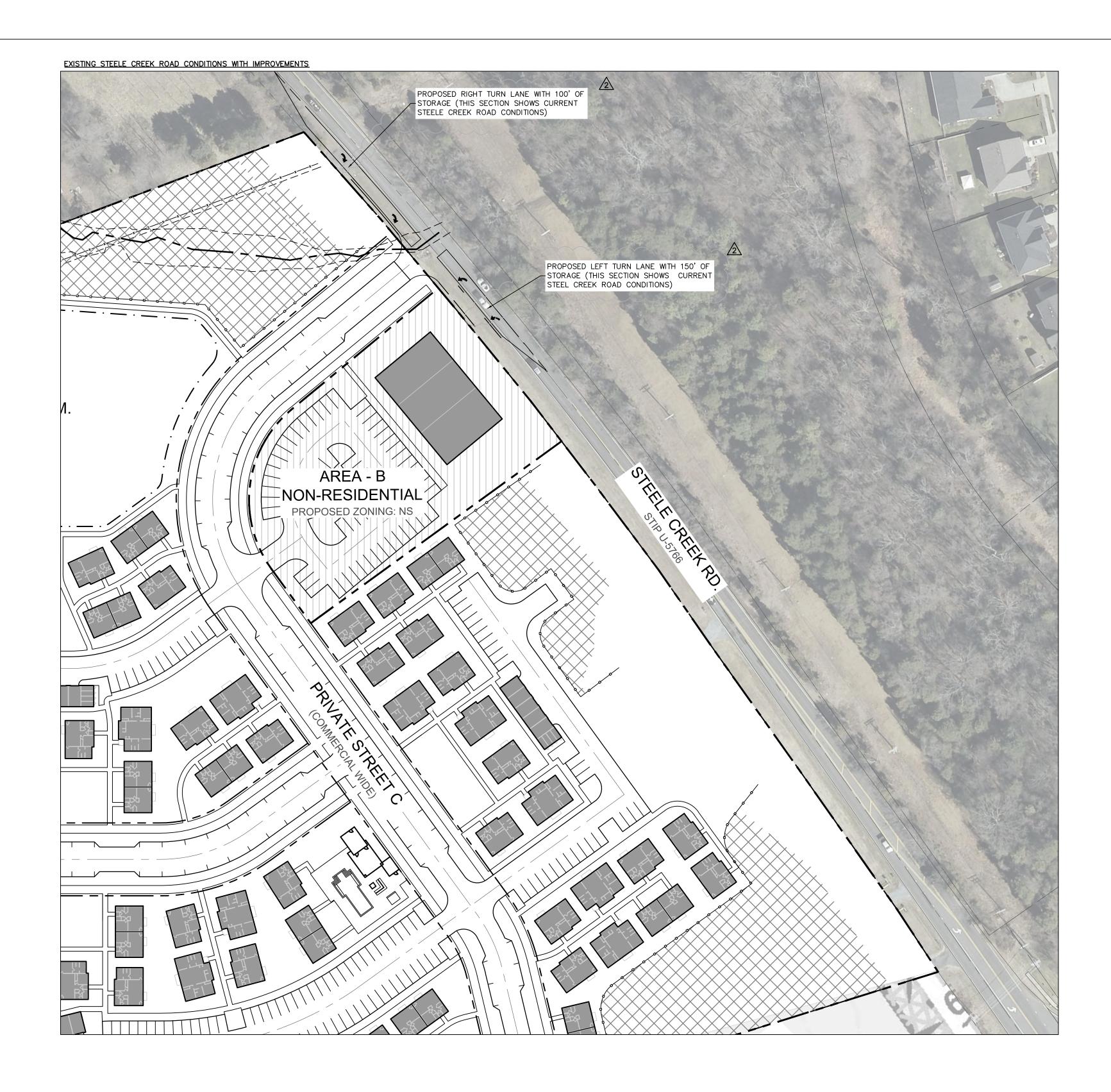

(		
	SITE DEVELOPMENT DATA: PRAME DEVELOPMENT DATA: HAOREAGE: 1: 25.46 ACRES TAX PARCEL #S: 199-061-18; 199-061-20; 199-061-09 EXISTING ZONING: R-3 PROPOSED ZONING: MX 2 (INNOV) AND NSTY COUNCIL EXISTING USES: RESIDENTIAL PROPOSED USE	<ul> <li>B. <u>IRANSPORTATION IMPROVEMENTS</u>. THE PETITIONER WILL CONSTRUCT REQUIRED ROADWAY IMPROVEMENTS LISTED BELOW AND PROVIDE ANY REQUIRED SIDEWALK AND UTILITY EASEMENTS NEEDED FOR THESE IMPROVEMENTS PRIOR TO THE ISSUANCE OF THE FIRST CERTIFICATE OF OCCUPANCY WITHIN EACH DEVELOPMENT AREA WHERE THE IMPROVEMENTS ARE PROVIDED, SUBJECT TO THE PETITIONER'S ABILITY TO REQUEST THAT CDOT OR NCDOT ALLOW A BOND TO BE POST FOR ANY ROADWAY IMPROVEMENTS NOT FINALIZED AT THE TIME OF THE ISSUANCE OF THE CERTIFICATE OF OCCUPANCY, AS ALLOWED BY CITY REGULATIONS.</li> <li>I. PETITIONER SHALL PROVIDE A LEFT HAND TURN WITH 150 FEET OF STORAGE, AND A RIGHT TURN LANE WITH 100 FEET OF STORAGE, ON STEELE CREEK ROAD AT THE INTERACTION WITH PRIVATE STREET C.</li> </ul>
	<ul> <li>MAXIMUM GROSS SQUARE FEET/ UNITS OF DEVELOPMENT: A MAXIMUM OF 160 DETACHED AND ATTACHED FOR-RENT DWELLING UNITS AS ALLOWED BY THE MX-2 ZONING DISTRICT SUBJECT TO THE INNOVATIVE PROVISIONS BELOW; AND A MAXIMUM OF 7,700 SQUARE FEET OF RETAIL AND/OR OFFICE USES AS ALLOWED BY THE NS ZONING DISTRICT.</li> <li>MAXIMUM BUILDING HEIGHT: PERMITTED BY THE ORDINANCE.</li> </ul>	5. ACCESS AND PEDESTRIAN CIRCULATION. A. ACCESS TO THE SITE WILL BE FROM STEELE CREEK ROAD AND FROM THE PROPOSED PUBLIC STREETS AS GENERALLY DEPICTED ON <u>SHEET RZ2.</u>
	<ul> <li>PARKING: AS REQUIRED BY THE ORDINANCE.</li> <li>SETBACKS &amp; YARDS: SHALL BE AS REQUIRED BY THE ORDINANCE OR DESCRIBED IN THE ( DEVELOPMENT STANDARDS AND GENERALLY DEPICTED ON THE REZONING PLAN.</li> <li>1. GENERAL PROVISIONS;</li> </ul>	B.THE NUMBER AND LOCATION OF ACCESS POINTS TO THE INTERNAL PUBLIC/PRIVATE STREET AND DRIVES WILL BE DETERMINED DURING THE BUILDING PERMIT PROCESS AND THEREAFTER ADDITIONAL OR FEWER DRIVEWAYS AND/OR ADDITIONAL STREETS MAY BE INSTALLED OR REMOVED WITH APPROVAL FROM APPROPRIATE GOVERNMENTAL AUTHORITIES SUBJECT TO APPLICABLE STATUTES, ORDINANCES AND REGULATIONS.
	A. SITE LOCATION. THESE DEVELOPMENT STANDARDS, THE TECHNICAL DATA SHEET, SCHEMATIC SITE PLAN, AND RELATED GRAPHICS FORM THE REZONING PLAN (COLLECTIVELY REFERRED TO AS THE <u>REZONING PLAN</u> ) ASSOCIATED WITH THE REZONING PETITION FILED BY MILL CREEK RESIDENTIAL, (THE <u>PETITIONER</u> ) TO ACCOMMODATE DEVELOPMENT OF A RESIDENTIAL COMMUNITY ON THE APPROXIMATELY 25.46 ACRE SITE LOCATED ON STEELE CREEK ROAD (THE <u>SITE</u> ).	C.THE ALIGNMENT OF THE INTERNAL VEHICULAR CIRCULATION AND DRIVEWAYS MAY BE MODIFIED BY THE PETITIONER TO ACCOMMODATE CHANGES IN TRAFFIC PATTERNS, PARKING LAYOUTS AND ANY ADJUSTMENTS REQUIRED FOR APPROVAL BY CDOT IN ACCORDANCE WITH PUBLISHED STANDARDS.
	B. ZONING DISTRICTS/ORDINANCE. DEVELOPMENT OF THE SITE WILL BE GOVERNED BY THE REZONING PLAN AS WELL AS THE APPLICABLE PROVISIONS OF THE CITY OF CHARLOTTE ZONING ORDINANCE (THE "ORDINANCE"). UNLESS THE REZONING PLAN MODIFIES THE STANDARDS UNDER THE INNOVATIVE PROVISIONS OR MORE STRINGENT STANDARDS AS PART OF THE CONDITIONAL SITE PLAN, THE REGULATIONS ESTABLISHED UNDER THE ORDINANCE FOR THE MX-2 AND NS ZONING CLASSIFICATIONS SHALL GOVERN ALL DEVELOPMENT TAKING PLACE ON THE SITE, SUBJECT TO THE PROVISIONS PROVIDED BELOW.	6. <u>GENERAL ARCHITECTURAL STANDARDS AND PARKING LOCATION RESTRICTIONS:</u> A. THE COMMERCIAL NONRESIDENTIAL BUILDINGS CONSTRUCTED ON THE SITE MAY USE A VARIETY OF BUILDING MATERIALS. THE BUILDING MATERIALS USED FOR BUILDINGS (OTHER THAN STRUCTURED PARKING FACILITIES, IF ANY) WILL BE A COMBINATION OF THE FOLLOWING: GLASS, BRICK, STONE, SIMULATED STONE, PRE-CAST STONE, PRECAST CONCRETE, SYNTHETIC STONE, STUCCO, CEMENTITIOUS SIDING (SUCH AS HARDY-PLANK), EIFS OR WOOD. VINYL AS A PRIMARY BUILDING MATERIAL WILL NOT BE ALLOWED EXCEPT ON WINDOWS, BALCONY RAILINGS, ON TRIM ELEMENTS, AND SOFFITS.
	AREAS, SIDEWALKS, STRUCTURES AND BUILDINGS, BUILDING ELEVATIONS, DRIVEWAYS, STREETS, DEVELOPMENT AREAS (AS DEFINED BELOW), OPEN SPACE AREAS AND OTHER DEVELOPMENT MATTERS AND SITE ELEMENTS (COLLECTIVELY THE 'DEVELOPMENT/SITE ELEMENTS') SET FORTH ON THE REZONING PLAN SHOULD BE REVIEWED IN CONJUNCTION WITH THE PROVISIONS OF THESE DEVELOPMENT STANDARDS. THE LAYOUT, LOCATIONS, SIZES AND FORMULATIONS OF THE DEVELOPMENT/SITE ELEMENTS DEPICTED ON THE REZONING PLAN ARE GRAPHIC REPRESENTATIONS OF THE DEVELOPMENT/SITE ELEMENTS PROPOSED. CHANGES TO THE REZONING PLAN NOT ANTICIPATED BY THE REZONING PLAN WILL BE REVIEWED AND APPROVED AS ALLOWED BY SECTION 6.207 OF THE ORDINANCE. SINCE THE PROJECT HAS NOT UNDERGONE THE DESIGN DEVELOPMENT AND CONSTRUCTION PHASES, IT IS INTENDED THAT THIS REZONING PLAN PROVIDE FOR FLEXIBILITY IN ALLOWING SOME ALTERATIONS OR MODIFICATIONS FROM THE GRAPHIC REPRESENTATIONS OF THE DEVELOPMENT/SITE ELEMENTS. THEREFORE, THERE MAY BE INSTANCES WHERE MINOR	<ul> <li>B. RESIDENTIAL BUILDINGS SHALL ADHERE TO THE FOLLOWING STANDARDS:</li> <li>I. PETITIONER SHALL PROVIDE BLANK WALL PROVISIONS THAT LIMIT THE MAXIMUM BLANK WALL EXPANSE TO 20' ON ALL BUILDING LEVELS, INCLUDING BUT NOT LIMITED TO DOORS, WINDOWS, AWNINGS, MATERIAL OR COLOR CHANGES, AND/OR ARCHITECTURAL DESIGN ELEMENTS.</li> <li>II. THE FRONT ELEVATION OF EACH DWELLING UNIT SHALL HAVE WINDOWS OR OTHER ARCHITECTURAL DETAILS THAT LIMIT THE MAXIMUM BLANK WALL EXPANSE TO 15 FEET ON EACH LEVEL OF THE DWELLING UNIT.</li> <li>III. UNITS WITH GARAGES WILL NOT BE ALLOWED TO HAVE INDIVIDUAL DRIVEWAYS FROM NETWORK REQUIRED STREETS (PUBLIC OR PRIVATE). UNITS WITH GARAGES MAY HAVE ACCESS AND FRONT ON AN ALLEY OR NON-NETWORK PUBLIC OR PRIVATE STREET.</li> <li>IV. USABLE PORCHES AND/OR STOOPS SHALL FORM A PREDOMINANT FEATURE OF THE</li> </ul>
	MODIFICATIONS WILL BE ALLOWED WITHOUT REQUIRING THE ADMINISTRATIVE AMENDMENT PROCESS PER SECTION 6.207 OF THE ORDINANCE. THESE INSTANCES WOULD INCLUDE CHANGES TO GRAPHICS IF THEY ARE: I. EXPRESSLY PERMITTED BY THE REZONING PLAN (IT IS UNDERSTOOD THAT IF A MODIFICATION IS EXPRESSLY PERMITTED BY THE REZONING PLAN IT IS DEEMED A MINOR MODIFICATION FOR THE PURPOSES OF THESE DEVELOPMENT STANDARDS); OR II. MINOR AND DO NOT MATERIALLY CHANGE THE OVERALL DESIGN INTENT DEPICTED ON THE REZONING PLAN.	BUILDING DESIGN AND BE LOCATED ON THE FRONT AND/OR SIDE OF THE BUILDING WHEN POSSIBLE. USABLE FRONT PORCHES, WHEN PROVIDED, SHOULD BE COVERED AND BE AT LEAST 5 FEET DEEP. STOOPS AND ENTRY-LEVEL PORCHES MAY BE COVERED BUT SHOULD NOT BE ENCLOSED. STOOPS ARE NOT REQUIRED TO BE 5' MINIMUM DEPTH BUT SHALL HAVE A COVERING OVER THE ENTRY DOOR. PORCHES AND STOOPS FRONTING ON THE INTERIOR PRIVATE STREETS AND PARKING AFEAS WILL BE LOCATED BEHIND THE SIDEWALK. UNITS WITH FRONTAGE ONLY ON THE INTERNAL PARKING AREAS OR PRIVATE ALLEYS ARE NOT REQUIRED TO PROVIDE A PORCH OR A STOOP. 7. STREETSCAPE. LANDSCAPING AND BUFFER:
<u> </u>	THE PLANNING DIRECTOR WILL DETERMINE IF SUCH MINOR MODIFICATIONS ARE ALLOWED PER THIS AMENDED PROCESS, AND IF IT IS DETERMINED THAT THE ALTERATION DOES NOT MEET THE CRITERIA DESCRIBED ABOVE, THE PETITIONER SHALL THEN FOLLOW THE ADMINISTRATIVE AMENDMENT PROCESS PER SECTION 6.207 OF THE ORDINANCE; IN EACH INSTANCE, HOWEVER, SUBJECT TO THE RETITIONER'S APPEAL RIGHTS SET FORTH IN THE ORDINANCE. 2. PERMITTED USES AND DEVELOPMENT AREA LIMITATIONS:	<ul> <li>DIRECTSOALLY CANDOCATING AND DOTTEN.</li> <li>D.SETBACK AND YARDS AS REQUIRED BY THE STANDARDS OF THE MX-2 ZONING DISTRICT IN DEVELOPMENT AREA A AND THE NS ZONING DISTRICT IN DEVELOPMENT AREA B, UNLESS MODIFIED BY THE INNOVATIVE PROVISIONS WILL BE PROVIDED.</li> <li>E.A TWELVE (12) FOOT SHARED USE PATH ALONG THE SITE'S FRONTAGE OF STEELE CREEK ROAD SHALL BE PROVIDED.</li> </ul>
	<ul> <li>A. DEVELOPMENT OF THE SITE SHALL BE PERMITTED AS FOLLOWS: <ol> <li>DEVELOPMENT AREA A: A MAXIMUM OF 160 ATTACHED AND/OR DETACHED DWELLING UNITS AS ALLOWED BY THE MX-2 ZONING DISTRICT AND THE INNOVATIVE PROVISIONS BELOW ARE ALLOWED ON THE SITE. THE UNITS WILL BE FOR RENT.</li> <li>DEVELOPMENT AREA B: A MAXIMUM OF 7,700 SQUARE FEET OF RETAIL AND/OR OFFICES USES AS ALLOWED BY THE NS ZONING DISTRICT. THE FOLLOWING USES ARE PROHIBITED: <ul> <li>ACCESSORY DRIVE-THROUGHS,</li> <li>AUTOMOBILE SERVICE STATIONS,</li> <li>EQUIPMENT RENTAL AND LEASING, WITHIN AN ENCLOSED BUILDING,</li> <li>FUNERAL HOMES AND EMBALMING,</li> <li>TATTOO ESTABLISHMENT</li> </ul> </li> </ol></li></ul>	<ul> <li>F. ALONG THE SITE'S INTERNAL PUBLIC STREETS, THE PETITIONER WILL PROVIDE A SIDEWALK AND A CROSS-WALK NETWORK THAT LINKS ALL OF THE PRINCIPAL BUILDINGS ON THE SITE WITH ONE ANOTHER BY WAY OF LINKS TO SIDEWALKS ALONG THE ABUTTING PUBLIC OR PRIVATE STREETS AND/OR OTHER PEDESTRIAN FEATURES. THE MINIMUM WIDTH FOR THESE INTERNAL SIDEWALKS WILL BE A MINIMUM OF SIX (6) FEET.</li> <li>8. ENVIRONMENTAL FEATURES</li> <li>A. THE LOCATION, SIZE, AND TYPE OF STORM WATER MANAGEMENT SYSTEMS DEPICTED ON THE REZONING PLAN ARE SUBJECT TO REVIEW AND APPROVAL AS PART OF THE FULL DEVELOPMENT PLAN SUBMITTAL AND ARE NOT IMPLICITLY APPROVED FROM AND ENGINEERING PERSPECTIVE WITH THIS REZONING. ADJUSTMENTS MAY BE NECESSARY IN ORDER TO THE PROVIDE A SUBMERTINE AND APPROVED FROM AND ENGINEERING PERSPECTIVE WITH THIS REZONING.</li> </ul>
	B. <u>WORKFORCE HOUSING</u> : THE PETITIONER SHALL VOLUNTARILY PROVIDE A WORKFORCE HOUSING PROGRAM TO ENSURE THAT SOME RESIDENTIAL UNITS ARE REASONABLY PRICED FOR PERSONS EARNING LESS THAN THE AREA MEDIAN INCOME (AMI). THE PETITIONER SHALL ENSURE THAT NO FEWER THAN 16 OF THE UNITS LOCATED ON THE SITE (EQUAL TO 10% OF THE TOTAL NUMBER OF UNITS ALLOWED ON THE SITE), FOR A PERIOD OF NOT LESS THAN 7 YEARS, MAINTAIN MONTHLY RENTS THAT ARE INCOME RESTRICTED FOR HOUSEHOLDS EARNING 80% OR LESS AS DEFINED BY THE AMI. 3. <u>INNOVATIVE PROVISIONS:</u>	ACCOMMODATE ACTUAL STORM WATER TREATMENT REQUIREMENTS AND NATURAL SITE DISCHARGE POINTS. B. THE SITE WILL COMPLY WITH THE REQUIREMENTS OF THE CITY OF CHARLOTTE TREE ORDINANCE AND THE CITY POST CONSTRUCTION STORMWATER ORDINANCE FOR EACH RESPECTIVE ZONING DISTRICT. C. PCO REQUIRED OPEN SPACE MAY BE COMBINED INTO OVERALL REZONING BOUNDARY IN EVENT THE PROJECT IS PHASED OR PERMITTED SEPARATELY FOR EACH RESPECTIVE ZONING DISTRICT.
	<ul> <li>AS PART OF THE APPROVAL OF THIS PETITION, THE PETITIONER SEEKS THE FOLLOWING INNOVATIVE PROVISIONS:</li> <li>A. STREET TYPE AND CONSTRUCTION STANDARDS <ol> <li>INTERNAL PRIVATE STREETS SHALL HAVE PUBLIC ACCESS EASEMENTS.</li> </ol> </li> <li>II. THE SECTION OF THESE ROADS WILL BE TWO 10' LANES, 2'6" CURB AND GUTTER. TOTAL BACK OF CURB TO BACK OF CURB – 25'</li> <li>III. NO MINIMUM LOT SIZE</li> <li>IV. NO MINIMUM LOT WIDTH</li> <li>V. A MINIMUM BUILDING SEPARATION OF SEVEN (7) FEET MUST BE MAINTAINED</li> <li>B. PUBLIC STREET FRONTAGE <ol> <li>NOT REQUIRED FOR INDIVIDUAL UNITS. FRONTAGE WILL BE REVIEWED AS ONE UNIFIED DEVELOPMENT (TO ADDRESS THE ISSUE THAT EVERY LOT MUST ABUT A STREET)</li> </ol> </li> <li>II. INDIVIDUAL UNITS WILL NOT BE REQUIRED TO HAVE FRONTAGE ON PRIVATE STREETS.</li> </ul>	<ul> <li>D. DEVELOPMENT WITHIN ANY SWIM/PCSO BUFFER SHALL BE COORDINATED WITH AND SUBJECT TO APPROVAL BY CHARLOTTE-MECKLENBURG STORM WATER SERVICES AND MITIGATE IF REQUIRED BY CITY ORDINANCE. PETITIONER ACKNOWLEDGES INTERMITTENT/PERENNIAL STREAM DELINEATION REPORTS ARE SUBJECT TO REVIEW AND APPROVAL UPON SUBMISSION OF DEVELOPMENT PLANS FOR PERMITTING AND ARE NOT APPROVED WITH REZONING DECISIONS.</li> <li>E. A MINIMUM OF 0.5 ACRES OF OPEN SPACE SHALL BE PROVIDED AS SMALL PARKS THROUGHOUT THE COMMUNITY. THESE AREAS SHALL BE MAINTAINED AS OPEN LAWNS AND MAY BE IMPROVED WITH SEATING AREAS AND/OR LANDSCAPING.</li> <li>9. OPEN SPACE:</li> <li>A. A MINIMUM OF 10% OF THE SITE WILL BE SET ASIDE AS COMMON OPEN SPACE AS REQUIRED BY THE MX-2 ZONING DISTRICT. AREAS OF THE REQUIRED COMMON OPEN SPACE AMENITIES. SUCH AMENITIES MAY INCLUDE BENCHES, SEAT WALLS, PLAY EQUIPMENT, TRAILS, IMPROVED LANDSCAPING, GRILLING</li> </ul>
	<ul> <li>III. ALL UNITS WILL COMPLY WITH THE 400' RULE (ALL UNITS WITHIN 400' OF A PUBLIC OR PRIVATE STREET)</li> <li>C. SETBACKS AND YARDS</li> <li>I. REDUCTION OF SETBACK ALONG PRIVATE STREET A TO SIXTEEN (16) FEET AS MEASURED FROM BACK OF CURB</li> <li>II. PUBLIC STREET B AND PRIVATE STREET C TO HAVE A SETBACK OF FOURTEEN (14) FEET</li> <li>FROM BACK OF CURB (EIGHT (8) FOOT PLANTING STRIP, SIX (6) FOOT SIDEWALK)</li> <li>III. ALL YARDS AND SETBACKS WILL BE PROVIDED FOR THE OVERALL PARCEL AND NOT</li> <li>APPLIED TO INDIVIDUAL UNITS. IN THIS CASE: <ul> <li>STEELE CREEK ROAD - THIRTY (30) FOOT SETBACK</li> <li>NO OTHER SETBACKS WILL BE PROVIDED</li> <li>A MINIMUM FIVE (5) FOOT SIDE YARD SHALL BE PROVIDED</li> </ul> </li> <li>4. TRANSPORTATION IMPROVEMENTS: <ul> <li>I. CDOT AND NCDOT STANDARDS.</li> <li>ALL PUBLIC ROADWAY IMPROVEMENTS WILL BE SUBJECT TO THE STANDARDS AND CRITERIA OF CDOT AND NCDOT, AS APPLICABLE, TO THE ROADWAY</li> </ul> </li> </ul>	<ul> <li>AREAS AND/OR OTHER FEATURES TO ENCOURAGE GATHERING OR USE OF OUTDOOR AREAS.</li> <li>10. SIGNAGE: <ul> <li>A. SIGNAGE AS ALLOWED BY THE ORDINANCE MAY BE PROVIDED.</li> </ul> </li> <li>11. LIGHTING: <ul> <li>A. ALL NEW LIGHTING SHALL BE DECORATIVE, CAPPED, AND DOWNWARDLY DIRECTED.</li> </ul> </li> <li>12. AMENDMENTS TO THE REZONING PLAN: <ul> <li>A. FUTURE AMENDMENTS TO THE REZONING PLAN (WHICH INCLUDES THESE DEVELOPMENT STANDARDS) MAY BE APPLIED FOR BY THE THEN OWNER OR OWNERS OF THE APPLICABLE DEVELOPMENT AREA OR PORTION OF THE SITE AFFECTED BY SUCH AMENDMENT IN ACCORDANCE WITH THE PROVISIONS HEREIN AND OF CHAPTER 6 OF THE ORDINANCE.</li> </ul> </li> <li>13. BINDING EFFECT OF THE REZONING APPLICATION:</li> </ul>
TEEL CREEK RSE DWG ORG - PLOT SHEETS PL-RZ.DWG6 /14/2022 2:4	IMPROVEMENTS WITHIN THEIR RESPECTIVE ROAD SYSTEM AUTHORITY. IT IS UNDERSTOOD THAT SUCH IMPROVEMENTS MAY BE UNDERTAKEN BY THE PETITIONER ON ITS OWN OR IN CONJUNCTION WITH OTHER DEVELOPMENT OR ROADWAY PROJECTS TAKING PLACE WITHIN THE BROAD SOUTHWESTERN MECKLENBURG AREA, BY WAY OF A PRIVATE/PUBLIC PARTNERSHIP EFFORT OR OTHER PUBLIC SECTOR PROJECT SUPPORT. II. <u>RIGHT-OF-WAY CONVEYANCE</u> . IF APPLICABLE BUT ONLY TO THE EXTENT APPLICABLE, THE PETITIONER WILL DEDICATE VIA FEE SIMPLE CONVEYANCE ANY ADDITIONAL RIGHT-OF-WAY INDICATED ON THE REZONING PLAN AS RIGHT-OF-WAY TO BE DEDICATED, THE ADDITIONAL RIGHT-OF-WAY WILL BE DEDICATED PRIOR TO THE ISSUANCE OF THE FIRST CERTIFICATE OF OCCUPANCY. PETITIONER WILL PROVIDE A PERMANENT SIDEWALK UTILITY EASEMENT FOR ANY OF THE PROPOSED SIDEWALKS/MULTI-USE PATH LOCATED ALONG THE PUBLIC STREETS LOCATED OUTSIDE OF THE RIGHT-OF-WAY WHERE ROW DEDICATION IS NOT PROVIDED. THE PERMANENT SIDEWALK WHERE FEASIBLE. A MINIMUM OF FIFTY (50) FEET OF RIGHT-OF-WAY WILL BE DEDICATED AND CONVEYED TO CDOT/NCDOT IN ACCORDANCE WITH THE CROSS SECTION ASSOCIATED WITH STIP U-5766 ALONG THE SITE'S FRONTAGE FROM THE CENTERLINE OF STEELE CREEK RD.	A. IF THIS REZONING PETITION IS APPROVED, ALL CONDITIONS APPLICABLE TO THE DEVELOPMENT OF THE SITE IMPOSED UNDER THE REZONING PLAN WILL, UNLESS AMENDED IN THE MANNER PROVIDED HEREIN AND UNDER THE ORDINANCE, BE BINDING UPON AND INURE TO THE BENEFIT OF THE PETITIONER AND SUBSEQUENT OWNERS OF THE SITE AND THEIR RESPECTIVE HEIRS, DEVISEES, PERSONAL REPRESENTATIVES, SUCCESSORS IN INTEREST OR ASSIGNS.



Copyright © 2022 Design Resource Group, PA This plan or drawing and any accompanying documents or calculations are the property of Design Resource Group, PA; and are intended solely for the use of the recipient noted. No third party use or modification is permitted without written authorization.





## **REZONING PETITION** FOR PUBLIC HEARING 2021-249

**REZONING DOCUMENTS** 





## DEVELOPMENT STANDARDS

SCALE: N.T.S.

PROJECT #: DRAWN BY: CHECKED BY:

JUNE 8, 2022

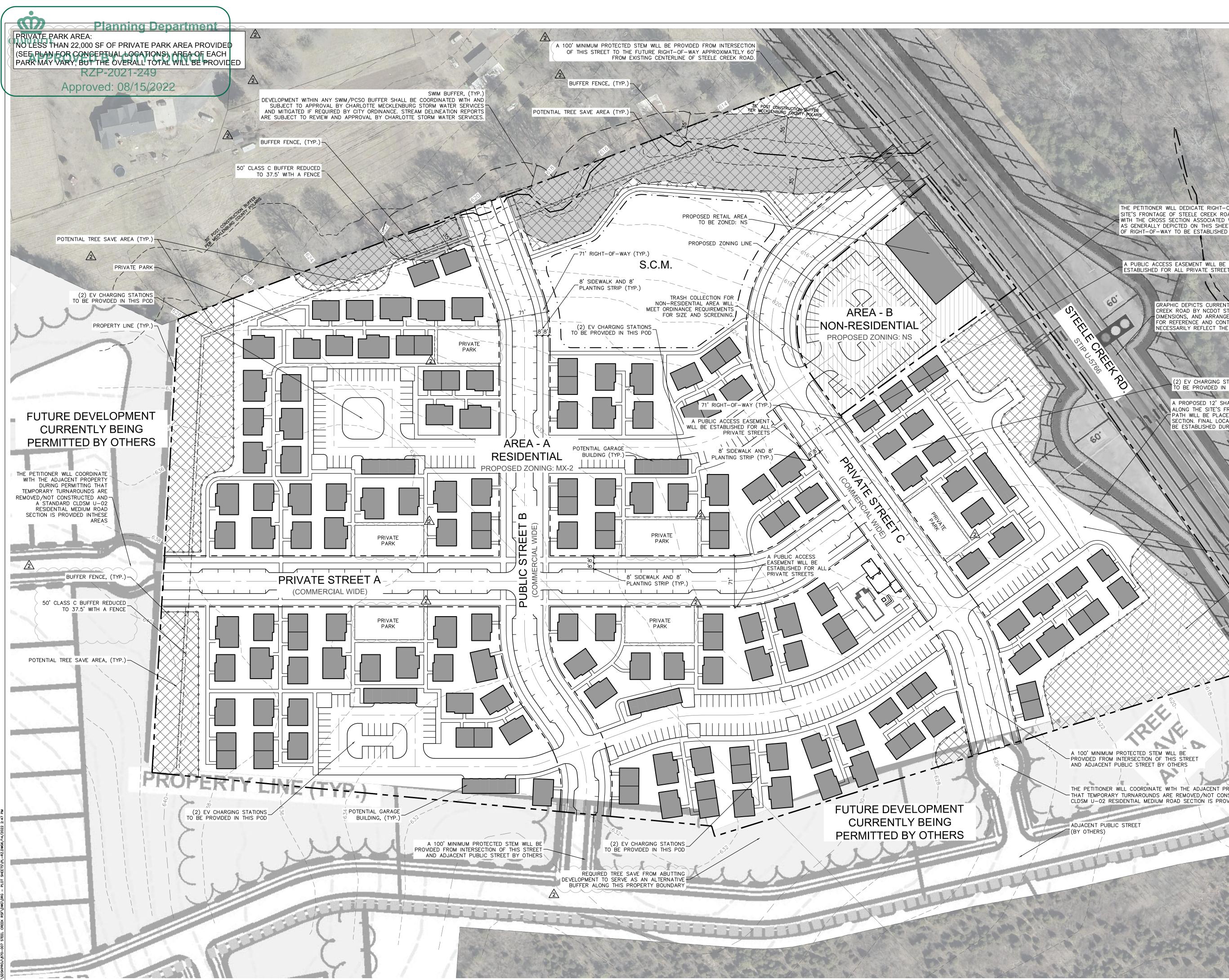
870-007

DK

ΤH

**REVISIONS**:


1. PER STAFF COMMENTS 04.11.22 2. PER STAFF COMMENTS 04.28.22 3. PER STAFF COMMENTS 05.25.22





LANDSCAPE ARCHITECTURE CIVIL ENGINEERING TRANSPORTATION PLANNING

2459 Wilkinson Blvd, Ste 200 Charlotte, NC 28208 704.343.0608 W www.drgrp.com

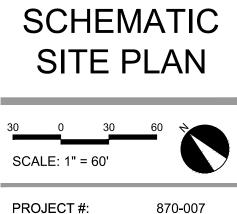


## **REZONING PETITION** FOR PUBLIC HEARING 2021-249

**REZONING DOCUMENTS** 



2 MILL



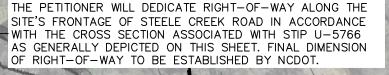


JUNE 8, 2022

**REVISIONS**:

DRAWN BY: CHECKED BY:

1. PER STAFF COMMENTS 04.11.22 2.PER STAFF COMMENTS 04.28.22



A PUBLIC ACCESS EASEMENT WILL BE ESTABLISHED FOR ALL PRIVATE STREETS

'PJ

GRAPHIC DEPICTS CURRENT CONCEPTUAL DESIGN OF STEELE CREEK ROAD BY NCDOT STIP-U-5766. FINAL DESIGN, DIMENSIONS, AND ARRANGEMENT OF ELEMENTS ARE SHOWN FOR REFERENCE AND CONTEXT ONLY AND DO NOT NECESSARILY REFLECT THE FINAL DESIGN BY NCDOT

(2) EV CHARGING STATIONS TO BE PROVIDED IN THIS POD front

A PROPOSED 12' SHARED USE PATH WILL BE CONSTRUCTED ALONG THE SITE'S FRONTAGE OF STEELE CREEK ROAD. THIS PATH WILL BE PLACED RELATIVE TO THE U-5766 CROSS SECTION. FINAL LOCATION OF THE SHARED USE PATH WILL BE ESTABLISHED DURING PERMITTING.

> POTENTIAL LOCATION FOR RESIDENTIAL TRASH COLLECTION FACILITY. THIS ELEMENT WILL MEET ORDINANCE REQUIREMENTS FOR SIZE AND SCREENING

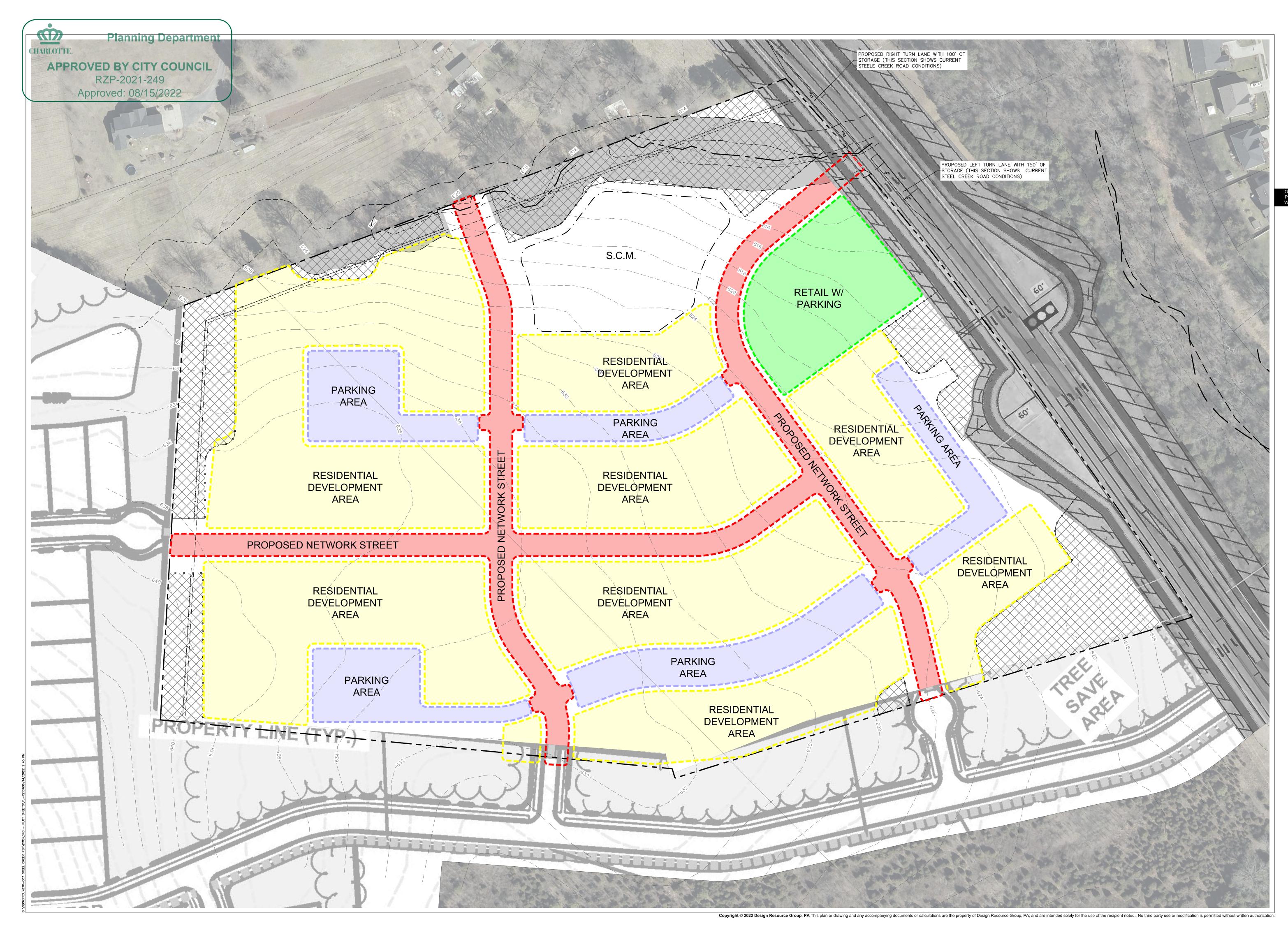
POTENTIAL TREE SAVE AREA (TYF

A 100' MINIMUM PROTECTED STEM WILL BE - PROVIDED FROM INTERSECTION OF THIS STREET AND ADJACENT PUBLIC STREET BY OTHERS

THE PETITIONER WILL COORDINATE WITH THE ADJACENT PROPERTY DURING PERMITTING THAT TEMPORARY TURNAROUNDS ARE REMOVED/NOT CONSTRUCTED AND A STANDARD CLDSM U-02 RESIDENTIAL MEDIUM ROAD SECTION IS PROVIDED IN THESE AREAS

ADJACENT PUBLIC STREET


Copyright © 2022 Design Resource Group, PA This plan or drawing and any accompanying documents or calculations are the property of Design Resource Group, PA; and are intended solely for the use of the recipient noted. No third party use or modification is permitted without written authorization.





LANDSCAPE ARCHITECTURE CIVIL ENGINEERING TRANSPORTATION PLANNING

O 2459 Wilkinson Blvd, Ste 200 Charlotte, NC 28208
P 704.343.0608
W www.drgrp.com

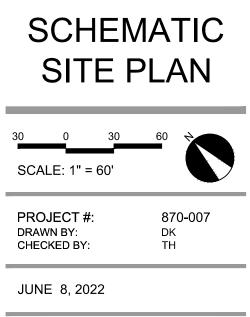


REZONING PETITION FOR PUBLIC HEARING 2021-249

REZONING DOCUMENTS



MILL CREEK RESIDENTIAL 101 W. WORTHINGTON AVE., SUITE 210 CHARLOTTE, NC 28203 704.833.8415



REVISIONS:

1. PER STAFF COMMENTS 04.11.22 2. PER STAFF COMMENTS 04.28.22