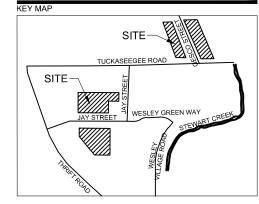


223 NORTH GRAHAM STREET CHARLOTTE, NC 28202 704.333.0325 WWW LANDDESIGN COM NC ENG. FIRM LICENSE # C-0658



PETITIONER: THIRD AND URBAN TUCKASEEGEE AND GESCO **REZONING PETITION NO.** 2021-196 01/17/2022

LOWER TUCK -929 JAY STREET & 1018 JAY STREET REZONING

THIRD & URBAN

700 TUCKASEEGEE ROAD

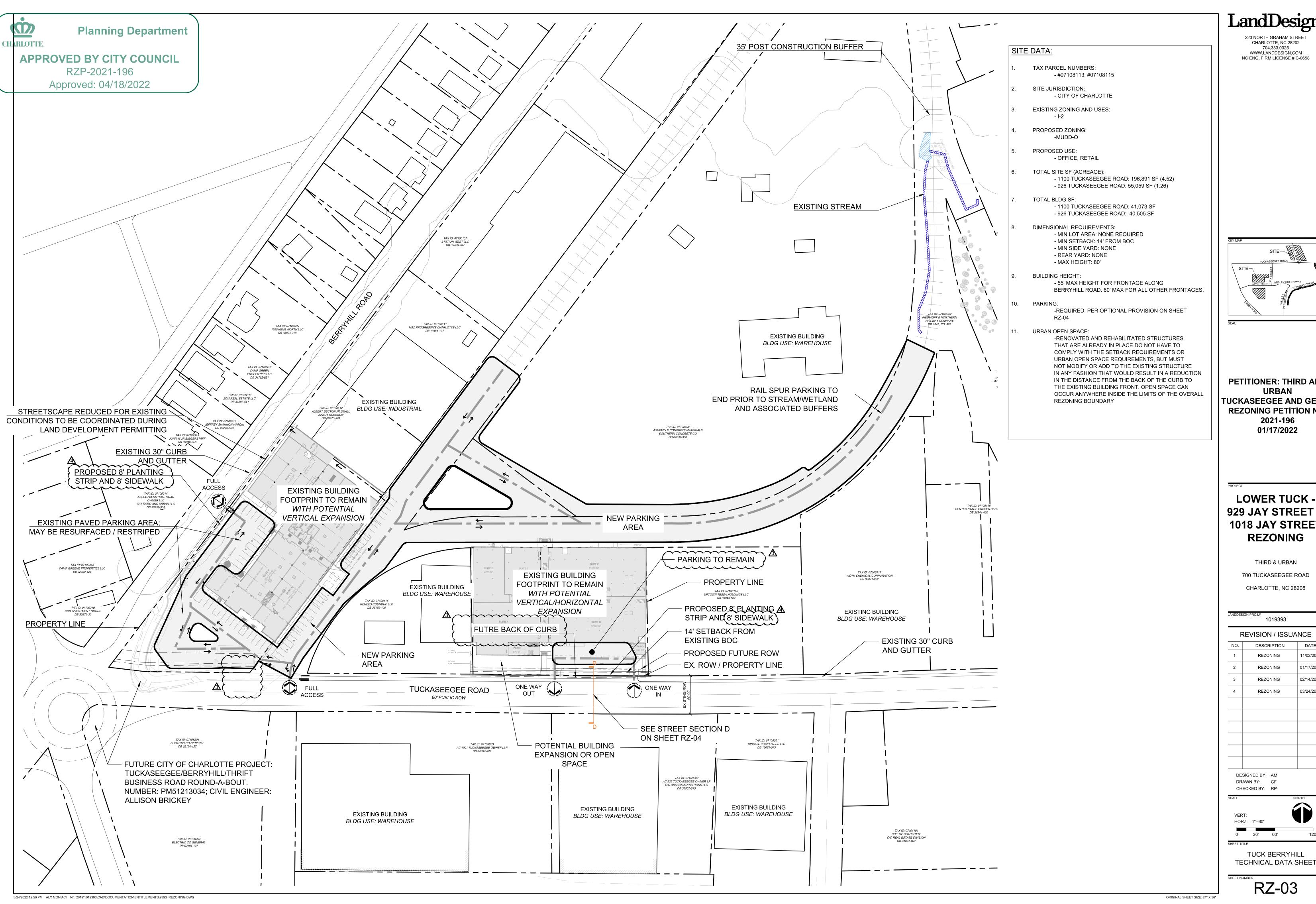
CHARLOTTE, NC 28208

1019393 REVISION / ISSUANCE DESCRIPTION REZONING 11/02/2021 01/17/2022 02/14/2022 REZONING REZONING 03/24/2022 DESIGNED BY: AM DRAWN BY: CF CHECKED BY: RP

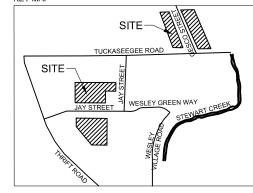
JAY STREET TECHNICAL DATA SHEET

RZ-02

Xref ..\..\TitleBlock\X-9393-LD JAYCKwaya



223 NORTH GRAHAM STREET CHARLOTTE, NC 28202 704.333.0325 WWW LANDDESIGN COM NC ENG. FIRM LICENSE # C-0658



PETITIONER: THIRD AND URBAN **TUCKASEEGEE AND GESCO REZONING PETITION NO.** 2021-196 01/17/2022

LOWER TUCK -929 JAY STREET & 1018 JAY STREET REZONING

THIRD & URBAN

700 TUCKASEEGEE ROAD

CHARLOTTE, NC 28208

1019393 REVISION / ISSUANCE DESCRIPTION REZONING 11/02/2021 REZONING 01/17/2022 02/14/2022 REZONING REZONING 03/24/2022 DESIGNED BY: AM DRAWN BY: CF CHECKED BY: RP

RZ-03

Xref ..\..\TitleBlock\X-9393-LD JAYCKwaya

Approved: 04/18/2022

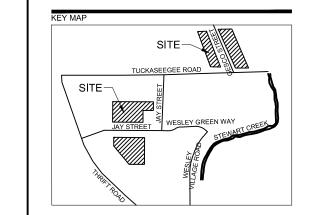
EXISTING 6'

SIDEWALK

Xref ..\..\TitleBlock\X-9393-LD JAY.dwa

S.U.E.

223 NORTH GRAHAM STREET CHARLOTTE, NC 28202 704.333.0325 WWW.LANDDESIGN.COM NC ENG. FIRM LICENSE # C-0658



PETITIONER: THIRD AND URBAN **TUCKASEEGEE AND GESCO REZONING PETITION NO.** 2021-196 01/17/2022

LOWER TUCK -929 JAY STREET & 1018 JAY STREET REZONING

THIRD & URBAN

700 TUCKASEEGEE ROAD CHARLOTTE, NC 28208

1019393

REVISION / ISSUANCE

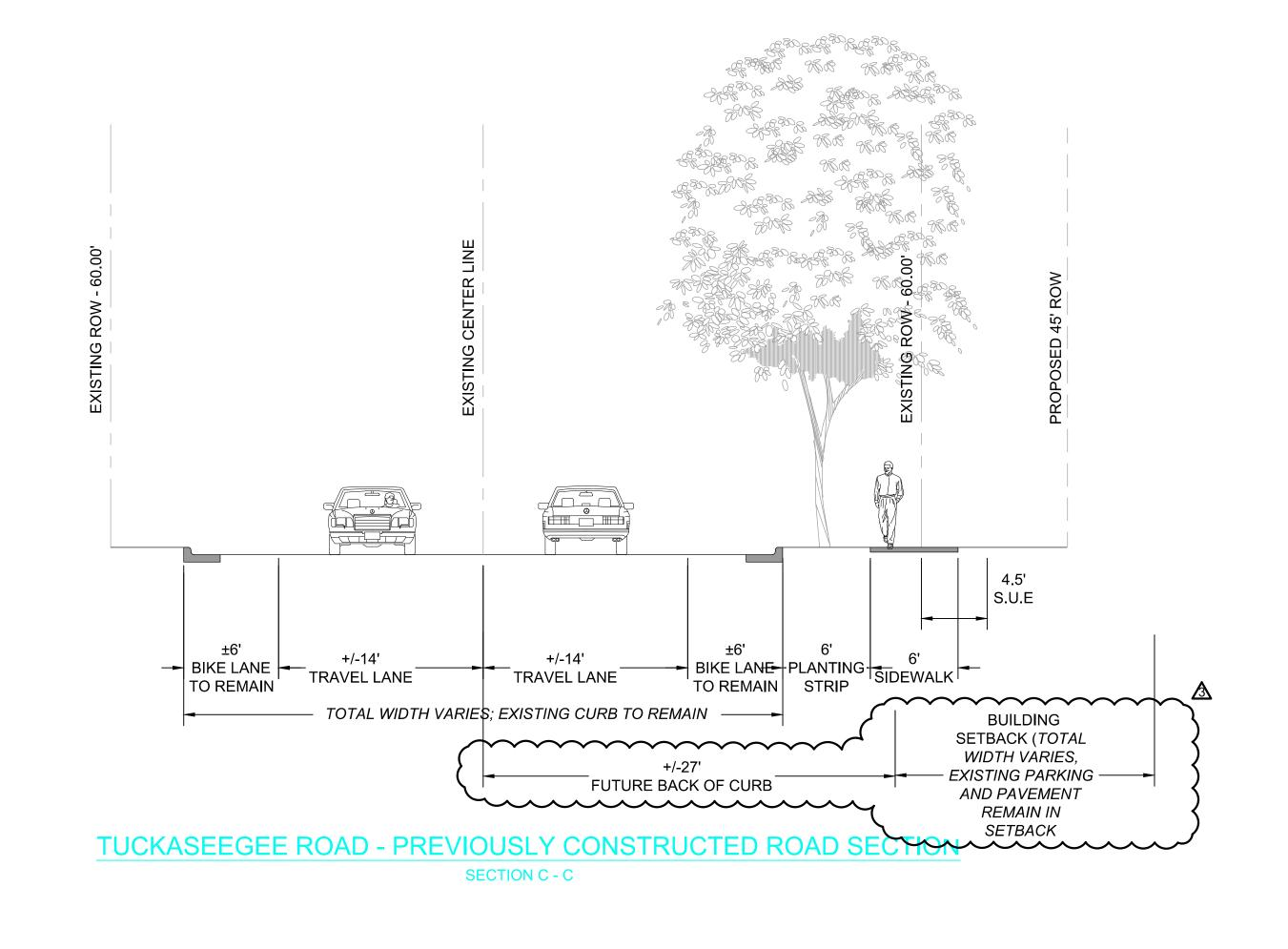
NO. DESCRIPTION

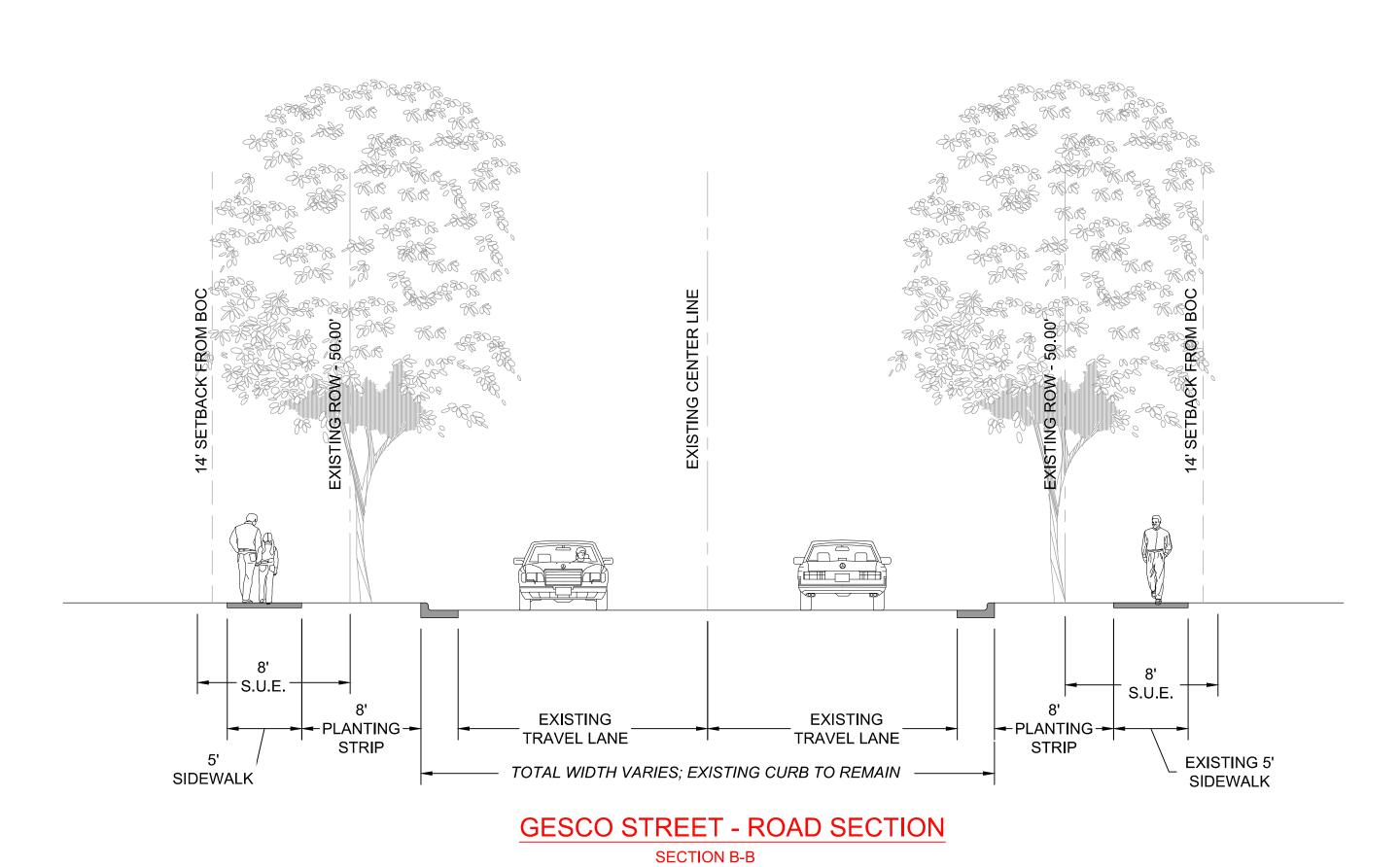
1	REZONING	11/02/2021
2	REZONING	01/17/2022
3	REZONING	02/14/2022
4	REZONING	03/24/2022
DESIGNED BY: AM DRAWN BY: AM CHECKED BY: RP		
LE NO		RTH
VER HOF	RT: RZ: NTS	

STREET SECTIONS

ORIGINAL SHEET SIZE: 24" X 36"

RZ-04





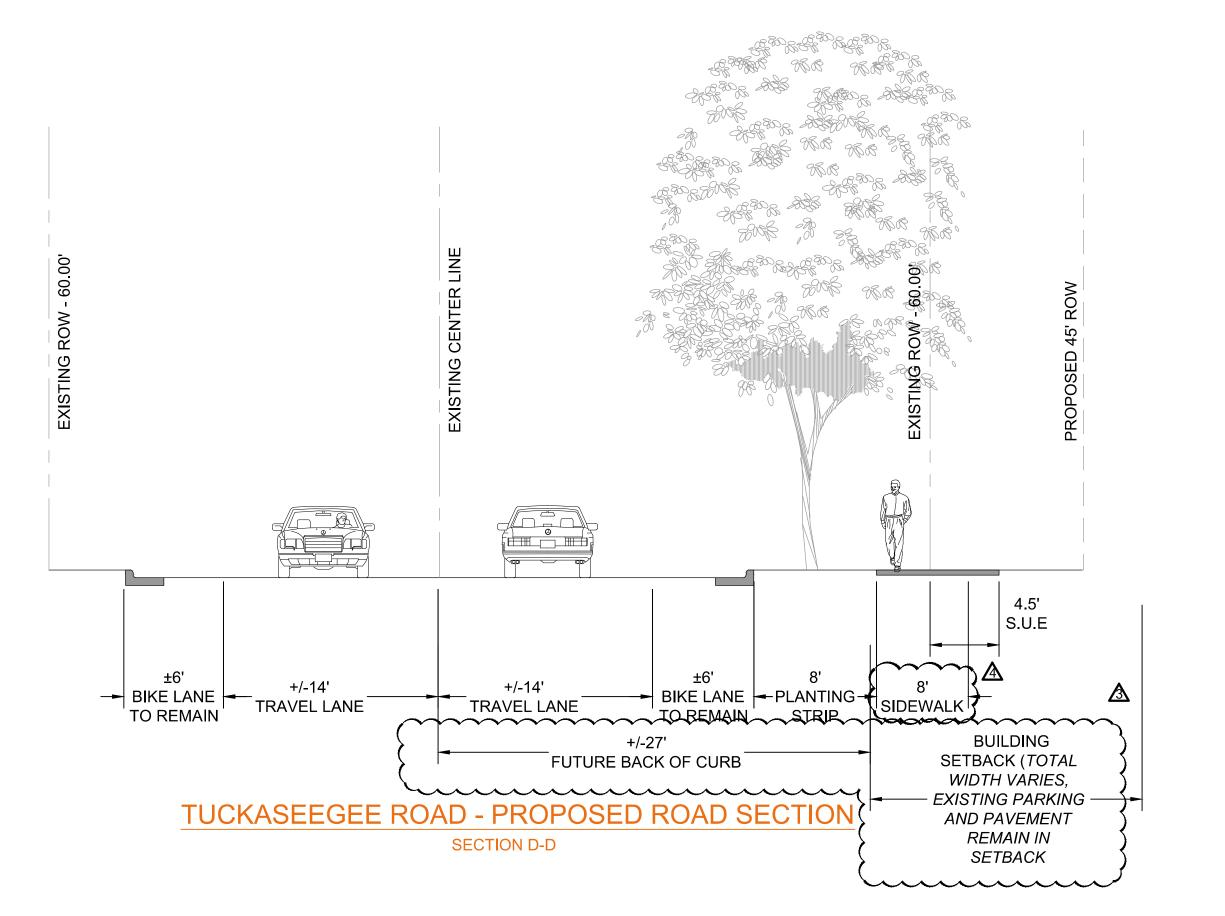
TRAVEL LANE TRAVEL LANE PARKING PARKING SIDEWALK

S.U.E.

TOTAL WIDTH VARIES; EXISTING CURB TO REMAIN ----

JAY STREET - PREVIOUSLY CONSTRUCTED ROAD SECTION

SECTION A - A



EXISTING 8'

PLANTING ++ PARKING



TAX PARPED021-196

PETITIONER: THIRD AND URBAN **TUCKASEEGEE AND GESCO** REZONING PETITION NO. 2021-196 03/24/2022

APPROFAREASY CITY COUNT-121.48 ACRES 071-081-1\$, 071-081-15, 071-082-07, 071-082-08, 071-041-04, 071-081-01, AND 071-078-05

EXISTING ZONING: 8/2022 PROPOSED ZONING MUDD O

EXISTING USE: COMMERCIAL/VACANT

COMMERCIAL/ADAPTIVE-REUSE PROPOSED USES:

MAXIMUM BUILDING HEIGHT: EIGHTY (80) FEET, AS MEASURED PER ORDINANCE STANDARDS, AS FURTHER LIMITED BELOW

PER OPTIONAL PROVISIONS BELOW PARKING:

I. GENERAL PROVISIONS

- 1. THESE DEVELOPMENT STANDARDS FORM A PART OF THE REZONING PLAN ASSOCIATED WITH THE REZONING PETITION FILED BY THIRD & URBAN (THE "PETITIONER") TO ACCOMMODATE THE ADAPTIVE REUSE AND ENHANCEMENT OF A COMMERCIAL DEVELOPMENT AREA ON JAY STREET AND GESCO STREET, MORE PARTICULARLY DEPICTED ON THE REZONING PLAN (THE "SITE"). THE SITE IS COMPRISED OF TAX PARCEL NUMBERS 071-081-13, 071-081-15, 071-082-07, 071-082-08, 071-041-04, 071-081-01, AND 071-078-05,
- 2. DEVELOPMENT OF THE SITE WILL BE GOVERNED BY THE REZONING PLAN. THESE DEVELOPMENT STANDARDS AND THE APPLICABLE PROVISIONS OF THE CITY OF CHARLOTTE ZONING ORDINANCE (THE "ORDINANCE")
- 3, UNLESS THE REZONING PLAN OR THESE DEVELOPMENT STANDARDS ESTABLISH MORE STRINGENT STANDARDS, AND EXCEPT WHERE MODIFIED BY THE OPTIONAL PROVISIONS. BELOW. THE REGULATIONS ESTABLISHED UNDER THE ORDINANCE FOR THE MUDD ZONING DISTRICT SHALL GOVERN THE DEVELOPMENT AND USE OF THE SITE.
- 4. NEW DEVELOPMENT DEPICTED ON THE REZONING PLAN IS SCHEMATIC IN NATURE AND IS INTENDED TO DEPICT THE GENERAL ARRANGEMENT OF SUCH USES AND IMPROVEMENTS ON THE SITE. ACCORDINGLY. THE ULTIMATE LAYOUT, LOCATIONS AND SIZES OF THE NEW DEVELOPMENT AND SITE ELEMENTS DEPICTED ON THE REZONING PLAN ARE GRAPHIC REPRESENTATIONS OF THE PROPOSED DEVELOPMENT AND SITE ELEMENTS, AND THEY MAY BE ALTERED OR MODIFIED IN ACCORDANCE WITH THE SETBACK YARD, LANDSCAPING AND TREE SAVE REQUIREMENTS SET FORTH ON THIS REZONING PLAN AND THE DEVELOPMENT STANDARDS, PROVIDED, HOWEVER, THAT ANY SUCH ALTERATIONS AND MODIFICATIONS SHALL BE MINOR IN NATURE AND NOT MATERIALLY CHANGE THE OVERALL DESIGN INTENT DEPICTED ON THE REZONING PLAN.
- 5. FUTURE AMENDMENTS TO THE REZONING PLAN AND/OR THESE DEVELOPMENT STANDARDS MAY BE APPLIED FOR BY THE THEN OWNER(S) OF THE SITE IN ACCORDANCE WITH THE PROVISIONS OF CHAPTER 6 OF THE ORDINANCE. MINOR ALTERATIONS TO THE REZONING PLAN ARE SUBJECT TO SECTION 6.207 OF THE ORDINANCE

II. OPTIONAL PROVISIONS

1. THE PETITIONER REQUESTS THE ABILITY TO ALLOW PARKING AND MANEUVERING BETWEEN BUILDING(S) AND STREET(S) FOR EXISTING PARKING AND/OR ADAPTIVE-REUSE BUILDINGS, AS GENERALLY DEPICTED ON THE REZONING PLAN. THE NEWLY CONSTRUCTED PARKING AREA AT 835 GESCO STREET SHALL NOT BE LOCATED IN FRONT OF BUILDINGS BUT MAY BE LOCATED TO THE SIDE OF BUILDING(S) PROPOSED AT 801 GESCO STREET. AS GENERALLY DEPICTED ON THE REZONING PLAN.

III.PERMITTED USES

SUBJECT TO THE RESTRICTIONS BELOW AND MAXIMUM DEVELOPMENT PROVISIONS SET FORTH UNDER SECTION IV BELOW, THE SITE MAY BE DEVOTED TO ANY NON-RESIDENTIAL USES PERMITTED BY RIGHT OR UNDER PRESCRIBED CONDITIONS IN THE MUDD ZONING DISTRICT. TOGETHER WITH ANY INCIDENTAL OR ACCESSORY USES ASSOCIATED THEREWITH.

PROHIBITED USES: CAR WASHES; AUTOMOBILE SERVICE STATIONS; EDEES WITH ACCESSORY DRIVE-THROUGH SERVICE WINDOWS.

IV. MAXIMUM DEVELOPMENT AND RESTRICTIONS

THE SITE SHALL CONTAIN A MAXIMUM OF 430,000 SQUARE FEET OF NON-RESIDENTIAL USES. CONSISTING OF APPROXIMATELY 350,000 SQUARE FEET OF EXISTING BUILDING AREA FOR ADAPTIVE REUSE AND 80,000 SQUARE FEET OF NEW BUILDING AND/OR BUILDING EXPANSION AREA. A MAXIMUM OF 68,000 SQUARE FEET OF THE TOTAL SQUARE FOOTAGE SHALL BE DEVOTED TO RETAIL. PERSONAL SERVICE AND/OR EDEE USES. THE REMAINDER SHALL BE OFFICE AND SIMILAR USES.

a. BUILDING HEIGHT: THE MAXIMUM BUILDING HEIGHT FOR THE SITE SHALL BE EIGHTY (80) FEET, HOWEVER THE MAXIMUM HEIGHT FOR BUILDINGS FRONTING BERRYHILL ROAD SHALL BE FIFTY-FIVE (55) FEET.

V.TRANSPORTATION

- 1. VEHICULAR ACCESS TO THE SITE SHALL BE AS GENERALLY DEPICTED ON THE REZONING PLAN. THE PLACEMENT AND CONFIGURATION OF THE VEHICULAR ACCESS POINTS ARE SUBJECT TO ANY MINOR MODIFICATIONS REQUIRED TO ACCOMMODATE FINAL SITE AND CONSTRUCTION PLANS AND DESIGNS AND AS REQUIRED FOR APPROVAL BY THE CHARLOTTE DEPARTMENT OF
- 2. PETITIONER SHALL COMMIT TO FULL REMOVAL OF THE TWO EXISTING STATE STREET RAILROAD CROSSINGS AND REPLACEMENT WITH THE FULL PAVEMENT SECTION IN ACCORDANCE WITH CLDSM U-07, LOCAL COLLECTOR STREET. ADDITIONALLY, PETITIONER SHALL EXTEND MILLING AND OVERLAY TO THE INTERSECTIONS OF BERRYHILL AND GESCO. THE ROADWAY IMPROVEMENTS SHALL BE SUBJECT TO CDOT STANDARDS AND APPROVAL.

- 3. PETITIONER SHALL DEDICATE ALL RIGHTS-OF-WAY WHERE NECESSARY. IN FEE SIMPLE CONVEYANCE TO THE CITY OF CHARLOTTE PRIOR TO THE ISSUANCE OF THE FIRST NEW CONSTRUCTION BUILDING CERTIFICATE OF OCCUPANCY FOR THE DEVELOPMENT AREA FOR WHICH THE RIGHT(S)-OF-WAY RELATES TO. RIGHTS-OF-WAY SHALL BE SET AT TWO (2) FEET BEHIND THE BACK OF SIDEWALK WHERE FEASIBLE.
- ~~~~~~~~~~~~~~~~~~~~~~~~~~~~~~~<u>\</u> 4. EXISTING SIDEWALKS SHALL REMAIN WHERE INDICATED. NEW EIGHT (8) FOOT WIDE SIDEWALKS ARE PROPOSED ALONG PORTIONS THE SITE'S FRONTAGE OF BERRYHILL ROAD AND TUCKASEEGEE ROAD. AS GENERALLY DEPICTED ON THE REZONING PLAN. EXCEPT WHERE THE CITY OF CHARLOTTE CIP ROUNDABOUT PROJECT IS PLANNED TO INSTALL SIDEWALKS BY OTHERS AND/OR WHERE EXISTING BUILDINGS MAKE A FULL EIGHT (8) FOOT SIDEWALK DIMENSION NOT FEASIBLE ALONG THE BERRYHILL FRONTAGE.
- 5. UNLESS STATED OTHERWISE HEREIN, THE PETITIONER SHALL ENSURE THAT ALL TRANSPORTATION IMPROVEMENTS AS CONTEMPLATED IN THIS REZONING PLAN (EXCLUDING SITE PLANNING AND STREET SECTION IMPROVEMENTS MADE PRIOR TO REZONING APPROVAL) ARE SUBSTANTIALLY COMPLETED PRIOR TO THE ISSUANCE OF THE FIRST NEW CONSTRUCTION BUILDING CERTIFICATE OF OCCUPANCY FOR THE DEVELOPMENT AREA FOR WHICH THE TRANSPORTATION IMPROVEMENT(S) RELATES TO.

VI. OPEN SPACE

PETITIONER SHALL COMPLY WITH THE OPEN SPACE REQUIREMENTS OF THE ORDINANCE. REQUIRED OPEN SPACE WHERE APPLICABLE FOR BUILDING(S) MAY BE PROVIDED ANYWHERE WITHIN THE REZONING BOUNDARY

VII. ENVIRONMENTAL FEATURES

- 1. THE PETITIONER SHALL COMPLY WITH THE CHARLOTTE CITY COUNCIL APPROVED AND ADOPTED POST CONSTRUCTION STORMWATER ORDINANCE. THE LOCATION, SIZE, AND TYPE OF NEW STORM WATER MANAGEMENT SYSTEMS DEPICTED ON THE REZONING PLAN, IF PROVIDED. ARE SUBJECT TO REVIEW AND APPROVAL AS PART OF THE FULL DEVELOPMENT PLAN SUBMITTAL AND ARE NOT IMPLICITLY APPROVED WITH THIS REZONING. ADJUSTMENTS MAY BE NECESSARY IN ORDER TO ACCOMMODATE ACTUAL STORM WATER TREATMENT REQUIREMENTS AND NATURAL SITE DISCHARGE POINTS.
- 2. THE PETITIONER SHALL COMPLY WITH THE CHARLOTTE TREE ORDINANCE

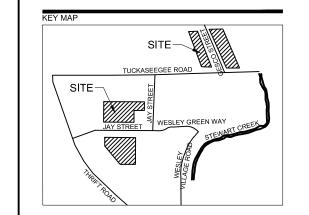
VIII. BINDING EFFECT OF THE REZONING DOCUMENTS AND DEFINITIONS

IF THIS REZONING PETITION IS APPROVED, ALL CONDITIONS APPLICABLE TO DEVELOPMENT OF THE SITE IMPOSED UNDER THE REZONING PLAN AND THESE DEVELOPMENT STANDARDS WILL, UNLESS AMENDED IN THE MANNER PROVIDED UNDER THE ORDINANCE. BE BINDING UPON AND INURE TO THE BENEFIT OF THE PETITIONERS AND SUBSEQUENT OWNERS OF THE SITE AND THEIR RESPECTIVE SUCCESSORS IN INTEREST AND ASSIGNS.

THROUGHOUT THESE DEVELOPMENT STANDARDS. THE TERMS. "PETITIONER" AND "OWNER" OR "OWNERS" SHALL BE DEEMED TO INCLUDE THE HEIRS, DEVISEES, PERSONAL REPRESENTATIVES, SUCCESSORS IN INTEREST AND ASSIGNS OF THE PETITIONER OR THE OWNER OR OWNERS OF ANY PART OF THE SITE FROM TIME TO TIME WHO MAY BE INVOLVED IN ANY FUTURE DEVELOPMENT THEREOF.



CHARLOTTE, NC 28202 704.333.0325 WWW.LANDDESIGN.COM NC ENG. FIRM LICENSE # C-0658



PETITIONER: THIRD AND URBAN TUCKASEEGEE AND GESCO **REZONING PETITION NO.** 2021-196 01/17/2022

LOWER TUCK -929 JAY STREET & 1018 JAY STREET REZONING

THIRD & URBAN

700 TUCKASEEGEE ROAD CHARLOTTE, NC 28208

LANDDESIG	LANDDESIGN PROJ.#				
	REVISION / ISSUANCE				
	DESCRIPTION	DANCE			
1	REZONING	11/02/2021			
2	REZONING	01/17/2022			
3	REZONING	02/14/2022			
4	REZONING	03/24/2022			

DESIGNED BY: AM DRAWN BY: CF CHECKED BY: RP

DEVELOPMENT STANDARDS

RZ-05

3/24/2022 12:56 PM ALY MONIACI N:_2019\1019393\CAD\DOCUMENTATION\ENTITLEMENTS\9393_REZONING.DWG

Xref ..\..\..\TitleBlock\X-9393-LD JAY.dwe