

DEVELOPMENT SUMMARY:

PARCEL ID: 02972110
OWNER NAME: RUTH W BEARD C/O JOSEPH W BEARD

OWNER ADDRESS: 2900 BEARD RD, CHARLOTTE, NC 28269

BACKGROUND INFORMATION FROM MECKLENBURG COUNTY GIS.

DEVELOPER NAME: APPALOOSA REAL ESTATE PARTNERS, LLC DEVELOPER ADDRESS: 2820 SELWYN AVENUE, STE 618, CHARLOTTE, NC 28209

TAX PARCEL NUMBER: 029-721-10 TOTAL PARCEL SIZE: ± 3.55 ACRES (BASED ON GIS)

EXISTING ZONING: R-3 EXISTING USE: VACANT

PROPOSED ZONING: B-D PROPOSED USES: UP TO 120,000 SF INDOOR, CLIMATE-CONTROLLED SELF STORAGE

<u>B-D ZONING PROPOSED:</u> MINIMUM FRONT SETBACK: 30' (DUE TO ADJACENT RESIDENTIAL USES) MINIMUM REAR YARD: 10' MINIMUM SIDE YARDS: 10'

BUFFER: REQUIRED: 43' OR 32.25' WITH FENCE PROVIDED: 43' PRIMARILY

STREET TREES REQUIRED: 1 LARGE TREE PER 40 LF, OR 1 SMALL TREE PER 30 LF

MAXIMUM GROSS SQUARE FEET OF DEVELOPMENT:
UP TO 120,000 SF OF GROSS FLOOR AREA OF INDOOR CLIMATE CONTROL STORAGE AS ALLOWED BY RIGHT AND UNDER PRESCRIBED CONDITIONS IN THE B-D ZONING DISTRICT (AS MORE SPECIFICALLY DESCRIBED IN THE DEVELOPMENT STANDARDS BELOW).

THE MAXIMUM ALLOWED BUILDING HEIGHT WILL BE AS PERMITTED BY ORDINANCE.

PARKING: AS REQUIRED BY THE ORDINANCE FOR THE PROPOSED USE. TREE SAVE: REQUIRED: 15% (.15 X 3.55 AC) = 0.53 AC

<u>OPEN SPACE:</u> REQUIRED: 20% (.20 X 3.55 AC) = 0.71 AC)

5. <u>SETBACKS, BUFFERS AND SCREENING</u>.

- a. THE ORDINANCE REQUIRED SETBACK IS 30 FEET MEASURED FROM THE PROPOSED RIGHT OF WAY LINE (SECTION 9.805). THE PROVIDED BUILDING SETBACK AREAS WILL CONTAIN AREAS OF EXISTING TREES, NEW TREES/ AND/OR LANDSCAPING (THE LANDSCAPING WITHIN THE SETBACK WILL BE A COMBINATION OF TREES, ORNAMENTAL AND ACCENT PLANTING AREAS THAT ENHANCE THE APPEARANCE OF THE BUILDING FROM RIDGE ROAD), FURTHERMORE, THE SETBACK AREAS WILL PROVIDE CURB AND GUTTER ALONG THE EXISTING EDGE OF TRAVEL LANE ALONG THE ENTIRE PROPERTY FRONTAGE.
- b. A CLASS B BUFFER AND/OR A REDUCED CLASS B BUFFER WILL BE PROVIDED AS GENERALLY DEPICTED ON THE REZONING PLAN.

ARCHITECTURAL STANDARDS DESIGN GUIDELINES.

DEPICTED ON THE REZONING PLAN.

- a. THE PRINCIPAL BUILDING CONSTRUCTED ON THE SITE MAY USE A VARIETY OF BUILDING MATERIALS. THE BUILDING MATERIALS USED FOR BUILDINGS WILL BE A COMBINATION OF THE FOLLOWING: GLASS, BRICK, STONE, SIMULATED STONE, PRE-CAST STONE, PRECAST CONCRETE, SYNTHETIC STONE, STUCCO, CEMENTITIOUS SIDING (SUCH AS HARDI-PLANK), METAL PANELS, EIFS OR WOOD. VINYL AS A BUILDING MATERIAL WILL NOT BE ALLOWED EXCEPT ON WINDOWS AND
- b. DUMPSTER AREAS AND RECYCLING AREAS WILL BE ENCLOSED BY A SOLID WALL OR FENCE WITH ONE SIDE BEING A DECORATIVE GATE. THE WALL OR FENCE USED TO ENCLOSE THE DUMPSTER WILL BE ARCHITECTURALLY COMPATIBLE WITH THE BUILDING MATERIALS AND COLORS USED ON THE PRINCIPAL BUILDING. THE LOCATION OF THE PROPOSED DUMPSTER AND RECYCLING AREAS IS GENERALLY
- c. DIRECT ACCESS TO THE INDIVIDUAL SELF-STORAGE UNITS LOCATED IN THE BUILDING SHALL NOT BE PROVIDED FROM THE EXTERIOR OF THE BUILDING. ACCESS TO THE INDIVIDUAL SELF-STORAGE STORAGE UNITS SHALL BE PROVIDED ONLY BY INTERNAL HALLWAYS.
- d. THE BUILDINGS SHALL MEET THE FOLLOWING ADDITIONAL DESIGN REQUIREMENTS:
- i. THE FAÇADE FRONTING RIDGE ROAD SHALL AT THE GROUND FLOOR OF THE BUILDING HAVE A MINIMUM OF 25% CLEAR VISION AND/OR SPANDREL GLASS PRINCIPALLY COMPRISED OF WINDOWS AND/OR BUILDING ENTRANCES. UPPER STORIES (IF PROVIDED) SHALL HAVE A MINIMUM OF 25% CLEAR VISION AND/OR SPANDREL GLASS PRINCIPALLY COMPRISED OF WINDOWS IN A ZONE 12' IN HEIGHT MEASURED FROM A MINIMUM OF 2' BELOW THE PARAPET AND ABOVE THE MIDPOINT OF THE FAÇADE. THE ABOVE 25% STANDARD WILL BE DETERMINED BY A HORIZONTAL MEASUREMENT WITHIN SAID ZONES.
- ii.WHERE EXPANSES OF SOLID WALLS ARE NECESSARY ON ELEVATIONS, OTHER THAN NOTED ABOVE, THE FACADE OF ANY FLOOR OF THE BUILDING(S) (INCLUDING A FACADES THAT DO NOT FRONT A PUBLIC STREET, BUT ARE FULLY VISIBLE FROM A PUBLIC STREET), MAY NOT HAVE A BLANK OR UNARTICULATED WALL THAT EXCEEDS TWENTY (20) FEET IN LENGTH. DESIGN ELEMENTS THAT MAY BE UTILIZED TO BREAK UP EXPANSES OF SOLID WALL INCLUDE, WITHOUT LIMITATION. ORNAMENTATION, MOLDING, STRING COURSES, BELT COURSES AND/OR CHANGES IN MATERIAL OR COLOR.
- iii. PEDESTRIAN ENTRANCES WILL BE EASILY IDENTIFIED AND WILL HAVE ARCHITECTURE FEATURES SUCH AS CANOPIES, OR AWNINGS, AND/OR WINDOW

ENVIRONMENTAL FEATURES:

- a. THE SITE SHALL COMPLY WITH THE CHARLOTTE CITY COUNCIL APPROVED AND ADOPTED POST CONSTRUCTION CONTROLS ORDINANCE. THE LOCATION, SIZE, AND TYPE OF STORM WATER MANAGEMENT SYSTEMS DEPICTED ON THE REZONING PLAN ARE SUBJECT TO REVIEW AND APPROVAL AS PART OF THE FULL DEVELOPMENT PLAN SUBMITTAL AND ARE NOT IMPLICITLY APPROVED WITH THIS REZONING. ADJUSTMENTS MAY BE NECESSARY IN ORDER TO ACCOMMODATE ACTUAL STORM WATER TREATMENT REQUIREMENTS AND NATURAL SITE
- b. THE SITE WILL COMPLY WITH TREE ORDINANCE. TREE SAVE AREA WILL BE CALCULATED BASED ON THE GROSS ACREAGE (ACREAGE BEFORE ADDITIONAL RIGHT-OF-WAY IS DEDICATED).

a. RESERVED

- a. ALL NEW LIGHTING SHALL BE FULL CUT-OFF TYPE LIGHTING FIXTURES EXCLUDING LOWER, DECORATIVE LIGHTING THAT MAY BE INSTALLED ALONG THE DRIVEWAYS,
- SIDEWALKS, AND PARKING AREAS. b. DETACHED LIGHTING ON THE SITE, EXCEPT STREET LIGHTS LOCATED ALONG PUBLIC STREETS, WILL BE LIMITED TO 22 FEET IN HEIGHT.
- c. LIGHTING FIXTURES THAT ARE DECORATIVE, CAPPED AND DOWNWARDLY DIRECTED WILL BE ALLOWED ON THE PROPOSED BUILDING WALLS.

10. AMENDMENTS TO THE REZONING PLAN:

THE ORDINANCE

a. FUTURE AMENDMENTS TO THE REZONING PLAN (WHICH INCLUDES THESE DEVELOPMENT STANDARDS) MAY BE APPLIED FOR BY THE THEN OWNER OR OWNERS IN ACCORDANCE WITH THE PROVISIONS HEREIN AND OF CHAPTER 6 OF

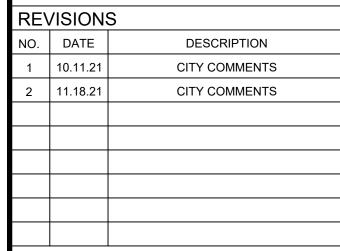
11. BINDING EFFECT OF THE REZONING APPLICATION:

a. IF THIS REZONING PETITION IS APPROVED, ALL CONDITIONS APPLICABLE TO THE DEVELOPMENT OF THE SITE IMPOSED UNDER THE REZONING PLAN WILL, UNLESS AMENDED IN THE MANNER PROVIDED HEREIN AND UNDER THE ORDINANCE, BE BINDING UPON AND INURE TO THE BENEFIT OF THE PETITIONER AND SUBSEQUENT OWNERS OF THE SITE OR DEVELOPMENT AREAS, AS APPLICABLE, AND THEIR RESPECTIVE HEIRS, DEVISEES, PERSONAL REPRESENTATIVES, SUCCESSORS IN INTEREST OR ASSIGNS.

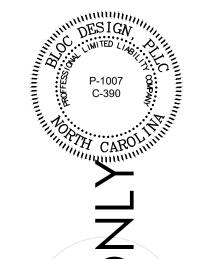


Bloc Design 2923 S. Tryon Street, Suite 320 Charlotte, NC 28203 phone: 704-940-2883 www.bloc-nc.com

landscape architecture I planning I civil engineering



isclaimer ©2021 nformation contained in this document is the property of Bloc Design, PLL0 and the project client listed on this document. The reproduction, copying, and other use without written consent is prohibited and may be subject to legal action to the fullest extent possible

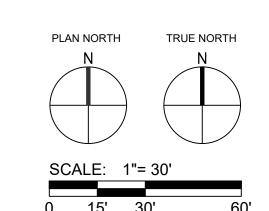


ZONING PETITION:

2021-114

Ridge Road Self Storage Self Storage

> 2601 Ridge Rd Charlotte, NC 28269



DATE: 04/19/2021 MPIC: WLL DRAWN BY: DSB CHECKED BY: RAC PROJECT NUMBER: 00867.00

> SCALE: 1" = 30' TECHNICAL DATA PLAN

