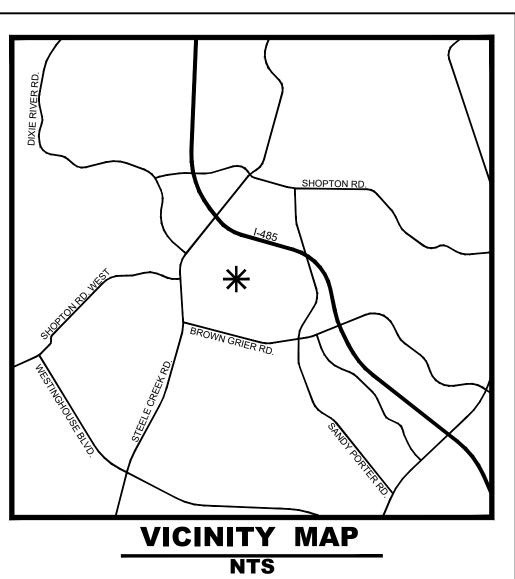


3/16/2022 11:59 AM DEXIMINALE ENRICED YZ: N:E 12/02/ATES: 130/EEAB/DODGHIDE TS/AAIGNEFEE224%86:020/271001 REZONING.DWC

	31558-711	R-3
R	04906-710	R-3
	03237-608	R-3
	12290-692	R-3
	29640-137	NS
	29640-137	NS
ICK LLC	34890-123	MUDD-O
	33367-387	R-3
	32504-314	R-12MF(CD)
NHOME	35781-073	R-12MF(CD)
Y LLC	33564-795	R-12MF(CD)
KLENBURG I	31056-341	R-3
	13683-641	R-4(CD)
	12615-120	R-4(CD)



SITE DEVELOPMENT DATA

ACREAGE: ± 184.90 ACRES

TAX PARCEL #S: #201-091-15 AND #201-091-08

EXISTING ZONING: R-3

PROPOSED ZONING: (I) O-2 (CD); (II) MUDD-O; (III) AND UR-2(CD), WITH FIVE LANGDEN GATE DR. (5) YEAR VESTED RIGHTS

EXISTING USES: VACANT

PROPOSED USES: USES PERMITTED BY RIGHT AND UNDER PRESCRIBED CONDITIONS TOGETHER WITH ACCESSORY USES AS ALLOWED IN (THE 0-2(CD) ZONING DISTRICT FOR THE PORTION OF THE SITE SHOWN AS ZONED O-2(CD) (AS GENERALLY DEPICTED ON THE REZONING PLAN); (II) THE MUDD-O ZONING DISTRICT FOR TH PORTION OF THE SITE SHOWN AS ZONED MUDD-O (AS GENERALL DEPICTED ON THE REZONING PLAN); AND (III) UR-2(CD) ZONING DISTRICT FOR THE PORTION OF THE SITE SHOWN AS ZONED UR-2(CD) (AS GENERALLY DEPICTED ON THE REZONING PLAN) EACH AS MORE SPECIFICALLY DESCRIBED BELOW IN SECTION 3 (WHICH SHALL CONTROL).

MAXIMUM GROSS SQUARE FEET OF DEVELOPMENT (SEE SECTION 3 FOR MORE DETAILS WHICH SHALL CONTROL):

A. WITH RESPECT TO THE O-2(CD) ZONING DISTRICT:

- (I) WITHIN DEVELOPMENT AREAS A-1 AND A-2, IN THE AGGREGATE UP 320,000 S.F. OF GROSS FLOOR AREA OF OFFICE AND/OR MEDICAL OFFICE USES, AND MEDICAL/HEALTHCARE USES; AND A HEATH INSTITUTION (INCLUDING WITHOUT LIMITATION, A COMMUNITY HOSPITAL) OF UP TO 150 BEDS (ESTIMATED AT 340,000 SQ FT); TOGETHER WITH OTHER USES, INCLUDING WITHOUT LIMITATION ACCESSORY USES, PERMITTED WITHIN THE O-2 ZONING DISTRICT; PROVIDED THAT CERTAIN PERMITTED USES SUCH AS RETAIL/EATING DRINKING ENTERTAINMENT ESTABLISHMENTS (EDEE) ARE SUBJECT TO THE LIMITATIONS SET FORTH WITHIN THE 0-2 ZONING DISTRICT AND WHEN DEVELOPED SHALL REDUCE THE AMOUNT OF THE S.F. OF FLOOR AREA OF PERMITTED USES SET OUT IN ITEM (I) ABOVE; AND

- (II) WITHIN DEVELOPMENT AREAS D-1 AND D-2, IN THE AGGREGATE UP 910,000 S.F. OF GROSS FLOOR AREA OF OFFICE AND/OR MEDICAL OFFICE USES (PROVIDED MEDICAL OFFICE USES WITHIN DEVELOPMENT AREAS D-1 AND D-2 ARE LIMITED TO 20,000 SQUARE FEET OF GROSS FLOOR AREA IN CONNECTION WITH CONVERSION (REDUCTION) OF GENERAL OFFICE USES AS DESCRIBED IN SECTION 3 BELOW), MEDICAL/HEALTHCARE USES; TOGETHER WITH OTHER USES, INCLUDING WITHOUT LIMITATION ACCESSORY USES, PERMITTED WITHIN THE O-2 ZONING DISTRICT; PROVIDED THAT CERTAIN PERMITTED USES SUCH AS RETAIL/EDEE ARE SUBJECT TO THE LIMITATIONS SET FORTH WITHIN THE O-2 ZONING DISTRICT AND WHEN DEVELOPED SHALL REDUCE THE AMOUNT OF THE S.F. OF FLOOR AREA OF PERMITTED USES SET OUT IN ITEM (I) ABOVE; AND

B. WITH RESPECT TO THE MUDD-O ZONING DISTRICT (I.E DEVELOPMENT AREA B), WITH UP TO 104,200 SQUARE FEET OF GROSS FLOOR AREA OF GENERAL AND MEDICAL OFFICE USES (SEE LIMITATION IN AMOUNT OF MEDICAL OFFICE USES BELOW) MEDICAL/HEALTHCARE USES, BANKS/FINANCIAL INSTITUTIONS RETAIL, EDEE, BREWERIES, INDOOR RECREATION, CONVENIENCE/GASOLINE SALES USES, PERSONAL SERVICES AND OTHER COMMERCIAL USES (ALL SUCH USES EXCLUDING GENERAL AND MEDICAL OFFICE USES AND BANKS/FINANCIAL INSTITUTIONS USES, BEING REFERRED TO AS "RETAIL/EDEE/PERSONAL SERVICE USES" OR "NON-OFFICE COMMERCIAL USES"); TOGETHER WITH OTHER USES, INCLUDING WITHOUT LIMITATION, ACCESSORY USES AS PERMITTED IN THE MUDD-O ZONING DISTRICT; PROVIDED, HOWEVER, NO MORE THAN 80,000 SQUARE FEET OF GROSS FLOOR AREA OF THE USES SET OUT IN ITEM (I) ABOVE SHALL BE RETAIL/EDEE/PERSONAL SERVICES USES (SUBJECT TO INCREASES PURSUANT TO THE TRANSFER AND CONVERSION RIGHTS DESCRIBED BELOW), AND NO MORE THAN 25,200 SQUARE FEET OF GROSS FLOOR AREA OF MEDICAL OFFICE USES SHALL BE PERMITTED WITHIN DEVELOPMENT AREA B; AND

C. WITH RESPECT TO UR-2 (CD) ZONING DISTRICT, (I) WITHIN DEVELOPMENT AREA C-1, UP TO 275 MULTI-FAMILY RESIDENTIAL DWELLING UNITS, AS FURTHER DESCRIBED BELOW; (II) WITHIN DEVELOPMENT AREA C-2, UP TO 200 SENIOR LIVING FACILITY UNITS COMPRISED OF INDEPENDENT AND/OR DEPENDENT CARE LIVING UNITS AND CONTINUING CARE/RETIREMENT; AND (III) WITHIN DEVELOPMENT AREAS E-1 AND E-2 IN THE AGGREGATE UP TO 50 SINGLE FAMILY DETACHED OR ATTACHED RESIDENTIAL DWELLING UNITS; AND SUCH OTHER USES AS DESCRIBED IN SECTION 3;

EACH OF ITEMS A, B AND C ABOVE BEING MORE PARTICULARLY DESCRIBED IN SECTION 3 BELOW WHICH SHALL CONTROL, INCLUDING THE CONVERSIONS AND TRANSFER RIGHTS DESCRIBED **BELOW IN SECTION 3.**

MAXIMUM BUILDING HEIGHT: HEIGHT WILL BE AS SET FORTH IN THE ORDINANCE FOR THE APPLICABLE ZONING DISTRICT EXCEPT THAT THE BUILDING HEIGHT IN THE DEVELOPMENT AREAS B AND C-2 SHALL BE LIMITED AS FURTHER DESCRIBED IN SECTION 3. BUILDING HEIGHT WILL BE MEASURED AS DEFINED BY THE ORDINANCE.

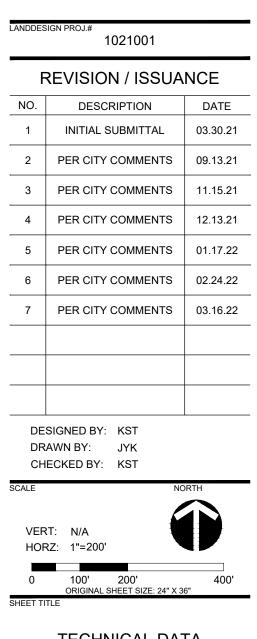
STEELE CREEK (1997), LLC

LandDesign

223 NORTH GRAHAM STREE CHARLOTTE, NC 28202 704.333.0325

WWW.LANDDESIGN.COM

CHARLOTTE, NC REZONING RZP-2021-093



TECHNICAL DATA

RZ-1

30' POST CONSTRUCTION BUFFER - 35' SWIM BUFFER 35' POST CONSTRUCTION BUFFER EXISTING STREAM

Parking: As required by the Ordinance.



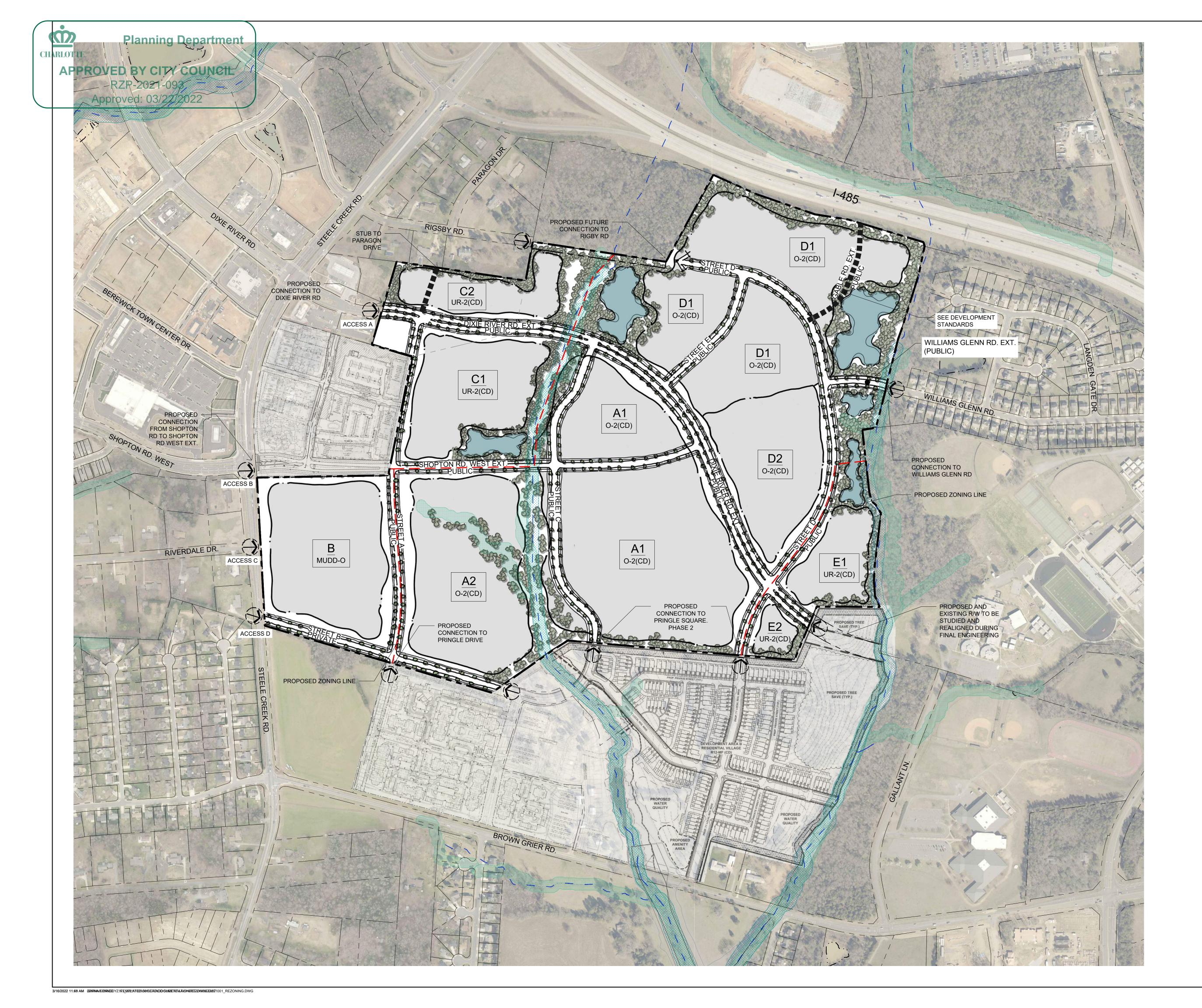
3/16/2022 11:69 AM DEARMAR EDRIVED YZ:NE 1002 AT ES 1904 E AD IOD SHEETS & AISNEED 2002 1001_REZONING.DWG

LandDesign. 223 NORTH GRAHAM STREET CHARLOTTE, NC 28202 704.333.0325 WWW.LANDDESIGN.COM

STEELE CREEK (1997), LLC

CHARLOTTE, NC REZONING RZP-2021-093

LANDDESIGN PROJ.# 1021001					
F	REVISION / ISSUANCE				
NO.	DESCRIPTION	DATE			
1	INITIAL SUBMITTAL	03.30.21			
2	PER CITY COMMENTS	09.13.21			
3	PER CITY COMMENTS	11.15.21			
4	PER CITY COMMENTS	12.13.21			
5	PER CITY COMMENTS	01.17.22			
6	PER CITY COMMENTS	02.24.22			
7	PER CITY COMMENTS	03.16.22			
DE	DESIGNED BY: KST				
	DRAWN BY: JYK CHECKED BY: KST				
SCALE	SCALE NORTH				
VERT: N/A HORZ: 1"=200'					
0 100' 200' 400' ORIGINAL SHEET SIZE: 24" X 36"					
SHEET TITLE					
SCHEMATIC SITE PLAN					

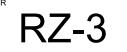


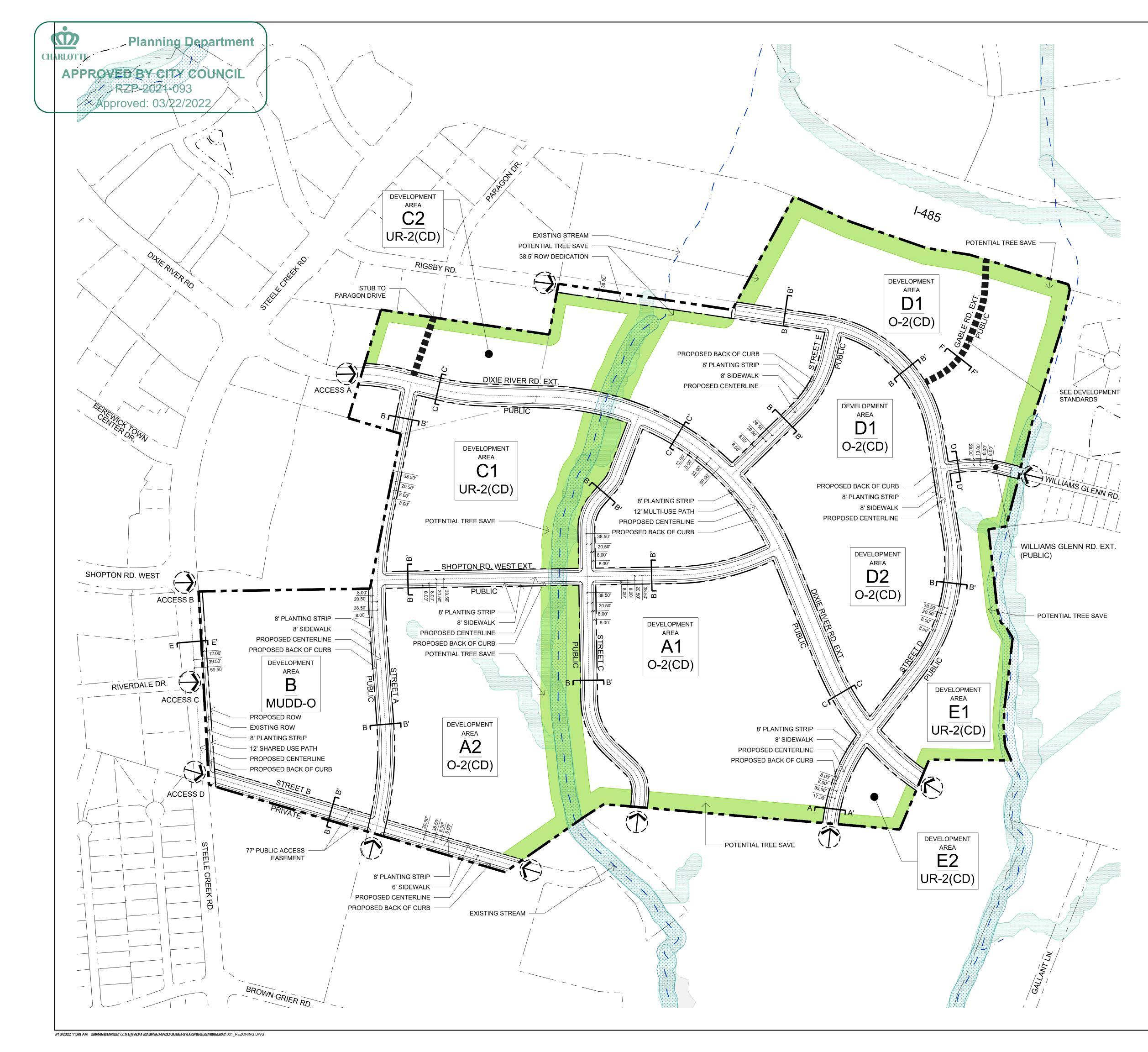


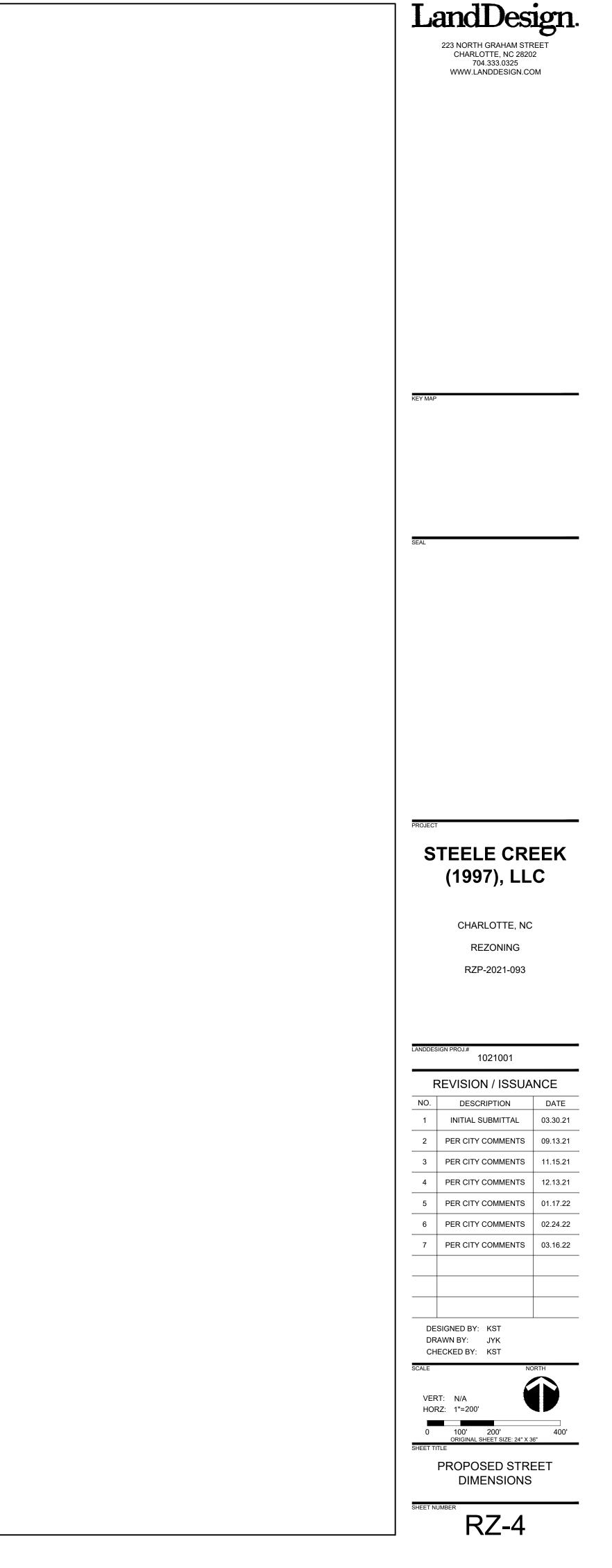
STEELE CREEK (1997), LLC

CHARLOTTE, NC REZONING RZP-2021-093

LANDDESIGN PROJ.# 1021001					
F	REVISION / ISSUANCE				
NO.	DESCRIPTION	DATE			
1	INITIAL SUBMITTAL	03.30.21			
2	PER CITY COMMENTS	09.13.21			
3	PER CITY COMMENTS	11.15.21			
4	PER CITY COMMENTS	12.13.21			
5	PER CITY COMMENTS	01.17.22			
6	PER CITY COMMENTS	02.24.22			
7	PER CITY COMMENTS	03.16.22			
DE	DESIGNED BY: KST				
	DRAWN BY: JYK CHECKED BY: KST				
SCALE	NC	DRTH			
VERT: N/A HORZ: 1"=250'					
0 125' 250' 500' ORIGINAL SHEET SIZE: 24" X 36"					
SCHEMATIC SITE PLAN ADJACENT DEVELOPMENTS					







Planning Development Standards

3/3/2022 Rezoning Petition No. 2021-093 (Steele Creek Road & I-485)

APPROVED BY CITY COUNCIL

--Acreage: ± 184.90 acres P-2021-093

CHARLOTTE

--Tax Parcel #s: #201-091-15 and #201-091-08 --Existing Zoning: R-3

--Proposed Zoning: (i) O-2 (CD); (ii) MUDD-O; (iii) and UR-2(CD), with five (5) year vested rights

-- Existing Uses: Vacant --Proposed Uses: Uses permitted by right and under prescribed conditions together with accessory uses as allowed in (i) the O-2(CD) zoning district for the portion of the Site shown as zoned O-2(CD) (as generally depicted on the Rezoning Plan); (ii) the MUDD-O zoning district for the portion of the Site shown as zoned MUDD-O (as generally depicted on the Rezoning Plan); and (iii) UR-2(CD) zoning district for the portion of the Site shown as zoned UR-2(CD) (as generally depicted on the Rezoning Plan), each as more specifically described below in Section 3 (which shall control)

--Maximum Gross Square feet of Development (See Section 3 for more details which shall control):

A. With respect to the O-2(CD) zoning district:

- (i) within Development Areas A-1 and A-2, in the aggregate up 320,000 s.f. of gross floor area of office and/or medical office uses, and medical/healthcare uses; and a heath institution (including without limitation, a community hospital) of up to 150 beds (estimated at 340,000 sq ft); together with other uses, including without limitation accessory uses, permitted within the O-2 zoning district; provided that certain permitted uses such as retail/Eating Drinking Entertainment Establishments (EDEE) are subject to the limitations set forth within the O-2 zoning district and when developed shall reduce the amount of the s.f. of floor area of permitted uses set out in item (i) above; and - (ii) within Development Areas D-1 and D-2, in the aggregate up 910,000 s.f. of gross floor area of office and/or medical office uses (provided medical office uses within Development Areas D-1 and D-2 are limited to 20,000 square feet of gross floor area in connection with conversion (reduction) of general office uses as described in Section 3 below), medical/healthcare uses; together with other uses, including without limitation accessory uses,

permitted within the O-2 zoning district; provided that certain permitted uses such as retail/EDEE are subject to the limitations set forth within the O-2 zoning district and when developed shall reduce the amount of the s.f. of floor area of permitted uses set out in item (i) above; and B. With respect to the MUDD-O zoning district (i.e. Development Area B), with up to 104,200 square feet of gross floor area of general and medical office uses (see limitation in amount of medical office uses below),

medical/healthcare uses, banks/financial institutions, retail, EDEE, breweries, indoor recreation, convenience/gasoline sales uses, Personal Services and other commercial uses (all such uses excluding general and medical office uses and banks/financial institutions uses, being referred to as "retail/EDEE/Personal Service uses" or "non-office commercial uses"); together with other uses, including without limitation, accessory uses as permitted in the MUDD-O zoning district; provided, however, no more than 80,000 square feet of gross floor area of the uses set out in item (i) above shall be retail/EDEE/Personal Services uses (subject to increases pursuant to the transfer and conversion rights described below), and no more than 25,200 square feet of gross floor area of medical office uses shall be permitted within Development Area B; and

C. With respect to UR-2 (CD) zoning district, (i) within Development Area C-1, up to 275 multi-family residential dwelling units, as further described below; (ii) within Development Area C-2, up to 200 senior living facility units comprised of independent and/or dependent care living units and continuing care/retirement; and (iii) within Development Areas E-1 and E-2 in the aggregate up to 50 single family detached or attached residential dwelling units; and such other uses as described in Section 3;

Each of items A, B and C above being more particularly described in Section 3 below which shall control, including the conversions and transfer rights described below in Section 3.

--Maximum Building Height: Height will be as set forth in the Ordinance for the applicable zoning district except that the building height in the Development Areas B and C-2 shall be limited as further described in Section 3. Building height will be measured as defined by the Ordinance.

--Parking: As required by the Ordinance.

1. General Provisions:

a. Site Location. These Development Standards, the Technical Data Sheet and Schematic Site Plan, and related graphics form the Rezoning Plan (collectively referred to as the "Rezoning Plan") associated with the Rezoning Petition filed by Steele Creek (1997), LLC ("Petitioner") to accommodate development on the approximately 184.9 acre site located off of Steele Creek Road and I-485 (the "Site") of a mixed/multi-use commercial and residential community with a community based hospital/health care facility on the Site.

b. Development Areas. For ease of reference, the Rezoning Plan sets forth various development areas as generally depicted on Sheet RZ-1 as Development Areas A-1 and A-2, Development Area B, Development Areas C-1 and C-2, Development Areas D-1 and D-2, and Development Areas E-1 and E-2 (each a "Development Area" and collectively the "Development Areas").

c. Zoning Districts/Ordinance. Development of the Site will be governed by the Rezoning Plan as well as the applicable provisions of the City of Charlotte Zoning Ordinance in effect at the time of the Rezoning approval (the "Ordinance"). Unless the Rezoning Plan establishes more stringent standards, (i) the regulations established under the Ordinance for the O-2 zoning classification for the portion of the Site so designated on the Rezoning Plan (i.e. consisting of Development Areas A-1, A-2, D-1 and D-2) shall govern all development taking place on such portion of the Site; (ii) the regulations established under the Ordinance for the MUDD-O zoning classification for the portion of the Site so designated on the Rezoning Plan (i.e. consisting of Development Area B) shall govern all development taking place on such portion of the Site, subject to the Optional Provisions provided below; and (iii) the regulations established under the Ordinance for the UR-2 zoning classification for the portion of the Site so designated on the Rezoning Plan (i.e. consisting of Development Areas C-1, C-2, E-1 and E-2) shall govern all development taking place on such portion of the Site.

d. Graphics and Alterations. The schematic depictions of the uses, parking areas, sidewalks, structures and buildings, building elevations, driveways, streets, Development Areas and other development matters and site elements (collectively the "Development/Site Elements") set forth on the Rezoning Plan should be reviewed in conjunction with the provisions of these Development Standards. The layout, locations, sizes and formulations of the Development/Site Elements depicted on the Rezoning Plan are graphic representations of the Development/Site elements proposed. Changes to the Rezoning Plan not anticipated by the Rezoning Plan will be reviewed and approved as allowed by Section 6.207 of the Ordinance.

Since the project has not undergone the design development and construction phases, it is intended that this Rezoning Plan provide for flexibility in allowing some alterations or modifications from the graphic representations of the Development/Site Elements. Therefore, there may be instances where minor modifications will be allowed without requiring the Administrative Amendment Process per Section 6.207 of the Ordinance. These instances would include changes to graphics if they are:

(i) expressly permitted by the Rezoning Plan (it is understood that if a modification is expressly permitted by the Rezoning Plan it is deemed a minor modification for the purposes of these Development Standards); or

(ii) minor and don't materially change the overall design intent generally depicted on the Rezoning Plan.

The Planning Director will determine if such minor modifications are allowed per this amended process, and if it is determined that the alteration does not meet the criteria described above, the Petitioner shall then follow the Administrative Amendment Process per Section 6.207 of the Ordinance; in each instance, however, subject to the Petitioner's appeal rights set forth in the Ordinance.

e. Number of Buildings Principal and Accessory; Accessory Building Design. Notwithstanding the number of buildings shown on the Rezoning Plan, the total number of principal buildings to be developed: (i) in the O-2(CD) zoned portion of the Site that consists of Development Areas A-1 and A-2 shall not exceed 6; (ii) in the O-2(CD) zoned portion of the Site that consists of Development Areas D-1 and D-2 shall not exceed 10; (iii) in the MUDD-O zoned portion of the Site shall not exceed 10; (iv) on the portion of the Site zoned UR-2(CD) that consists of Development Areas C-1 and C-2 shall not exceed 10; and (v) in the UR-2(CD) zoned portion of the Site that consists of Development Areas E-1 and E-2 shall not exceed 50 to accommodate single family detached as well as attached units; provided, further, the maximum number of principal buildings may be reduced. Accessory buildings and structures located on the Site shall not be considered in any limitation on the number of buildings on the Site. Accessory buildings and structures will be constructed utilizing similar building materials, colors, architectural elements and designs as the principal building(s) located within the same Development Area as the accessory structure/building.

f. Planned/Unified Development. The Site (including the various Development Areas) shall be viewed as a planned/unified development plan as to the elements and portions of the Site generally depicted on the Rezoning Plan. As such, side and rear yards, buffers, building height separation standards, FAR requirements, and other similar zoning standards will not be required internally between improvements and other site elements located on the Site. Furthermore, the Petitioner and/or owners of the Site reserve the right to subdivide the portions or all of the Site and create lots within the interior of the Site without regard to any such internal separation standards, public/private street frontage requirements and FAR requirements, provided, however, all such separation standards along the exterior boundary of the Site shall be adhered to and all FAR requirements will be regulated by any development limitations set forth in Section 3 below as to the Site as a whole and not individual portions or lots located therein.

g. Five Year Vested Rights. Pursuant to the provisions of Section 1.110 of the Ordinance and N.C.G.S. Section 160A-385.1, due to the master planned large scale nature of the development and/or redevelopment, the level of investment, the timing of development and/or redevelopment and certain infrastructure improvements, economic cycles and market conditions, this Petition includes vesting of the approved Rezoning Plan and conditional zoning districts associated with the Petition for a five (5) year period, but such provisions shall not be deemed a limitation on any other vested rights whether at common law or otherwise.

3/16/2022 11:59 AM DEVENNALE BRIVED YZ: N:E MP2 AT 623 SOHE 6 A SUDD SHIME TO VA A ISN HELZ 2048 (6020/021001 REZONING.DWG

h. Personal Services. Personal Service uses will be defined as uses that primarily provide or sell a service to customers versus the selling of goods. A personal service use may also sell products or merchandised but the sale of products and merchandise is typically ancillary. Examples of Personal Service uses include but are not limited to: beauty salons and barber shops, Spa's, Yoga and exercise studios, fitness and wellness facilities, nail salons, martial art training studios, laundries and dry cleaning establishments, locksmiths, limited scale medical services such as optometrists, dental services, and the like.

i. Gross Floor Area. When determining the maximum development levels set forth in this Rezoning Plan, gross floor area as defined in the Ordinance shall exclude any surface or structured parking facilities (including, without limitation, corridors and elevators within such facilities), enclosed loading dock/service areas, balconies, outdoor dining areas and all gathering areas whether on the roof of a building or at street level.

Limited Service Restaurant. A "Limited Service Restaurant" or "limited service restaurant" (whether capitalized or not) shall mean a restaurant with no more than 3,000 square feet of gross floor area serving primarily items that do not require on-premise cooking of food (other than heating, micro-waving cooking or similar process and the baking of premised dough).

k. Project Phasing. Development taking place on the Site may occur in phases and in such event, except as expressly required in this Rezoning Plan or by the Ordinance, certain streetscape improvements, roadway improvements and the like may take place in connection with the phase of development to which such improvements relate as described herein.

2. Optional Provisions for MUDD-O Areas (Development Area B).

The following optional provisions shall apply to the portion of the Site designated MUDD-O on the Rezoning Plan (i.e. Development Area B):

a. Development Area B Circulation. To allow maneuvering and circulation for accessory drive-through windows and for parking and/or valet to occur between buildings within Development Area B and: (i) Steele Creek Road; (ii) Shopton Road West Extension; (iii) Public Street A; and (iv) Private Street B (in all instances maneuvering and circulation may be located to the side and/or rear of buildings and parking may be located along such roads except for Steele Creek Road); provided, however, the above referenced maneuvering and circulation located on the corner parcel along Steele Creek Road and Shopton Road West Extension within Development Area B shall be limited to two (2) drive lanes between the building thereon and Shopton Road West Extension and Steele Creek Road.

Development Area B Circulation (Cont.). To allow maneuvering and circulation for accessory drive-thru windows and for parking and/or valet to occur between the buildings within Development Area B and: (i) Public Street A, (ii) Private Street B, and (iii) the internal private drives generally depicted within Development Area B; it being understood that such maneuvering and circulation shall not be allowed between the buildings located within Development Area B at the intersection of Public Street A and Private Street B, but on-street parking may be allowed along such Public Roads; (in all instances maneuvering and circulation may be located to the side and/or rear of all buildings).

c. Development Area B Drive-Through Facilities. To allow up to one (1) drive-through use with accessory drive-through window facilities (which may include a fast food restaurant or a bank with such use but not both) to be constructed within Development Area B as part of the development contemplated by the Rezoning Plan.

d. Development Area B Signage. To allow one (1) detached ground mounted sign identifying the uses/tenants located within the MUDD-O zoned area per public road front, such signs being within Development Area B with a maximum height of 20 feet and containing up to 150 square feet of sign area.

Doorways. To not require doorways to be recessed into the face of the building(s) when the abutting sidewalk width e. is greater than 12 feet and to not require doorways to be recessed when the door way is not oriented to a public road (e.g. interior parking areas).

f. Retaining Walls in MUDD-O. To allow retaining walls with a maximum height of 6' along Public Roads. If due to the proposed grades retaining walls over six (6) feet are required along a Public Road the retaining walls will be tiered so no single wall will exceed a height of six (6) feet.

a. Uses within O-2(CD) District/Developments Area A-1 and A-2. Subject to the restrictions, limitations, benefits and transfer/conversion rights listed below, the principal buildings constructed within Development Areas A-1 and A-2 may be developed with up to: (i) 320,000 s.f. of gross floor area of office and/or medical office uses, medical/healthcare uses, banks/financial institutions, and (ii) a health institution (including without limitation a community hospital) of up to 150 beds (340,000 sq ft); together with other uses, including without limitation accessory uses, permitted within the O-2 zoning district; provided that certain permitted uses such as retail/Eating Drinking Entertainment Establishments (EDEE) are subject to the limitations set forth within the O-2 zoning district and when developed shall reduce the amount of the s.f. of floor area of permitted uses set out in item (i) above.

b. Uses within O-2(CD) District/Development Areas D-1 and D-2. Subject to the restrictions, limitations, benefits and transfer/conversion rights listed below, the principal buildings constructed within Development Areas D-1 and D-2 may be developed with up to 910,000 s.f. of gross floor area of office and/or medical office uses (provided medical office uses within Development Areas D-1 and D-2 are limited to 20,000 square feet of gross floor area in connection with conversion (reduction) of general office uses as described in Section 3.f below), medical healthcare uses, banks/financial institutions; together with other uses, including without limitation accessory uses, permitted within the O-2 zoning district; provided that certain permitted uses such as retail/EDEE are subject to the limitations set forth within the O-2 zoning district and when developed shall reduce the amount of the s.f. of floor area of permitted uses set out in item (i) above.

c. Uses within MUDD-O District/Development Area B. Subject to the restrictions, limitations, benefits and transfer/conversion rights listed below, the principal buildings constructed within Development Area B on the Site may be developed with up to 104,200 square feet of gross floor area of general and medical office uses (see limitation in amount of medical office uses below), medical/healthcare uses, banks/financial institutions, retail, EDEE, breweries, indoor recreation, convenience/gasoline sales uses, Personal Services and other commercial uses (all such uses excluding general and medical office uses and banks/financial institutions uses, being referred to as "retail/EDEE/personal service uses"); together with other uses, including without limitation, accessory uses as permitted in the MUDD-O zoning district; provided however no more than 80,000 square feet of gross floor area of the uses set out above shall be retail/EDEE/Personal Service uses (subject to increases pursuant to the transfer and conversion rights described below), and no more than 25,200 square feet of gross floor area of medical office uses shall be permitted within Development Area B.

d. Uses within the UR-2(CD) District/Development Areas C-1 and C-2. Subject to the restrictions, limitations, benefits and transfer/conversion rights listed below, the principal buildings constructed within Development Area C-1 may be developed with up to 275 residential dwelling units of all types and within Development Area C-2 may be developed with up to 200 senior living facility units with independent and/or dependent living units including without limitation continuing care/retirement uses; each together with other uses, including without limitation accessory uses, permitted within the UR-2(CD) zoning district, such accessory uses may include, without limitation, community clubhouse, recreation, open space and related uses (e.g. improved passive and active open spaces, picnic/gathering shelters, gazebos, ball fields, maintenance buildings, outdoor recreational uses, and other uses typically associated with residential communities etc.).

Building heights within Development Area C-1 shall be calculated in accordance with the UR-2 district and the Ordinance. Building heights within Development Area C-2 shall be up to sixty (60') feet subject to adherence to a thirty foot (30') rear yard along the northerly boundary of Development Area C-2; provided, however, such height may be increased to eighty (80') with maintenance of such rear yard in the event the property located to the north and adjacent to Development Area C-2 is no-longer zoned or developed for single family residential uses. Height of buildings shall be calculated in the manner set

forth in the Ordinance.

e. Uses within the UR-2(CD) District/Development Areas E-1 and E-2. Subject to the restrictions, limitations, benefits and transfer/conversion rights listed below, the principal buildings constructed within Development Areas E-1 and E-2 may be developed with up to 50 single family detached or attached residential dwelling units, together with other uses, including without limitation accessory uses, permitted within the UR-2(CD) zoning district, such accessory uses may include, without limitation, community clubhouse, recreation, open space and related uses (e.g. improved passive and active open spaces, picnic/gathering shelters, gazebos, ball fields, maintenance buildings, outdoor recreational uses, and other uses typically associated with residential communities etc.).

Ordinance

Conversion Rights. Notwithstanding the provisions of Section 3 above, the following adjustments to the development levels may be permitted in order to provide appropriate flexibility in the mix of uses over time while still accounting for considerations associate with traffic adequacy and the nature of the overall master plan:

In addition to other conversion/transfer rights described herein, general office uses located within Development Areas D-1 and D-2 may be converted to medical office uses at a rate of 2.7 square feet of floor area of such uses so converted to one (1) square-foot of medical office uses so created up to a maximum of 20,000 square feet of medical office uses so created.

ii. In addition to other conversion/transfer rights described herein, office uses permitted within Development Areas A-1, A-2, D-1 and D-2 may be converted to retail, EDEE, Personal Services and other non-office commercial uses within such areas at a rate of one and ½ (1.5) square foot of gross floor of such office uses so converted to one (1) square-foot of increased non-office commercial uses so created, provided that (x) no more than 86,100 s.f. of gross floor area of permitted office uses (e.g. $\pm 7\%$ of total aggregate office uses of 1.230,000 s.f. within the O-2(CD) portion of the Site as described in the Rezoning Plan) may be converted to such non-office commercial uses, and such non-office commercial uses shall otherwise comply with the requirements of the O-2 zoning district.

3. <u>Permitted Uses, Development Area Limitations, and Transfer & Conversion Rights:</u>

Building heights within the O-2 (CD) District shall be calculated in accordance with such district and the Ordinance.

Building heights within the O-2 (CD) District shall be calculated in accordance with such district and the Ordinance.

Building heights within the MUDD-O district shall be up to ninety-five (95) feet for hotel uses; all other buildings shall be up to sixty-five (65) feet in height; and all shall be calculated in accordance with the Ordinance.

Building heights within Development Areas E-1 and E-2 shall be calculated in accordance with the UR-2 district and the

In addition to other conversion/transfer rights described herein, office uses permitted within Development Areas A-1, iii. A-2, D-1 and D-2 may be converted to a bank/financial institution use with accessory drive-through window facilities at a rate of ten (10) square feet of gross floor area of office uses to one (1) square-foot of bank/financial institution use with drive-through, provided no more than one such bank/financial institution use with accessory drive-through facilities shall be permitted in the aggregate within Development Areas A-1, A-2, D-1 and D-2.

g. Transfer Rights. In order to provide flexibility in responding to market and other factors, provided that applicable uses are permitted within the designated Development Areas, up to 20% of the development levels set forth for an applicable Development Area or Areas may be transferred to another Development Area or Areas where such use is permitted.

h. Tracking. An entitlement tracking chart shall be provided to Planning, Design, and Development Department with each land development application submittal, which shall provide, if applicable, a written summary of the entitlements so converted or transferred and the resulting modifications to the development levels permitted in this Rezoning Plan.

i. Drive Through Window Uses - Development Area B. One (1) restaurant with accessory drive-through window facilities (including a Limited Service Restaurant), or one (1) bank/financial institution use with accessory drive-through window facilities may be constructed within Development Area B as allowed by the Optional Provisions above, and one convenience store with gasoline sales may be constructed within Development Area B. Furthermore, one (1) bank/financial institution with accessory drive-through window facilities may be located within Development Areas A-1, A-2, D-1 and D-2.

j. Parking Prohibited as a Principal Use. Parking will not be allowed within the MUDD-O zoned area as a principal use. Parking areas constructed within each Development Area will be constructed as part of an allowed non-residential or residential use and shall be allowed on an interim basis as construction takes place.

4. Transportation Improvements and Access/Pedestrian Circulation:

I. Proposed Improvements:

The Petitioner plans to provide or cause to be provided on its own or in cooperation with other parties who may implement portions of the improvements, the improvements set forth below to benefit overall traffic patterns throughout the area in accordance with the following implementation provisions.

a. Phasing. Road improvements shall be completed in phases, or subphases, that align with the permitted uses and development levels described below, subject to the adjustments permitted by Section 3. above such as conversions/transfers of uses and other provisions of Section 3. Prior to the development proceeding in a subsequent phase or subphase of development for transportation purposes, the roadway improvements listed for the given phase (or subphase) shall be substantially completed prior to issuance of the first certificate of occupancy for development to take place in such Phase or subphase, subject to other provisions of this Section 4. The primary phases for transportation purposes and accompanying improvements are set forth below in this subsection.

In addition, Petitioner may seek to adjust the primary phasing set forth herein and the accompanying development levels set forth below to reflect variations in the nature and amount of development from the phasing set forth herein or by way of "sub-phases" within the primary phases, administratively upon the reasonable approval of CDOT, or NCDOT (as applicable) which approval may be based upon appropriate adjustments reflecting ITE daily or peak hour trip generation assessments, or CDOT or NCDOT (as applicable) may require for such approval the completion of traffic impact analysis or technical transportation memorandum, as applicable, following customary standards supporting adjustments to the applicable phases or sub-phases of development and the accompanying transportation improvements.

Transportation Phase I Development Levels:

- Community hospital/health care uses with up to 150 beds (estimated to be approximately 340,000 square feet);
- Up to 120,000 square feet of gross floor area of medical office uses;
- Up to 275 multi-family residential dwelling units;
- Up to 200 senior living facility units comprised of independent and/or dependent care living units and continuing care/retirement uses.
- **Transportation Phase II Development Levels Full Build-out:**
- The development associated with Transportation Phase I set forth above; and
- All other allowed development as more particularly described in Section 3 above.
- b. Phase I Improvements:

The following roadway improvements constitute the Phase I Improvements associated with the Phase I Development Level set forth above in subsection a.:

- Steele Creek Road and I-485 Outer Loop On/Off Ramps
- Construct an eastbound right turn lane on the I-485 Off Ramp with 500 feet of storage length and appropriate taper. • Modify signal as necessary.

i. Steele Creek Road and Dixie River Road / Access A

- Extend the westbound Access A left turn lane to provide 200 feet of storage length and appropriate taper.
- Construct an additional westbound Access A right turn lane. Provide 250 feet of storage length on each right turn lane along with an appropriate taper.
- Construct a northbound Steele Creek Road right turn lane with 350 feet of storage length and appropriate taper.
- Modify signal as necessary.

iii. Steele Creek Road and Shopton Road / Access B

- Construct an additional westbound Access B left turn lane. Provide 350 feet of storage length on each left turn lane along with an appropriate taper.
- Extend the exclusive westbound Access B right turn lane to provide 425 feet of storage length and appropriate taper. Extend the median on Access B to the end of the right turn lane taper.
- Convert the existing southbound Steele Creek Road right turn lane to a through lane. Construct 800 feet of departure lane.
- Construct a southbound Steele Creek Road right turn lane with 225 feet of storage length and appropriate taper. Construct an additional southbound Steele Creek Road left turn lane with 250 feet of storage length and appropriate

• Modify signal as necessary.

- Steele Creek Road and Brown Grier Road
- Construct an additional southbound Steele Creek Road left turn lane. Provide 350feet of storage length on each left turn lane along with an appropriate taper.
- Modify signal as necessary.

c. Phase II Improvements - Full Build-Out:

The following roadway improvements constitute the Phase II Improvements associated with the Phase II Development Level (Full-Build-out) set forth above in subsection a .:

- Steele Creek Road and Dixie River Road / Access A
- Extend the westbound Access A left turn lane to provide 250 feet of storage length and appropriate taper.
- Construct an additional westbound Access A right turn lane. Provide 450 feet of storage length on each right turn lane along with an appropriate taper.
- Extend the northbound Steele Creek Road right turn lane to provide 350 feet of storage length and appropriate
- Extend the southbound Steele Creek Road left turn lanes to provide 350 feet of storage length on each and appropriate taper.
- Modify signal as necessary.

Steele Creek Road and Riverdale Drive / Access C

- Construct Access C as a right-in/right-out intersection.
- Construct a northbound Steele Creek Road right turn lane with 100 feet of storage length and appropriate taper.

- Construct Access D as a right-in/right-out intersection.
- Construct a northbound Steele Creek Road right turn lane with 100 feet of storage length and appropriate taper.

iv. Brown Grier Road and Cedar Hill Drive / Annabelle Place

- Extend the westbound Brown Grier Road left turn lane to provide 500 feet of storage and appropriate taper.
- Reconfigure the southbound Annabelle Place approach to one left turn lane and one shared through/right lane. Provide 450 feet of storage on the left turn lane along with an appropriate taper.
- Install a traffic signal.

Brown Grier Road and Pulte Residential Driveway

• Extend the southbound Pulte Residential Driveway right turn lane to provide 175 feet of storage and the appropriate taper.

Brown Grier Road and Sandy Porter Road

- Construct an additional northbound Sandy Porter Road right turn lane. Provide 250 feet of storage length on each right turn lane along with an appropriate taper.
- Modify signal as necessary.

vii. Arrowood Road and I-485 Outer Loop On/Off Ramps

- Channelize the eastbound Arrowood Road right turn lane. Construct 500 feet of departure lane on the On Ramp to allow the right turn lane to be free-flowing.
- Extend the eastbound Arrowood Road right turn lane to provide 400 feet of storage and the appropriate taper.
- Modify signal as necessary.
- viii. Arrowood Road and I-485 Inner Loop On/Off Ramps
- Extend the northbound exit ramp left turn lane to provide 425 feet of storage and the appropriate taper.

II. Standards, Phasing and Other Provisions.

a. CDOT Standards. All of the foregoing public roadway improvements will be subject to the standards and criteria of CDOT and NCDOT (as it relates to the roadway improvements within its road system authority). It is understood that such improvements may be undertaken by the Petitioner on its own or in conjunction with other development or roadway projects taking place within the broad Steele Creek, by way of any applicable private/public partnership effort or other public sector project support.

b. Phasing & Sub-phasing Adjustments to Required Roadway Improvements. Phasing of the roadway improvements is set forth in subsection I.a. above but as indicated can be altered with the mutual written consent of Petitioner, CDOT and as applicable NCDOT on an administrative basis. Furthermore, as indicated sub-phases of development within the primary Phase I Permitted Development and Phase II Permitted Development may be implemented upon satisfactory review and approval by Petitioner, CDOT and as applicable NCDOT of applicable transportation analysis of the requested sub-phase of development and adjustments to the level of required roadway improvements may be approved and implemented on an administrative basis.

Right of-Way Dedication. Subject to the qualifications set forth herein, right-of-way to be dedicated for the required roadway improvements described in above will be dedicated via fee simple conveyance before the certificate of occupancy is issued for the level of improvements required by the phasing tied to the identified roadway improvements as described above and on this Rezoning Plan. The Petitioner will provide a permanent sidewalk easement for any of the proposed sidewalks located along the public streets located outside of the right-of-way. The permanent sidewalk easement will be located at a minimum of two (2) feet behind the sidewalk where feasible.

d. Substantial Completion. Reference to "substantial completion" or "substantially completed" for certain improvements as set forth in the provisions of Section 4.I above shall mean completion of the roadway improvements in accordance with the standards set forth in Section 4.II.a above provided, however, in the event certain non-essential roadway improvements (as reasonably determined by CDOT) are not completed at the time that the Petitioner seeks to obtain a certificate of occupancy for building(s) on the Site in connection with related development phasing described above, then CDOT will instruct applicable authorities to allow the issuance of certificates of occupancy for the applicable buildings, and in such event the Petitioner may be asked to post a letter of credit or a bond for any improvements not in place at the time such a certificate of occupancy is issued to secure completion of the applicable improvements.

Right-of-way Availability. It is understood that some of the public roadway improvements referenced in subsection I. above may not be possible without the acquisition of additional right of way. If after the exercise of diligent good faith efforts over a minimum of a 60-day period, the Petitioner is unable to acquire any land necessary to provide for any such additional right of way upon commercially reasonable terms and at market prices, then CDOT, the City of Charlotte Engineering Division or other applicable agency, department or governmental body may agree to proceed with acquisition of any such land. In such event, the Petitioner shall reimburse the applicable agency, department or governmental body for the cost of any such acquisition including compensation paid by the applicable agency, department or governmental body for any such land and the expenses of such proceedings. Furthermore, in the event public roadway improvements referenced in subsection a. above are delayed because of delays in the acquisition of additional right-of-way as contemplated herein and such delay extends beyond the time that the Petitioner seeks to obtain a certificate of occupancy for building(s) on the Site in connection with related development phasing described above, then CDOT will instruct applicable authorities to allow the issuance of certificates of occupancy for the applicable buildings; provided, however, Petitioner continues to exercise good faith efforts to complete the applicable road-way improvements; in such event the Petitioner may be asked to post a letter of credit or a bond for any improvements not in place at the time such a certificate of occupancy is issued to secure completion of the applicable improvements.

f. Alternative Improvements; Mitigation in Lieu. In addition to other provisions set forth herein, changes to the above referenced roadway improvements can be approved through the Administrative Amendment process upon the determination and mutual agreement of Petitioner, CDOT and the Planning Director; provided, however, the proposed alternate transportation improvements provide (in the aggregate) comparable transportation network benefits to the improvements identified in this Petition. In addition to the foregoing, in the event the right of way is not available for any reason after the good faith efforts of the Petitioner, the Petitioner may work with the CDOT and/or NCDOT as applicable to either (i) identify alternative improvements to implement traffic mitigation in lieu of the improvements impacted by the lack of right of way a described in subsection f. below; or (ii) contribute to the City and/or NCDOT as applicable, an amount equal to the estimated cost of the road improvements not completed due to the lack of available right of way, such funds to be used to complete such alternative roadway improvements in the general area of the Site in a manner reasonable agreeable to the Petitioner, the CDOT and/or NCDOT as applicable.

g. Street Network. The overall street network is conceptual in nature and may be adjusted during the permitting process so long as the provisions of the Ordinance related to connectivity, block lengths and links are adhered to. It is understood, additional Ordinance required streets may identified during the land development permitting process.

III. Access, and Pedestrian Circulation.

a. External Access Points. Access to the Site will be in the manner generally depicted on the Rezoning Plan including without limitation Dixie River Road Extension, Shopton Road West Extension and Williams Glenn Road Extension; and subject to the provisions of subsection III.b. below from Gable Road Extension.

b. Reservation of Right of Way for Gable Road Extension. In order to support the long-term area transportation network performance, the following provisions relate to reservation of a right of way across a portion of the Site to provide for a possible extension of Gable Road by bridge across I-485 into Development Area D1 to connect to Public Street D as generally depicted on the Rezoning Plan (subject to appropriate adjustments to reflect site conditions) (the "Gable Road Extension"):

i. Petitioner, or assigns, shall reserve a 77' wide right of way across a portion of Development Area D1 as generally depicted on the Rezoning Plan to provide for the possible Gable Road Extension (the contemplated cross-section of such Gable Road Extension is described in Section 6.h. below).

ii. Petitioner, or assigns, shall not be responsible for work nor costs associated with the Gable Road Extension; provided however, Petitioner, or assigns, may, in its discretion, work with CDOT in connection with alternative road improvements that may result in the construction of the Gable Road Extension in lieu of other network related improvements contemplated by Section 4.I.c. above.

iii. The reservation of the 77' wide right of way for such Gable Road Extension shall remain in existence for a period of ten (10) years from initial approval of this Rezoning Plan by City Council, unless such reservation is earlier relinquished based upon a reasonable determination by CDOT that the City shall not acquire from Petitioner, or its assigns, for fair market value compensation such right of way and shall not begin construction of the Gable Road Extension within such ten (10) year period.

iv. Notwithstanding item iii. above, if within the above-referenced ten (10) year period, either (x) the City has acquired by purchase from Petitioner, or its assigns, at then current market value, or by condemnation for current market value, fee simple title to the right-of-way of the Gable Road Extension, or (y) the City has identified such Gable Road Extension right of way acquisition and construction for CIP funding and bond referendum approval for such funding has been achieved, then the above-referenced ten (10) year construction period shall be extended for an additional five (5) years provided that the City shall also acquire the right of way within such additional five (5) year period (If, however, item (y) has occurred and materia mobilization toward construction by way of design and related approvals is under way, Petitioner and CDOT will work in good faith to allow for a limited reasonable extension of the construction period.



704.333.0325 WWW.LANDDESIGN.COM

STEELE CREEK (1997), LLC

> CHARLOTTE, NC REZONING RZP-2021-093

1021001 **REVISION / ISSUANCE** NO. DESCRIPTION DATE INITIAL SUBMITTAL 03.30.21 PER CITY COMMENTS 09.13.21 PER CITY COMMENTS 11.15.21 4 PER CITY COMMENTS 12.13.21 PER CITY COMMENTS 01.17.22 PER CITY COMMENTS 02.24.22 7 PER CITY COMMENTS 03.16.22 DESIGNED BY: ----DRAWN BY: ----CHECKED BY: ----VERT: N/A HORZ: N/A ORIGINAL SHEET SIZE: 24" X 36"

DEVELOPMENT STANDARDS

In light of the reservation of right of way by Petitioner, or its assigns, as described above, it is intended that CDOT and the Petitioner, or its assigns, shall cooperate in good faith in connection with Petitioner's plans to development within Development Area D1 with such cooperation to include for instance coordination of access to and from proposed development parcels within Development Area D1 in a manner reasonably necessary to facilitate such development.	ii. Pitched roofs, if provided, shall be symmetrically slo sheds may be no less than 2:12, unless a flat roof architecturaiii. Usable porches and stoops shall form a predominant
c Dinternal Access Points. The number and location of access points internal to the Site to and from the Public Roads and internal driveways will be determined during the building permit process and thereafter additional or fewer driveways and/or additional roads may be installed or genoved with approval from appropriate governmental authorities subject to applicable statutes, ordinances and regulations.	side of the building. Usable front porches, when provided entry-level porches may be covered but should not be enclose iv. All corner/end units that face a public or private stree and side of the unit or provide blank wall provisions that he
d Cross-section for Designated Public Network Streets. The Public Roads as generally depicted on Sheet RZ-1 will be designed to meet an acceptable public street cross section as depicted on Sheet RZ-2 and as may be described in Section 6 below.	 levels. v. Garage doors visible from public or private streets sh 24 inches from the front wall plane and additional archi elements over the garage door opening.
 e. Modifications. Minor modifications to the alignment of the internal vehicular circulation and driveways may be made by the Petitioner, with the approval of Planning and CDOT, to accommodate changes in traffic patterns, parking layouts and any adjustments required for approval in accordance with published standards. f. Public Road Designations and Installations. Public roads will be extended, constructed and dedicated as public 	 vi. Walkways should be provided to connect all residentia vii. Townhouse and Attached Single Family buildings from to 5 individual units or fewer. The number of individual unit
 roads in accordance with the phasing plan described above in this Section 4. 5. Architectural Standards and Parking Location Restrictions 	5-unit buildings are adjacent.6. <u>Streetscape, Landscaping and Buffer:</u>
a. MUDD-O Design Standards. It is intended that Rezoning Plan for the portion of the Site zoned MUDD-O provide a horizontal mix of uses that includes office, retail, EDEE, personal service uses, and other permitted uses in a manner that creates a unified development pattern with generally coordinated streetscape elements, landscaping, open spaces and quality building materials. The Rezoning Plan for the portion of the Site zoned MUDD-O will seek to emphasize pedestrian	a. Steele Creek Road. A thirty-foot (30') setback as m be provided in Development Area B. An twelve (12) for provided along Steele Creek Road.
connections between uses and create a link between the non-residential uses along Steel Creek Road the adjacent uses. Long expanses of blank walls in excess of 20 feet will be limited, and where they are necessary will be treated with a combination of architectural expressions such as changes in materials, fenestration, windows, building setback and landscaping, artwork, display cases or other similar items.	b. Shopton Road West Extension. A twenty-foot (20 along Shopton Road West Extension. An eight (8) foot sid provided along Shopton Road West Extension.
 b. Non-residential Design Standards. In addition to subsection 5.a. above as to the portion of the Site zoned MUDD-O, non-residential buildings shall adhere to the following standards: 	c. Dixie River Road Extension . A twenty-foot (20') see Road Extension will be provided. A twelve (12) foot mu provided along Dixie River Road Extension.
i. Building Materials . The principal buildings constructed on the portion of the Site zoned MUDD-O may use a variety of building materials. The building materials used for such buildings (other than structured parking facilities, if any) will be a combination of the following: glass, brick, stone, simulated stone, pre-cast stone, precast concrete, synthetic stone, stucco, cementitious siding (such as hardy-plank), EIFS or wood. Vinyl as a building material will not be allowed except on windows and soffits.	d. Public Street A, C, and D. Along Site's frontage or the back of curb will be provided. An eight (8) foot planting setback. It is noted that the cross section for Public Stree classification.
 Building Placement and Site Design. Building placement and site design shall focus on and enhance the pedestrian environment on public or private network required streets, through the following: a) Buildings shall be placed so as to present a front or side façade to all streets. 	e. Public Street E. Along Site's frontage on Public Str be provided. An eight (8) foot planting strip and a six (6) for the cross section for Public Street E will be a local office Rezoning Plan.
 b) Facades fronting streets shall include a combination of windows and operable doors for a minimum of 60% of each frontage elevation transparent glass between 2' and 10' on the first floor. Up to 20% of this requirement may be comprised of display windows. These display windows must maintain a minimum of 3'-0" clear depth between window and rear wall. Windows within this zone shall not be screened by film, decals, and other opaque material, glazing finishes or window treatments. The maximum sill height for required transparency 	 f. Private Street B. A 20-foot setback as measured from eight (8) foot planting strip and an eight (8) foot sidewalk with g. Williams Glenn Road Extension. A 20-foot setback Williams Glenn Extension. An eight (8) foot planting strip a Extension.
 shall not Urban Design Open exceed 4'-0" above adjacent street sidewalk. c) The facades of first/ground RZ-4 floor of the buildings along streets shall incorporate a minimum of 30% masonry materials such as brick or stone. d) Direct pedestrian connections shall be provided between street facing doors, corner entrance features to sidewalks on adjacent streets. e) Building elevations shall not have expanses of blank walls greater than 20 feet in all directions and 	h. Possible Extension of Gable Road . If, as described above) is constructed, the right of way for such extra measured from the back of curb will be provided. An eig provided within this setback. It is noted that the cross section office/commercial wide street section with bike lanes as ge 4.III.b. above, Petitioner, or assigns, shall not be responsibe Extension.
architectural features wallsf) Building elevations shall be designed with vertical bays or articulated architectural features which shall include a combination of at least three of the following: a combination of exterior wall offsets (projections and recesses), columns, pilasters, change in materials or colors, awnings, arcades, or other architectural elements.g) Buildings shall be a minimum height of 22'.	 i. Buffer and/or Landscape Areas. Buffers and landscond the Rezoning Plan. <i>All buffers can be reduced per the pro</i> 7. <u>Environmental Features & Open Space</u> a. Post Construction Ordinance. The Petitioner shall
h) Multi-story buildings shall have a minimum of 20% transparency on all upper stories.	Post Construction Controls Ordinance.
iii. Service Areas, Drive-Through Lanes & Mechanical Equipment. The service areas of the new buildings constructed within Development Area B will be screened from the adjoining Public Roads with walls designed to complement the building architecture of the adjacent buildings and/or landscaping. Architectural features such as, but not limited to, banding, medallions, changes in color or design features or materials will be provided to avoid a sterile, unarticulated blank treatment of such walls. Drive-throughs located between the building and the street shall be screened	b. Storm Water Approval . The location, size, and typ Plan are subject to review and approval as part of the full d this rezoning. Adjustments may be necessary in order to accu- site discharge points.
with landscaping and/or low masonry walls. iv. Screening of Structures . Meter banks, transformers and similar utility structures will be screened where visible from	 c. Tree Ordinance. The Site will comply with the TRezoning Plan and are subject to change upon further engine d. SWIM/PCSO Buffer. Development within any SY
 public view at grade level. v. Backflow Preventers. Above ground back flow preventers and transformers will not be located within the Open Space Areas or within the required Urban Open Space unless they are required to serve the Open Space Areas in which they are located. Above ground back flow preventers and transformers that are located within the Open Space Areas as allowed by 	approval by Charlotte-Mecklenburg Storm Water Servic acknowledges intermittent/perennial stream delineation rep development plans for permitting and are not approved with
 this Section will be screened. vi. Mechanical Equipment Screening. Roof top HVAC and related mechanical equipment will be screened from public view at grade level at the right-of-way location. 	e. Greenway Dedication. The Petitioner shall dedica western side of Steele Creek along the eastern side of the s the future Steele Creek Greenway prior to the first certifica save area for the overall development may be permitted in within the Site.
 vii. Dumpster Screening. Dumpster areas and recycling areas will be enclosed by a solid wall or fence with one side being a decorative gate. The wall or fence used to enclose the dumpster will be architecturally compatible with the building materials and colors used on the principal building. c. Multi-Family Design Guidelines. The following provisions shall only apply to multi-family development taking 	 f. Open Space Park Dedication. The Petitioner shall of Recreation for a future neighborhood park to be developed by area to be dedicated shall be two (2) acres. Tree save for the
c. Multi-Family Design Guidelines. The following provisions shall only apply to multi-family development taking place on the Site: General Site Considerations:	g. Open Space Generally. In addition to open space an Mecklenburg County Park & Recreation, the Petitioner shall
i. Buildings shall front a minimum of 50% of the total required street frontage along Dixie River Road and Public Street A on the Site (exclusive of driveways, pedestrian access, points, accessible open space, tree save or natural areas, tree replanting areas and storm water facilities).	 located throughout the Site. The usable open space shall in recreate or gather outdoors. 8. <u>Signage:</u>
ii. All principal and accessory buildings abutting Dixie River Road and Public Street shall comprise a minimum of 30% of that building's entire façade facing such network street using brick, natural stone (or its synthetic equivalent), stucco or other material approved by the Planning Director. Vinyl shall be prohibited except for handrails, windows or door trim.	 a. Signage as allowed by the Ordinance and by the Optio 9. <u>CATS:</u>
 Facade Composition & Articulation iii. The principal entrance of a building shall be articulated and expressed in greater architectural detail than other building 	a. At the request of CATS, the Petitioner shall install tw the Dixie River Road Extension and one (1) along Steele C and the Petitioner. Installation of the pads shall take place
 entrances. iv. Ground floor elevations shall be treated with a combination of fenestration, clear glass, prominent entrances, change in materials, building step backs, art work and landscaping. Blank walls cannot be addressed with landscape elements only. 	building within the adjacent Development Area. 10. <u>Lighting:</u>
v. The Facades of first/ground floor of the buildings along Public Roads shall incorporate a minimum of 25% masonry materials such as brick, stucco or stone.	a. All new lighting within the Site shall be full cut-off ty be installed along the driveways, sidewalks, and parking area
vi. Public Road fronting Facades and End fronting Facades shall be articulated and designed to create additional visual interest by varying architectural details, building materials, the roof line, and building offsets.	b. Detached lighting within the Site, except street light health care facility on the Site, will be limited to 25 feet in feet in height in the portions of the used for residential uses.
 vii. First Story Facades of all buildings along Public Roads shall incorporate columns, awnings, arcades, windows, doors, or other architectural elements. viii. Facades shall provide visual divisions between the first two stories and the upper level stories, when the building 	 c. Lighting for the portion of the Site used for the health Amendments to the Rezoning Plan:
viii. Facades shall provide visual divisions between the first two stories and the upper level stories, when the building height is more than two stories, through architectural means such as courses, awnings, or a change in primary façade materials or colors.	 <u>Amendments to the Rezoning Plan</u>: Future amendments to the Rezoning Plan (which inc then Owner or Owners of the applicable Development Area
 ix. Facades above the first two stories shall incorporate windows, arches, or other architectural details. x. Foundations, where provided, shall be constructed as a distinct building element that contrasts with Facade materials. Exposed above-ground foundations shall be coated or faced in cement, stucco, brick, manufactured stone, or natural stone to 	 with the provisions herein and of Chapter 6 of the Ordinance 12. <u>Binding Effect of the Rezoning Application</u>:
 contrast with facade materials. xi. Building elevations shall be designed with vertical bays or articulated architectural façade features which may include but not be limited to a combination of exterior wall offsets, projections, recesses, pilasters, banding and change in materials 	a. If this Rezoning Petition is approved, all conditions Rezoning Plan will, unless amended in the manner provided benefit of the Petitioner and subsequent owners of the Si successors in interest or assigns.
 still not be minied to a combination of exterior wan offsets, projections, recesses, phasters, banding and change in materials or colors. xii. Buildings shall be designed with a recognizable architectural base on all facades facing public roads. Such base may be executed through use of Preferred Exterior Building Materials or articulated architectural façade features and color 	5
 changes. xiii. Long pitched or flat roof lines shall avoid continuous expanses without variation by including changes in height and/or roof form, to include but not be limited to gables, hips, dormers or parapets. 	

roof form, to include but not be limited to gables, hips, dormers or parapets.
d. Single Family Attached Design Guidelines. The following provisions shall only apply to single-family attached development taking place on the Site:

i. To provide privacy, all residential entrances within 15 feet of the sidewalk must be raised from the average sidewalk grade a minimum of 24 inches.

cally sloped no less than 5:12, except that roofs for porches and attached nitectural style is employed.

ominant feature of the building design and be located on the front and/or provided, should be covered and be at least 6 feet deep. Stoops and e enclosed.

ate street should have a porch or stoop that wraps a portion of the front is that limit the maximum blank wall expanse to 10 feet on all building

treets should minimize the visual impact by providing a setback of 12 to al architectural treatments such as translucent windows or projecting

esidential entrances to sidewalks along public and private streets.

ings fronting public or private network required streets should be limited dual units per building should be varied in adjacent buildings if multiple

ck as measured from the existing back of curb of Steel Creek Road will (12) foot sidewalk and minimum eight (8) foot planting strip will be

foot (20') setback as measured from the right-of-way will be provided foot sidewalk and a minimum of an eight (8) foot planting strip will be

t (20') setback as measured from the existing back of curb of Dixie River foot multi use path and minimum eight (8) foot planting strip will be

ntage on Public Street A, C, and D, a 20 foot setback as measured from planting strip and an eight (8) foot sidewalk will be provided within this lic Street C transitions from a local office to a residential wide street

ublic Street E, a 20-foot setback as measured from the back of curb will ix (6) foot sidewalk will be provided within this setback. It is noted that 1 office/commercial narrow street section as generally depicted on the

ured from the back of curb will be provided along Private Street B. An walk will be provided along Private Street B.

ot setback as measured from the back of curb will be provided along g strip and a six (6) foot sidewalk will be provided along Williams Glenn

a described in subsection 4.III. b. above, Gable Road Extension (as such extension shall be no more than 77' wide and a 20-foot setback as An eight (8) foot planting strip and an eight (8) foot sidewalk will be ss section for the possible Gable Road extension will be a modified local es as generally depicted on the Rezoning Plan. As stated in subsection esponsible for the work nor the costs associated with such Gable Road

d landscaped areas shall be provided in the manner as generally depicted the provisions of the Ordinance.

her shall comply with the Charlotte City Council approved and adopted

and type of storm water management system depicted on the Rezoning he full development plan submittal and are not implicitly approved with er to accommodate actual storm water treatment requirements and natural

th the Tree Ordinance. Tree save area are generally depicted on the r engineering of the Site.

any SWIM/PCSO Buffer shall be coordinated with and subject to Services and mitigated if required by City ordinance. Petitioner tion reports are subject to review and approval upon submission of ed with rezoning decisions."

l dedicate a thirty-five (35) foot SWIM buffer as an easement on the of the site to Mecklenburg County for storm water and development of certificate of occupancy within the applicable Development Area. Tree itted in this area. It is noted, the 35' SWIM buffer may not be entirely

er shall dedicate Development Area E2 to Mecklenburg County Park and eloped by Mecklenburg County and/or others. The minimum size of the e for the overall development shall not be permitted in this area.

space areas improved with greenway amenities as may be developed by her shall provide a minimum of one (1) acre of useable open space area(s) shall include benches, seating areas, trails, and/or other opportunities to

e Optional Provisions listed above may be provided.

nstall two (2) ADA compliant standard concrete bus waiting pads along Steele Creek Road frontage in locations reasonably acceptable to CATS e place prior to issuance of the first certification occupancy for the first

tt-off type lighting fixtures excluding lower, decorative lighting that may ing areas in portions of the Site.

eet lights located along Public Roads and within parking areas for the feet in height in the portions of the Site for non-residential uses and 20 Il uses.

health care facility on the Site shall comply with Ordinance standards.

hich includes these Development Standards) may be applied for by the ent Area portion of the Site affected by such amendment in accordance dinance.

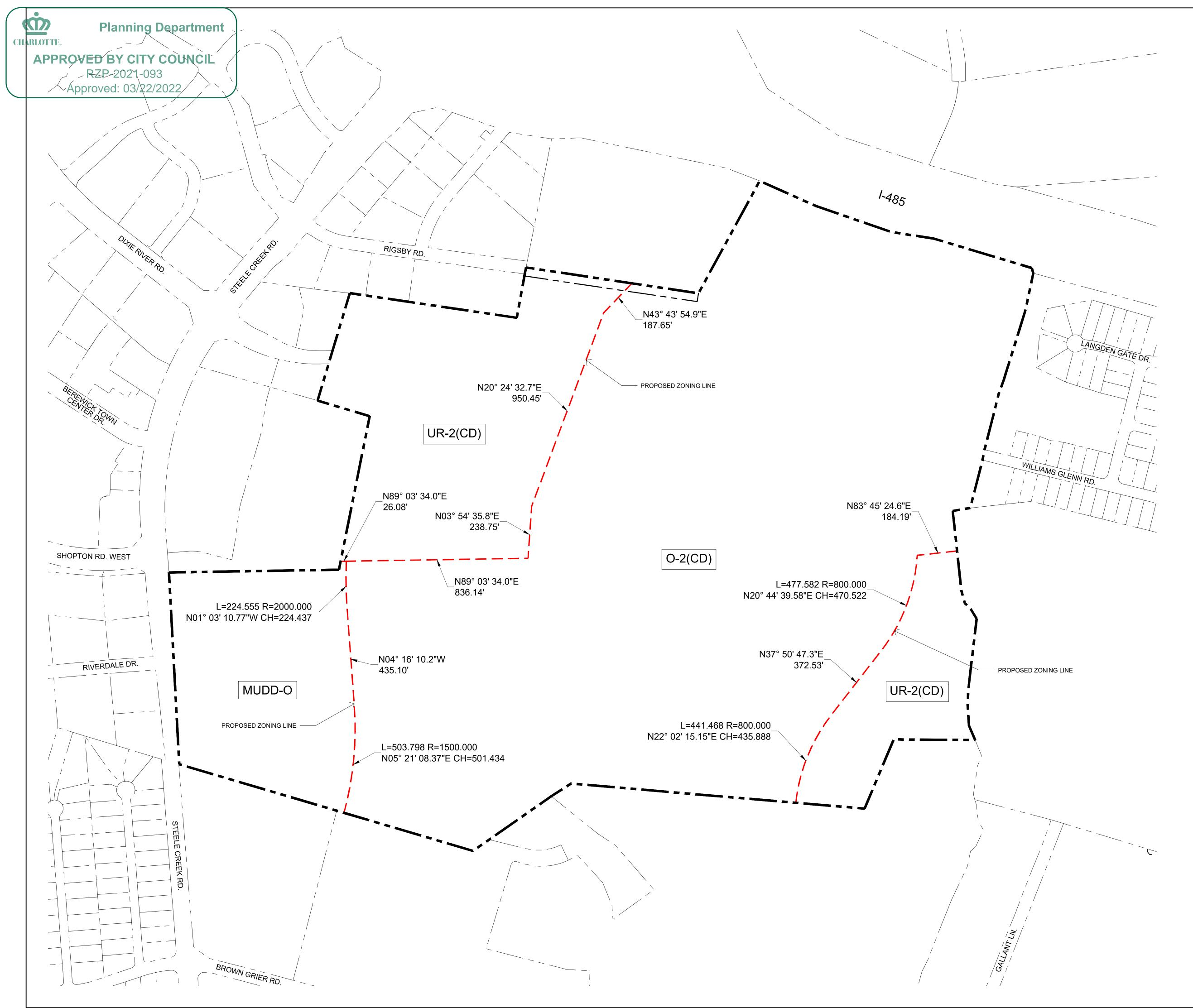
nditions applicable to the development of the Site imposed under the rovided herein and under the Ordinance, be binding upon and inure to the the Site and their respective heirs, devisees, personal representatives,



STEELE CREEK (1997), LLC

CHARLOTTE, NC REZONING RZP-2021-093

LANDDESIGN PROJ.# 1021001					
REVISION / ISSUANCE					
NO.	DESCRIPTION	DATE			
1	INITIAL SUBMITTAL	03.30.21			
2	PER CITY COMMENTS	09.13.21			
3	PER CITY COMMENTS	11.15.21			
4	PER CITY COMMENTS	12.13.21			
5	PER CITY COMMENTS	01.17.22			
6	PER CITY COMMENTS	02.24.22			
7	PER CITY COMMENTS	03.16.22			
DR	DESIGNED BY: KST DRAWN BY: JYK CHECKED BY: KST				
SCALE NORTH					
VERT: N/A HORZ: N/A					
ORIGINAL SHEET SIZE: 24" X 36" SHEET TITLE					
DEVELOPMENT STANDARDS					



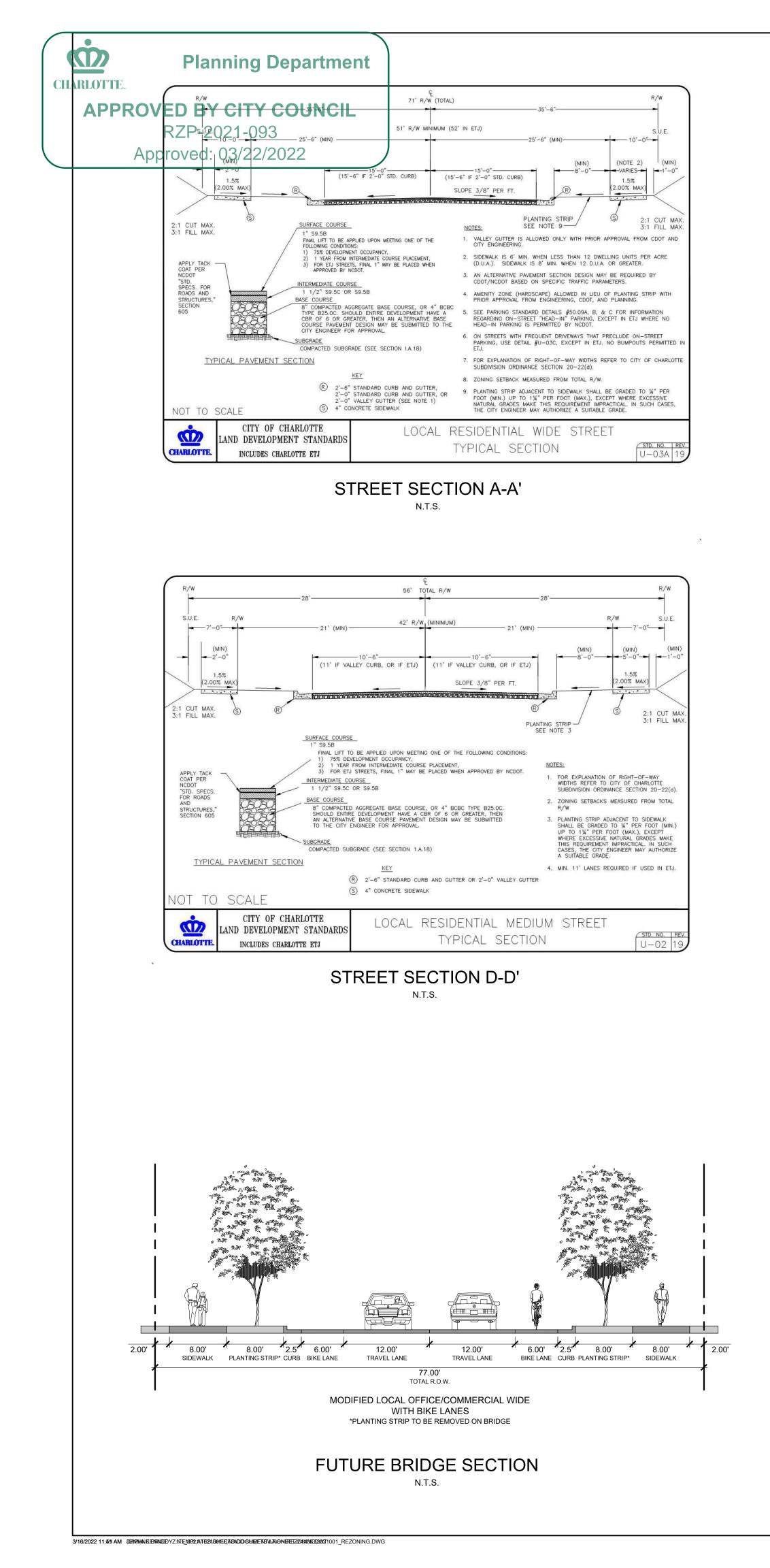
3/16/2022 11:59 AM DENNINE BIRNED YZ:N:E1092:AT 623190/162.630/100.5HD/E151&AAIONEFEE204386020/21001_REZONING.DWG

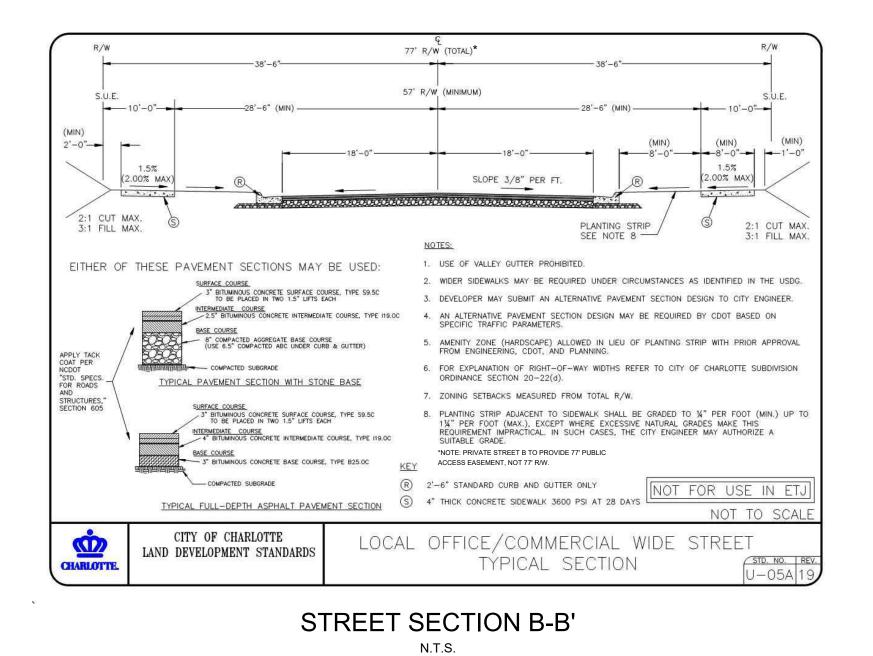
LandDesign. 223 NORTH GRAHAM STREET CHARLOTTE, NC 28202 704.333.0325 WWW.LANDDESIGN.COM

STEELE CREEK (1997), LLC


CHARLOTTE, NC REZONING RZP-2021-093

LANDDESIGN PROJ.# 1021001 **REVISION / ISSUANCE** NO. DESCRIPTION DATE INITIAL SUBMITTAL 03.30.21 2 PER CITY COMMENTS 09.13.21 3 PER CITY COMMENTS 11.15.21 4 PER CITY COMMENTS 12.13.21 5 PER CITY COMMENTS 01.17.22 -----6 PER CITY COMMENTS 02.24.22 7 PER CITY COMMENTS 03.16.22 -----DESIGNED BY: KST DRAWN BY: JYK CHECKED BY: KST VERT: N/A HORZ: 1"=200' 200 IGINAL SHEET SIZE: 24" X 3 ZONING BOUNDARY





12



€ -L- (NC 160) TYPICAL SECTION –L– (NC 160)



