

DEVELOPMENT SUMMARY

DEVELOPER:

DESIGN ENGINEER:

EXISTING ZONING:

GIS PARCEL ACREAGE

PROPOSED ZONING: TOTAL NUMBER OF LOTS:

PROPOSED DENSITY:

RIGHT-OF-WAY WIDTH:

OVERALL SITE: AREA IN HAMILTON ROAD R/W AREA USED FOR TREE SAVE CALC: **REQUIRED TREE SAVE:** TREE SAVE PROVIDED:

OPEN SPACE AREA

OVERALL SITE: AREA IN HAMILTON ROAD R/W AREA USED FOR OPEN SPACE CALC: OPEN SPACE REQUIRED: PROVIDED OPEN SPACE:

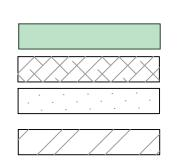
LEGEND:

TREE SAVE

30' REVERSE FRONTAGE BUFFER

37.5' CLASS C BUFFER W/ BERM/FENCE

50' CLASS C PERIMETER BUFFER OR 37.5' CLASS C BUFFER WITH BERM OR FENCE



21909112 (WAYNE & SHIRLEY CREIGHTON

21909116 (WAYNE & SHIRLEY CREIGHTON)

21909130 (WAYNE & SHIRLEY CREIGHTON)

21909114 (CHRISTY R ROBERTSON)

21909115 (ELIZABETH ANN GORDON)

21909119 (ELIZABETH ANN GORDON)

21909131(RICHARD CREIGHTON)

21909113 (DANNY KEATON)

21909117 (DANNY KEATON)

21909132 (DANNY KEATON)

21909133 (DANNY KEATON)

8001 ARROWRIDGE BLVD.

PHONE NUMBER: 980-666-0326 WMDAVIS@DRHORTON.COM

PHONE NUMBER: (704)-334-5348 ESUDDRETH@WKDICKSON.COM

W.K. DICKSON - EDWIN SUDDRETH, PE

11213 W. MOREHEAD STREET, SUITE 300 CHARLOTTE, NC 28208

CHARLOTTE, NC 28273 CONTACT: MARTY DAVIS

R3 (RESIDENTIAL)

SINGLE FAMILY & VACANT

MULTI-FAMILY, ATTACHED

6.68 D.U.A (≈26.20 AC.)

≈26.20 AC

R-8MF (CD)

≈26.20 AC.

≈0.98 AC.

≈25.22 AC.

≈26.20 AC.

≈0.98 AC.

≈25.22 AC.

3.78 AC. (15.0%)

3.78 AC. (15.0%)

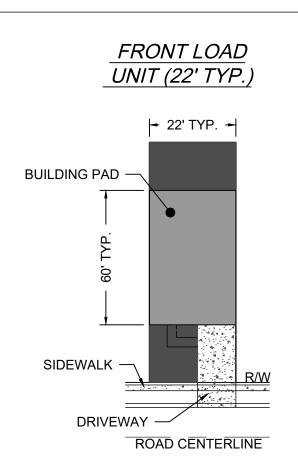
12.61 AC. (50%)

>12.61 AC. (50%)

175

56'

DR HORTON



20' MINIMUM SETBACK FROM FACE OF GARAGE TO RIGHT OF WAY FOR FRONT LOAD.

PRODUCT/LOT WIDTH ARE SCHEMATIC IN NATURE AND MAY DIFFER THAN 22' AS SHOWN ON TYPICAL TOWNHOUSE UNIT.

MINIMUM 8' (WIDTH) X 20' (DEPTH) DRIVEWAY SHALL ACCOUNT FOR 1 PARKING SPACE.

SINGLE CAR GARAGE SHALL ACCOUNT FOR 1 PARKING SPACE.

GENERAL NOTES:

ADJUSTMENTS MAY BE NECESSARY TO ACCOMMODATE ACTUAL STORMWATER TREATMENT REQUIREMENTS AND NATURAL SITE DISCHARGE POINTS.

ROADWAY ALIGNMENTS DEPICTED ARE SCHEMATIC IN NATURE AND ARE INTENDED TO DEPICT THE GENERAL ARRANGEMENT OF SUCH USES AND IMPROVEMENTS ON THE SITE. THE FINAL LAYOUT, LOCATION AND SIZES ARE GRAPHIC REPRESENTATIONS AND MAY BE ALTERED OR MODIFIED IN ACCORDANCE WITH SETBACK, YARD, LANDSCAPING AND TREE SAVE REQUIREMENTS; HOWEVER, ANY SUCH ALTERATIONS AND MODIFICATIONS SHALL BE MINOR IN NATURE AND NOT MATERIALLY CHANGE THE OVERALL DESIGN INTENT.

BASE INFORMATION OBTAINED FROM MECKLENBURG COUNTY GIS.

CLASS C BUFFER CAN BE DISTURBED AND REPLANTED AS NEEDED FOR ALL PROJECT DEVELOPMENT INCLUDING BUT NOT LIMITED TO GRADING, FENCE INSTALLATION, BERM PLACEMENT AND UTILITY INSTALLATION.

WK NCKSON Intervence

1213 W. MOREHEAD STREET, SUITE 300 CHARLOTTE, NC 28208 (t)(704) 334-0078 (f)(704) 334-5348 WWW.WKDICKSON.COM

NC LICENSE NO.F-0374

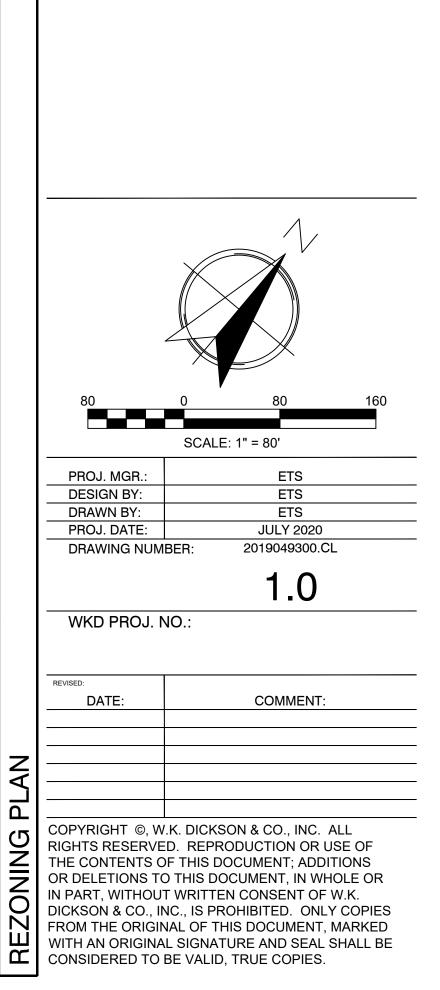


Hamilton Road Townhomes

Conditional Rezoning Petition # 2020-XXX

Conceptual Site Plan

SHEET TITLE



DEVELOPMENT DATA TABLE:

SITE AREA: TAX PARCELS:

EXISTING ZONING:

PROPOSED USES:

EXISTING USE:

PARKING:

PROPOSED ZONING:

MAXIMUM BUILDING HEIGHT:

+/- 26 ACRES 219-091-19, 219-091-15, 219-091-12, 219-091-17, 219-091-33, 219-091-14, 219-091-13, 219-091-32, 219-091-16, 219-091-31, AND 219-091-30 R-3 R-8MF (CD) SINGLE-FAMILY RESIDENTIAL UP TO 175 SINGLE-FAMILY ATTACHED (TOWNHOME) DWELLING UNITS UP TO FORTY (40) FEET, AS MEASURED PER THE ORDINANCE

GENERAL PROVISIONS

1. THESE DEVELOPMENT STANDARDS FORM A PART OF THE REZONING PLAN ASSOCIATED WITH THE REZONING PETITION FILED BY D.R. HORTON (THE "PETITIONER") TO ACCOMMODATE THE DEVELOPMENT OF A SINGLE-FAMILY ATTACHED (TOWNHOME) RESIDENTIAL COMMUNITY ON THAT APPROXIMATELY 26-ACRE SITE LOCATED ON THE SOUTHERN SIDE OF HAMILTON ROAD BETWEEN YOUNGBLOOD ROAD AND STEELE CREEK ROAD, MORE PARTICULARLY DEPICTED ON THE REZONING PLAN (THE "SITE"). THE SITE IS COMPRISED OF TAX PARCEL NUMBERS 219-091-19, 219-091-15, 219-091-12, 219-091-17, 219-091-33, 219-091-14, 219-091-13, 219-091-32, 219-091-16, 219-091-31, AND 219-091-30.

SHALL MEET OR EXCEED ORDINANCE STANDARDS

- 2. DEVELOPMENT OF THE SITE WILL BE GOVERNED BY THE REZONING PLAN, THESE DEVELOPMENT STANDARDS AND THE APPLICABLE PROVISIONS OF THE CITY OF CHARLOTTE ZONING ORDINANCE (THE "ORDINANCE").
- 3. UNLESS THE REZONING PLAN OR THESE DEVELOPMENT STANDARDS ESTABLISH MORE STRINGENT STANDARDS, THE REGULATIONS ESTABLISHED UNDER THE ORDINANCE FOR THE R-8MF ZONING DISTRICT SHALL GOVERN THE DEVELOPMENT AND USE OF THE SITE.
- 4. THE DEVELOPMENT AND STREET LAYOUT DEPICTED ON THE REZONING PLAN ARE SCHEMATIC IN NATURE AND ARE INTENDED TO DEPICT THE GENERAL ARRANGEMENT OF SUCH USES AND IMPROVEMENTS ON THE SITE. ACCORDINGLY, THE ULTIMATE LAYOUT, LOCATIONS AND SIZES OF THE DEVELOPMENT AND SITE ELEMENTS DEPICTED ON THE REZONING PLAN ARE GRAPHIC REPRESENTATIONS OF THE PROPOSED DEVELOPMENT AND SITE ELEMENTS, AND THEY MAY BE ALTERED OR MODIFIED IN ACCORDANCE WITH THE SETBACK, YARD, LANDSCAPING AND TREE SAVE REQUIREMENTS SET FORTH ON THIS REZONING PLAN AND THE DEVELOPMENT STANDARDS, PROVIDED, HOWEVER, THAT ANY SUCH ALTERATIONS AND MODIFICATIONS SHALL BE MINOR IN NATURE AND NOT MATERIALLY CHANGE THE OVERALL DESIGN INTENT DEPICTED ON THE REZONING PLAN.
- 5. FUTURE AMENDMENTS TO THE REZONING PLAN AND/OR THESE DEVELOPMENT STANDARDS MAY BE APPLIED FOR BY THE THEN OWNER(S) OF THE SITE IN ACCORDANCE WITH THE PROVISIONS OF CHAPTER 6 OF THE ORDINANCE. MINOR ALTERATIONS TO THE REZONING PLAN ARE SUBJECT TO SECTION 6.207 OF THE ORDINANCE.

II. PERMITTED USES

1. THE SITE MAY BE DEVOTED ONLY TO A RESIDENTIAL COMMUNITY CONTAINING A MAXIMUM OF 175 SINGLE-FAMILY ATTACHED DWELLING UNITS AND ANY INCIDENTAL AND ACCESSORY USES RELATING THERETO THAT ARE PERMITTED IN THE R-8MF ZONING DISTRICT.

III. TRANSPORTATION

- 1. VEHICULAR ACCESS TO THE SITE SHALL BE AS GENERALLY DEPICTED ON THE REZONING PLAN. THE PLACEMENT AND CONFIGURATION OF THE VEHICULAR ACCESS POINTS ARE SUBJECT TO ANY MINOR MODIFICATIONS REQUIRED TO ACCOMMODATE FINAL SITE AND CONSTRUCTION PLANS AND DESIGNS AND AS REQUIRED FOR APPROVAL BY THE CHARLOTTE DEPARTMENT OF TRANSPORTATION (CDOT). THE SITE SHALL HAVE A MAXIMUM OF ONE (1) VEHICULAR ACCESS POINT ALONG HAMILTON ROAD.
- 2. AS DEPICTED ON THE REZONING PLAN, THE SITE WILL BE SERVED BY INTERNAL PUBLIC AND/OR PRIVATE STREETS, AND MINOR ADJUSTMENTS TO THE LOCATION OF THESE STREETS SHALL BE ALLOWED DURING THE CONSTRUCTION PERMITTING PROCESS IN COORDINATION WITH CDOT.
- 3. THE PETITIONER SHALL INSTALL A DEDICATED LEFT- AND RIGHT-TURN LANE INTO THE SITE'S ACCESS ON HAMILTON ROAD, AS GENERALLY DEPICTED ON THE REZONING PLAN.
- 4. PETITIONER SHALL PROVIDE INTERNAL SIDEWALKS AND PEDESTRIAN CONNECTIONS ON THE SITE AS GENERALLY DEPICTED ON THE REZONING PLAN. INTERNAL SIDEWALKS MAY MEANDER TO SAVE EXISTING TREES.
- 5. PETITIONER SHALL DEDICATE ALL RIGHTS-OF-WAY WHERE NECESSARY, IN FEE SIMPLE CONVEYANCE TO THE CITY OF CHARLOTTE PRIOR TO THE ISSUANCE OF THE SITE'S FIRST BUILDING CERTIFICATE OF OCCUPANCY.
- 6. UNLESS STATED OTHERWISE HEREIN, THE PETITIONER SHALL ENSURE THAT ALL TRANSPORTATION IMPROVEMENTS ARE SUBSTANTIALLY COMPLETED PRIOR TO THE ISSUANCE OF THE SITE'S FIRST BUILDING CERTIFICATE OF OCCUPANCY.

IV. ARCHITECTURAL STANDARDS

- STYLE IS EMPLOYED.

- 5.
- AS PART OF A UNIFIED DEVELOPMENT PLAN.

V. ENVIRONMENTAL FEATURES

VI. LIGHTING

VII. BINDING EFFECT OF THE REZONING DOCUMENTS AND DEFINITIONS

IF THIS REZONING PETITION IS APPROVED, ALL CONDITIONS APPLICABLE TO DEVELOPMENT OF THE SITE IMPOSED UNDER THE REZONING PLAN AND THESE DEVELOPMENT STANDARDS WILL, UNLESS AMENDED IN THE MANNER PROVIDED UNDER THE ORDINANCE, BE BINDING UPON AND INURE TO THE BENEFIT OF THE PETITIONER AND SUBSEQUENT OWNERS OF THE SITE AND THEIR RESPECTIVE SUCCESSORS IN INTEREST AND ASSIGNS.

THROUGHOUT THESE DEVELOPMENT STANDARDS, THE TERMS, "PETITIONER" AND "OWNER" OR "OWNERS" SHALL BE DEEMED TO INCLUDE THE HEIRS, DEVISEES, PERSONAL REPRESENTATIVES, SUCCESSORS IN INTEREST AND ASSIGNS OF THE PETITIONER OR THE OWNER OR OWNERS OF ANY PART OF THE SITE FROM TIME TO TIME WHO MAY BE INVOLVED IN ANY FUTURE DEVELOPMENT THEREOF.

1. PREFERRED EXTERIOR BUILDING MATERIALS: ALL PRINCIPAL AND ACCESSORY BUILDINGS SHALL BE COMPRISED OF A COMBINATION OF PORTIONS OF BRICK, BRICK VENEER, NATURAL STONE (OR ITS SYNTHETIC EQUIVALENT), STUCCO, CEMENTITIOUS SIDING, FIBER CEMENT ("HARDIPLANK"), AND/OR VINYL SIDING. PITCHED ROOFS, IF PROVIDED, SHALL BE SYMMETRICALLY SLOPED NO LESS THAN 5:12, EXCEPT THAT ROOFS FOR PORCHES AND ATTACHED SHEDS MAY BE NO LESS THAN 2:12, UNLESS A FLAT ROOF ARCHITECTURAL

3. FOR ALL UNITS, PETITIONER SHALL PROVIDE BLANK WALL PROVISIONS THAT LIMIT THE MAXIMUM BLANK WALL EXPANSE TO THIRTY (30) FEET ON ALL BUILDING LEVELS, INCLUDING BUT NOT LIMITED TO DOORS, WINDOWS, AWNINGS, MATERIAL OR COLOR CHANGES, AND/OR ENHANCEMENTS.

4. FOR UNITS FRONTING HAMILTON ROAD, PETITIONER SHALL PROVIDE BLANK WALL PROVISIONS THAT LIMIT THE MAXIMUM BLANK WALL EXPANSE TO FIFTEEN (15) FEET ON ALL BUILDING LEVELS.

ALL TOWNHOME UNITS SHALL BE PROVIDED WITH A GARAGE FOR A MINIMUM OF ONE (1) CAR.

6. ATTACHED DWELLING UNITS SHALL BE LIMITED TO A MAXIMUM OF SIX (6) TOWNHOME UNITS PER BUILDING. 7. THE PETITIONER SHALL PROVIDE A MINIMUM ½-ACRE AMENITY AREA AS GENERALLY DEPICTED ON THE REZONING PLAN, WHICH MAY INCLUDE A POOL, CABANA, GAZEBO, MAIL KIOSKS, PET PARK, PLAYGROUND, PICNIC AREA, OR SEATING AREA WITH ENHANCED LANDSCAPING.

8. THE PETITIONER MAY SUBDIVIDE THE SITE AND CREATE LOTS WITHIN THE SITE WITH NO SIDE OR REAR YARDS

1. THE PETITIONER SHALL COMPLY WITH THE CHARLOTTE CITY COUNCIL APPROVED AND ADOPTED POST CONSTRUCTION STORMWATER ORDINANCE. THE LOCATION, SIZE, AND TYPE OF STORM WATER MANAGEMENT SYSTEMS DEPICTED ON THE REZONING PLAN ARE SUBJECT TO REVIEW AND APPROVAL AS PART OF THE FULL DEVELOPMENT PLAN SUBMITTAL AND ARE NOT IMPLICITLY APPROVED WITH THIS REZONING. ADJUSTMENTS MAY BE NECESSARY IN ORDER TO ACCOMMODATE ACTUAL STORM WATER TREATMENT REQUIREMENTS AND NATURAL SITE DISCHARGE POINTS

2. THE PETITIONER SHALL COMPLY WITH THE CHARLOTTE TREE ORDINANCE.

1. ALL FREESTANDING LIGHTING FIXTURES INSTALLED ON THE SITE GREATER THAN TWENTY ONE (21) FEET IN TOTAL HEIGHT (I.E., EXCLUDING DECORATIVE LIGHTING LESS THAN 21' IN HEIGHT THAT MAY BE INSTALLED ALONG THE DRIVEWAYS AND SIDEWALKS AS PEDESTRIAN/LANDSCAPING LIGHTING) SHALL BE FULLY CAPPED AND SHIELDED AND THE ILLUMINATION DOWNWARDLY DIRECTED.



CHARLOTTE, NC 28208 (t)(704) 334-5348 (f)(704) 334-0078 WWW.WKDICKSON.COM

NC LICENSE NO.F-0374

PROJECT

SHEET TITLE

NO

()

 \mathbf{C} \cap

S

Δ



Hamilton Road Townhomes

Conditional Rezoning Petition # 2020-XXX

Development Standards

Z Õ \cap ဟ PROJ. MGR.: ETS DESIGN BY: ETS DRAWN BY: ETS \cap PROJ. DATE: JULY 2020 Z 2019049300.CL DRAWING NUMBER: WKD PROJ. NO.: (ワ MIN DATE: COMMENT COPYRIGHT ©, W.K. DICKSON & CO., INC. ALL RIGHTS RESERVED. REPRODUCTION OR USE OF THE CONTENTS OF THIS DOCUMENT; ADDITIONS OR DELETIONS TO THIS DOCUMENT, IN WHOLE OR IN PART, WITHOUT WRITTEN CONSENT OF W.K. DICKSON & CO., INC., IS PROHIBITED. ONLY COPIES FROM THE ORIGINAL OF THIS DOCUMENT, MARKED

WITH AN ORIGINAL SIGNATURE AND SEAL SHALL BE

CONSIDERED TO BE VALID, TRUE COPIES.