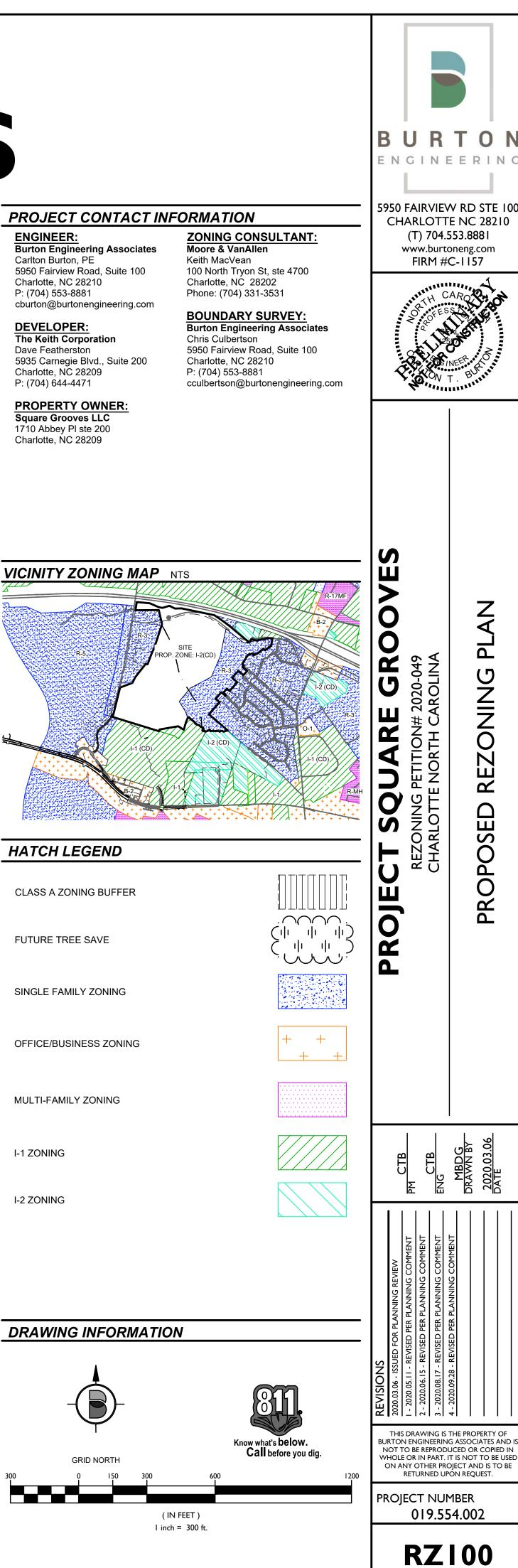
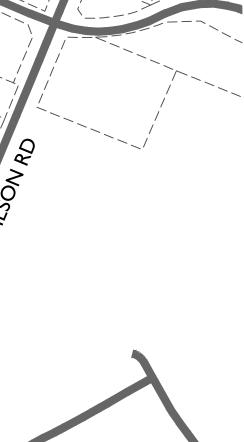


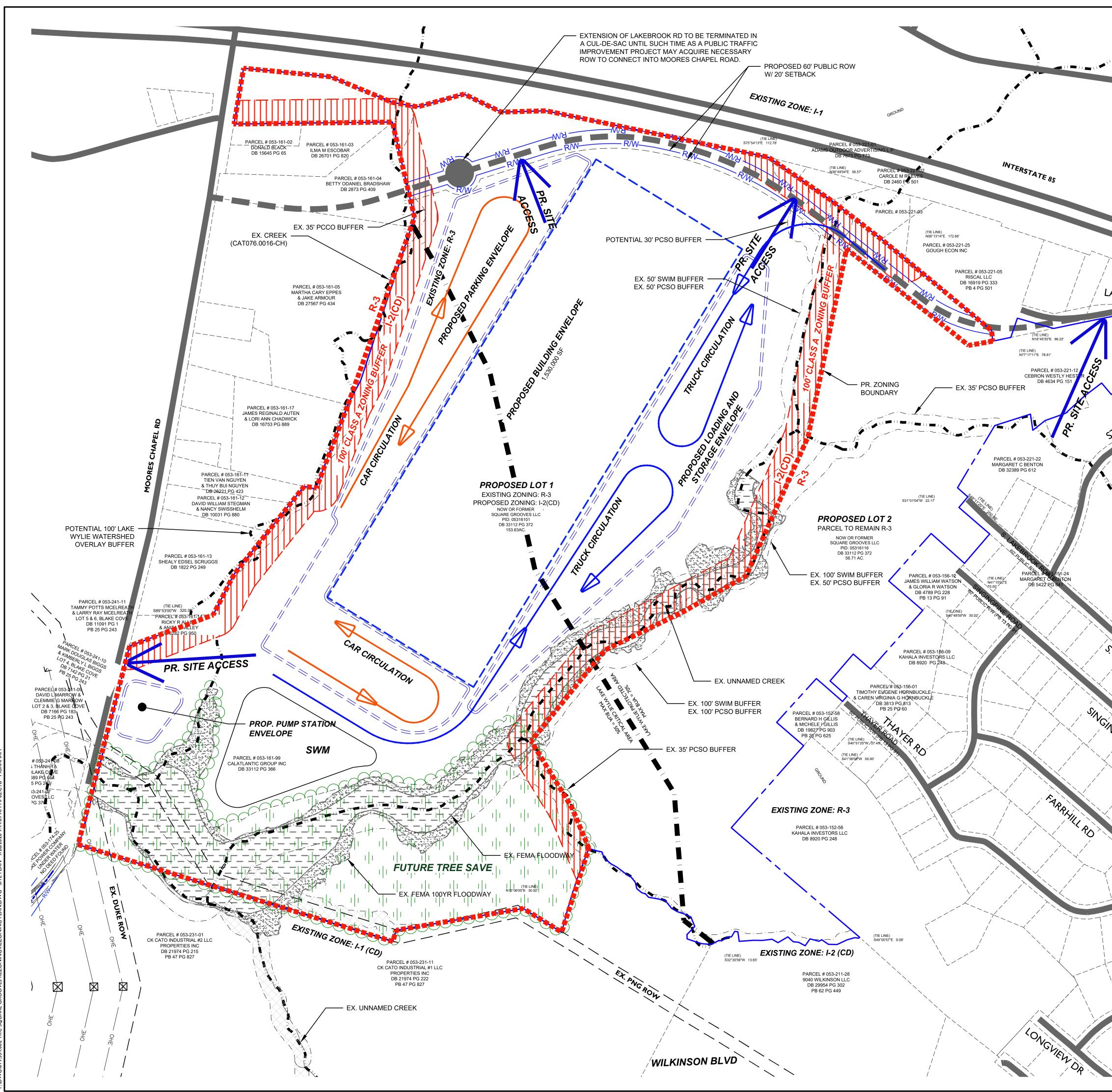
REZONING PACKAGE FOR PROJECT SQUARE GROOVES EXISTING ZONE: 1-1 LAKEBROOK RD EXT TERSTATE 85 LAKEBROOK RD - EX. UNNAMED CREEK PR. ZONING BOUNDARY EXISTING ZONE: R-3 PROPOSED LOT 2 PARCEL TO REMAIN R-3 NOW OR FORMER SQUARE GROOVES LLC PID: 05316116 DB 33112 PG 372 56.71 AC. - EX. UNNAMED CREEK EXISTING ZONE: I-2 (CD) EX. PING ROW ۰O WGLIEW DR ____ -----

WILKINSON BLVD

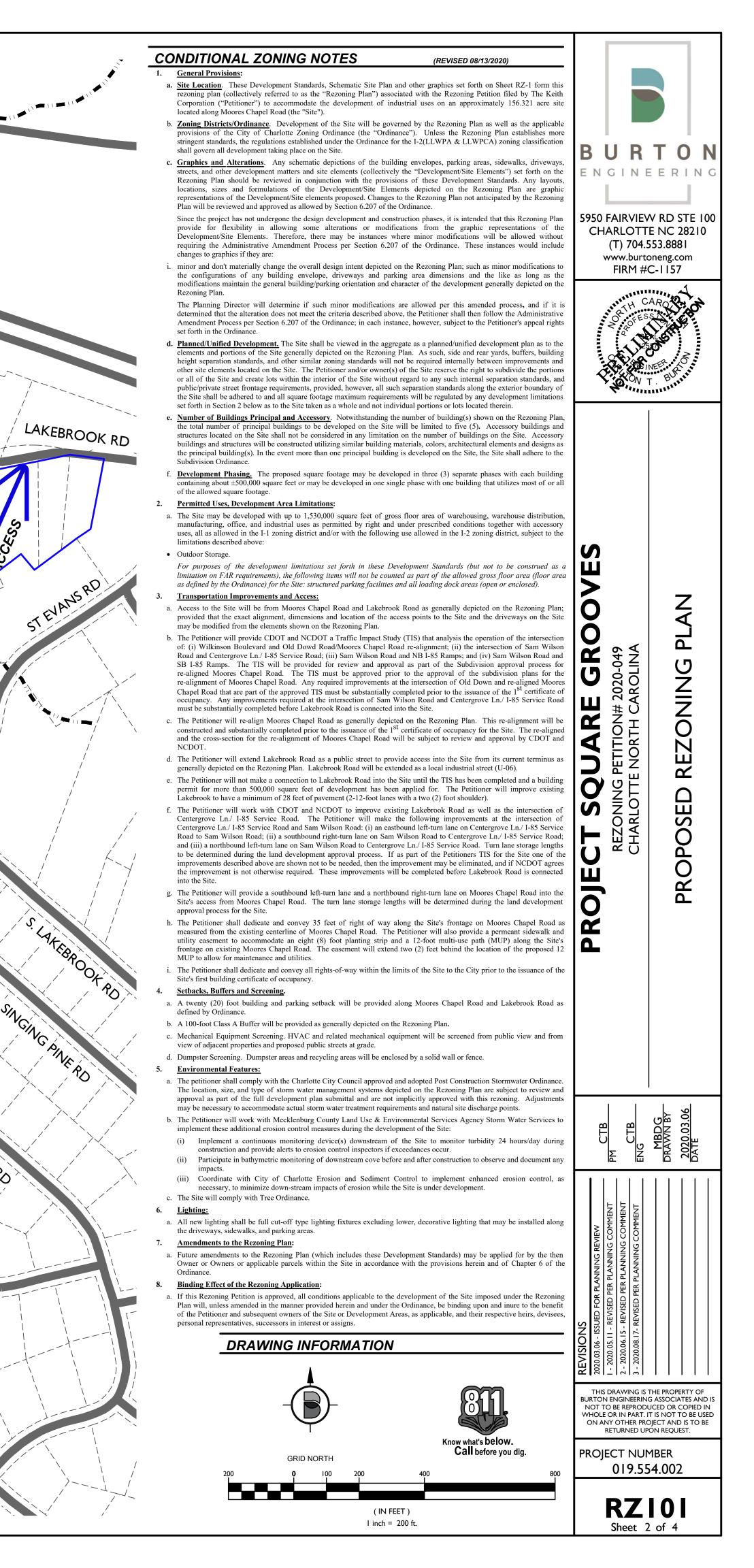


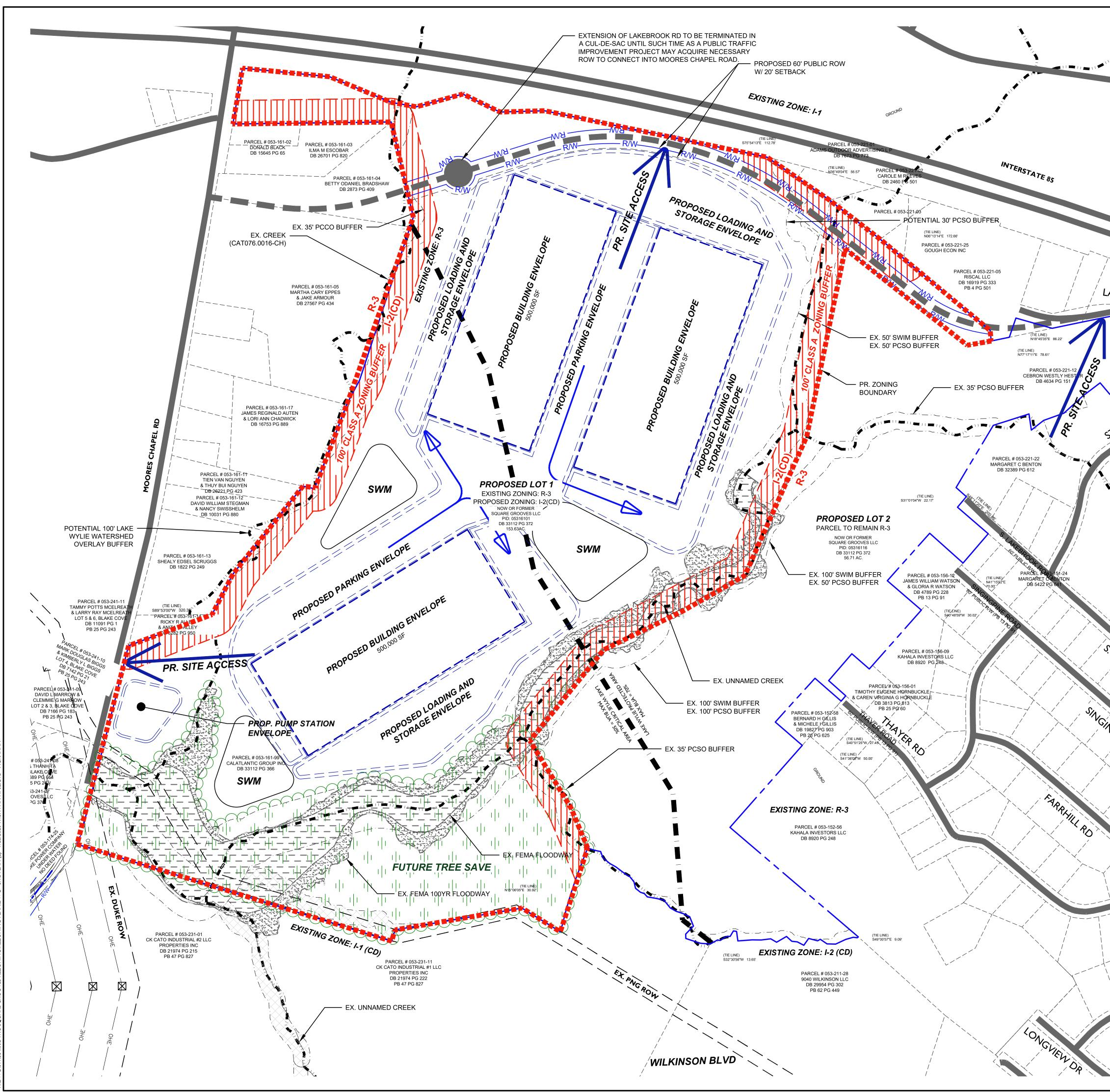
Sheet I of 4





019.554.002 TKC SQUARE GROOVES REZONING/REZONING PLAN.DWG SITE PLAN 9/28/2020 9:44:09 AM HP02.CTB MGRAHAM





19.554.002 TKC SQUARE GROOVES REZONING/REZONING PLAN.DWG SITE PLAN (2) 9/28/2020 9:45:44 AM HP02.CTB MGRAHAM

