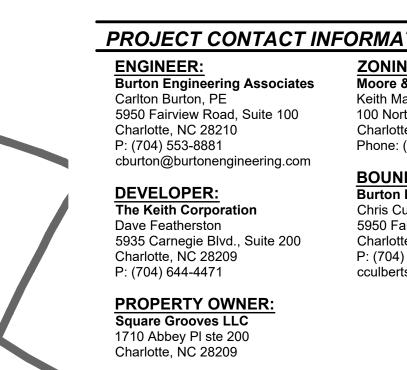


REZONING PACKAGE FOR PROJECT SQUARE GROOVES EXISTING ZONE: 1-1 LAKEBROOK RD EXT TERSTATE 85 LAKEBROOK RD - EX. UNNAMED CREEK PR. ZONING BOUNDARY EXISTING ZONE: R-3 PROPOSED LOT 2 PARCEL TO REMAIN R-3 NOW OR FORMER SQUARE GROOVES LLC PID: 05316116 DB 33112 PG 372 56.71 AC. - EX. UNNAMED CREEK EXISTING ZONE: I-2 (CD) EX. PNGROW °O∕ WGLIEW DR ____ -----

WILKINSON BLVD



PROJECT CONTACT INFORMATION

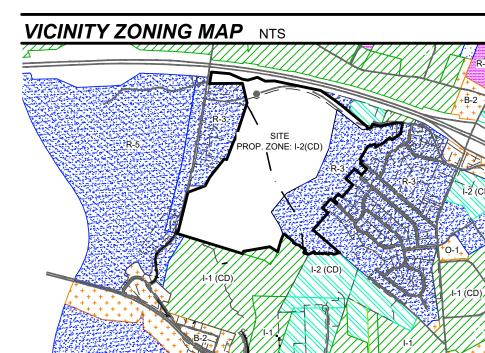
ZONING CONSULTANT: Moore & VanAllen Keith MacVean 100 North Tryon St, ste 4700 Charlotte, NC 28202 Phone: (704) 331-3531

BOUNDARY SURVEY: Burton Engineering Associates Chris Culbertson 5950 Fairview Road, Suite 100 Charlotte, NC 28210

P: (704) 553-8881 cculbertson@burtonengineering.con

 $\neg \cap \cap \cap$

+ +





CLASS A ZONING BUFFER

FUTURE TREE SAVE

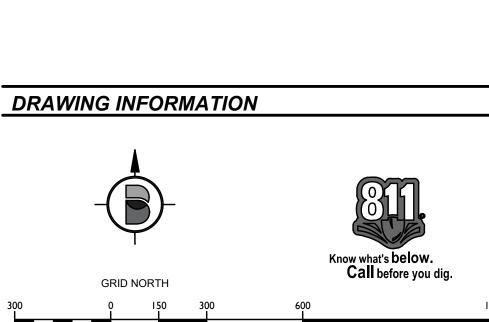
SINGLE FAMILY ZONING

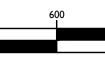
OFFICE/BUSINESS ZONING

MULTI-FAMILY ZONING

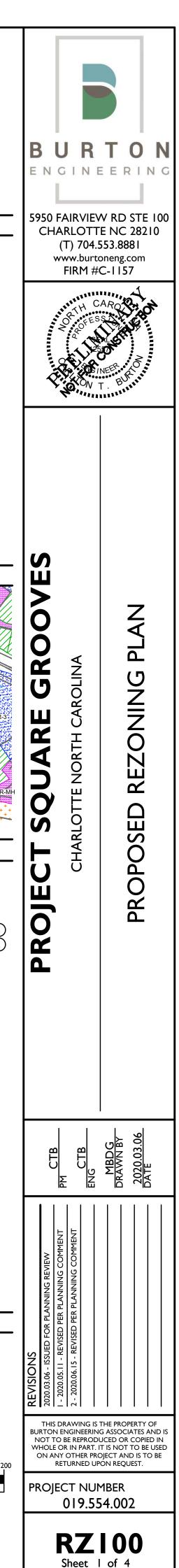
I-1 ZONING

I-2 ZONING



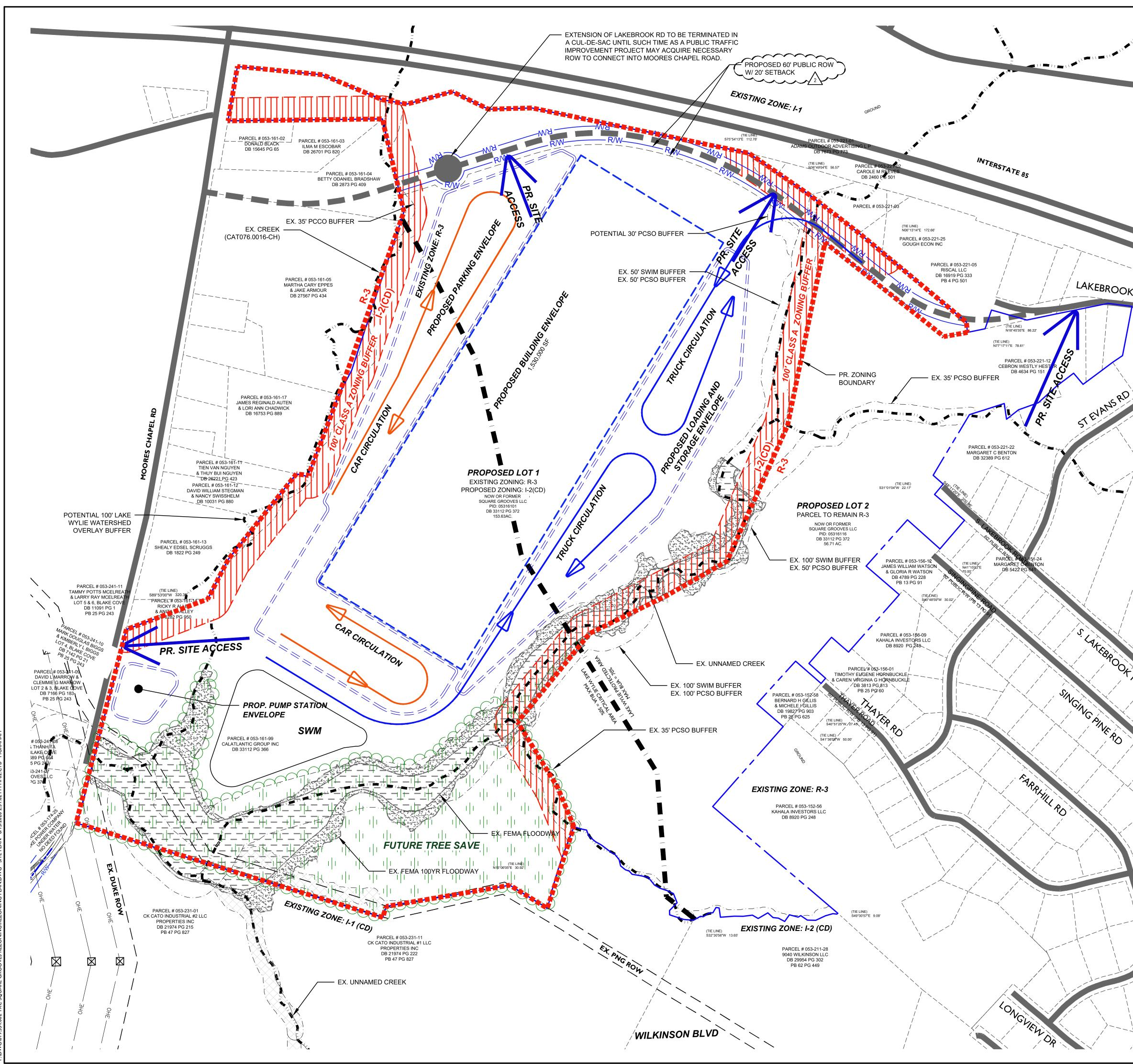


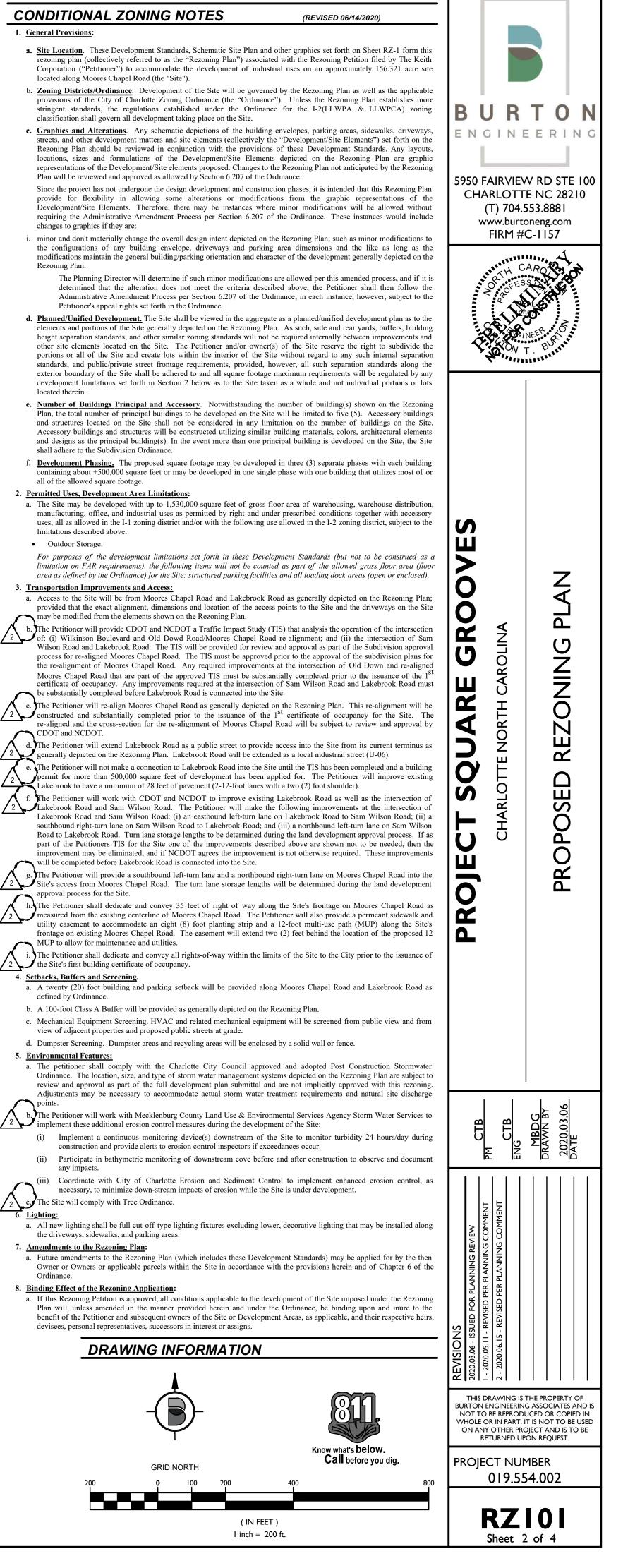
(IN FEET) I inch = 300 ft.








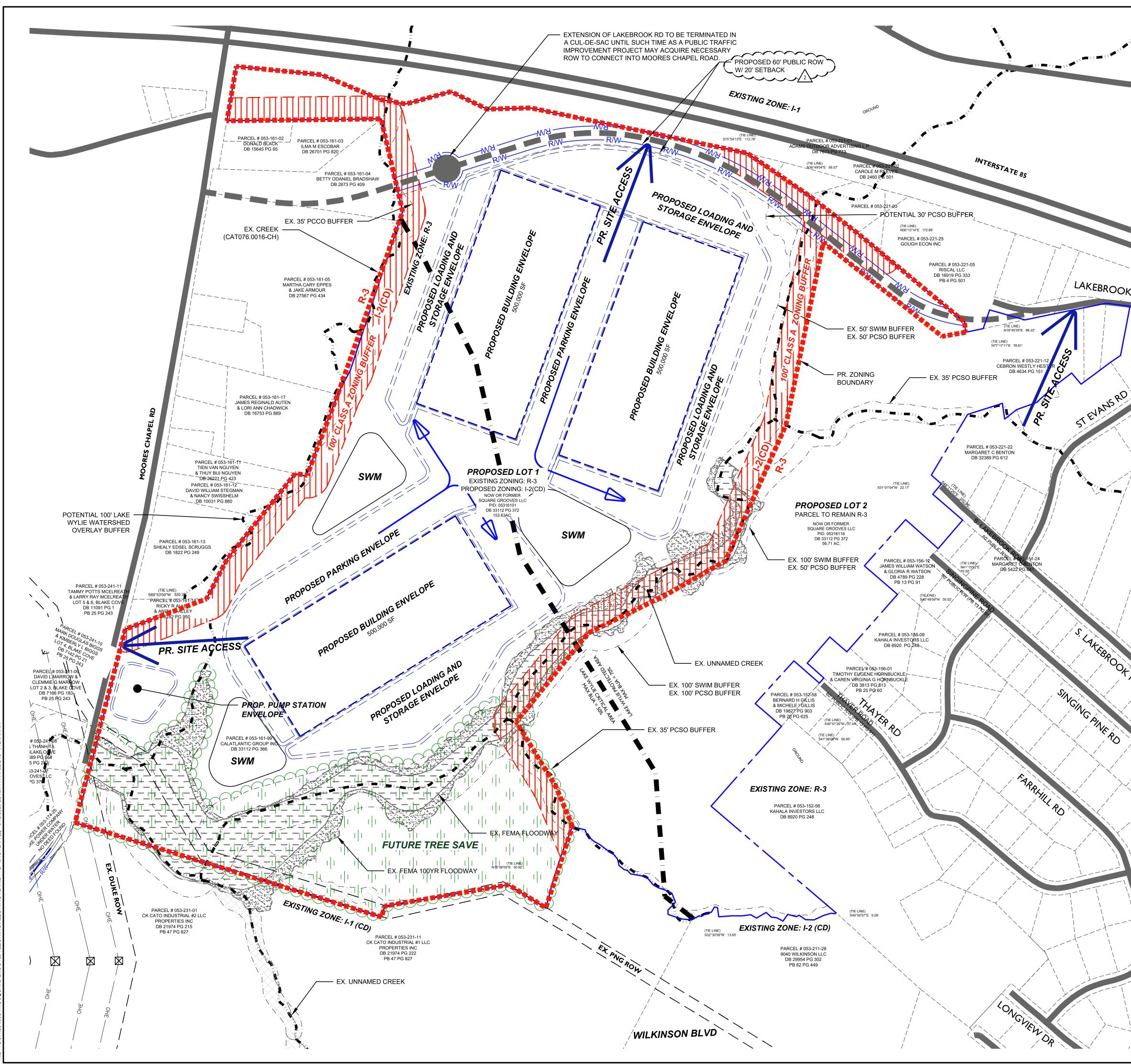


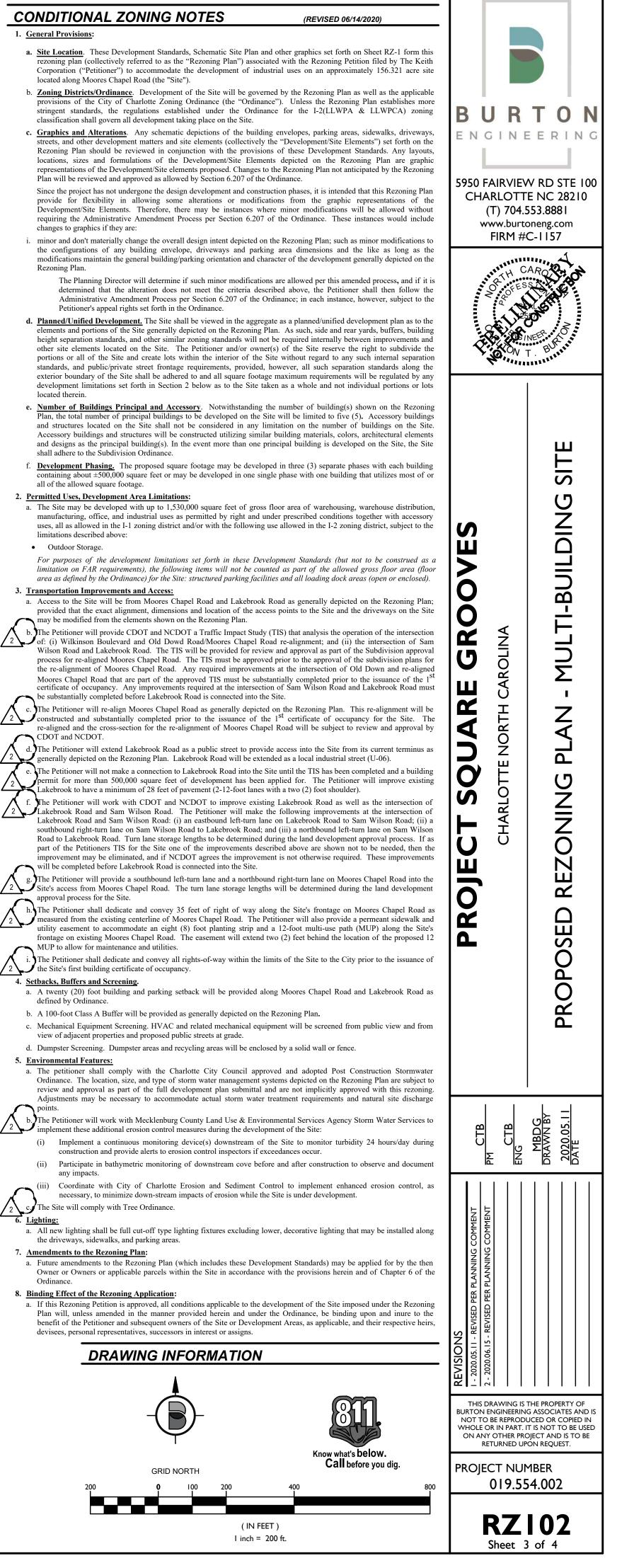





LAKEBROOK RD

PO.







LAKEBROOK RD

PO.

