



Charlotte Moves Task Force



- ► Brief Remarks/Introductions: Mayor Gantt/All
- **▶** Presentations
 - Discussion of Task Force Charge: Taiwo Jaiyeoba/Mayor Gantt
 - Charlotte Future 2040 Comprehensive Plan: Alysia Osborne
 - Overview of City's Strategic Mobility Plan: Ed McKinney
 - Strategic Energy Action Plan: Sarah Hazel
- ► Comments and Questions: Task Force Members/Public

*Public can view meeting on Youtube, send comments to charlottenc.gov/mayor/Charlotte_Moves_Task_Force



Committee Charge

Primary Goals







REVIEW EXISTING PLANS



ASSESS MOBILITY NEEDS



FUNDING NEEDS



RECOMMEND MOBILITY NETWORK TO CITY COUNCIL





PROVIDE HIGH-QUALITY OPTIONS: People spend less time in traffic & more quality time with their families and in their communities.

Comprehensive Mobility Plan



DELIVER EXCEPTIONAL TRAVEL EXPERIENCES: All users of the system (transit, walk, bike and micro-mobility) have an integrated mobility network that goes where they want to go.



FULFILL COMMUNITY GOALS: Connect Charlotteans to housing and jobs, meeting community's goals of affordable housing, upward mobility and workforce development.



Our City. Our Plan. Our Future.



Charlotte Planning, Design & Development Department

May 14, 2020

Charlotte Fast Facts

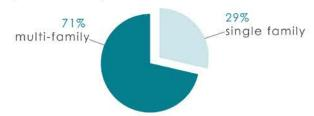
Largest City in the US

(+1 million

Daytime Population

872,498 Population

Breakdown of 56.802 New Residential Units (2010-2018)











Miles of Light rail, driving \$3.1 billion in new development and 13,000 residential units

Miles of streetcar at completion, driving \$400 million in investment along the corridor

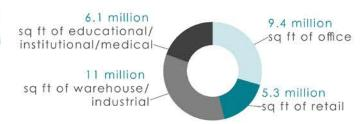
Boston

San Francisco 883,305 Population 47 mi


Washington, DC 702,455 Population

61 mi

Breakdown of 32 million sq ft of New Non-Residential Buildings (2010-2018)



Building Permits (2016 - July 2018)



1.000 = residential



With a Strong Economy and Workforce

Jobs in Mecklenburg County (31% employment growth since 2010)

Labor Force and unemployment rate

322,000 Employees commute to Charlotte everyday

Busiest airport in terms of 6th operations, 10th in passenger travel

Freight train trips in 128 Charlotte Region daily

38,000

Transportation and Warehouse employees in Mecklenburg County

Place to live and work for tech professionals, according to CompTIA's 2018 Tech Town Index

We are Diverse, and Well Educated

58.1% People of Color

45.0% Bachelor's Degree or Higher

34.4 Median Age 17.1% Foreign Born 53.2% Homeownership



OUR CITY'S GUIDING LIGHT



- Guides our growth over the next 20 years.
- A shared vision of our growth, development and capital investments
- Transformative strategies
 to accommodate growth



PROJECT PHASES

Phase 1

Winter 2018 to Spring 2019 Phase 2

Summer 2019 to Fall 2019 Phase 3

Winter 2019 to Spring 2020 Phase 4

Summer 2020 to Spring 2021

Ongoing

Our History & Existing Conditions Community
Vision &
Values

Preferred Growth Scenario

Policies & Strategies

Review & Adoption

Implement,
Monitor, &
Update

WE DE LIE

ARE HERE





CREATING GREAT PLACES FOR OUR COMMUNITY

2030 Transit System Plan	Strategic Energy Action Plan	Water Supply Master Plan
Transportation Action Plan	Charlotte Walks	Charlotte Bikes
Vision Zero Action Plan	Housing Framework	ALL IN Center City 2040 Vision
ADA Transition Plan	I-77 Mobility Plan	University City Vision (Final Draft)
Meck Playbook	Regional Transit Plan	Comp. Storm Water Plan
Tree Study	Food Systems Study	Strategic Mobility Plan

OUR GOALS:

- Share project teams
- Leverage community engagement
- Use similar terms
- Seek connections in policies
- Coordinate plan schedules





COMPLETE NEIGHBORHOODS

 A complete neighborhood provides residents safe and convenient access to a variety of housing, jobs, goods, services, and other essentials.







COMMUNITY ENGAGEMENT TO DATE







FUTURE GROWTH STRATEGY: EMERGING THEMES













- Develop a hybrid of Connected Corridors and Neighborhood Nodes.
- Accommodate projected growth along our transit/transportation corridors.
- Allow varieties of housing types in neighborhoods around mixed-use activity centers.
- Create more walkable and bikeable communities.





AMBASSADORS & STRATEGIC ADVISORS: KEY THEMES







- Missing Middle, Housing Diversity and Affordable Housing
- Strong Support for 10-Minute
 Neighborhoods
- Need for Enhanced Mobility Options
- More Meaningful Parks and Open Space
- Access to Jobs and Employment













CHARLETTE UPCOMING ENGAGEMENT

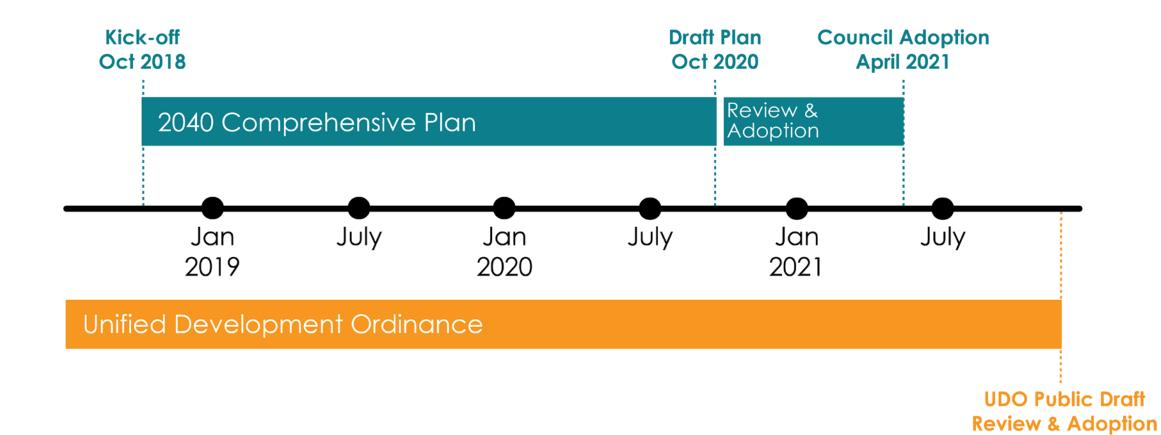
Virtual Community Engagement April - August 2020

- Ambassadors & Strategic Advisors Workshops
- #ImagineCLTchallenge Tik Tok Challenge
- Virtual Scavenger Hunt
- Social Media Games & Quizzes
- Virtual Focus Group Chats
- Growing Better Places Game 2.0
- Chalk -the Walk











Implementing the 2040 Plan

2040 Comprehensive Plan




Where do we Grow?

Unified Development Ordinance



How do we Grow?

Strategic Mobility Plan



How do we connect it?

What:

Update of Transportation Action Plan



Why:

Implement 2040 Plan

We will update & align mobility plans & polices to prioritize & achieve expected outcomes of the 2040 Plan

Integrate Policies


We will integrate our plans & policies (Walk, Bike, Vision Zero, etc.) to identify & mediate conflicts, incorporate growing needs (transit), & answer emerging questions


Set New Goals


We will establish mobility metrics (e.g. shifting mode share), prioritize investment accordingly & measure progress


Integrating Mobility Policies & Plans:


Policy Foundation











Emerging Questions & Opportunities **Autonomous** Vehicles

> **Curb Lane** Management

Micro Mobility

Shared Mobility

Transit Prioritization

Traffic Impact Analysis & Mitigation

ROW Management

Mobility & **Equity** Travel **Demand Management** (TDM)

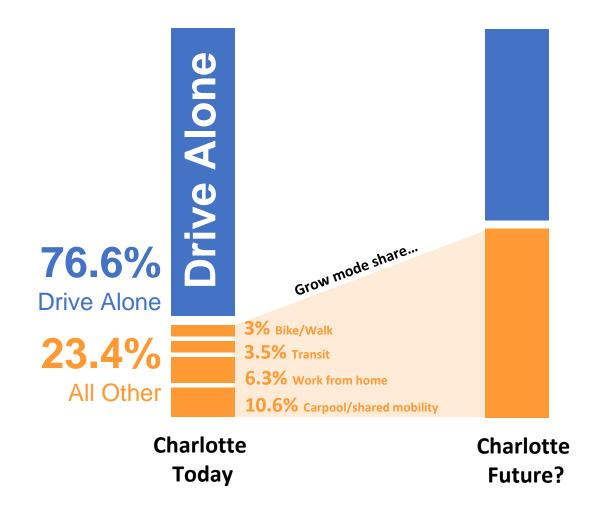
Capital Investment **Prioritization**

Set New Goals?

Mobility = Moving People...not just Cars

- We cannot build our way out of congestion
- We need to invest in other travel mode choices and polices

Travel Mode to Work



Charlotte Moves Task Force: Goals

Strategic Mobility Plan: Key Outcomes

ENGAGEMENT:

Conduct an extensive engagement with the community about the need for a robust mobility network.

EXISTING PLANS:

Analyze existing transit and transportation plans to determine their connectivity and adequacy.

ASSESSMENT:

Assess the public's appetite for a more efficient and sustainable mobility network.

FUNDING:

Determine funding needs and a mechanism for implementing the Strategic Mobility Plan.

RECOMMENDATION:

Recommend a catalytic network of projects and a funding strategy to the Charlotte City Council.





/







Phase 2

Modernized Policy Plan

 Expanded policies that implement the 2040 Plan, promotes informed decision-making and adapts to new innovations

Mode Conflict Resolution

 Identify project (mode) conflicts and tradeoffs and establish a transparent strategy for resolution and decision-making

Informed Capital Investment

 Projects and programs selected and prioritized based on achieving the goals and measures of the 2040 Plan







LOW CARBON CITY



The Sustainable and Resilient Charlotte by 2050 Resolution's Goals:

- 1. Strive to become a low carbon city by 2050, with each person emitting less than 2 tons of CO_2 e per year.
- 2. Strive to source 100% of energy use in municipal buildings and fleet from zero carbon sources by 2030.
 - 3. Develop an Action Plan as a framework to achieve goals.



STRATEGIC ENERGY ACTION PLAN



GOALS

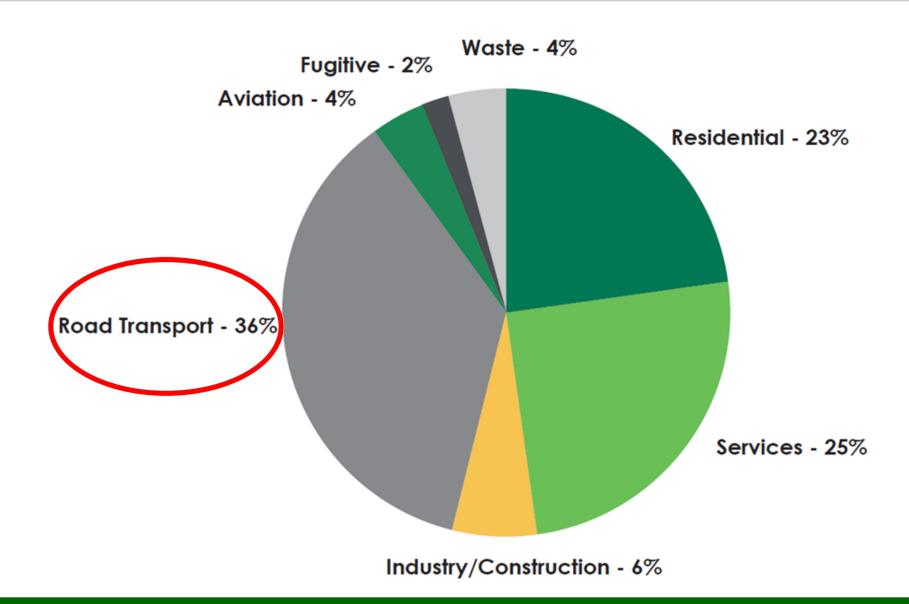
- Strive to source 100% of municipal energy use in buildings and fleet from zero carbon sources by 2030
- Strive to become a low carbon city by 2050, emitting less than 2 tons of carbon dioxide equivalent per person

FOCUS AREAS

- 1. Buildings
- 2. Transportation
- 3. Energy Generation
- 4. Workforce Development & Equity

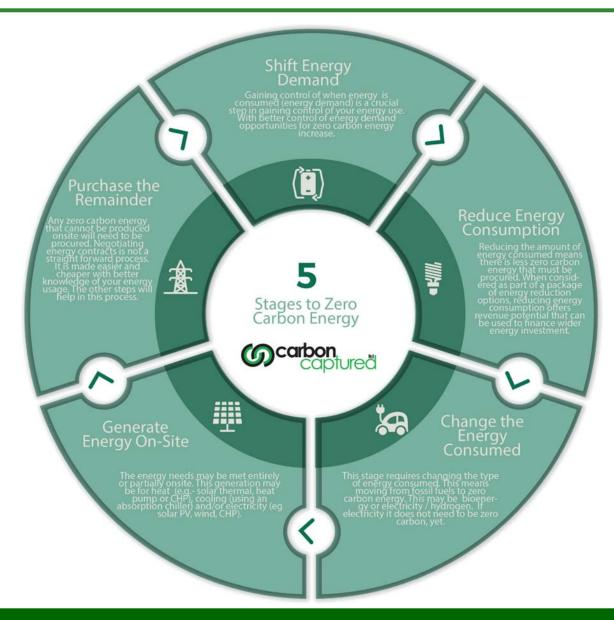


2015 GHG EMISSIONS BASELINE





5 STAGES TO ZERO CARBON ENERGY





UPTAKE OF SUSTAINABLE MODES OF TRANSPORTATION

To reduce emissions from the transportation sector:

- ✓ Change how people move about
- ✓ Improve efficiency in vehicles
- ✓ Change the fuels that are being used
- ✓ Make the last mile of a person's journey zero carbon
- ✓ Provide the new infrastructure required to support alternative modes of transportation
- ✓ Change the existing transportation infrastructure to support a range of transportation choices











TRANSPORTATION AND MOBILITY CONNECTIONS

Goal: Drive greater urban density, address issues of walkability, and improve the quality of life for the residents of Charlotte which helps reduce overall energy consumption and connects to key City strategies.









GHG COMPARED TO SINGLE OCCUPANCY VEHICLE



32% reduction on buses

62% reduction on light rail

Mobility investments advance Charlotte's **Strategic Energy Action Plan** goals.



ELECTRIFICATION STRATEGY

- ✓ Transition City fleet to electric based on available technology and funding
 - Full transition of airport fleet, testing BEB on CATS routes, replacing light duty
- ✓ Evaluate, align and maximize electric vehicle charging infrastructure investments to support electrification of our fleet and market transformation in our community
- *Proposed Budget FY21
- ✓ 1M investment in electric vehicle infrastructure + 20 electric vehicles









We Need the Community to Hit the 2050 GOAL

Strive to become a low carbon city by **2050**, emitting less than 2 tons of carbon dioxide equivalent per person.



Approximately 1,200 Charlotte community members came to the Government Center in November to hear Greta Thunberg speak on the global impacts of climate change.



SEAP External Content Group Members carry out initiatives in the community to make Charlotte a low carbon city.



Summary of Today



Strategic Mobility Plan

Guides how we grow, create and connect to great places from an all-encompassing perspective, including land use, development, and transportation

Influences a broad range of City energy actions including transportation and mobility in order to achieve a low carbon future

Tangible implementation plan that aligns with the goals of Charlotte Future 2040, SEAP and others, including the mission of the Charlotte Moves Task Force



Timeline

Adopted Plans

Sustainability

Strategic Energy Action Plan (2019)

Transit

2030 Transit Plan – System Plan Update (2019) (Silver Line, North Corridor Strategy, Pineville/Ballantyne Extension)

Transit Planning On-going:

Silver Line Design
Bus Priority Study
North Corridor BRT
Connect Beyond (Regional Transit Plan)

Transportation

Transportation Action Plan (2017)
Charlotte Walks
Charlotte Bikes

