February 27, 2023 Ordinance Book 65, Page 432

	E NO. 479-X AVERY PLACE AREA AN	NNEXATION
--	---------------------------------	-----------

AN ORDINANCE TO EXTEND THE CORPORATE LIMITS OF THE CITY OF CHARLOTTE, NORTH CAROLINA

WHEREAS, the City Council has been petitioned under G.S. 160A-31(a) to annex the area described below; and

WHEREAS, the City Council has by Resolution directed the City Clerk to investigate the sufficiency of the petition; and

WHEREAS, the City Clerk has certified the sufficiency of the petition and a public hearing on the question of this annexation was held during a meeting that was accessible at the Charlotte-Mecklenburg Government Center at 6:30 p.m. on February 27, 2023, after due notice by the Mecklenburg Times on February 14, 2023; and

WHEREAS, the City Council finds that the petition meets the requirements of G.S. 160A-31;

NOW, THEREFORE, BE IT ORDAINED by the City Council of the City of Charlotte, North Carolina that:

Section 1. By virtue of the authority granted by G.S. 160A-31, the following described territory is hereby annexed and made part of the City of Charlotte as of February 27, 2023:

Ordinance No. 479-X

LEGAL DESCRIPTION

BEGINNING at an existing iron pipe, said iron being the southeast corner of the property of Tennyson and Lorna Curtis (now or formerly) as described in Deed Book 21736, Page 424 of the Mecklenburg County Public Registry (the "Registry"), said iron also being the southwest corner of Lot 5 of Sulivan's Trace, Phase 1, Map 2 as recorded in Map Book 34, Page 685 in said Registry; Thence with and along the rear boundary lines of Lot 5 and Lot 4 of aforesaid Sulivan's Trace, Phase 1, Map 2 S 59°25'42" E (passing an existing 1/2 inch iron rod at 68.11 feet) a total distance of 171.94 feet to an existing 1 inch iron pipe, said iron being on the rear boundary line of Lot 3 of aforesaid Sulivan's Trace, Phase 1, Map 2; Thence with and along aforesaid rear boundary line of Lot 3 and continuing with the westerly boundary of Sulivan's Trace Townhomes as recorded in Map Book 35, Page 307, Map Book 36, Page 53, and Map Book 37, Page 729 in said Registry S 28°04'43" W (passing an existing 1/2 inch iron rod at 4.95 feet and an existing concrete monument at 20.06 feet) a total distance of 410.53 feet to a new 1/2 inch iron rod on the northerly rightof- way margin of Shopton Road (a variable width public R/W); Thence with and along aforesaid northerly right-of-way margin of Shopton Road N 74°20'12" W a distance of 477.82 feet to a new 1/2 inch iron rod, said iron being on the easterly boundary (if extended southerly) of Lot 2 of the Exxon-Shopton Road Subdivision as recorded in Map Book 48, Page 786 in said Registry; Thence with and along the easterly boundary of Lot 2 and Lot 1, aforesaid Exxon-Shopton Road Subdivision N 15°37'34" E (passing an existing 3/4 inch iron pipe at 2.37 feet, a 3/4 inch iron pipe at 222.11 feet) a total distance of 290.00 feet to an existing 1/2 inch iron rod; Thence with and along the northerly boundary of aforesaid Lot 1 N 74°14'42" W a distance of 308.45 feet to an existing 3/4 inch iron pipe located on the southeast right-of-way margin of Steele Creek Road (a variable width public right of way), said pipe also being a northern corner of Lot 1 of the Exxon-Shopton Road Subdivision as recorded in Map Book 48, Page 786 of said Registry; Thence with and along aforesaid southeast right-of-way margin of Steele Creek Road for the following three (3) courses and distances: 1) N 54°52'40" E a distance of 86.43 feet to an existing metal monument; 2) N 40°03'45" E a distance of 144.52 feet to a new 1/2 inch iron rod; 3) with a curve turning to the left having a radius of 538.53 feet and an arc length of 110.80 feet (chord bearing of N 34°14'01" E and a chord length of 110.60 feet) to a new 1/2 inch iron rod; Thence S 59°26'09" E a distance of 578.46 feet to the POINT OF BEGINNING; Having an area of 315,304 square feet or 7.2384 acres, more or less, as shown on a survey prepared by R. B. Pharr & Associates, P.A. dated October 13, 2020 (iob no. 93431).

Section 2. Upon and after February 27, 2023 the above described territory and its citizens and property shall be subject to all debts, laws, ordinances and regulations in force in the City of Charlotte and shall be entitled to the same privileges and benefits as other parts of the City of Charlotte. Said territory shall be subject to municipal taxes according to G.S.160A-58.10.

Section 3. Subject to change in accordance with applicable law, the annexed territory described above shall be included in the following Council electoral district 3.

Section 4. The Mayor of the City of Charlotte shall cause to be recorded in the office of the Register of Deeds of Mecklenburg County, and in the office of the Secretary of State at Raleigh, North Carolina, an accurate map of the annexed territory, described in Section 1 above, together with a duly certified copy of this ordinance. Such a map shall also be delivered to the Mecklenburg County Board of Elections, as required by G.S. 163-288.1.

Adopted this <u>27th</u> day of February, 2023.

APPROVED AS TO FORM:

Charlotte City Attorney

CERTIFICATION

I, Stephanie C. Kelly, City Clerk of the City of Charlotte, North Carolina, DO HEREBY CERTIFY that the foregoing is a true and exact copy of an Ordinance adopted by the City Council of the City of Charlotte, North Carolina, in regular session convened on the 27th day of February 2023, the reference having been made in Minute Book 157, and recorded in full in Ordinance Book 65, Page(s) 432-435.

WITNESS my hand and the corporate seal of the City of Charlotte, North Carolina, this 27th day of February 2023.

Tephanic Color of Charlotte, North Carolina, this 27th day of February 2023.

Tephanic Color of Charlotte, North Carolina, this 27th day of February 2023.

Tephanic Color of Charlotte, North Carolina, this 27th day of February 2023.

Tephanic Color of Charlotte, North Carolina, this 27th day of February 2023.

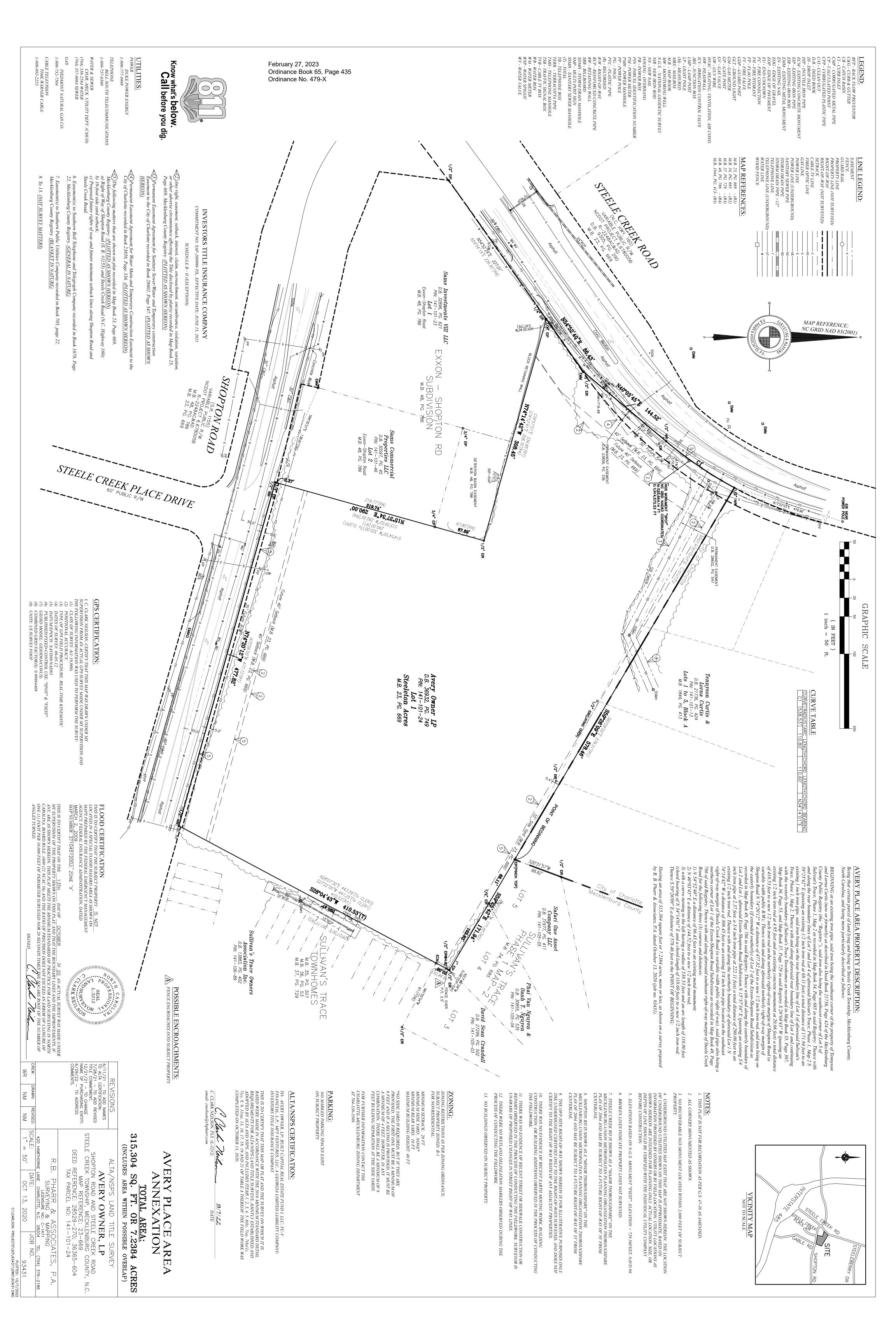
Tephanic Color of Charlotte, North Carolina, this 27th day of February 2023.

Tephanic Color of Charlotte, North Carolina, this 27th day of February 2023.

Tephanic Color of Charlotte, North Carolina, this 27th day of February 2023.

Tephanic Color of Charlotte, North Carolina, this 27th day of February 2023.

**Tephanic Color of Charlotte, North Carolina, this 27th day of Charlotte, North Carolin



February 27, 2023 Ordinance Book 65, Page 436

ORDINANCE NO. <u>480-X</u> EVOLVE NORTHLAKE AREA ANNEXATION

AN ORDINANCE TO EXTEND THE CORPORATE LIMITS OF THE CITY OF CHARLOTTE, NORTH CAROLINA

WHEREAS, the City Council has been petitioned under G.S. 160A-31(a) to annex the area described below; and

WHEREAS, the City Council has by Resolution directed the City Clerk to investigate the sufficiency of the petition; and

WHEREAS, the City Clerk has certified the sufficiency of the petition and a public hearing on the question of this annexation was held during a meeting that was accessible at the Charlotte-Mecklenburg Government Center at 6:30 p.m. on February 27, 2023 after due notice by the Mecklenburg Times on February 14, 2023; and

WHEREAS, the City Council finds that the petition meets the requirements of G.S. 160A-31;

NOW, THEREFORE, BE IT ORDAINED by the City Council of the City of Charlotte, North Carolina that:

Section 1. By virtue of the authority granted by G.S. 160A-31, the following described territory is hereby annexed and made part of the City of Charlotte as of February 27, 2023:

LEGAL DESCRIPTION

That certain tract of land situated in Long Creek Township, Mecklenburg County, North Carolina and being more particularly described as follows:

COMMENCING at National Geodetic Monument 'GREAT', having North Carolina Grid Coordinates of N:593,272.08 E:1,445,932.10; thence S32°42'53"W 3048.55' (grid)(combined factor 0.99984346481) to a set #4 rebar with cap near the eastern margin of the R/W of Northlake Centre Parkway (Variable Public R/W); thence, S86°46'22"E 1880.89' (grid)(combined factor 0.99984346481) to a set #4 rebar, the common corner of Metrolina Properties Limited Partnership (DB 5809 PG 855), Metrolina Properties Limited Partnership (DB 34760 PG 467), and D & K Garmon Family, LLC (DB 37651 PG 745), the POINT OF BEGINNING;

thence, ten (10) new courses; 1) S36°58'46"W 884.46' to a computed point; 2) N80°49'53"W 209.49' to a computed point; 3) N36°58'46"E

255.53' to a computed point; 4) N53°01'14"W 200.38' to a computed point; 5) S36°58'46"W 214.72' to a computed point; 6) with the arc of a circular curve to the left, having a radius of 138.50', an arc length of 22.50' and a chord bearing and distance of N37°45'49"W 22.23' to a computed point; 7) S47°38'00"W 77.61' to a computed point; 8) with the arc of a circular curve to the left, having a radius of 111.50', an arc length of 19.27' and a chord bearing and distance of N48°04'06"W

19.25' to a computed point; 9) N53°01'14"W 724.63' to a computed point; 10) N60°18'41"W 34.98' to a computed point in the line of DD Northlake14.55, LLC (DB 34120 PG 479); thence, four (4) courses with the line of DD Northlake 14.55, LLC; 1) N33°36'04"E 81.12' to a set #4 rebar; 2) S53°05'10"E 407.07' to a set #4 rebar; 3) N36°58'46"E 791.60'

to a set #4 rebar; 4) N04°19'42"W 51.68' to a set #4 rebar; thence, three (3) new courses; 1) N85°38'42"E 77.00' to a set #4 rebar;

2) N04°21'18"W 69.07' to a set #4 rebar; 3) S53°01'14"E 819.57' to a set #4 rebar, the POINT OF BEGINNING, containing 764,702 SQ. FT. or 17.555 acres.

Section 2. Upon and after February 27, 2023 the above described territory and its citizens and property shall be subject to all debts, laws, ordinances and regulations in force in the City of Charlotte and shall be entitled to the same privileges and benefits as other parts of the City of Charlotte. Said territory shall be subject to municipal taxes according to G.S.160A-58.10.

February 27, 2023 Ordinance Book 65, Page 438 Ordinance No. 480-X

Section 3. Subject to change in accordance with applicable law, the annexed territory described above shall be included in the following Council electoral district 4.

Section 4. The Mayor of the City of Charlotte shall cause to be recorded in the office of the Register of Deeds of Mecklenburg County, and in the office of the Secretary of State at Raleigh, North Carolina, an accurate map of the annexed territory, described in Section 1 above, together with a duly certified copy of this ordinance. Such a map shall also be delivered to the Mecklenburg County Board of Elections, as required by G.S. 163-288.1.

Adopted this <u>27th</u> day of <u>February</u>, 2023.

APPROVED AS TO FORM:

Nome Hadu- Ylay

Charlotte City Attorney

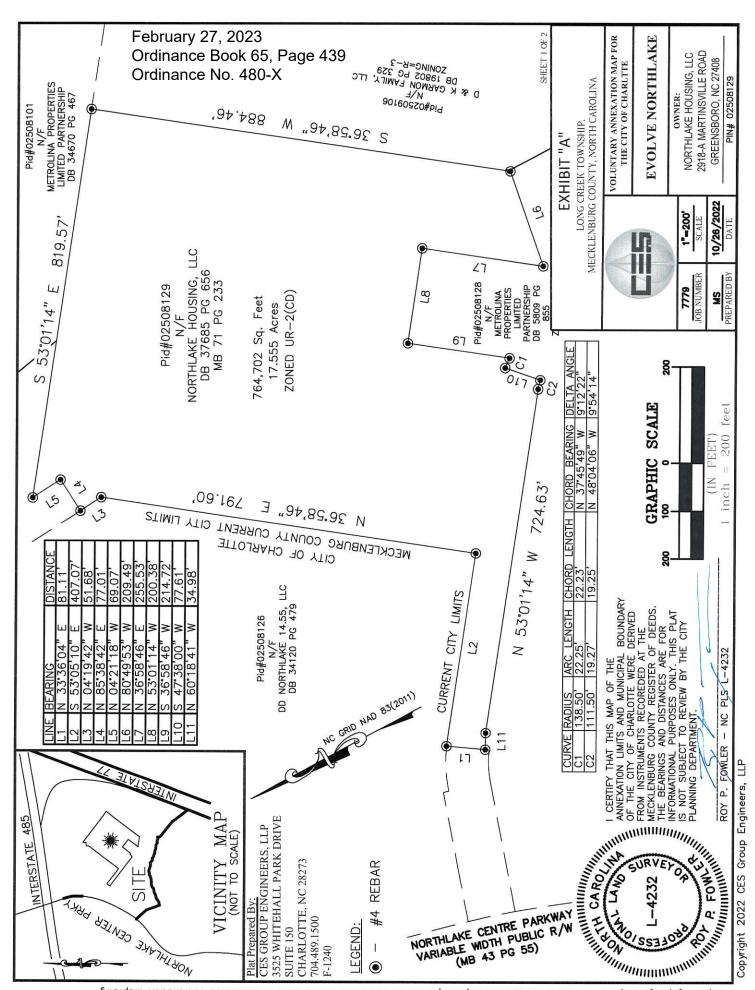
CERTIFICATION

I, Stephanie C. Kelly, City Clerk of the City of Charlotte, North Carolina, DO HEREBY CERTIFY that the foregoing is a true and exact copy of an Ordinance adopted by the City Council of the City of Charlotte, North Carolina, in regular session convened on the 27th day of February 2023, the reference having been made in Minute Book 157, and recorded in full in Ordinance Book 65, Page(s) 436-439.

WITNESS my hand and the corporate seal of the City of Charlotte, North Carolina, this 27th day of February 2023.

Stephanie C. Kelly, City Clerk, MMC, NCCMC

Lephane & Kelly



S:/Survey/Projects/7778 — Evolve at Northlake/DWG/Evolve at Northlake subdivision consolidated Annexation Map.dwg

February 27, 2023 Ordinance Book 65, Page 440

ORDINANCE NO	481-X	MALLARD WOOD PHASE 4 AREA
		ANNEXATION

AN ORDINANCE TO EXTEND THE CORPORATE LIMITS OF THE CITY OF CHARLOTTE, NORTH CAROLINA

WHEREAS, the City Council has been petitioned under G.S. 160A-31(a) to annex the area described below; and

WHEREAS, the City Council has by Resolution directed the City Clerk to investigate the sufficiency of the petition; and

WHEREAS, the City Clerk has certified the sufficiency of the petition and a public hearing on the question of this annexation was held during a meeting that was accessible at the Charlotte-Mecklenburg Government Center at 6:30 p.m. on February 27, 2023 after due notice by the Mecklenburg Times on February 14, 2023; and

WHEREAS, the City Council finds that the petition meets the requirements of G.S. 160A-31;

NOW, THEREFORE, BE IT ORDAINED by the City Council of the City of Charlotte, North Carolina that:

Section 1. By virtue of the authority granted by G.S. 160A-31, the following described territory is hereby annexed and made part of the City of Charlotte as of February 27, 2023:

LEGAL DESCRIPTION

THAT CERTAIN PARCEL OF LAND CONVEYED TO MAHMOUD N. ALQOLAQ BY DEED RECORDED IN DEED BOOK 22679 AT PAGE 873 OF THE MECKLENBURG COUNTY PUBLIC REGISTRY, SITUATED IN MALLARD CREEK TOWNSHIP, MECKLENBURG COUNTY NORTH CAROLINA AND BEING MORE PARTICULARLY DESCRIBED AS FOLLOWS: COMMENCING AT NCGS MONUMENT 'M-026', SAID MONUMENT HAVING NORTH CAROLINA STATE PLANE GRID COORDINATES (NAD83) N: 590,053.68, E: 1,480,808.01; THENCE S44°40'47"W A DISTANCE OF 431.94 FEET TO A FOUND REBAR, SAID REBAR BEING ON THE WESTERLY RIGHT OF WAY LINE OF INTERSTATE 485; SAID REBAR ALSO BEING THE NORTHEASTERLY CORNER OF THAT CERTAIN PARCEL OF LAND TAKEN BY THE DEPARTMENT OF TRANSPORTATION BY SUPPLEMENTAL MEMORANDUM OF ACTION RECORDED IN DEED BOOK 28501 AT PAGE 518 OF THE MECKLENBURG COUNTY PUBLIC REGISTRY, SAID REBAR ALSO BEING THE POINT AND PLACE OF BEGINNING OF THE LAND HEREIN DESCRIBED: THENCE ALONG SAID RIGHT OF WAY LINE \$41°08'25"E (PASSING THROUGH A FOUND RIGHT OF WAY MONUMENT AT A DISTANCE OF 33.52 FEET) A TOTAL DISTANCE OF 323.29 FEET TO A FOUND REBAR; SAID REBAR BEING THE NORTHWESTERLY CORNER OF THAT CERTAIN PARCEL OF LAND CONVEYED TO THE DEPARTMENT OF TRANSPORTATION BY DEED RECORDED IN DEED BOOK 26380 AT PAGE 737 OF SAID PUBLIC REGISTRY; THENCE LEAVING SAID RIGHT OF WAY LINE S06°16'07"W ALONG THE WESTERLY LINE OF THE DEPARTMENT OF TRANSPORTATION A DISTANCE OF 496.13 FEET TO A FOUND REBAR, SAID REBAR BEING ON THE NORTHERLY LINE OF THAT CERTAIN PARCEL OF LAND CONVEYED TO MAZIE GRAHAM TAYLOR AND BETTY JO TAYLOR (TRUSTEE) BY DEED RECORDED IN DEED BOOK 25432 AT PAGE 045 OF SAID PUBLIC REGISTRY; THENCE LEAVING THE WESTERLY LINE OF THE DEPARTMENT OF TRANSPORTATION N85°04'12"W ALONG THE NORTHERLY LINE OF TAYLOR A DISTANCE OF 237.96 FEET TO A FOUND REBAR, SAID REBAR BEING THE SOUTHEASTERLY CORNER OF MALLARD WOODS 2 AS SHOWN ON MAP RECORDED IN MAP BOOK 42 AT PAGE 555 OF SAID PUBLIC REGISTRY; THENCE LEAVING THE NORTHERLY LINE OF TAYLOR N06°15'39"E ALONG THE EASTERLY LINE OF MALLARD WOODS 2 AND CONTINUING ALONG THE WESTERLY LINE OF MALLARD WOODS PHASE 2, MAP 2 PLAT RECORDED IN MAP BOOK 43 AT PAGE 941 OF SAID PUBLIC REGISTRY (PASSING THROUGH A FOUND REBAR AT A DISTANCE OF 706.81 FEET) A TOTAL DISTANCE OF 720.49 FEET TO THE POINT AND PLACE OF BEGINNING. CONTAINING AN AREA OF 3.323 ACRES (144,738 SQUARE FEET) OF LAND MORE OR LESS.

Section 2. Upon and after February 27, 2023 the above described territory and its citizens and property shall be subject to all debts, laws, ordinances and regulations in force in the City of Charlotte and shall be entitled to the same

February 27, 2023 Ordinance Book 65, Page 442 Ordinance No. 481-X

privileges and benefits as other parts of the City of Charlotte. Said territory shall be subject to municipal taxes according to G.S.160A-58.10.

Section 3. Subject to change in accordance with applicable law, the annexed territory described above shall be included in the following Council electoral district

Section 4. The Mayor of the City of Charlotte shall cause to be recorded in the office of the Register of Deeds of Mecklenburg County, and in the office of the Secretary of State at Raleigh, North Carolina, an accurate map of the annexed territory, described in Section 1 above, together with a duly certified copy of this ordinance. Such a map shall also be delivered to the Mecklenburg County Board of Elections, as required by G.S. 163-288.1.

Adopted this 27th day of February, 2023.

APPROVED AS TO FORM:

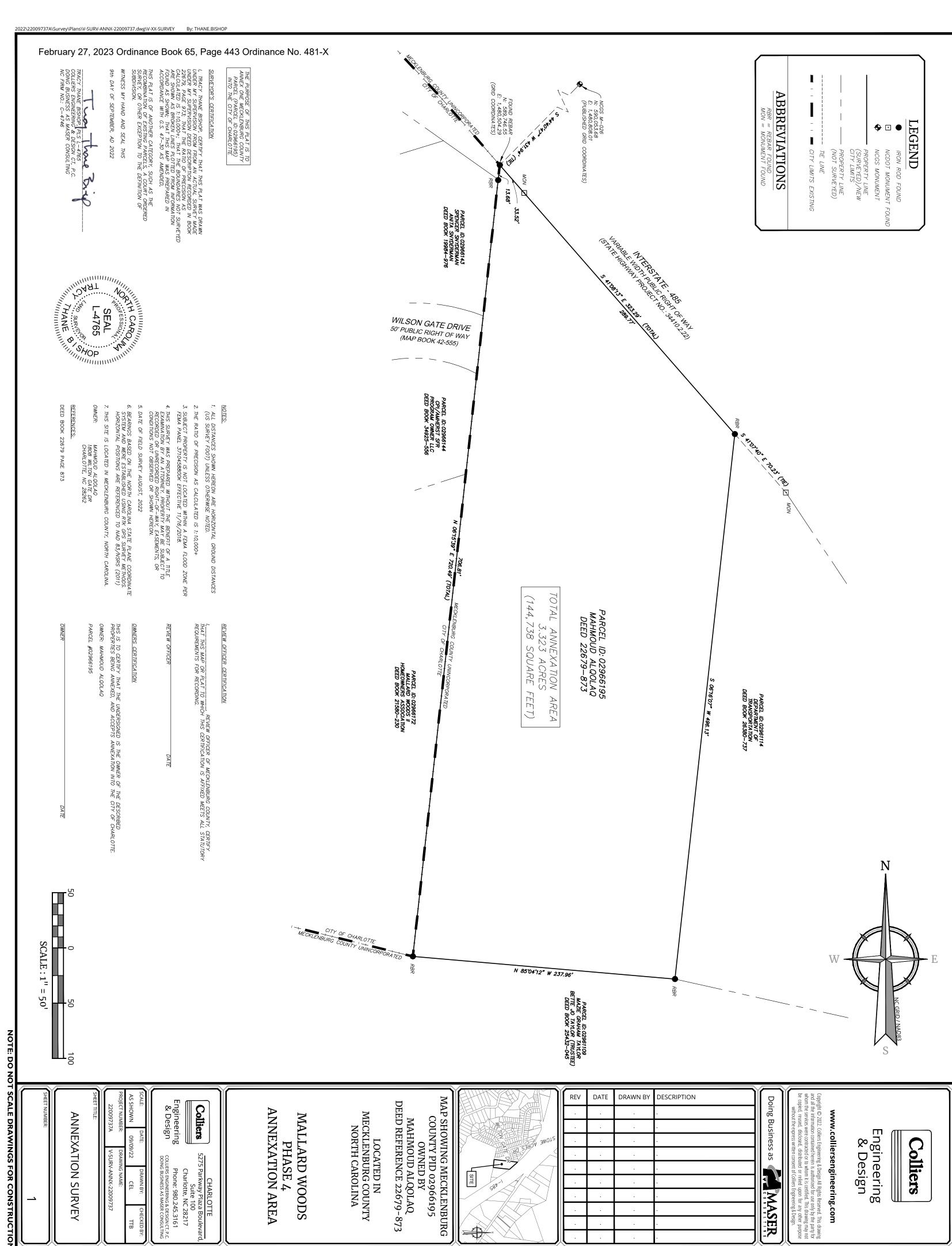
Name Hage-Glay Charlotte City Attorney

CERTIFICATION

I, Stephanie C. Kelly, City Clerk of the City of Charlotte, North Carolina, DO HEREBY CERTIFY that the foregoing is a true and exact copy of an Ordinance adopted by the City Council of the City of Charlotte, North Carolina, in regular session convened on the 27th day of February 2023, the reference having been made in Minute Book 157, and recorded in full in Ordinance Book 65, Page(s) 440-443.

WITNESS my hand and the corporate seal of the City of Charlotte, North Carolina, this 27th day Lephane & Kelly

of February 2023.



ПВ

\sim		
U	- 1	_

ORDINANCE NO. 482-X

AN ORDINANCE TO AMEND ORDINANCE NUMBER 318-X, THE 2022-2023 BUDGET ORDINANCE, PROVIDING AN APPROPRIATION OF \$513,705 FOR INFRASUCTURE IMPROVEMENTS.

BE IT ORDAINED, by the City Council of the City of Charlotte:

Section 1. That the sum of \$513,705 is hereby estimated to be available from the following source:

EBA Crystal Real Estate, LLC (\$413,705) Phillips Place Owner II, LLC (\$100,000)

Section 2. That the sum of \$513,705 is hereby appropriated in the General Capital Projects Fund (4001) into the following project:

JW Clay Boulevard Streetscape - 8010400016 (\$413,705) South Park CNIP LOOP - 8010800033 (\$100,000)

- Section 3. That the existence of this project may extend beyond the end of the fiscal year. Therefore, this ordinance will remain in effect for the duration of the project and funds are to be carried forward to subsequent fiscal years until all funds are expended or the project is officially closed.
- Section 4. That all ordinances in conflict with this ordinance are hereby repealed.
- Section 5. That this ordinance shall be effective upon adoption.

Approved as to form:

CERTIFICATION

I, Stephanie C. Kelly, City Clerk of the City of Charlotte, North Carolina, DO HEREBY CERTIFY that the foregoing is a true and exact copy of an Ordinance adopted by the City Council of the City of Charlotte, North Carolina, in regular session convened on the 27th day of February 2023, the reference having been made in Minute Book 157, and recorded in full in Ordinance Book 65, Page(s) 444.

WITNESS my hand and the corporate seal of the City of Charlotte, North Carolina, this 27th day of February 2023.

Stephanie & Kelly

0 - 13

ORDINANCE NO. 483-X

AN ORDINANCE TO AMEND ORDINANCE NUMBER 318-X, THE 2022-2023 BUDGET ORDINANCE, PROVIDING AN APPROPRIATION OF \$6,673,940 FOR THE REA ROAD WIDENING PROJECT.

BE IT ORDAINED, by the City Council of the City of Charlotte:

Section 1. That the sum of \$6,673,940 is hereby estimated to be available from the following source:

North Carolina Department of Transportation

Section 2. That the sum of \$6,673,940 is hereby appropriated in the General Capital Projects Fund (4001) into the following project:

Rea Road Improvements 4288550039-1000000000

- Section 3. That the existence of this project may extend beyond the end of the fiscal year. Therefore, this ordinance will remain in effect for the duration of the project and funds are to be carried forward to subsequent fiscal years until all funds are expended or the project is officially closed.
- Section 4. That all ordinances in conflict with this ordinance are hereby repealed.

Section 5. That this ordinance shall be effective upon adoption.

Approved as to form:

City Attorney

CERTIFICATION

I, Stephanie C. Kelly, City Clerk of the City of Charlotte, North Carolina, DO HEREBY CERTIFY that the foregoing is a true and exact copy of an Ordinance adopted by the City Council of the City of Charlotte, North Carolina, in regular session convened on the 27th day of February 2023, the reference having been made in Minute Book 157, and recorded in full in Ordinance Book 65, Page(s) 445.

WITNESS my hand and the corporate seal of the City of Charlotte, North Carolina, this 27th day of February 2023.

Stephanie C. Kelly, City Clerk, MMC, NCCMC

Stephane & Kelly

O-14

ORDINANCE NO.

484-X

AN ORDINANCE TO AMEND ORDINANCE NUMBER 318-X, THE 2022-2023 BUDGET ORDINANCE, PROVIDING AN APPROPRIATION OF \$998,000 FOR THE REA ROAD WIDENING PROJECT.

BE IT ORDAINED, by the City Council of the City of Charlotte:

Section 1. That the sum of \$998,000 is hereby estimated to be available from the following source:

North Carolina Department of Transportation

Section 2. That the sum of \$998,000 is hereby appropriated in the General Capital Projects Fund (4001)

into the following project:

WT Harris Street Lighting 4292000489-1000000000

Section 3. That the existence of this project may extend beyond the end of the fiscal year. Therefore, this ordinance will remain in effect for the duration of the project and funds are to be carried forward to subsequent fiscal years until all funds are expended or the project is officially closed.

Section 4. That all ordinances in conflict with this ordinance are hereby repealed.

Section 5. That this ordinance shall be effective upon adoption.

Approved as to form:

City Attorney

CERTIFICATION

I, Stephanie C. Kelly, City Clerk of the City of Charlotte, North Carolina, DO HEREBY CERTIFY that the foregoing is a true and exact copy of an Ordinance adopted by the City Council of the City of Charlotte, North Carolina, in regular session convened on the 27th day of February 2023, the reference having been made in Minute Book 157, and recorded in full in Ordinance Book 65, Page(s) 446.

WITNESS my hand and the corporate seal of the City of Charlotte, North Carolina, this 27th day

of February 2023.

Stephanie C. Kelly, City Clerk, MMC, NCCMC

Stephane & Kelly

O-15

ORDINANO	CE NO. 485-X
	ANCE TO AMEND ORDINANCE NUMBER 318-X, THE 2022-2023 BUDGET ORDINANCE, PROVIDING OPPIATION OF \$3,910,215.97 IN FUNDS FROM THE AMERICAN RESCUE PLAN ACT
BE IT ORD	PAINED, by the City Council of the City of Charlotte:
Section 1.	That the sum of \$3,910,215.97 is hereby estimated to be available from the United States Department of Treasury from the following source:
	Emergency Rental Assistance Program
Section 2.	That the sum of \$3,910,215.97 is hereby appropriated in the American Rescue Plan Fund (2697) into the following project:
	6110100138 - ARPA: Emergency Rental Assistance
Section 3.	That the existence of this project may extend beyond the end of the fiscal year. Therefore, this ordinance will remain in effect for the duration of the project and funds are to be carried forward to subsequent fiscal years until all funds are expended or the project is officially closed.
Section 4.	That all ordinances in conflict with this ordinance are hereby repealed.
Section 5.	That this ordinance shall be effective upon adoption.
	· Hafu-Llay
City Attorne	e y

CERTIFICATION

I, Stephanie C. Kelly, City Clerk of the City of Charlotte, North Carolina, DO HEREBY CERTIFY that the foregoing is a true and exact copy of an Ordinance adopted by the City Council of the City of Charlotte, North Carolina, in regular session convened on the 27th day of February 2023, the reference having been made in Minute Book 157, and recorded in full in Ordinance Book 65, Page(s) 447.

WITNESS my hand and the corporate seal of the City of Charlotte, North Carolina, this 27th day of February 2023.

Sephanic Control of Charlotte, North Carolina, this 27th day of February 2023.