# **CHARLOTTE CITY COUNCIL**

# **Resolution Authorizing Donation of Personal Property**

Whereas, North Carolina G.S. 160A-280 allows a city to donate any personal property that the governing board deems to be surplus, obsolete, or unused to a nonprofit organization and;

Whereas, the City Manager has recommended that the property listed on the attached Exhibit A (the "Property") be declared as surplus; now therefore, and

Whereas, the City Manager recommends that the Property be donated to Goodwill Industries of the Southern Piedmont; and

Whereas, City staff posted a public notice of the proposed donation at least five days prior to the adoption of this resolution;

Be it resolved, by the Charlotte City Council that the City Manager or his designee is authorized to donate surplus personal property described on Exhibit A, to Goodwill Industries of the Southern Piedmont.

Adopted on this 24th day of June 2013.

# **CERTIFICATION**

I, Stephanie C. Kelly, City Clerk of the City of Charlotte, North Carolina, DO HEREBY CERTIFY that the foregoing is a true and exact copy of a Resolution adopted by the City Council of the City of Charlotte, North Carolina, in regular session convened on the 24th day of June, 2013, the reference having been made in Minute Book 134, and recorded in full in Resolution Book 44, Page(s)533-534.



Stephanie C. Kelly, MMCXICCMC, City Clerk

June 24, 2013 Resolution Book 44, Page 534

# Exhibit - A (June 24, 2013 Council meeting)

computers =	240	
laptops =	17	
monitors =	163	
other =	67	
printers/copiers/scanners =	78	
servers =	23	
tv's =	25	_
	613	items
	**************************************	

# A RESOLUTION AUTHORIZING THE REFUND OF PROPERTY TAXES

Reference is made to the schedule of "Taxpayers and Refunds Requested" attached to the Docket for consideration of the City Council. On the basis of that schedule, which is incorporated herein, the following facts are found:

- 1. The City-County Tax Collector has collected property taxes from the taxpayers set out on the list attached to the Docket.
- 2. The City-County Tax Collector has certified that those taxpayers have made proper demand in writing for refund of the amounts set out on the schedule within the required time limits.
- 3. The amounts listed on the schedule were collected through either a clerical or assessor error.

NOW, THEREFORE, BE RESOLVED by the City Council of the City of Charlotte, North Carolina, in regular session assembled this 24th day of June 2013 that those taxpayers listed on the schedule of "Taxpayers and Refunds Requested" be refunded in the amounts therein set up and that the schedule and this resolution be spread upon the minutes of this meeting.

# **CERTIFICATION**

I, Stephanie C. Kelly, City Clerk of the City of Charlotte, North Carolina, DO HEREBY CERTIFY that the foregoing is a true and exact copy of a Resolution adopted by the City Council of the City of Charlotte, North Carolina, in regular session convened on the 24th day of June, 2013, the reference having been made in Minute Book 134, and recorded in full in Resolution Book 44, Page(s) 535-536.

Clerk



AUTOHAUS REPAIR MANAGEMENT 116.68   AUTOHAUS REPAIR MANAGEMENT 98.68   BERKOVICH, LAWRENCE 18.62   BERKOVICH, LAWRENCE V 25.02   BERKOVICH, LAWRENCE V 29.26   BERKOVICH, LAWRENCE V 22.101   BURTON, TALINDA 101.35   BURTON, TALINDA 101.35   BURTON, TALINDA 104.88   CHUCK, HONEYCUTT 70.72   GEOFFREY C HEMENWAY ATTORNEY AT LAW 899.35   HAMRICK, GRANT L 281.43   MERRIMAN SCHMIDT ARCHITECTS INC 633.35   MERRIMAN SCHMIDT ARCHITECTS INC 865.44   MONACO NAIL SUPPLY 42.61   MUMFORD, BROCK 62.48   MW EPICENTRE II LLC 606.50   OCCE FINANCIAL SERVICES INC (OFSI) ATTN: TAX DEPT 1100.72   RIESR, PAT 17.72   SAMS MART #36 171.31   TIETSORT INVESTMENTS LLLP III 86.30   TIETSORT INVESTMENTS LLLP III 86.34   TIETSORT INVESTMENTS LLLP III 80.34   TIETSORT INVESTMENTS LLLP III 74.19   TIETSORT INVESTMENTS LL	Property Tax Refund Requests		
AUTOHAUS REPAIR MANAGEMENT 116.68   AUTOHAUS REPAIR MANAGEMENT 98.66   BERKOVICH, LAWRENCE 25.02   BERKOVICH, LAWRENCE V 29.26   BERKOVICH, LAWRENCE V 21.01   BURTON, TALINDA 101.35   BURTON, TALINDA 101.35   BURTON, TALINDA 104.88   CHUCK, HONEYCUTT 70.72   GEOFFREY C HEMENWAY ATTORNEY AT LAW 899.35   HAMRICK, GRANT L 281.43   MERRIMAN SCHMIDT ARCHITECTS INC 926.49   MERRIMAN SCHMIDT ARCHITECTS INC 866.44   MONACO NAIL SUPPLY 42.61   MUMEPOR, BROCK 624.48   MUV EPICENTRE II LLC 606.50   OCE FINANCIAL SERVICES INC (OFSI) ATTN: TAX DEPT 110.72   OCE FINANCIAL SERVICES INC (OFSI) ATTN: TAX DEPT 116.52   RISER, PAT 17.72   SAMS MART #36 171.31   TIETSORT INVESTMENTS LLLP II	AUTOHAUS REPAIR MANAGEMENT	\$ 113	.56
BERKOVICH, LAWRENCE 18.62   BERKOVICH, LAWRENCE V 25.02   BERKOVICH, LAWRENCE V 22.66   BERKOVICH, LAWRENCE V 22.66   BERKOVICH, LAWRENCE V 21.01   BURTON, TALINDA 101.35   BURTON, TALINDA 101.35   BURTON, TALINDA 104.88   CHUCK, HONEYCUTT 70.72   GEOFFREY C HEMENWAY ATTORNEY AT LAW 899.35   HAMRICK, GRANT L 281.43   MERRIMAN SCHMIDT ARCHITECTS INC 633.35   MERRIMAN SCHMIDT ARCHITECTS INC 865.44   MONACO NAIL SUPPLY 42.61   MUMFORD, BROCK 62.48   MUMFORD, BROCK 606.50   OCC FINANCIAL SERVICES INC (OFSI) ATTN: TAX DEPT 100.72   OCE FINANCIAL SERVICES INC (OFSI) ATTN: TAX DEPT 100.72   OCE FINANCIAL SERVICES INC (OFSI) ATTN: TAX DEPT 116.52   RISER, PAT 17.12   SAMS MART #36 171.31   TIETSORT INVESTMENTS LLLP III 99.44   TIETSORT INVESTMENTS LLLP III 113.05   TIETSORT INVESTMENTS LLLP III 86.30	AUTOHAUS REPAIR MANAGEMENT	116	.68
BERKOVICH, LAWRENCE V 25.02   BERKOVICH, LAWRENCE V 29.26   BERKOVICH, LAWRENCE V 21.01   BURTON, TALINDA 101.35   BURTON, TALINDA 104.88   CHUCK, HONEYCUTT 70.72   GEOFFREY C HEMENWAY ATTORNEY AT LAW 899.35   HAMRICK, GRANT L 281.43   MERRIMAN SCHMIDT ARCHITECTS INC 633.35   MERRIMAN SCHMIDT ARCHITECTS INC 865.44   MUMFORD, BROCK 62.48   MV EPICENTRE II LLC 606.50   OCCE FINANCIAL SERVICES INC (OFSI) ATTN: TAX DEPT 100.72   SAMS MART #36 171.31   TIETSORT INVESTMENTS LLLP III 99.44   TIETSORT INVESTMENTS LLLP III 100.96   TIETSORT INVESTMENTS LLLP II	AUTOHAUS REPAIR MANAGEMENT	98	.68
BERKOVICH, LAWRENCE V 25.02   BERKOVICH, LAWRENCE V 29.26   BERKOVICH, LAWRENCE V 21.01   BURTON, TALINDA 101.35   BURTON, TALINDA 104.83   CHUCK, HONEYCUTT 70.72   GEOFFREY C HEMENWAY ATTORNEY AT LAW 899.35   HAMRICK, GRANT L 281.43   MERRIMAN SCHMIDT ARCHITECTS INC 633.35   MERRIMAN SCHMIDT ARCHITECTS INC 865.44   MONACO NAIL SUPPLY 42.61   MUMFORD, BROCK 62.48   MV EPICENTRE II LLC 606.50   OCE FINANCIAL SERVICES INC (OFSI) ATTN: TAX DEPT 116.52   RISER, PAT 171.72   SAMS MART #36 171.31   TIETSORT INVESTMENTS LLLP III 99.44   TIETSORT INVESTMENTS LLLP III 100.92   OCE FINANCIAL SERVICES INC (OFSI) ATTN: TAX DEPT 116.52   TIETSORT INVESTMENTS LLLP III	BERKOVICH, LAWRENCE	18	.62
BERKOVICH, LAWRENCE V 32.64   BERKOVICH, LAWRENCE V 21.01   BURTON, TALINDA 101.35   BURTON, TALINDA 100.72   GEOFFRAY 17.13   BURTON, TALINDA 100.72   OCE FINANCIAL SERVICES INC (OFSI) ATTN: TAX D	BERKOVICH, LAWRENCE V		
BERKOVICH, LAWRENCE V 21.01   BURTON, TALINDA 101.35   BURTON, TALINDA 101.35   BURTON, TALINDA 101.35   BURTON, TALINDA 101.35   BURTON, TALINDA 104.88   CHUCK, HONEYCUTT 70.72   GEOFFREY C HEMENWAY ATTORNEY AT LAW 899.35   HAMRICK, GRANT L 281.43   MERRIMAN SCHMIDT ARCHITECTS INC 633.35   MERRIMAN SCHMIDT ARCHITECTS INC 926.49   MERRIMAN SCHMIDT ARCHITECTS INC 865.44   MONACO NAIL SUPPLY 42.61   MUMERRIMAN SCHMIDT ARCHITECTS INC 606.50   OCE FINANCIAL SERVICES INC (OFSI) ATTN: TAX DEPT 100.72   OCE FINANCIAL SERVICES INC (OFSI) ATTN: TAX DEPT 116.52   RISER, PAT 177.72   SAMS MART #36 171.31   TIETSORT INVESTMENTS LLLP III 86.30   TIETSORT INVESTMENTS LLLP III 86.30   TIETSORT INVESTMENTS LLLP III 80.34   TIETSORT INVESTMENTS LLLP III 80.34   TIETSORT INVESTMENTS LLLP III 90.44   TIETSORT INVESTMENTS LLLP III 74.19	BERKOVICH, LAWRENCE V		
BURTON, TALINDA 101.35   BURTON, TALINDA 101.35   BURTON, TALINDA 101.35   BURTON, TALINDA 101.35   BURTON, TALINDA 104.88   BURTON, TALINDA 104.89   BURTON, TALINDA 100.20   BURTON, TALINDA 101.72	BERKOVICH, LAWRENCE V	32.	.64
BURTON, TALINDA 101.35   BURTON, TALINDA 101.35   BURTON, TALINDA 104.88   CHUCK, HONEYCUTT 70.72   GEOFFREY C HEMENWAY ATTORNEY AT LAW 899.35   HAMRICK, GRANT L 281.43   MERRIMAN SCHMIDT ARCHITECTS INC 633.35   MERRIMAN SCHMIDT ARCHITECTS INC 865.44   MOMACO NAL SUPPLY 42.61   MUMFORD, BROCK 624.88   MV EPICENTRE II LLC 606.50   OCCE FINANCIAL SERVICES INC (OFSI) ATTN: TAX DEPT 100.72   OCE FINANCIAL SERVICES INC (OFSI) ATTN: TAX DEPT 116.52   RISER, PAT 177.72   SAMS MART #36 171.31   TIETSORT INVESTMENTS LLLP III 99.44   TIETSORT INVESTMENTS LLLP III 86.30   TIETSORT INVESTMENTS LLLP III 113.05   TIETSORT INVESTMENTS LLLP III 86.34   TIETSORT INVESTMENTS LLLP III 100.96   TIETSORT INVESTMENTS LLLP III 130.51   TIETSORT INVESTMENTS LLLP III 141.95   TIETSORT INVESTMENTS LLLP III 99.44   TIETSORT INVESTMENTS LLLP III 141	BERKOVICH, LAWRENCE V	21	.01
BURTON, TALINDA 101.35   BURTON, TALINDA 101.35   BURTON, TALINDA 104.88   CHUCK, HONEYCUTT 70.72   GEOFFREY C HEMENWAY ATTORNEY AT LAW 899.35   HAMRICK, GRANT L 281.43   MERRIMAN SCHMIDT ARCHITECTS INC 633.35   MERRIMAN SCHMIDT ARCHITECTS INC 865.44   MONACO NAIL SUPPLY 42.61   MUMFORD, BROCK 62.48   MOVEPICENTRE II LLC 606.50   OCC FINANCIAL SERVICES INC (OFSI) ATTN: TAX DEPT 100.72   OCE FINANCIAL SERVICES INC (OFSI) ATTN: TAX DEPT 116.52   RISER, PAT 17.72   SAMS MART #36 171.31   TIETSORT INVESTMENTS LLLP III 113.05   TIETSORT INVESTMENTS LLLP III 86.30   TIETSORT INVESTMENTS LLLP III 100.96   TIETSORT INVESTMENTS LLLP III 14.93   TIETSORT INVESTMENTS LLLP III 93.41   TIETSORT INVESTMENTS LLLP III 14.1	BURTON, TALINDA	101	.35
BURTON, TALINDA 101.35   BURTON, TALINDA 104.88   CHUCK, HONEYCUTT 70.72   GEOFFREY C HEMENWAY ATTORNEY AT LAW 899.35   HAMRICK, GRANT L 281.43   MERRIMAN SCHMIDT ARCHITECTS INC 633.85   MERRIMAN SCHMIDT ARCHITECTS INC 865.44   MONACO NAIL SUPPLY 42.61   MUMFORD, BROCK 62.48   MV EPICENTRE II LLC 606.50   OCE FINANCIAL SERVICES INC (OFSI) ATTN: TAX DEPT 100.72   OCE FINANCIAL SERVICES INC (OFSI) ATTN: TAX DEPT 116.52   RISER, PAT 17.72   SAMS MART #36 171.31   TIETSORT INVESTMENTS LLLP III 86.30   TIETSORT INVESTMENTS LLLP III 86.30   TIETSORT INVESTMENTS LLLP III 100.96   TIETSORT INVESTMENTS LLLP III 86.34   TIETSORT INVESTMENTS LLLP III 86.34   TIETSORT INVESTMENTS LLLP III 130.05   TIETSORT INVESTMENTS LLLP III 143.65   TIETSORT INVESTMENTS LLLP III 93.41   TIETSORT INVESTMENTS LLLP III 93.51   TIETSORT INVESTMENTS LLLP III	BURTON, TALINDA		
BURTON, TALINDA 104.88   CHUCK, HONEYCUTT 70.72   GEOFFREY C HEMENWAY ATTORNEY AT LAW 899.35   HAMRICK, GRANT L 281.43   MERRIMAN SCHMIDT ARCHITECTS INC 633.35   MERRIMAN SCHMIDT ARCHITECTS INC 926.49   MERRIMAN SCHMIDT ARCHITECTS INC 865.44   MONACO NAIL SUPPLY 42.61   MUMFORD, BROCK 624.88   MV EPICENTRE II LLC 606.50   OCCE FINANCIAL SERVICES INC (OFSI) ATTN: TAX DEPT 100.72   OCE FINANCIAL SERVICES INC (OFSI) ATTN: TAX DEPT 116.52   RISER, PAT 177.72   SAMS MART #36 171.31   TIETSORT INVESTMENTS LLLP III 86.30   TIETSORT INVESTMENTS LLLP III 86.30   TIETSORT INVESTMENTS LLLP III 86.34   TIETSORT INVESTMENTS LLLP III 100.96   TIETSORT INVESTMENTS LLLP III 86.34   TIETSORT INVESTMENTS LLLP III 109.44   TIETSORT INVESTMENTS LLLP III 93.51   TIETSORT INVESTMENTS LLLP III 74.19   TIETSORT INVESTMENTS LLLP III 74.19   TIETSORT INVESTMENTS L	BURTON, TALINDA		
CHUCK, HONEYCUTT 70.72   GEOFFREY C HEMENWAY ATTORNEY AT LAW 899.35   HAMRICK, GRANT L 281.43   MERRIMAN SCHMIDT ARCHITECTS INC 633.35   MERRIMAN SCHMIDT ARCHITECTS INC 926.49   MERRIMAN SCHMIDT ARCHITECTS INC 865.44   MONACO NAIL SUPPLY 42.61   MUMFORD, BROCK 62.48   MV EPICENTRE II LLC 606.50   OCE FINANCIAL SERVICES INC (OFSI) ATTN: TAX DEPT 100.72   OCE FINANCIAL SERVICES INC (OFSI) ATTN: TAX DEPT 116.52   RISER, PAT 17.73   SAMS MART #36 171.31   TIETSORT INVESTMENTS LLLP III 99.44   TIETSORT INVESTMENTS LLLP III 86.30   TIETSORT INVESTMENTS LLLP III 86.30   TIETSORT INVESTMENTS LLLP III 86.30   TIETSORT INVESTMENTS LLLP III 100.96   TIETSORT INVESTMENTS LLLP III 86.34   TIETSORT INVESTMENTS LLLP III 103.61   TIETSORT INVESTMENTS LLLP III 99.44   TIETSORT INVESTMENTS LLLP III 74.19   TIETSORT INVESTMENTS LLLP III 99.44   TIETSORT INV	BURTON, TALINDA		
GEOFFREY C HEMENWAY ATTORNEY AT LAW899.35HAMRICK, GRANT L281.43MERRIMAN SCHMIDT ARCHITECTS INC633.35MERRIMAN SCHMIDT ARCHITECTS INC926.49MERRIMAN SCHMIDT ARCHITECTS INC865.44MONACO NAIL SUPPLY42.61MUMFORD, BROCK604.88MV EPICENTRE II LLC606.50OCE FINANCIAL SERVICES INC (OFSI) ATTN: TAX DEPT100.72OCE FINANCIAL SERVICES INC (OFSI) ATTN: TAX DEPT116.52RISER, PAT177.72SAMS MART #36171.31TIETSORT INVESTMENTS LLLP III99.44TIETSORT INVESTMENTS LLLP III86.30TIETSORT INVESTMENTS LLLP III86.30TIETSORT INVESTMENTS LLLP III89.34TIETSORT INVESTMENTS LLLP III80.34TIETSORT INVESTMENTS LLLP III80.34TIETSORT INVESTMENTS LLLP III93.51TIETSORT INVESTMENTS LLLP III93.61TIETSORT INVESTMENTS LLLP III94.44TIETSORT INVESTMENTS LLLP III74.19TIETSORT INVESTMENTS LLLP III74.19TIETSORT INVESTMENTS LLLP III99.44TIETSORT INVESTMENTS LLLP III74.19TIETSORT INVESTMENTS LLLP III76	CHUCK, HONEYCUTT		
MERRIMAN SCHMIDT ARCHITECTS INC633.35MERRIMAN SCHMIDT ARCHITECTS INC926.49MERRIMAN SCHMIDT ARCHITECTS INC865.44MONACO NAIL SUPPLY42.61MUMEPORD, BROCK62.48MV EPICENTRE II LLC606.50OCE FINANCIAL SERVICES INC (OFSI) ATTN: TAX DEPT100.72OCE FINANCIAL SERVICES INC (OFSI) ATTN: TAX DEPT116.52RISER, PAT17.72SAMS MART #36171.31TIETSORT INVESTMENTS LLLP III99.44TIETSORT INVESTMENTS LLLP III86.30TIETSORT INVESTMENTS LLLP III89.34TIETSORT INVESTMENTS LLLP III89.34TIETSORT INVESTMENTS LLLP III93.51TIETSORT INVESTMENTS LLLP III93.51TIETSORT INVESTMENTS LLLP III94.44TIETSORT INVESTMENTS LLLP III74.19TIETSORT INVESTMENTS LLLP III76.19TIETSORT INVESTMENTS LLLP III76.50WELLS FARGO HOME MORTGAGE55.95WELLS FARGO HOME MORTGAGE55.95<	GEOFFREY C HEMENWAY ATTORNEY AT LAW		
MERRIMAN SCHMIDT ARCHITECTS INC926.49MERRIMAN SCHMIDT ARCHITECTS INC865.44MONACO NAIL SUPPLY42.61MUMFORD, BROCK62.48MV EPICENTRE II LLC606.50OCE FINANCIAL SERVICES INC (OFSI) ATTN: TAX DEPT100.72OCE FINANCIAL SERVICES INC (OFSI) ATTN: TAX DEPT116.52RISER, PAT177.72SAMS MART #36171.31TIETSORT INVESTMENTS LLLP III86.30TIETSORT INVESTMENTS LLLP III86.30TIETSORT INVESTMENTS LLLP III86.30TIETSORT INVESTMENTS LLLP III80.34TIETSORT INVESTMENTS LLLP III80.34TIETSORT INVESTMENTS LLLP III93.51TIETSORT INVESTMENTS LLLP III93.51TIETSORT INVESTMENTS LLLP III94.44TIETSORT INVESTMENTS LLLP III74.19TIETSORT INVESTMENTS LLLP III87.81TOAST OF DILWORTH26.03US BANCORP SERVICE PROVIDERS118.87WELLS FARGO HOME MORTGAGE55.95WELLS FARGO HOME MORTGAGE55.95WELLS FARGO HOME MORTGAGE55.95WELLS FARGO HOME MORTGAGE64.24X-S HAIR, LTD403.46ZACCAGNINO, WILLIAM140.28	HAMRICK, GRANT L	281	.43
MERRIMAN SCHMIDT ARCHITECTS INC926.49MERRIMAN SCHMIDT ARCHITECTS INC865.44MONACO NAIL SUPPLY42.61MUMFORD, BROCK62.48MV EPICENTRE II LLC606.50OCE FINANCIAL SERVICES INC (OFSI) ATTN: TAX DEPT100.72OCE FINANCIAL SERVICES INC (OFSI) ATTN: TAX DEPT116.52RISER, PAT177.72SAMS MART #36171.31TIETSORT INVESTMENTS LLLP III86.30TIETSORT INVESTMENTS LLLP III86.30TIETSORT INVESTMENTS LLLP III86.30TIETSORT INVESTMENTS LLLP III80.34TIETSORT INVESTMENTS LLLP III80.34TIETSORT INVESTMENTS LLLP III93.51TIETSORT INVESTMENTS LLLP III93.51TIETSORT INVESTMENTS LLLP III94.44TIETSORT INVESTMENTS LLLP III74.19TIETSORT INVESTMENTS LLLP III87.81TOAST OF DILWORTH26.03US BANCORP SERVICE PROVIDERS118.87WELLS FARGO HOME MORTGAGE55.95WELLS FARGO HOME MORTGAGE55.95WELLS FARGO HOME MORTGAGE55.95WELLS FARGO HOME MORTGAGE64.24X-S HAIR, LTD403.46ZACCAGNINO, WILLIAM140.28	MERRIMAN SCHMIDT ARCHITECTS INC		
MERRIMAN SCHMIDT ARCHITECTS INC865.44MONACO NAIL SUPPLY42.61MUMFORD, BROCK62.48MV EPICENTRE II LLC606.50OCE FINANCIAL SERVICES INC (OFSI) ATTN: TAX DEPT100.72OCE FINANCIAL SERVICES INC (OFSI) ATTN: TAX DEPT116.52RISER, PAT177.72SAMS MART #36171.31TIETSORT INVESTMENTS LLLP III99.44TIETSORT INVESTMENTS LLLP III86.30TIETSORT INVESTMENTS LLLP III80.34TIETSORT INVESTMENTS LLLP III80.30TIETSORT INVESTMENTS LLLP III80.34TIETSORT INVESTMENTS LLLP III93.54TIETSORT INVESTMENTS LLLP III90.44TIETSORT INVESTMENTS LLLP III99.44TIETSORT INVESTMENTS LLLP III74.19TIETSORT INVESTMENTS LLLP III87.81TOAST OF DILWORTH26.03US BANCORP SERVICE PROVIDERS118.87WELLS FARGO HOME MORTGAGE55.95WELLS FARGO HOME MORTGAGE55.95WELLS FARGO HOME MORTGAGE55.95WELLS FARGO HOME MORTGAGE69.48WELLS FARGO HOME MORTGAGE64.24X-S HAIR, LTD	MERRIMAN SCHMIDT ARCHITECTS INC		
MONACO NAIL SUPPLY 42.61   MUMFORD, BROCK 62.48   MV EPICENTRE II LLC 606.50   OCE FINANCIAL SERVICES INC (OFSI) ATTN: TAX DEPT 100.72   OCE FINANCIAL SERVICES INC (OFSI) ATTN: TAX DEPT 116.52   RISER, PAT 17.72   SAMS MART #36 171.31   TIETSORT INVESTMENTS LLLP III 99.44   TIETSORT INVESTMENTS LLLP III 86.30   TIETSORT INVESTMENTS LLLP III 113.05   TIETSORT INVESTMENTS LLLP III 89.34   TIETSORT INVESTMENTS LLLP III 89.34   TIETSORT INVESTMENTS LLLP III 100.96   TIETSORT INVESTMENTS LLLP III 93.51   TIETSORT INVESTMENTS LLLP III 93.51   TIETSORT INVESTMENTS LLLP III 93.51   TIETSORT INVESTMENTS LLLP III 74.19   TIE	MERRIMAN SCHMIDT ARCHITECTS INC		
MUMFORD, BROCK62.48MV EPICENTRE II LLC606.50OCE FINANCIAL SERVICES INC (OFSI) ATTN: TAX DEPT100.72OCE FINANCIAL SERVICES INC (OFSI) ATTN: TAX DEPT116.52RISER, PAT17.72SAMS MART #36171.31TIETSORT INVESTMENTS LLLP III99.44TIETSORT INVESTMENTS LLLP III86.30TIETSORT INVESTMENTS LLLP III86.30TIETSORT INVESTMENTS LLLP III80.34TIETSORT INVESTMENTS LLLP III89.34TIETSORT INVESTMENTS LLLP III80.34TIETSORT INVESTMENTS LLLP III93.51TIETSORT INVESTMENTS LLLP III93.51TIETSORT INVESTMENTS LLLP III93.51TIETSORT INVESTMENTS LLLP III93.54TIETSORT INVESTMENTS LLLP III93.54TIETSORT INVESTMENTS LLLP III74.19TIETSORT INVESTMENTS LLLP III74.19TIETSORT INVESTMENTS LLLP III99.44TIETSORT INVESTMENTS LLLP III74.19TIETSORT INVESTMENTS LLLP III74.59TIETSORT INVESTMENTS LLLP III74.19TIETSORT INVESTMENTS LLLP III74.19TIETSORT INVESTMENTS LLLP III74.19TIETSORT INVESTMENTS LLLP III87.81TOAST OF DILWORTH26.03US BANCORP SERVICE PROVIDERS118.87WELLS FARGO HOME MORTGAGE55.95WELLS FARGO HOME MORTGAGE55.95WELLS FARGO HOME MORTGAGE69.48WELLS FARGO HOME MORTGAGE64.24X-S HAIR, LTD403.46ZACCAGNINO, WILLIAM140.28	MONACO NAIL SUPPLY		
MV EPICENTRE II LLC606.50OCE FINANCIAL SERVICES INC (OFSI) ATTN: TAX DEPT100.72OCE FINANCIAL SERVICES INC (OFSI) ATTN: TAX DEPT116.52RISER, PAT17.72SAMS MART #36171.31TIETSORT INVESTMENTS LLLP III99.44TIETSORT INVESTMENTS LLLP III86.30TIETSORT INVESTMENTS LLLP III113.05TIETSORT INVESTMENTS LLLP III86.30TIETSORT INVESTMENTS LLLP III89.34TIETSORT INVESTMENTS LLLP III89.34TIETSORT INVESTMENTS LLLP III93.51TIETSORT INVESTMENTS LLLP III93.51TIETSORT INVESTMENTS LLLP III93.51TIETSORT INVESTMENTS LLLP III93.54TIETSORT INVESTMENTS LLLP III74.19TIETSORT INVESTMENTS LLLP III74.19TIETSORT INVESTMENTS LLLP III74.19TIETSORT INVESTMENTS LLLP III74.19TIETSORT INVESTMENTS LLLP III99.44TIETSORT INVESTMENTS LLLP III74.19TIETSORT INVESTMENTS LLLP III99.44TIETSORT INVESTMENTS LLLP III74.19TIETSORT INVESTMENTS LLLP III74.19TIETSORT INVESTMENTS LLLP III87.81TOAST OF DILWORTH26.03US BANCORP SERVICE PROVIDERS118.87WELLS FARGO HOME MORTGAGE55.95WELLS FARGO HOME MORTGAGE55.95WELLS FARGO HOME MORTGAGE69.48WELLS FARGO HOME MORTGAGE69.48WELLS FARGO HOME MORTGAGE64.24X-S HAIR, LTD403.46ZACCAGNINO, WILLIAM140.28	MUMFORD, BROCK		
OCE FINANCIAL SERVICES INC (OFSI) ATTN: TAX DEPT 100.72   OCE FINANCIAL SERVICES INC (OFSI) ATTN: TAX DEPT 116.52   RISER, PAT 17.72   SAMS MART #36 171.31   TIETSORT INVESTMENTS LLLP III 99.44   TIETSORT INVESTMENTS LLLP III 99.44   TIETSORT INVESTMENTS LLLP III 86.30   TIETSORT INVESTMENTS LLLP III 113.05   TIETSORT INVESTMENTS LLLP III 86.30   TIETSORT INVESTMENTS LLLP III 100.96   TIETSORT INVESTMENTS LLLP III 89.34   TIETSORT INVESTMENTS LLLP III 93.51   TIETSORT INVESTMENTS LLLP III 93.51   TIETSORT INVESTMENTS LLLP III 93.51   TIETSORT INVESTMENTS LLLP III 94.44   TIETSORT INVESTMENTS LLLP III 74.19   TIETSORT INVESTMENTS LLLP III 76.33.45 </td <td>MV EPICENTRE II LLC</td> <td></td> <td></td>	MV EPICENTRE II LLC		
OCE FINANCIAL SERVICES INC (OFSI) ATTN: TAX DEPT116.52RISER, PAT17.72SAMS MART #36171.31TIETSORT INVESTMENTS LLLP III99.44TIETSORT INVESTMENTS LLLP III86.30TIETSORT INVESTMENTS LLLP III113.05TIETSORT INVESTMENTS LLLP III86.30TIETSORT INVESTMENTS LLLP III89.34TIETSORT INVESTMENTS LLLP III89.34TIETSORT INVESTMENTS LLLP III100.96TIETSORT INVESTMENTS LLLP III93.51TIETSORT INVESTMENTS LLLP III93.51TIETSORT INVESTMENTS LLLP III86.30TIETSORT INVESTMENTS LLLP III74.19TIETSORT INVESTMENTS LLLP III74.19TIETSORT INVESTMENTS LLLP III74.19TIETSORT INVESTMENTS LLLP III99.44TIETSORT INVESTMENTS LLLP III91.44TOAST OF DILWORTH26.03US BANCORP SERVICE PROVIDERS118.87WELLS FARGO HOME MORTGAGE55.95WELLS FARGO HOME MORTGAGE55.95WELLS FARGO HOME MORTGAGE55.95WELLS FARGO HOME MORTGAGE69.48WELLS FARGO HOME MORTGAGE64.24X-S HAIR, LTD403.46ZACCAGNINO, WILLIAM140.28	OCE FINANCIAL SERVICES INC (OFSI) ATTN: TAX DEPT		
RISER, PAT17.72SAMS MART #36171.31TIETSORT INVESTMENTS LLLP III99.44TIETSORT INVESTMENTS LLLP III86.30TIETSORT INVESTMENTS LLLP III113.05TIETSORT INVESTMENTS LLLP III80.34TIETSORT INVESTMENTS LLLP III80.34TIETSORT INVESTMENTS LLLP III100.96TIETSORT INVESTMENTS LLLP III93.51TIETSORT INVESTMENTS LLLP III93.51TIETSORT INVESTMENTS LLLP III85.29TIETSORT INVESTMENTS LLLP III36.34TIETSORT INVESTMENTS LLLP III74.19TIETSORT INVESTMENTS LLLP III74.19TIETSORT INVESTMENTS LLLP III74.19TIETSORT INVESTMENTS LLLP III74.19TIETSORT INVESTMENTS LLLP III99.44TIETSORT INVESTMENTS LLLP III87.81TOAST OF DILWORTH26.03US BANCORP SERVICE PROVIDERS118.87WELLS FARGO HOME MORTGAGE55.95WELLS FARGO HOME MORTGAGE55.95WELLS FARGO HOME MORTGAGE69.48WELLS FARGO HOME MORTGAGE69.48WELLS FARGO HOME MORTGAGE64.24X-S HAIR, LTD403.46ZACCAGNINO, WILLIAM140.28			
SAMS MART #36171.31TIETSORT INVESTMENTS LLLP III99.44TIETSORT INVESTMENTS LLLP III86.30TIETSORT INVESTMENTS LLLP III113.05TIETSORT INVESTMENTS LLLP III80.34TIETSORT INVESTMENTS LLLP III89.34TIETSORT INVESTMENTS LLLP III100.96TIETSORT INVESTMENTS LLLP III93.51TIETSORT INVESTMENTS LLLP III93.51TIETSORT INVESTMENTS LLLP III85.29TIETSORT INVESTMENTS LLLP III36.34TIETSORT INVESTMENTS LLLP III74.19TIETSORT INVESTMENTS LLLP III74.51TIETSORT INVESTMENTS LLLP III87.81TOAST OF DILWORTH26.03US BANCORP SERVICE PROVIDERS133.45US BANCORP SERVICE PROVIDERS133.45WELLS FARGO HOME MORTGAGE55.95WELLS FARGO HOME MORTGAGE55.95WELLS FARGO HOME MORTGAGE64.24X-S HAIR, LTD403.46ZACCAGNINO, WILLIAM140.28	RISER, PAT		
TIETSORT INVESTMENTS LLLP III99.44TIETSORT INVESTMENTS LLLP III86.30TIETSORT INVESTMENTS LLLP III113.05TIETSORT INVESTMENTS LLLP III86.30TIETSORT INVESTMENTS LLLP III89.34TIETSORT INVESTMENTS LLLP III100.96TIETSORT INVESTMENTS LLLP III93.51TIETSORT INVESTMENTS LLLP III93.51TIETSORT INVESTMENTS LLLP III85.29TIETSORT INVESTMENTS LLLP III36.34TIETSORT INVESTMENTS LLLP III74.19TIETSORT INVESTMENTS LLLP III99.44TIETSORT INVESTMENTS LLLP III87.81TOAST OF DILWORTH26.03US BANCORP SERVICE PROVIDERS133.45US BANCORP SERVICE PROVIDERS118.87WELLS FARGO HOME MORTGAGE55.95WELLS FARGO HOME MORTGAGE55.95WELLS FARGO HOME MORTGAGE64.24X-S HAIR, LTD403.46ZACCAGNINO, WILLIAM140.28	SAMS MART #36		
TIETSORT INVESTMENTS LLLP III86.30TIETSORT INVESTMENTS LLLP III113.05TIETSORT INVESTMENTS LLLP III86.30TIETSORT INVESTMENTS LLLP III89.34TIETSORT INVESTMENTS LLLP III100.96TIETSORT INVESTMENTS LLLP III93.51TIETSORT INVESTMENTS LLLP III93.51TIETSORT INVESTMENTS LLLP III85.29TIETSORT INVESTMENTS LLLP III36.34TIETSORT INVESTMENTS LLLP III74.19TIETSORT INVESTMENTS LLLP III74.19TIETSORT INVESTMENTS LLLP III74.19TIETSORT INVESTMENTS LLLP III60.06TIETSORT INVESTMENTS LLLP III99.44TIETSORT INVESTMENTS LLLP III87.81TOAST OF DILWORTH26.03US BANCORP SERVICE PROVIDERS133.45US BANCORP SERVICE PROVIDERS118.87WELLS FARGO HOME MORTGAGE55.95WELLS FARGO HOME MORTGAGE55.95WELLS FARGO HOME MORTGAGE69.48WELLS FARGO HOME MORTGAGE69.48WELLS FARGO HOME MORTGAGE64.24X-S HAIR, LTD403.46ZACCAGNINO, WILLIAM140.28	TIETSORT INVESTMENTS LLLP III		
TIETSORT INVESTMENTS LLLP III113.05TIETSORT INVESTMENTS LLLP III86.30TIETSORT INVESTMENTS LLLP III89.34TIETSORT INVESTMENTS LLLP III100.96TIETSORT INVESTMENTS LLLP III93.51TIETSORT INVESTMENTS LLLP III93.51TIETSORT INVESTMENTS LLLP III85.29TIETSORT INVESTMENTS LLLP III36.34TIETSORT INVESTMENTS LLLP III74.19TIETSORT INVESTMENTS LLLP III74.19TIETSORT INVESTMENTS LLLP III74.19TIETSORT INVESTMENTS LLLP III99.44TIETSORT INVESTMENTS LLLP III87.81TOAST OF DILWORTH26.03US BANCORP SERVICE PROVIDERS133.45US BANCORP SERVICE PROVIDERS118.87WELLS FARGO HOME MORTGAGE55.95WELLS FARGO HOME MORTGAGE55.95WELLS FARGO HOME MORTGAGE69.48WELLS FARGO HOME MORTGAGE64.24X-S HAIR, LTD403.46ZACCAGNINO, WILLIAM140.28	TIETSORT INVESTMENTS LLLP III		
TIETSORT INVESTMENTSLLLP III86.30TIETSORT INVESTMENTSLLLP III100.96TIETSORT INVESTMENTSLLLP III93.51TIETSORT INVESTMENTSLLLP III93.51TIETSORT INVESTMENTSLLLP III85.29TIETSORT INVESTMENTSLLLP III36.34TIETSORT INVESTMENTSLLLP III74.19TIETSORT INVESTMENTSLLLP III74.19TIETSORT INVESTMENTSLLLP III74.19TIETSORT INVESTMENTSLLLP III99.44TIETSORT INVESTMENTSLLLP III99.44TIETSORT INVESTMENTSLLLP III99.44TIETSORT INVESTMENTSLLLP III87.81TOAST OF DILWORTH26.03US BANCORP SERVICE PROVIDERS133.45US BANCORP SERVICE PROVIDERS118.87WELLS FARGO HOME MORTGAGE55.95WELLS FARGO HOME MORTGAGE55.95WELLS FARGO HOME MORTGAGE69.48WELLS FARGO HOME MORTGAGE64.24X-S HAIR, LTD403.46ZACCAGNINO, WILLIAM140.28	TIETSORT INVESTMENTS LLLP III		
TIETSORT INVESTMENTS LLLP III89.34TIETSORT INVESTMENTS LLLP III100.96TIETSORT INVESTMENTS LLLP III93.51TIETSORT INVESTMENTS LLLP III93.63TIETSORT INVESTMENTS LLLP III36.34TIETSORT INVESTMENTS LLLP III74.19TIETSORT INVESTMENTS LLLP III74.19TIETSORT INVESTMENTS LLLP III74.19TIETSORT INVESTMENTS LLLP III60.06TIETSORT INVESTMENTS LLLP III99.44TIETSORT INVESTMENTS LLLP III99.44TIETSORT INVESTMENTS LLLP III87.81TOAST OF DILWORTH26.03US BANCORP SERVICE PROVIDERS133.45US BANCORP SERVICE PROVIDERS133.45WELLS FARGO HOME MORTGAGE55.95WELLS FARGO HOME MORTGAGE69.48WELLS FARGO HOME MORTGAGE69.48WELLS FARGO HOME MORTGAGE69.48WELLS FARGO HOME MORTGAGE64.24X-S HAIR, LTD403.46ZACCAGNINO, WILLIAM140.28	TIETSORT INVESTMENTS LLLP III		
TIETSORT INVESTMENTS LLLP III100.96TIETSORT INVESTMENTS LLLP III93.51TIETSORT INVESTMENTS LLLP III85.29TIETSORT INVESTMENTS LLLP III36.34TIETSORT INVESTMENTS LLLP III74.19TIETSORT INVESTMENTS LLLP III74.19TIETSORT INVESTMENTS LLLP III74.19TIETSORT INVESTMENTS LLLP III60.06TIETSORT INVESTMENTS LLLP III99.44TIETSORT INVESTMENTS LLLP III87.81TOAST OF DILWORTH26.03US BANCORP SERVICE PROVIDERS133.45US BANCORP SERVICE PROVIDERS118.87WELLS FARGO HOME MORTGAGE55.95WELLS FARGO HOME MORTGAGE69.48WELLS FARGO HOME MORTGAGE69.48WELLS FARGO HOME MORTGAGE64.24X-S HAIR, LTD403.46ZACCAGNINO, WILLIAM140.28	TIETSORT INVESTMENTS LLLP III		
TIETSORT INVESTMENTS LLLP III93.51TIETSORT INVESTMENTS LLLP III85.29TIETSORT INVESTMENTS LLLP III36.34TIETSORT INVESTMENTS LLLP III74.19TIETSORT INVESTMENTS LLLP III74.19TIETSORT INVESTMENTS LLLP III60.06TIETSORT INVESTMENTS LLLP III99.44TIETSORT INVESTMENTS LLLP III87.81TOAST OF DILWORTH26.03US BANCORP SERVICE PROVIDERS133.45US BANCORP SERVICE PROVIDERS118.87WELLS FARGO HOME MORTGAGE55.95WELLS FARGO HOME MORTGAGE55.95WELLS FARGO HOME MORTGAGE69.48WELLS FARGO HOME MORTGAGE64.24X.S HAIR, LTD403.46ZACCAGNINO, WILLIAM140.28	TIETSORT INVESTMENTS LLLP III		
TIETSORT INVESTMENTS LLLP III85.29TIETSORT INVESTMENTS LLLP III36.34TIETSORT INVESTMENTS LLLP III74.19TIETSORT INVESTMENTS LLLP III74.19TIETSORT INVESTMENTS LLLP III60.06TIETSORT INVESTMENTS LLLP III99.44TIETSORT INVESTMENTS LLLP III87.81TOAST OF DILWORTH26.03US BANCORP SERVICE PROVIDERS133.45US BANCORP SERVICE PROVIDERS118.87WELLS FARGO HOME MORTGAGE55.95WELLS FARGO HOME MORTGAGE55.95WELLS FARGO HOME MORTGAGE69.48WELLS FARGO HOME MORTGAGE64.24X.S HAIR, LTD403.46ZACCAGNINO, WILLIAM140.28	TIETSORT INVESTMENTS LLLP III		
TIETSORT INVESTMENTS LLLP III36.34TIETSORT INVESTMENTS LLLP III74.19TIETSORT INVESTMENTS LLLP III74.19TIETSORT INVESTMENTS LLLP III60.06TIETSORT INVESTMENTS LLLP III99.44TIETSORT INVESTMENTS,LLP III87.81TOAST OF DILWORTH26.03US BANCORP SERVICE PROVIDERS133.45US BANCORP SERVICE PROVIDERS118.87WELLS FARGO HOME MORTGAGE55.95WELLS FARGO HOME MORTGAGE55.95WELLS FARGO HOME MORTGAGE69.48WELLS FARGO HOME MORTGAGE64.24X-S HAIR, LTD403.46ZACCAGNINO, WILLIAM140.28	TIETSORT INVESTMENTS LLLP III		
TIETSORT INVESTMENTS LLLP III74.19TIETSORT INVESTMENTS LLLP III74.19TIETSORT INVESTMENTS LLLP III60.06TIETSORT INVESTMENTS LLLP III99.44TIETSORT INVESTMENTS,LLP III87.81TOAST OF DILWORTH26.03US BANCORP SERVICE PROVIDERS133.45US BANCORP SERVICE PROVIDERS118.87WELLS FARGO HOME MORTGAGE55.95WELLS FARGO HOME MORTGAGE55.95WELLS FARGO HOME MORTGAGE69.48WELLS FARGO HOME MORTGAGE64.24X-S HAIR, LTD403.46ZACCAGNINO, WILLIAM140.28	TIETSORT INVESTMENTS LLLP III		
TIETSORT INVESTMENTS LLLP III74.19TIETSORT INVESTMENTS LLLP III60.06TIETSORT INVESTMENTS LLLP III99.44TIETSORT INVESTMENTS,LLP III87.81TOAST OF DILWORTH26.03US BANCORP SERVICE PROVIDERS133.45US BANCORP SERVICE PROVIDERS118.87WELLS FARGO HOME MORTGAGE55.95WELLS FARGO HOME MORTGAGE55.95WELLS FARGO HOME MORTGAGE69.48WELLS FARGO HOME MORTGAGE64.24X-S HAIR, LTD403.46ZACCAGNINO, WILLIAM140.28	TIETSORT INVESTMENTS LLLP III		
TIETSORT INVESTMENTS LLLP III60.06TIETSORT INVESTMENTS LLLP III99.44TIETSORT INVESTMENTS,LLP III87.81TOAST OF DILWORTH26.03US BANCORP SERVICE PROVIDERS133.45US BANCORP SERVICE PROVIDERS118.87WELLS FARGO HOME MORTGAGE55.95WELLS FARGO HOME MORTGAGE55.95WELLS FARGO HOME MORTGAGE55.95WELLS FARGO HOME MORTGAGE69.48WELLS FARGO HOME MORTGAGE64.24X-S HAIR, LTD403.46ZACCAGNINO, WILLIAM140.28	TIETSORT INVESTMENTS LLLP III		
TIETSORT INVESTMENTS LLLP III99.44TIETSORT INVESTMENTS,LLP III87.81TOAST OF DILWORTH26.03US BANCORP SERVICE PROVIDERS133.45US BANCORP SERVICE PROVIDERS118.87WELLS FARGO HOME MORTGAGE55.95WELLS FARGO HOME MORTGAGE55.95WELLS FARGO HOME MORTGAGE55.95WELLS FARGO HOME MORTGAGE69.48WELLS FARGO HOME MORTGAGE64.24X-S HAIR, LTD403.46ZACCAGNINO, WILLIAM140.28	TIETSORT INVESTMENTS LLLP III		
TIETSORT INVESTMENTS,LLP III87.81TOAST OF DILWORTH26.03US BANCORP SERVICE PROVIDERS133.45US BANCORP SERVICE PROVIDERS118.87WELLS FARGO HOME MORTGAGE55.95WELLS FARGO HOME MORTGAGE55.95WELLS FARGO HOME MORTGAGE55.95WELLS FARGO HOME MORTGAGE69.48WELLS FARGO HOME MORTGAGE64.24X-S HAIR, LTD403.46ZACCAGNINO, WILLIAM140.28	TIETSORT INVESTMENTS LLLP III		
TOAST OF DILWORTH26.03US BANCORP SERVICE PROVIDERS133.45US BANCORP SERVICE PROVIDERS118.87WELLS FARGO HOME MORTGAGE55.95WELLS FARGO HOME MORTGAGE55.95WELLS FARGO HOME MORTGAGE55.95WELLS FARGO HOME MORTGAGE69.48WELLS FARGO HOME MORTGAGE64.24X-S HAIR, LTD403.46ZACCAGNINO, WILLIAM140.28	TIETSORT INVESTMENTS,LLP III		
US BANCORP SERVICE PROVIDERS133.45US BANCORP SERVICE PROVIDERS118.87WELLS FARGO HOME MORTGAGE55.95WELLS FARGO HOME MORTGAGE55.95WELLS FARGO HOME MORTGAGE69.48WELLS FARGO HOME MORTGAGE64.24X-S HAIR, LTD403.46ZACCAGNINO, WILLIAM140.28	TOAST OF DILWORTH		
US BANCORP SERVICE PROVIDERS118.87WELLS FARGO HOME MORTGAGE55.95WELLS FARGO HOME MORTGAGE55.95WELLS FARGO HOME MORTGAGE55.95WELLS FARGO HOME MORTGAGE69.48WELLS FARGO HOME MORTGAGE64.24X-S HAIR, LTD403.46ZACCAGNINO, WILLIAM140.28	US BANCORP SERVICE PROVIDERS		
WELLS FARGO HOME MORTGAGE55.95WELLS FARGO HOME MORTGAGE55.95WELLS FARGO HOME MORTGAGE55.95WELLS FARGO HOME MORTGAGE69.48WELLS FARGO HOME MORTGAGE64.24X-S HAIR, LTD403.46ZACCAGNINO, WILLIAM140.28	US BANCORP SERVICE PROVIDERS		
WELLS FARGO HOME MORTGAGE55.95WELLS FARGO HOME MORTGAGE55.95WELLS FARGO HOME MORTGAGE69.48WELLS FARGO HOME MORTGAGE64.24X-S HAIR, LTD403.46ZACCAGNINO, WILLIAM140.28	WELLS FARGO HOME MORTGAGE		
WELLS FARGO HOME MORTGAGE55.95WELLS FARGO HOME MORTGAGE69.48WELLS FARGO HOME MORTGAGE64.24X-S HAIR, LTD403.46ZACCAGNINO, WILLIAM140.28	WELLS FARGO HOME MORTGAGE		
WELLS FARGO HOME MORTGAGE69.48WELLS FARGO HOME MORTGAGE64.24X-S HAIR, LTD403.46ZACCAGNINO, WILLIAM140.28	WELLS FARGO HOME MORTGAGE		
WELLS FARGO HOME MORTGAGE64.24X-S HAIR, LTD403.46ZACCAGNINO, WILLIAM140.28	WELLS FARGO HOME MORTGAGE		
X-S HAIR, LTD 403.46 ZACCAGNINO, WILLIAM 140.28	WELLS FARGO HOME MORTGAGE		
ZACCAGNINO, WILLIAM 40.28	X-S HAIR, LTD		

# A RESOLUTION AUTHORIZING THE REFUND OF CERTAIN BUSINESS PRIVILEGE LICENSES

Reference is made to the schedule of "Business Privilege License Refunds Requested" attached to the Docket for consideration of the City Council. On the basis of that schedule, which is incorporated herein, the following facts are found:

- 1. The City-County Tax Collector has collected certain taxes from the taxpayers set out on the list attached to the Docket.
- 2. The City-County Tax Collector has certified that those taxpayers have made proper demand in writing for refund of the amounts set out on the schedule within the required time limits.
- 3. The amounts listed on the schedule were collected through either a clerical or assessor error.

NOW, THEREFORE, BE RESOLVED by the City Council of the City of Charlotte, North Carolina, in regular session assembled this 24th day of June 2013 that those taxpayers listed on the schedule of "Business Privilege License Refunds Requested" be refunded in the amounts therein set up and that the schedule and this resolution be spread upon the minutes of this meeting.

# **CERTIFICATION**

I, Stephanie C. Kelly, City Clerk of the City of Charlotte, North Carolina, DO HEREBY CERTIFY that the foregoing is a true and exact copy of a Resolution adopted by the City Council of the City of Charlotte, North Carolina, in regular session convened on the 24th day of June, 2013, the reference having been made in Minute Book 134, and recorded in full in Resolution Book 44, Page(s) 537-538.



# Business Privilege License Tax Refund Request

BUSINESS NAME	AMT DUE	
Prequalified Ready Employees for Power	\$	341.33
Building EnergetiCx, PLLC	\$	180.00

\$ 521.33

WHEREAS, the City Council of the City of Charlotte finds as a fact that it is necessary to acquire certain property as indicated below for the **BLUE LINE EXTENSION PROJECT**; and

WHEREAS, the City either in good faith has undertaken to negotiate for the purchase of this property but has been unable to reach an agreement with the owners for the purchase price or, after reasonable diligence, has been unable to negotiate a purchase price;

NOW, THEREFORE, BE IT RESOLVED by the City Council of The City of Charlotte that condemnation proceedings are hereby authorized to be instituted against the property indicated below, under the authority and procedures of the laws of the State of North Carolina:

#### PROPERTY DESCRIPTION:

Amount necessary for the BLUE LINE EXTENSION PROJECT and estimated to be 1,344 square feet (.031 acre) of fee-simple area; 6,727 square feet (.154 acre) of storm drainage easement, and 404 square feet (.009 acre) of temporary construction easement and any additional property or interest as the City may determine to complete the Project, as it relates to Tax Parcel No.: 080-021-21, said property currently owned by SEVENTH STREET INVESTORS, LLC, or the owners' successor-in-interest.

#### ESTIMATED JUST COMPENSATION:

Such estimated just compensation as may be determined based upon the takings required by the final construction plans.

IT IS FURTHER RESOLVED that the estimated just compensation for the property is hereby authorized to be deposited in the Office of the Clerk of Superior Court, Mecklenburg County, North Carolina, together with the filing of the Complaint and Declaration of Taking.

# **CERTIFICATION**

I, Stephanie C. Kelly, City Clerk of the City of Charlotte, North Carolina, DO HEREBY CERTIFY that the foregoing is a true and exact copy of a Resolution adopted by the City Council of the City of Charlotte, North Carolina, in regular session convened on the 24th day of June, 2013, the reference having been made in Minute Book 134, and recorded in full in Resolution Book 44, Page(s) 539.



WHEREAS, the City Council of the City of Charlotte finds as a fact that it is necessary to acquire certain property as indicated below for the **BLUE LINE EXTENSION PROJECT**; and

WHEREAS, the City either in good faith has undertaken to negotiate for the purchase of this property but has been unable to reach an agreement with the owners for the purchase price or, after reasonable diligence, has been unable to negotiate a purchase price;

NOW, THEREFORE, BE IT RESOLVED by the City Council of The City of Charlotte that condemnation proceedings are hereby authorized to be instituted against the property indicated below, under the authority and procedures of the laws of the State of North Carolina:

#### PROPERTY DESCRIPTION:

Amount necessary for the BLUE LINE EXTENSION PROJECT and estimated to be 4,761 square feet (.109 acre) of fee-simple area and 7,848 square feet (.18 acre) of storm drainage easement and any additional property or interest as the City may determine to complete the Project, as it relates to Tax Parcel Nos.: 080-042-02 and 080-042-07, said property currently owned by NINTH STREET INVESTORS, LLC, or the owners' successor-in-interest.


#### ESTIMATED JUST COMPENSATION:

Such estimated just compensation as may be determined based upon the takings required by the final construction plans.

IT IS FURTHER RESOLVED that the estimated just compensation for the property is hereby authorized to be deposited in the Office of the Clerk of Superior Court, Mecklenburg County, North Carolina, together with the filing of the Complaint and Declaration of Taking.

# **CERTIFICATION**

I, Stephanie C. Kelly, City Clerk of the City of Charlotte, North Carolina, DO HEREBY CERTIFY that the foregoing is a true and exact copy of a Resolution adopted by the City Council of the City of Charlotte, North Carolina, in regular session convened on the 24th day of June, 2013, the reference having been made in Minute Book 134, and recorded in full in Resolution Book 44, Page(s) 540.



Stephanie C. Kelly, MMC NOCMC City Clerk

WHEREAS, the City Council of the City of Charlotte finds as a fact that it is necessary to acquire certain property as indicated below for the **BLUE LINE EXTENSION PROJECT**; and

WHEREAS, the City either in good faith has undertaken to negotiate for the purchase of this property but has been unable to reach an agreement with the owners for the purchase price or, after reasonable diligence, has been unable to negotiate a purchase price;

NOW, THEREFORE, BE IT RESOLVED by the City Council of The City of Charlotte that condemnation proceedings are hereby authorized to be instituted against the property indicated below, under the authority and procedures of the laws of the State of North Carolina:

#### PROPERTY DESCRIPTION:

Amount necessary for the BLUE LINE EXTENSION PROJECT and estimated to be 4,492 square feet (.108 acre) of temporary construction easement and 10,935 square feet (.251 acre) of temporary utility easement and any additional property or interest as the City may determine to complete the Project, as it relates to Tax Parcel No.: 080-041-05, said property currently owned by NINTH STREET INVESTORS, LLC; WELLS FARGO BANK, NATIONAL ASSOCIATION, Beneficiary, or the owners' successor-in-interest.

#### ESTIMATED JUST COMPENSATION:

Such estimated just compensation as may be determined based upon the takings required by the final construction plans.

IT IS FURTHER RESOLVED that the estimated just compensation for the property is hereby authorized to be deposited in the Office of the Clerk of Superior Court, Mecklenburg County, North Carolina, together with the filing of the Complaint and Declaration of Taking.

# **CERTIFICATION**

I, Stephanie C. Kelly, City Clerk of the City of Charlotte, North Carolina, DO HEREBY CERTIFY that the foregoing is a true and exact copy of a Resolution adopted by the City Council of the City of Charlotte, North Carolina, in regular session convened on the 24th day of June, 2013, the reference having been made in Minute Book 134, and recorded in full in Resolution Book 44, Page(s) 541.



Stephanie C. Kelly, MMC NCCMC, City Clerk

WHEREAS, the City Council of the City of Charlotte finds as a fact that it is necessary to acquire certain property as indicated below for the **BLUE LINE EXTENSION PROJECT**; and

WHEREAS, the City either in good faith has undertaken to negotiate for the purchase of this property but has been unable to reach an agreement with the owners for the purchase price or, after reasonable diligence, has been unable to negotiate a purchase price;

NOW, THEREFORE, BE IT RESOLVED by the City Council of The City of Charlotte that condemnation proceedings are hereby authorized to be instituted against the property indicated below, under the authority and procedures of the laws of the State of North Carolina:

#### PROPERTY DESCRIPTION:

Amount necessary for the BLUE LINE EXTENSION PROJECT and estimated to be 289 square feet (.007 acre) of storm drainage easement and 5 square feet of temporary construction easement and any additional property or interest as the City may determine to complete the Project, as it relates to Tax Parcel No.: 049-011-11, said property currently owned by WAYNE A. CLINE, TRUSTEE OF THE EMILY R. CLINE REVOCABLE TRUST AGREEMENT DATED NOVEMBER 14, 2000; MECKLENBURG COUNTY TAX COLLECTOR, or the owners' successor-in-interest.

#### ESTIMATED JUST COMPENSATION:

Such estimated just compensation as may be determined based upon the takings required by the final construction plans.

IT IS FURTHER RESOLVED that the estimated just compensation for the property is hereby authorized to be deposited in the Office of the Clerk of Superior Court, Mecklenburg County, North Carolina, together with the filing of the Complaint and Declaration of Taking.

# **CERTIFICATION**

I, Stephanie C. Kelly, City Clerk of the City of Charlotte, North Carolina, DO HEREBY CERTIFY that the foregoing is a true and exact copy of a Resolution adopted by the City Council of the City of Charlotte, North Carolina, in regular session convened on the 24th day of June, 2013, the reference having been made in Minute Book 134, and recorded in full in Resolution Book 44, Page(s) 542.

lephanie C. Kelly, MMC NCCMC City Clerk



WHEREAS, the City Council of the City of Charlotte finds as a fact that it is necessary to acquire certain property as indicated below for the BLUE LINE EXTENSION PROJECT; and

WHEREAS, the City either in good faith has undertaken to negotiate for the purchase of this property but has been unable to reach an agreement with the owners for the purchase price or, after reasonable diligence, has been unable to negotiate a purchase price;

NOW, THEREFORE, BE IT RESOLVED by the City Council of The City of Charlotte that condemnation proceedings are hereby authorized to be instituted against the property indicated below, under the authority and procedures of the laws of the State of North Carolina:

#### PROPERTY DESCRIPTION:

Amount necessary for the BLUE LINE EXTENSION PROJECT and estimated to be 12,253 square feet (.281 acre) of fee-simple area; 2,523 square feet (.058 acre) of temporary construction easement, and 2,181 square feet (.05 acre) of utility easement and any additional property or interest as the City may determine to complete the Project, as it relates to Tax Parcel No.: 089-201-06, said property currently owned by PETER J. COUCHELL; DIANNA FAYE P. COUCHELL (a/k/a "Faye P. Couchell"); NORTH 29 MOBILE HOME SALES, INC., Lessee, or the owners' successor-in-interest.

#### ESTIMATED JUST COMPENSATION:

Such estimated just compensation as may be determined based upon the takings required by the final construction plans.

IT IS FURTHER RESOLVED that the estimated just compensation for the property is hereby authorized to be deposited in the Office of the Clerk of Superior Court, Mecklenburg County, North Carolina, together with the filing of the Complaint and Declaration of Taking.

# **CERTIFICATION**

I, Stephanie C. Kelly, City Clerk of the City of Charlotte, North Carolina, DO HEREBY CERTIFY that the foregoing is a true and exact copy of a Resolution adopted by the City Council of the City of Charlotte, North Carolina, in regular session convened on the 24th day of June, 2013, the reference having been made in Minute Book 134, and recorded in full in Resolution Book 44, Page(s) 543.



ephanie C. Kelly, MMC NCCMC Clerk

WHEREAS, the City Council of the City of Charlotte finds as a fact that it is necessary to acquire certain property as indicated below for the **BLUE LINE EXTENSION PROJECT**; and

WHEREAS, the City either in good faith has undertaken to negotiate for the purchase of this property but has been unable to reach an agreement with the owners for the purchase price or, after reasonable diligence, has been unable to negotiate a purchase price;

NOW, THEREFORE, BE IT RESOLVED by the City Council of The City of Charlotte that condemnation proceedings are hereby authorized to be instituted against the property indicated below, under the authority and procedures of the laws of the State of North Carolina:

#### PROPERTY DESCRIPTION:

Amount necessary for the BLUE LINE EXTENSION PROJECT and estimated to be 5,475 square feet (.126 acre) of fee-simple area; 2,060 square feet (.047 acre) of temporary construction easement, and 707 square feet (.016 acre) of utility easement and any additional property or interest as the City may determine to complete the Project, as it relates to Tax Parcel No.: 089-201-22, said property currently owned by HARVEY W. GOUCH and wife, LOUISE G. GOUCH; FIRST CHARTER BANK, Beneficiary; MECKLENBURG COUNTY TAX COLLECTOR, or the owners' successor-in-interest.

#### ESTIMATED JUST COMPENSATION:

Such estimated just compensation as may be determined based upon the takings required by the final construction plans.

IT IS FURTHER RESOLVED that the estimated just compensation for the property is hereby authorized to be deposited in the Office of the Clerk of Superior Court, Mecklenburg County, North Carolina, together with the filing of the Complaint and Declaration of Taking.

# **CERTIFICATION**

I, Stephanie C. Kelly, City Clerk of the City of Charlotte, North Carolina, DO HEREBY CERTIFY that the foregoing is a true and exact copy of a Resolution adopted by the City Council of the City of Charlotte, North Carolina, in regular session convened on the 24th day of June, 2013, the reference having been made in Minute Book 134, and recorded in full in Resolution Book 44, Page(s) 544.



Stephanie C. Kelly, MMC NCOMC

WHEREAS, the City Council of the City of Charlotte finds as a fact that it is necessary to acquire certain property as indicated below for the **BLUE LINE EXTENSION PROJECT**; and

WHEREAS, the City either in good faith has undertaken to negotiate for the purchase of this property but has been unable to reach an agreement with the owners for the purchase price or, after reasonable diligence, has been unable to negotiate a purchase price;

NOW, THEREFORE, BE IT RESOLVED by the City Council of The City of Charlotte that condemnation proceedings are hereby authorized to be instituted against the property indicated below, under the authority and procedures of the laws of the State of North Carolina:

#### PROPERTY DESCRIPTION:

Amount necessary for the BLUE LINE EXTENSION PROJECT and estimated to be 11,062 square feet (.254 acre) of fee-simple area; 5,750 square feet (.132 acre) of temporary construction easement; 1,602 square feet (.037 acre) of utility easement and any additional property or interest as the City may determine to complete the Project, as it relates to Tax Parcel No.: 089-201-25, said property currently owned by HARVEY W. GOUCH and wife, LOUISE G. GOUCH; FIRST CHARTER BANK, Beneficiary; MECKLENBURG COUNTY TAX COLLECTOR, or the owners' successor-in-interest.

#### ESTIMATED JUST COMPENSATION:

Such estimated just compensation as may be determined based upon the takings required by the final construction plans.

IT IS FURTHER RESOLVED that the estimated just compensation for the property is hereby authorized to be deposited in the Office of the Clerk of Superior Court, Mecklenburg County, North Carolina, together with the filing of the Complaint and Declaration of Taking.

# **CERTIFICATION**

I, Stephanie C. Kelly, City Clerk of the City of Charlotte, North Carolina, DO HEREBY CERTIFY that the foregoing is a true and exact copy of a Resolution adopted by the City Council of the City of Charlotte, North Carolina, in regular session convened on the 24th day of June, 2013, the reference having been made in Minute Book 134, and recorded in full in Resolution Book 44, Page(s) 545.



Stephanie C Kelly, MMC NO ity Clerk

WHEREAS, the City Council of the City of Charlotte finds as a fact that it is necessary to acquire certain property as indicated below for the **BLUE LINE EXTENSION PROJECT**; and

WHEREAS, the City either in good faith has undertaken to negotiate for the purchase of this property but has been unable to reach an agreement with the owners for the purchase price or, after reasonable diligence, has been unable to negotiate a purchase price;

NOW, THEREFORE, BE IT RESOLVED by the City Council of The City of Charlotte that condemnation proceedings are hereby authorized to be instituted against the property indicated below, under the authority and procedures of the laws of the State of North Carolina:

#### PROPERTY DESCRIPTION:

Amount necessary for the BLUE LINE EXTENSION PROJECT and estimated to be 4,262 square feet (.098 acre) of fee-simple area; 270 square feet (.006 acre) of temporary construction easement, and 96 square feet (.002 acre) of utility easement and any additional property or interest as the City may determine to complete the Project, as it relates to Tax Parcel No.: 049-021-07, said property currently owned by VANN MATTHEWS and spouse, if any; ANY AND ALL HEIRS OF CHARLES WESLEY McLEAN, SR.; RONALD C. HUNTE and MERYL HUNTE, OMEGA MANUFACTURING CORP., Lessee; or the owners' successor-in-interest.

#### ESTIMATED JUST COMPENSATION:

Such estimated just compensation as may be determined based upon the takings required by the final construction plans.

IT IS FURTHER RESOLVED that the estimated just compensation for the property is hereby authorized to be deposited in the Office of the Clerk of Superior Court, Mecklenburg County, North Carolina, together with the filing of the Complaint and Declaration of Taking.

# **CERTIFICATION**

I, Stephanie C. Kelly, City Clerk of the City of Charlotte, North Carolina, DO HEREBY CERTIFY that the foregoing is a true and exact copy of a Resolution adopted by the City Council of the City of Charlotte, North Carolina, in regular session convened on the 24th day of June, 2013, the reference having been made in Minute Book 134, and recorded in full in Resolution Book 44, Page(s) 546.



Kelly, MMC NCCMC. Stephanie C City Clerk

WHEREAS, the City Council of the City of Charlotte finds as a fact that it is necessary to acquire certain property as indicated below for the **BLUE LINE EXTENSION PROJECT**; and

WHEREAS, the City either in good faith has undertaken to negotiate for the purchase of this property but has been unable to reach an agreement with the owners for the purchase price or, after reasonable diligence, has been unable to negotiate a purchase price;

NOW, THEREFORE, BE IT RESOLVED by the City Council of The City of Charlotte that condemnation proceedings are hereby authorized to be instituted against the property indicated below, under the authority and procedures of the laws of the State of North Carolina:

#### PROPERTY DESCRIPTION:

Amount necessary for the BLUE LINE EXTENSION PROJECT and estimated to be 441 square feet (.01 acre) of fee-simple area and 4,107 square feet (.094 acre) of temporary construction easement and any additional property or interest as the City may determine to complete the Project, as it relates to Tax Parcel No.: 049-021-04, said property currently owned by PETER J. COUCHELL; DIANNA FAYE P. COUCHELL (a/k/a "Faye P. Couchell"), or the owners' successor-in-interest.

#### ESTIMATED JUST COMPENSATION:

Such estimated just compensation as may be determined based upon the takings required by the final construction plans.

IT IS FURTHER RESOLVED that the estimated just compensation for the property is hereby authorized to be deposited in the Office of the Clerk of Superior Court, Mecklenburg County, North Carolina, together with the filing of the Complaint and Declaration of Taking.

# **CERTIFICATION**

I, Stephanie C. Kelly, City Clerk of the City of Charlotte, North Carolina, DO HEREBY CERTIFY that the foregoing is a true and exact copy of a Resolution adopted by the City Council of the City of Charlotte, North Carolina, in regular session convened on the 24th day of June, 2013, the reference having been made in Minute Book 134, and recorded in full in Resolution Book 44, Page(s) 547.



ephanie C. Kelly, MMC NCCMC, Ory Clerk

WHEREAS, the City Council of the City of Charlotte finds as a fact that it is necessary to acquire certain property as indicated below for the BLUE LINE EXTENSION PROJECT; and

WHEREAS, the City either in good faith has undertaken to negotiate for the purchase of this property but has been unable to reach an agreement with the owners for the purchase price or, after reasonable diligence, has been unable to negotiate a purchase price;

NOW, THEREFORE, BE IT RESOLVED by the City Council of The City of Charlotte that condemnation proceedings are hereby authorized to be instituted against the property indicated below, under the authority and procedures of the laws of the State of North Carolina:

#### PROPERTY DESCRIPTION:

Amount necessary for the BLUE LINE EXTENSION PROJECT and estimated to be 28,812 square feet (.661 acre) of fee-simple area; 701 square feet (.016 acre) of storm drainage easement; 3,383 square feet (.078 acre) of sanitary sewer easement; 14,767 square feet (.339 acre) of temporary construction easement; 3,730 square feet (.086 acre) of utility easement; 3 square feet of storm drainage easement and utility easement, and 3,057 square feet (.07 acre) of miscellaneous easement and any additional property or interest as the City may determine to complete the Project, as it relates to Tax Parcel Nos.: 089-231-01 and 089-231-15, said property currently owned by ALI DARWICH and wife, PEGGY DARWICH; ENCORE PARTNERS, LLC, Beneficiary; BANK OF NORTH CAROLINA, Beneficiary, METRO CITY BANK, Beneficiary, A. L. R. ARCHITECTURE, PC, Possible Judgment Creditor, or the owners' successor-in-interest.


#### ESTIMATED JUST COMPENSATION:

Such estimated just compensation as may be determined based upon the takings required by the final construction plans.

IT IS FURTHER RESOLVED that the estimated just compensation for the property is hereby authorized to be deposited in the Office of the Clerk of Superior Court, Mecklenburg County, North Carolina, together with the filing of the Complaint and Declaration of Taking.

#### **CERTIFICATION**

I, Stephanie C. Kelly, City Clerk of the City of Charlotte, North Carolina, DO HEREBY CERTIFY that the foregoing is a true and exact copy of a Resolution adopted by the City Council of the City of Charlotte, North Carolina, in regular session convened on the 24th day of June, 2013, the reference having been made in Minute Book 134, and recorded in full in Resolution Book 44, Page(s) 548.



City Clerk téphanie C. Kelly, MMC

WHEREAS, the City Council of the City of Charlotte finds as a fact that it is necessary to acquire certain property as indicated below for the **BLUE LINE EXTENSION PROJECT**; and

WHEREAS, the City either in good faith has undertaken to negotiate for the purchase of this property but has been unable to reach an agreement with the owners for the purchase price or, after reasonable diligence, has been unable to negotiate a purchase price;

NOW, THEREFORE, BE IT RESOLVED by the City Council of The City of Charlotte that condemnation proceedings are hereby authorized to be instituted against the property indicated below, under the authority and procedures of the laws of the State of North Carolina:

#### PROPERTY DESCRIPTION:

Amount necessary for the BLUE LINE EXTENSION PROJECT and estimated to be 2,148 square feet (.049 acre) of fee-simple area; 3,258 square feet (.075 acre) of storm drainage easement; 1,460 square feet (.034 acre) of sanitary sewer easement; 15,099 square feet (.347 acre) of temporary construction easement; 39 square feet (.001 acre) of utility easement, and 146 square feet (.003 acre) of sanitary sewer easement and storm drainage easement and any additional property or interest as the City may determine to complete the Project, as it relates to Tax Parcel Nos.: 049-021-01 and 049-041-02, said property currently owned by NATIONAL RETAIL PROPERTIES, LP; REGIONS BANK, Beneficiary; WACHOVIA BANK (n/k/a "Wells Fargo Bank"), Beneficiary, MECKLENBURG COUNTY TAX COLLECTOR, or the owners' successor-in-interest.

#### ESTIMATED JUST COMPENSATION:

Such estimated just compensation as may be determined based upon the takings required by the final construction plans.

IT IS FURTHER RESOLVED that the estimated just compensation for the property is hereby authorized to be deposited in the Office of the Clerk of Superior Court, Mecklenburg County, North Carolina, together with the filing of the Complaint and Declaration of Taking.

# **CERTIFICATION**

I, Stephanie C. Kelly, City Clerk of the City of Charlotte, North Carolina, DO HEREBY CERTIFY that the foregoing is a true and exact copy of a Resolution adopted by the City Council of the City of Charlotte, North Carolina, in regular session convened on the 24th day of June, 2013, the reference having been made in Minute Book 134, and recorded in full in Resolution Book 44, Page(s) 549.



Sfephanie C Kelly, MMC N City Clerk

WHEREAS, the City Council of the City of Charlotte finds as a fact that it is necessary to acquire certain property as indicated below for the **BLUE LINE EXTENSION PROJECT**; and

WHEREAS, the City either in good faith has undertaken to negotiate for the purchase of this property but has been unable to reach an agreement with the owners for the purchase price or, after reasonable diligence, has been unable to negotiate a purchase price;

NOW, THEREFORE, BE IT RESOLVED by the City Council of The City of Charlotte that condemnation proceedings are hereby authorized to be instituted against the property indicated below, under the authority and procedures of the laws of the State of North Carolina:

#### PROPERTY DESCRIPTION:

Amount necessary for the BLUE LINE EXTENSION PROJECT and estimated to be 779 square feet(.018 acre) of fee-simple area and 5,766 square feet (.132 acre) of temporary construction easement and any additional property or interest as the City may determine to complete the Project, as it relates to Tax Parcel No.: 049-041-15, said property currently owned by LAUREN E. BLACK and HAROLD D. BLACK, SUCCESSOR TRUSTEES FOR THE DOROTHY D. BLACK TRUST AGREEMENT DATED AUGUST 1, 1989; HENRY EDWARD BLACK and spouse, if any; and ANN BLACK EAVES and spouse, if any, CO-TRUSTEES OF THE EDWARD LEIGHTON BLACK TRUST DATED APRIL 23, 1998, or the owners' successor-in-interest.

#### ESTIMATED JUST COMPENSATION:

Such estimated just compensation as may be determined based upon the takings required by the final construction plans.

IT IS FURTHER RESOLVED that the estimated just compensation for the property is hereby authorized to be deposited in the Office of the Clerk of Superior Court, Mecklenburg County, North Carolina, together with the filing of the Complaint and Declaration of Taking.

# **CERTIFICATION**

I, Stephanie C. Kelly, City Clerk of the City of Charlotte, North Carolina, DO HEREBY CERTIFY that the foregoing is a true and exact copy of a Resolution adopted by the City Council of the City of Charlotte, North Carolina, in regular session convened on the 24th day of June, 2013, the reference having been made in Minute Book 134, and recorded in full in Resolution Book 44, Page(s) 550.



WHEREAS, the City Council of the City of Charlotte finds as a fact that it is necessary to acquire certain property as indicated below for the **BLUE LINE EXTENSION PROJECT**; and

WHEREAS, the City either in good faith has undertaken to negotiate for the purchase of this property but has been unable to reach an agreement with the owners for the purchase price or, after reasonable diligence, has been unable to negotiate a purchase price;

NOW, THEREFORE, BE IT RESOLVED by the City Council of The City of Charlotte that condemnation proceedings are hereby authorized to be instituted against the property indicated below, under the authority and procedures of the laws of the State of North Carolina:

#### PROPERTY DESCRIPTION:

Amount necessary for the BLUE LINE EXTENSION PROJECT and estimated to be 791 square feet (.018 acre) of fee-simple area and 2,673 square feet (.061 acre) of temporary construction easement and any additional property or interest as the City may determine to complete the Project, as it relates to Tax Parcel No.: 049-041-12, said property currently owned by MARSHALL O. LOWERY and wife, CASSANDRA J. LOWERY, or the owners' successor-in-interest.

#### ESTIMATED JUST COMPENSATION:

Such estimated just compensation as may be determined based upon the takings required by the final construction plans.

IT IS FURTHER RESOLVED that the estimated just compensation for the property is hereby authorized to be deposited in the Office of the Clerk of Superior Court, Mecklenburg County, North Carolina, together with the filing of the Complaint and Declaration of Taking.

# **CERTIFICATION**

I, Stephanie C. Kelly, City Clerk of the City of Charlotte, North Carolina, DO HEREBY CERTIFY that the foregoing is a true and exact copy of a Resolution adopted by the City Council of the City of Charlotte, North Carolina, in regular session convened on the 24th day of June, 2013, the reference having been made in Minute Book 134, and recorded in full in Resolution Book 44, Page(s) 551.



dephanie ( City Clerk MMC

WHEREAS, the City Council of the City of Charlotte finds as a fact that it is necessary to acquire certain property as indicated below for the **BLUE LINE EXTENSION PROJECT**; and

WHEREAS, the City either in good faith has undertaken to negotiate for the purchase of this property but has been unable to reach an agreement with the owners for the purchase price or, after reasonable diligence, has been unable to negotiate a purchase price;

NOW, THEREFORE, BE IT RESOLVED by the City Council of The City of Charlotte that condemnation proceedings are hereby authorized to be instituted against the property indicated below, under the authority and procedures of the laws of the State of North Carolina:

#### PROPERTY DESCRIPTION:

Amount necessary for the BLUE LINE EXTENSION PROJECT and estimated to be 1,381 square feet (.032 acre) of fee-simple area and 7,475 square feet (.172 acre) of temporary construction easement and any additional property or interest as the City may determine to complete the Project, as it relates to Tax Parcel No.: 049-041-13, said property currently owned by PLP PROPERTIES, LLC; BANK OF NORTH CAROLINA, Beneficiary; FIRST COMMERCE BANK, Lender/Beneficiary, or the owners' successor-ininterest.

#### ESTIMATED JUST COMPENSATION:

Such estimated just compensation as may be determined based upon the takings required by the final construction plans.

IT IS FURTHER RESOLVED that the estimated just compensation for the property is hereby authorized to be deposited in the Office of the Clerk of Superior Court, Mecklenburg County, North Carolina, together with the filing of the Complaint and Declaration of Taking.

# **CERTIFICATION**

I, Stephanie C. Kelly, City Clerk of the City of Charlotte, North Carolina, DO HEREBY CERTIFY that the foregoing is a true and exact copy of a Resolution adopted by the City Council of the City of Charlotte, North Carolina, in regular session convened on the 24th day of June, 2013, the reference having been made in Minute Book 134, and recorded in full in Resolution Book 44, Page(s) 552.



Menhanie C. Kelly,

WHEREAS, the City Council of the City of Charlotte finds as a fact that it is necessary to acquire certain property as indicated below for the **BLUE LINE EXTENSION PROJECT**; and

WHEREAS, the City either in good faith has undertaken to negotiate for the purchase of this property but has been unable to reach an agreement with the owners for the purchase price or, after reasonable diligence, has been unable to negotiate a purchase price;

NOW, THEREFORE, BE IT RESOLVED by the City Council of The City of Charlotte that condemnation proceedings are hereby authorized to be instituted against the property indicated below, under the authority and procedures of the laws of the State of North Carolina:

#### PROPERTY DESCRIPTION:

Amount necessary for the BLUE LINE EXTENSION PROJECT and estimated to be 356 square feet (.008 acre) of fee-simple area; 16 square feet of storm drainage easement, and 2,231 square feet (.051 acre) of temporary construction easement and any additional property or interest as the City may determine to complete the Project, as it relates to Tax Parcel No.: 049-041-11, said property currently owned by PLP PROPERTIES, LLC; BANK OF NORTH CAROLINA, Lender/Beneficiary; FIRST COMMERCE BANK, Lender/Beneficiary, or the owners' successor-in-interest.

#### ESTIMATED JUST COMPENSATION:

Such estimated just compensation as may be determined based upon the takings required by the final construction plans.

IT IS FURTHER RESOLVED that the estimated just compensation for the property is hereby authorized to be deposited in the Office of the Clerk of Superior Court, Mecklenburg County, North Carolina, together with the filing of the Complaint and Declaration of Taking.

# **CERTIFICATION**

I, Stephanie C. Kelly, City Clerk of the City of Charlotte, North Carolina, DO HEREBY CERTIFY that the foregoing is a true and exact copy of a Resolution adopted by the City Council of the City of Charlotte, North Carolina, in regular session convened on the 24th day of June, 2013, the reference having been made in Minute Book 134, and recorded in full in Resolution Book 44, Page(s) 553.



Stephanie MMC NO

WHEREAS, the City Council of the City of Charlotte finds as a fact that it is necessary to acquire certain property as indicated below for the **BLUE LINE EXTENSION PROJECT**; and

WHEREAS, the City either in good faith has undertaken to negotiate for the purchase of this property but has been unable to reach an agreement with the owners for the purchase price or, after reasonable diligence, has been unable to negotiate a purchase price;

NOW, THEREFORE, BE IT RESOLVED by the City Council of The City of Charlotte that condemnation proceedings are hereby authorized to be instituted against the property indicated below, under the authority and procedures of the laws of the State of North Carolina:

#### **PROPERTY DESCRIPTION:**

Amount necessary for the BLUE LINE EXTENSION PROJECT and estimated to be 309 square feet (.007 acre) of fee-simple area; 60 square feet (.001 acre) of storm drainage easement, and 588 square feet (.018 acre) of temporary construction easement and any additional property or interest as the City may determine to complete the Project, as it relates to Tax Parcel No.: 089-232-17, said property currently owned by BWN INVESTMENTS, LLC; A & M TOWING, Possible Judgment Creditor; ALL-POINTS WASTE SERVICE, INC., Possible Judgment Creditor; STATE OF NORTH CAROLINA, EMPLOYMENT SECURITY COMMISSION, Possible Judgment Creditor/Lienholder, or the owners' successor-in-interest.

#### ESTIMATED JUST COMPENSATION:

Such estimated just compensation as may be determined based upon the takings required by the final construction plans.

IT IS FURTHER RESOLVED that the estimated just compensation for the property is hereby authorized to be deposited in the Office of the Clerk of Superior Court, Mecklenburg County, North Carolina, together with the filing of the Complaint and Declaration of Taking.

#### **CERTIFICATION**

I, Stephanie C. Kelly, City Clerk of the City of Charlotte, North Carolina, DO HEREBY CERTIFY that the foregoing is a true and exact copy of a Resolution adopted by the City Council of the City of Charlotte, North Carolina, in regular session convened on the 24th day of June, 2013, the reference having been made in Minute Book 134, and recorded in full in Resolution Book 44, Page(s) 554.



tephanie C. Kelly.

WHEREAS, the City Council of the City of Charlotte finds as a fact that it is necessary to acquire certain property as indicated below for the **BLUE LINE EXTENSION PROJECT**; and

WHEREAS, the City either in good faith has undertaken to negotiate for the purchase of this property but has been unable to reach an agreement with the owners for the purchase price or, after reasonable diligence, has been unable to negotiate a purchase price;

NOW, THEREFORE, BE IT RESOLVED by the City Council of The City of Charlotte that condemnation proceedings are hereby authorized to be instituted against the property indicated below, under the authority and procedures of the laws of the State of North Carolina:

#### PROPERTY DESCRIPTION:

Amount necessary for the BLUE LINE EXTENSION PROJECT and estimated to be 738 square feet (.017 acre) of fee-simple area; 5,659 square feet (.13 acre) of temporary construction easement, and 455 square feet (.01 acre) of utility easement and any additional property or interest as the City may determine to complete the Project, as it relates to Tax Parcel No.: 049-391-01, said property currently owned by COUCHELL/TSAHAKIS PROPERTIES, LLC, or the owners' successor-in-interest.

#### ESTIMATED JUST COMPENSATION:

Such estimated just compensation as may be determined based upon the takings required by the final construction plans.

IT IS FURTHER RESOLVED that the estimated just compensation for the property is hereby authorized to be deposited in the Office of the Clerk of Superior Court, Mecklenburg County, North Carolina, together with the filing of the Complaint and Declaration of Taking.

# **CERTIFICATION**

I, Stephanie C. Kelly, City Clerk of the City of Charlotte, North Carolina, DO HEREBY CERTIFY that the foregoing is a true and exact copy of a Resolution adopted by the City Council of the City of Charlotte, North Carolina, in regular session convened on the 24th day of June, 2013, the reference having been made in Minute Book 134, and recorded in full in Resolution Book 44, Page(s) 555.



Stephanie C. Kelly, MMC NCOMC.

WHEREAS, the City Council of the City of Charlotte finds as a fact that it is necessary to acquire certain property as indicated below for the BLUE LINE EXTENSION PROJECT; and

WHEREAS, the City either in good faith has undertaken to negotiate for the purchase of this property but has been unable to reach an agreement with the owners for the purchase price or, after reasonable diligence, has been unable to negotiate a purchase price;

NOW, THEREFORE, BE IT RESOLVED by the City Council of The City of Charlotte that condemnation proceedings are hereby authorized to be instituted against the property indicated below, under the authority and procedures of the laws of the State of North Carolina:

#### PROPERTY DESCRIPTION:

Amount necessary for the **BLUE LINE EXTENSION PROJECT** and estimated to be 1,511 square feet (.035 acre) of temporary construction easement and any additional property or interest as the City may determine to complete the Project, as it relates to Tax Parcel No.: 049-391-02, said property currently owned by COUCHELL/TSAHAKIS PROPERTIES, LLC, or the owners' successor-in-interest.

#### ESTIMATED JUST COMPENSATION:

Such estimated just compensation as may be determined based upon the takings required by the final construction plans.

IT IS FURTHER RESOLVED that the estimated just compensation for the property is hereby authorized to be deposited in the Office of the Clerk of Superior Court, Mecklenburg County, North Carolina, together with the filing of the Complaint and Declaration of Taking.

# **CERTIFICATION**

I, Stephanie C. Kelly, City Clerk of the City of Charlotte, North Carolina, DO HEREBY CERTIFY that the foregoing is a true and exact copy of a Resolution adopted by the City Council of the City of Charlotte, North Carolina, in regular session convened on the 24th day of June, 2013, the reference having been made in Minute Book 134, and recorded in full in Resolution Book 44, Page(s) 556.



Kelly, MMC NCC ŴС, tephanie C

WHEREAS, the City Council of the City of Charlotte finds as a fact that it is necessary to acquire certain property as indicated below for the **BLUE LINE EXTENSION PROJECT**; and

WHEREAS, the City either in good faith has undertaken to negotiate for the purchase of this property but has been unable to reach an agreement with the owners for the purchase price or, after reasonable diligence, has been unable to negotiate a purchase price;

NOW, THEREFORE, BE IT RESOLVED by the City Council of The City of Charlotte that condemnation proceedings are hereby authorized to be instituted against the property indicated below, under the authority and procedures of the laws of the State of North Carolina:

#### PROPERTY DESCRIPTION:

Amount necessary for the BLUE LINE EXTENSION PROJECT and estimated to be 11 square feet in feesimple area; 2,473 square feet (.057 acre) of temporary construction easement, and 109 square feet (.003 acre) of utility easement and any additional property or interest as the City may determine to complete the Project, as it relates to Tax Parcel No.: 049-055-06, said property currently owned by FSC DG CHARLOTTE NC, LLC; FIRST FREEDOM BANK, Beneficiary; DOLGENCORP, LLC, Lessee, or the owners' successor-in-interest.


#### ESTIMATED JUST COMPENSATION:

Such estimated just compensation as may be determined based upon the takings required by the final construction plans.

IT IS FURTHER RESOLVED that the estimated just compensation for the property is hereby authorized to be deposited in the Office of the Clerk of Superior Court, Mecklenburg County, North Carolina, together with the filing of the Complaint and Declaration of Taking.

#### **CERTIFICATION**

I, Stephanie C. Kelly, City Clerk of the City of Charlotte, North Carolina, DO HEREBY CERTIFY that the foregoing is a true and exact copy of a Resolution adopted by the City Council of the City of Charlotte, North Carolina, in regular session convened on the 24th day of June, 2013, the reference having been made in Minute Book 134, and recorded in full in Resolution Book 44, Page(s) 557.



lephanie ( MMC NCCMC

WHEREAS, the City Council of the City of Charlotte finds as a fact that it is necessary to acquire certain property as indicated below for the **BLUE LINE EXTENSION PROJECT**; and

WHEREAS, the City either in good faith has undertaken to negotiate for the purchase of this property but has been unable to reach an agreement with the owners for the purchase price or, after reasonable diligence, has been unable to negotiate a purchase price;

NOW, THEREFORE, BE IT RESOLVED by the City Council of The City of Charlotte that condemnation proceedings are hereby authorized to be instituted against the property indicated below, under the authority and procedures of the laws of the State of North Carolina:

#### PROPERTY DESCRIPTION:

Amount necessary for the BLUE LINE EXTENSION PROJECT and estimated to be 325 square feet (.007 acre) of fee-simple area; 1,708 square feet (.039 acre) of temporary construction easement and 172 square feet (.004 acre) of utility easement and any additional property or interest as the City may determine to complete the Project, as it relates to Tax Parcel No.: 049-055-01, said property currently owned by CAROLINA ALLIANCE BANK or the owners' successor-in-interest.


#### ESTIMATED JUST COMPENSATION:

Such estimated just compensation as may be determined based upon the takings required by the final construction plans.

IT IS FURTHER RESOLVED that the estimated just compensation for the property is hereby authorized to be deposited in the Office of the Clerk of Superior Court, Mecklenburg County, North Carolina, together with the filing of the Complaint and Declaration of Taking.

# **CERTIFICATION**

I, Stephanie C. Kelly, City Clerk of the City of Charlotte, North Carolina, DO HEREBY CERTIFY that the foregoing is a true and exact copy of a Resolution adopted by the City Council of the City of Charlotte, North Carolina, in regular session convened on the 24th day of June, 2013, the reference having been made in Minute Book 134, and recorded in full in Resolution Book 44, Page(s) 558.



tephanie C. Kelly, MMC City Clerk

WHEREAS, the City Council of the City of Charlotte finds as a fact that it is necessary to acquire certain property as indicated below for the **BLUE LINE EXTENSION PROJECT**; and

WHEREAS, the City either in good faith has undertaken to negotiate for the purchase of this property but has been unable to reach an agreement with the owners for the purchase price or, after reasonable diligence, has been unable to negotiate a purchase price;

NOW, THEREFORE, BE IT RESOLVED by the City Council of The City of Charlotte that condemnation proceedings are hereby authorized to be instituted against the property indicated below, under the authority and procedures of the laws of the State of North Carolina:

#### PROPERTY DESCRIPTION:

Amount necessary for the BLUE LINE EXTENSION PROJECT and estimated to be 8,844 square feet (.203 acre) of fee-simple area; 1,092 square feet (.025 acre) of sanitary sewer easement; 9 square feet of access easement and utility easement; 2,322 square feet (.053 acre) of temporary construction easement; 509 square feet (.012 acre) of utility easement, and 692 square feet (.016 acre) in unknown easement and any additional property or interest as the City may determine to complete the Project, as it relates to Tax Parcel No.: 089-242-03, said property currently owned by MARY HUNTER BOSTIAN and spouse, if any; ROBERT LEONARD HUNTER, JR. and spouse, if any, or the owners' successor-in-interest.

#### ESTIMATED JUST COMPENSATION:

Such estimated just compensation as may be determined based upon the takings required by the final construction plans.

IT IS FURTHER RESOLVED that the estimated just compensation for the property is hereby authorized to be deposited in the Office of the Clerk of Superior Court, Mecklenburg County, North Carolina, together with the filing of the Complaint and Declaration of Taking.

#### **CERTIFICATION**

I, Stephanie C. Kelly, City Clerk of the City of Charlotte, North Carolina, DO HEREBY CERTIFY that the foregoing is a true and exact copy of a Resolution adopted by the City Council of the City of Charlotte, North Carolina, in regular session convened on the 24th day of June, 2013, the reference having been made in Minute Book 134, and recorded in full in Resolution Book 44, Page(s) 559.



WHEREAS, the City Council of the City of Charlotte finds as a fact that it is necessary to acquire certain property as indicated below for the **BLUE LINE EXTENSION PROJECT**; and

WHEREAS, the City either in good faith has undertaken to negotiate for the purchase of this property but has been unable to reach an agreement with the owners for the purchase price or, after reasonable diligence, has been unable to negotiate a purchase price;

NOW, THEREFORE, BE IT RESOLVED by the City Council of The City of Charlotte that condemnation proceedings are hereby authorized to be instituted against the property indicated below, under the authority and procedures of the laws of the State of North Carolina:

#### **PROPERTY DESCRIPTION:**

Amount necessary for the BLUE LINE EXTENSION PROJECT and estimated to be 7,419 square feet (.17 acre) of fee-simple area; 692 square feet (.016 acre) of access easement and utility easement; 1,483 square feet (.034 acre) of temporary construction easement, and 3,659 square feet (.084 acre) of utility easement and any additional property or interest as the City may determine to complete the Project, as it relates to Tax Parcel No.: 089-242-07, said property currently owned by S & P INVESTMENT PROPERTIES, LLC; MECKLENBURG COUNTY TAX COLLECTOR; CITIZENS SOUTH BANK, Beneficiary, or the owners' successor-in-interest.

#### ESTIMATED JUST COMPENSATION:

Such estimated just compensation as may be determined based upon the takings required by the final construction plans.

IT IS FURTHER RESOLVED that the estimated just compensation for the property is hereby authorized to be deposited in the Office of the Clerk of Superior Court, Mecklenburg County, North Carolina, together with the filing of the Complaint and Declaration of Taking.

# **CERTIFICATION**

I, Stephanie C. Kelly, City Clerk of the City of Charlotte, North Carolina, DO HEREBY CERTIFY that the foregoing is a true and exact copy of a Resolution adopted by the City Council of the City of Charlotte, North Carolina, in regular session convened on the 24th day of June, 2013, the reference having been made in Minute Book 134, and recorded in full in Resolution Book 44, Page(s) 560.



Stephanie C.

WHEREAS, the City Council of the City of Charlotte finds as a fact that it is necessary to acquire certain property as indicated below for the **BLUE LINE EXTENSION PROJECT**; and

WHEREAS, the City either in good faith has undertaken to negotiate for the purchase of this property but has been unable to reach an agreement with the owners for the purchase price or, after reasonable diligence, has been unable to negotiate a purchase price;

NOW, THEREFORE, BE IT RESOLVED by the City Council of The City of Charlotte that condemnation proceedings are hereby authorized to be instituted against the property indicated below, under the authority and procedures of the laws of the State of North Carolina:

#### PROPERTY DESCRIPTION:

Amount necessary for the BLUE LINE EXTENSION PROJECT and estimated to be 1,496 square feet (.034 acre) of fee-simple area; 55 square feet (.001 acre) of storm drainage easement, and 5,364 square feet (.123 acre) of temporary construction easement and any additional property or interest as the City may determine to complete the Project, as it relates to Tax Parcel No.: 049-056-01, said property currently owned by CAROLINA RENT-A-CAR, INC.; WACHOVIA BANK, NATIONAL ASSOCIATION (n/k/a "Wells Fargo Bank"), Beneficiary, or the owners' successor-in-interest.

#### ESTIMATED JUST COMPENSATION:

Such estimated just compensation as may be determined based upon the takings required by the final construction plans.

IT IS FURTHER RESOLVED that the estimated just compensation for the property is hereby authorized to be deposited in the Office of the Clerk of Superior Court, Mecklenburg County, North Carolina, together with the filing of the Complaint and Declaration of Taking.

# **CERTIFICATION**

I, Stephanie C. Kelly, City Clerk of the City of Charlotte, North Carolina, DO HEREBY CERTIFY that the foregoing is a true and exact copy of a Resolution adopted by the City Council of the City of Charlotte, North Carolina, in regular session convened on the 24th day of June, 2013, the reference having been made in Minute Book 134, and recorded in full in Resolution Book 44, Page(s) 561.



itv Clerk

WHEREAS, the City Council of the City of Charlotte finds as a fact that it is necessary to acquire certain property as indicated below for the **BLUE LINE EXTENSION PROJECT**; and

WHEREAS, the City either in good faith has undertaken to negotiate for the purchase of this property but has been unable to reach an agreement with the owners for the purchase price or, after reasonable diligence, has been unable to negotiate a purchase price;

NOW, THEREFORE, BE IT RESOLVED by the City Council of The City of Charlotte that condemnation proceedings are hereby authorized to be instituted against the property indicated below, under the authority and procedures of the laws of the State of North Carolina:

#### PROPERTY DESCRIPTION:

Amount necessary for the BLUE LINE EXTENSION PROJECT and estimated to be 6,090 square feet (.14 acre) of fee-simple area; 517 square feet (.012 acre) of access easement and utility easement; 5,114 square feet (.117 acre) of temporary construction easement, and 3,145 square feet (.072 acre) of utility easement and any additional property or interest as the City may determine to complete the Project, as it relates to Tax Parcel No.: 089-242-06, said property currently owned by DKVLVN, LLC; GE CAPITAL FINANCIAL, INC., Beneficiary, or the owners' successor-in-interest.

#### ESTIMATED JUST COMPENSATION:

Such estimated just compensation as may be determined based upon the takings required by the final construction plans.

IT IS FURTHER RESOLVED that the estimated just compensation for the property is hereby authorized to be deposited in the Office of the Clerk of Superior Court, Mecklenburg County, North Carolina, together with the filing of the Complaint and Declaration of Taking.

# **CERTIFICATION**

I, Stephanie C. Kelly, City Clerk of the City of Charlotte, North Carolina, DO HEREBY CERTIFY that the foregoing is a true and exact copy of a Resolution adopted by the City Council of the City of Charlotte, North Carolina, in regular session convened on the 24th day of June, 2013, the reference having been made in Minute Book 134, and recorded in full in Resolution Book 44, Page(s) 562.



City Clerk Stephanie C. Kelly, MMC

WHEREAS, the City Council of the City of Charlotte finds as a fact that it is necessary to acquire certain property as indicated below for the BLUE LINE EXTENSION PROJECT; and

WHEREAS, the City either in good faith has undertaken to negotiate for the purchase of this property but has been unable to reach an agreement with the owners for the purchase price or, after reasonable diligence, has been unable to negotiate a purchase price;

NOW, THEREFORE, BE IT RESOLVED by the City Council of The City of Charlotte that condemnation proceedings are hereby authorized to be instituted against the property indicated below, under the authority and procedures of the laws of the State of North Carolina:

#### PROPERTY DESCRIPTION:

Amount necessary for the BLUE LINE EXTENSION PROJECT and estimated to be 719 square feet (.017 acre) of fee-simple area; 2,818 square feet (.065 acre) of storm drainage easement; 12,459 square feet (.286 acre) of temporary construction easement, and 49 square feet (.001 acre) of utility easement and any additional property or interest as the City may determine to complete the Project, as it relates to Tax Parcel No.: 049-056-11, said property currently owned by ROSHAN DHANA, INC.; FIRST NATIONAL BANK AND TRUST COMPANY, Beneficiary; BGPS, INC., Lessee, or the owners' successor-in-interest.

#### ESTIMATED JUST COMPENSATION:

Such estimated just compensation as may be determined based upon the takings required by the final construction plans.

IT IS FURTHER RESOLVED that the estimated just compensation for the property is hereby authorized to be deposited in the Office of the Clerk of Superior Court, Mecklenburg County, North Carolina, together with the filing of the Complaint and Declaration of Taking.

# **CERTIFICATION**

I, Stephanie C. Kelly, City Clerk of the City of Charlotte, North Carolina, DO HEREBY CERTIFY that the foregoing is a true and exact copy of a Resolution adopted by the City Council of the City of Charlotte, North Carolina, in regular session convened on the 24th day of June, 2013, the reference having been made in Minute Book 134, and recorded in full in Resolution Book 44, Page(s) 563.



Stephanie C. Kelly, MMC N City Clerk

WHEREAS, the City Council of the City of Charlotte finds as a fact that it is necessary to acquire certain property as indicated below for the **BLUE LINE EXTENSION PROJECT**; and

WHEREAS, the City either in good faith has undertaken to negotiate for the purchase of this property but has been unable to reach an agreement with the owners for the purchase price or, after reasonable diligence, has been unable to negotiate a purchase price;

NOW, THEREFORE, BE IT RESOLVED by the City Council of The City of Charlotte that condemnation proceedings are hereby authorized to be instituted against the property indicated below, under the authority and procedures of the laws of the State of North Carolina:

#### PROPERTY DESCRIPTION:

Amount necessary for the BLUE LINE EXTENSION PROJECT and estimated to be 3,124 square feet (.072 acre) of temporary construction easement and any additional property or interest as the City may determine to complete the Project, as it relates to Tax Parcel No.: 049-056-08, said property currently owned by KEVIN PARRIS CARTER and spouse, if any; DAVID E. CARTER and spouse, if any; CENTURION CAPITAL CORPORATION, Possible Judgment Creditor; GRANITE REAL ESTATE, Possible Judgment Creditor, or the owners' successor-in-interest.

#### ESTIMATED JUST COMPENSATION:

Such estimated just compensation as may be determined based upon the takings required by the final construction plans.

IT IS FURTHER RESOLVED that the estimated just compensation for the property is hereby authorized to be deposited in the Office of the Clerk of Superior Court, Mecklenburg County, North Carolina, together with the filing of the Complaint and Declaration of Taking.

# **CERTIFICATION**

I, Stephanie C. Kelly, City Clerk of the City of Charlotte, North Carolina, DO HEREBY CERTIFY that the foregoing is a true and exact copy of a Resolution adopted by the City Council of the City of Charlotte, North Carolina, in regular session convened on the 24th day of June, 2013, the reference having been made in Minute Book 134, and recorded in full in Resolution Book 44, Page(s) 564.



WHEREAS, the City Council of the City of Charlotte finds as a fact that it is necessary to acquire certain property as indicated below for the **BLUE LINE EXTENSION PROJECT**; and

WHEREAS, the City either in good faith has undertaken to negotiate for the purchase of this property but has been unable to reach an agreement with the owners for the purchase price or, after reasonable diligence, has been unable to negotiate a purchase price;

NOW, THEREFORE, BE IT RESOLVED by the City Council of The City of Charlotte that condemnation proceedings are hereby authorized to be instituted against the property indicated below, under the authority and procedures of the laws of the State of North Carolina:

#### PROPERTY DESCRIPTION:

Amount necessary for the BLUE LINE EXTENSION PROJECT and estimated to be 3,426 square feet (.079 acre) of temporary construction easement and any additional property or interest as the City may determine to complete the Project, as it relates to Tax Parcel No.: 049-081-05, said property currently owned by SINKOE BROTHERS, GENERAL PARTNERSHIP; CITY OF CHARLOTTE; FAMOUS MART, Lessee, or the owners' successor-in-interest.

#### ESTIMATED JUST COMPENSATION:

Such estimated just compensation as may be determined based upon the takings required by the final construction plans.

IT IS FURTHER RESOLVED that the estimated just compensation for the property is hereby authorized to be deposited in the Office of the Clerk of Superior Court, Mecklenburg County, North Carolina, together with the filing of the Complaint and Declaration of Taking.

# **CERTIFICATION**

I, Stephanie C. Kelly, City Clerk of the City of Charlotte, North Carolina, DO HEREBY CERTIFY that the foregoing is a true and exact copy of a Resolution adopted by the City Council of the City of Charlotte, North Carolina, in regular session convened on the 24th day of June, 2013, the reference having been made in Minute Book 134, and recorded in full in Resolution Book 44, Page(s) 565.



City Clerk

WHEREAS, the City Council of the City of Charlotte finds as a fact that it is necessary to acquire certain property as indicated below for the **BLUE LINE EXTENSION PROJECT**; and

WHEREAS, the City either in good faith has undertaken to negotiate for the purchase of this property but has been unable to reach an agreement with the owners for the purchase price or, after reasonable diligence, has been unable to negotiate a purchase price;

NOW, THEREFORE, BE IT RESOLVED by the City Council of The City of Charlotte that condemnation proceedings are hereby authorized to be instituted against the property indicated below, under the authority and procedures of the laws of the State of North Carolina:

#### PROPERTY DESCRIPTION:

Amount necessary for the BLUE LINE EXTENSION PROJECT and estimated to be 14,864 square feet (.341 acre) of fee-simple area; 30,012 square feet (.689 acre) of fee-simple area within existing rightof-way; 3,068 square feet (.07 acre) of storm drainage easement; 10,831 square feet (.249 acre) of temporary construction easement, and 3,866 square feet (.089 acre) of utility easement, and any additional property or interest as the City may determine to complete the Project, as it relates to Tax Parcel No. 097-111-28, said property currently owned by NRG-HAMPSHIRE HILLS LLC; WACHOVIA BANK, NATIONAL ASSOCIATION, Beneficiary; NORTH PARK CENTER, INC., Lessee; FAMILY DOLLAR, Lessee, or the owners' successor-in-interest.


#### ESTIMATED JUST COMPENSATION:

Such estimated just compensation as may be determined based upon the takings required by the final construction plans.

IT IS FURTHER RESOLVED that the estimated just compensation for the property is hereby authorized to be deposited in the Office of the Clerk of Superior Court, Mecklenburg County, North Carolina, together with the filing of the Complaint and Declaration of Taking.

# **CERTIFICATION**

I, Stephanie C. Kelly, City Clerk of the City of Charlotte, North Carolina, DO HEREBY CERTIFY that the foregoing is a true and exact copy of a Resolution adopted by the City Council of the City of Charlotte, North Carolina, in regular session convened on the 24th day of June, 2013, the reference having been made in Minute Book 134, and recorded in full in Resolution Book 44, Page(s) 566.



City Clerk