RESOLUTION CLOSING A PORTION OF EDENBRIDGE LANE, VANDERHORN LAND, AND BANFIELD PLACE IN THE CITY OF CHARLOTTE, MECKLENBURG COUNTY, NORTH CAROLINA

WHEREAS, pursuant to the provisions of Chapter 160A-299 of the General Statutes of North Carolina, the City Council has caused to be published a Resolution of Intent to close a portion of Edenbridge Lane, Vanderhorn Lane, and Banfield Place which calls for a public hearing on the question; and

WHEREAS, the petitioner has caused a copy of the Resolution of Intent to close a portion of Edenbridge Lane, Vanderhorn Lane, and Banfield Place to be sent by registered or certified mail to all owners of property adjoining the said street and prominently posted a notice of the closing and public hearing in at least 2 places along said street or alley, all as required by G.S. §160A-299; and

WHEREAS, the petitioner will provide an access easement to Duke Energy, AT&T, Piedmont Natural Gas, and all other owners of existing underground utilities and telecommunications to maintain their facilities as shown on the attached maps marked Exhibit A-1, A-2, and A-3; and

WHEREAS, the public hearing was held on the 8th day of March, 2010, and City Council determined that the closing of a portion of Edenbridge Lane, Vanderhorn Lane, and Banfield Place is not contrary to the public interest, and that no individual, firm or corporation owning property in the vicinity thereof will be deprived of reasonable means of ingress and egress to his or its property.

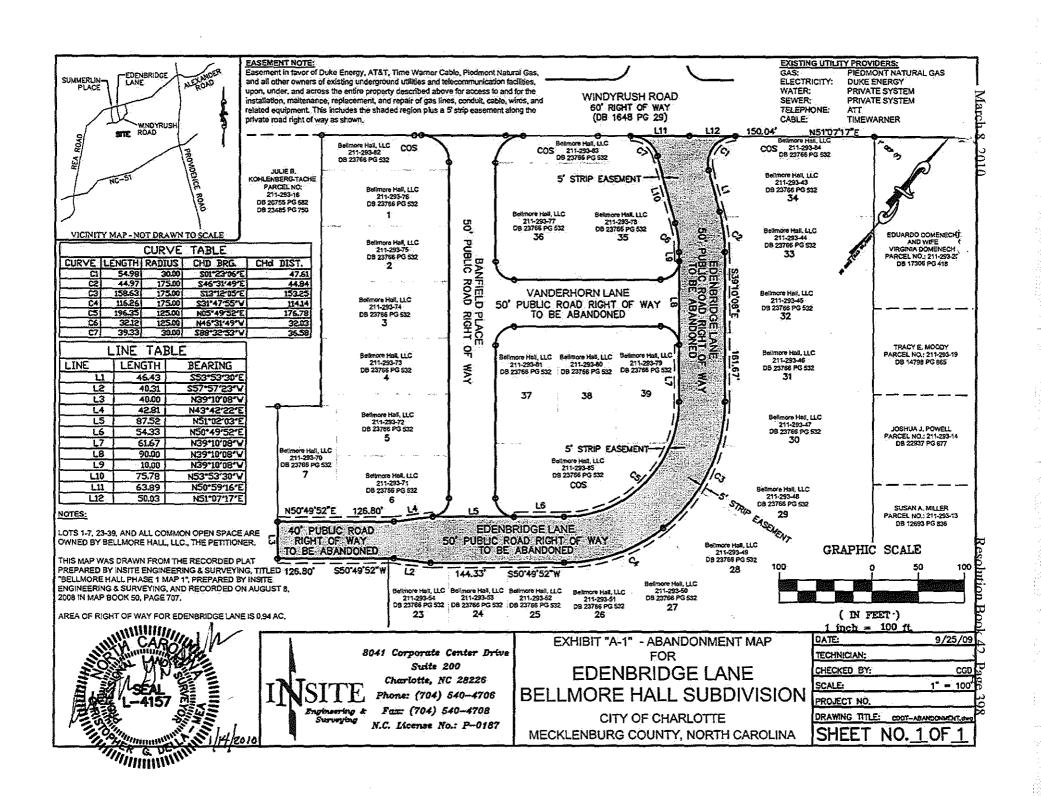
NOW, THEREFORE, BE IT RESOLVED by the City Council of the City of Charlotte, North Carolina at its regularly assembled meeting of March 8, 2010, that the Council hereby orders the closing of a portion of Edenbridge Lane, Vanderhorn Lane, and Banfield Place in the City of Charlotte Mecklenburg County, North Carolina as shown in the maps marked "Exhibit A-1, A-2, and A-3", and is more particularly described by metes and bounds in documents marked "Exhibit B-1, B-2, and B-3", both of which are attached hereto and made a part hereof.

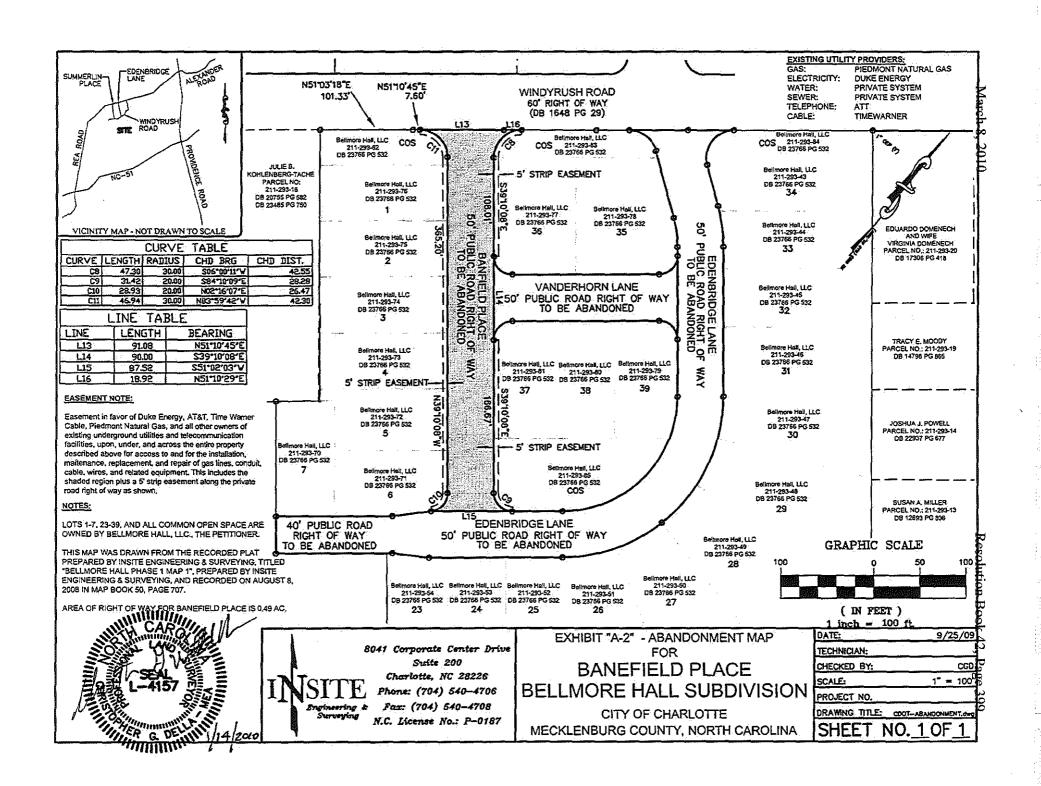
BE IT FURTHER RESOLVED that a certified copy of this Resolution be filed in the Office of the Register of Deeds for Mecklenburg County, North Carolina.

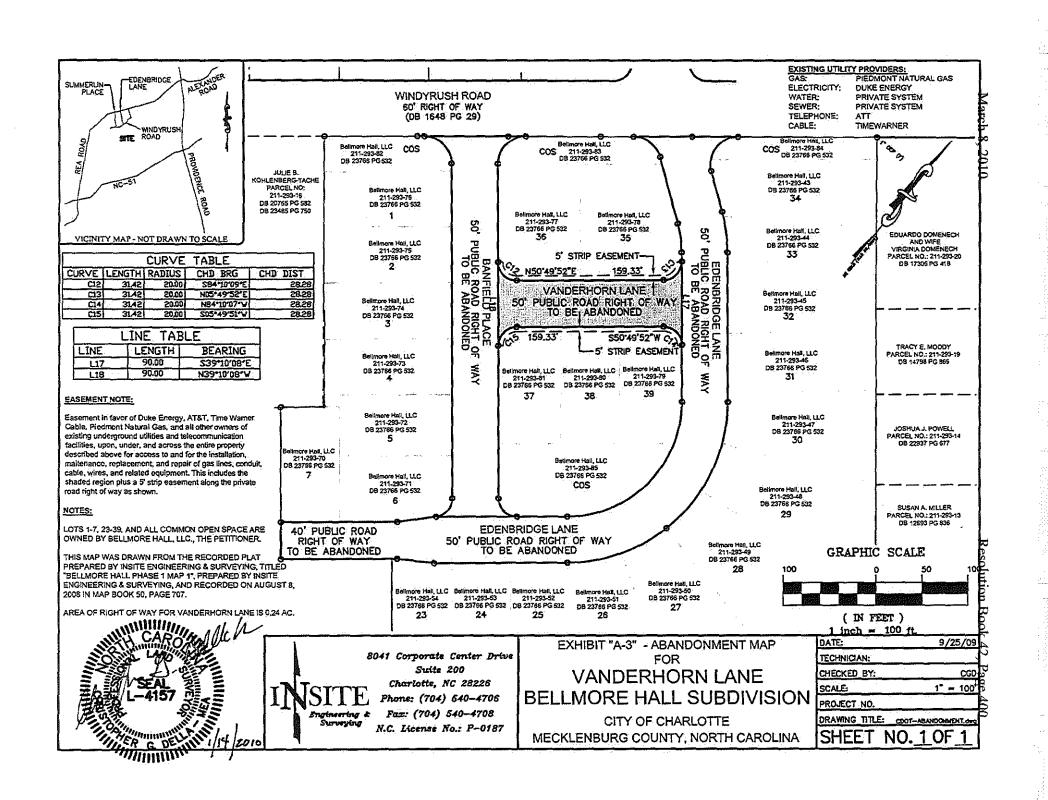
#### CERTIFICATION

I, Stephanie C. Kelly, City Clerk of the City of Charlotte, North Carolina, DO HEREBY CERTIFY that the foregoing is a true and exact copy of a Resolution adopted by the City Council of the city of Charlotte, North Carolina, in regular session convened on the 8th day March, 2010, the reference having been made in Minute Book 130, and recorded in full in Resolution Book 42, Pages (397-404).

WITNESS my hand and the corporate seal of the City of Charlotte, North Carolina, this the







#### "EXHIBIT B-1"

## METES AND BOUNDS DESCRIPTION FOR EDENBRIDGE LANE ABANDONMENT

Lying in Mecklenburg County, the City of Charlotte, North Carolina, and being a public right of way 50 feet in width, narrowing to a public right of way 40 feet in width, and dedicated as a public road named Edinbridge Lane via the recording of a subdivision plat titled "Bellmore Hall Phase 1 – Map 1" in Map Book 50, Page 707 on August 8, 2008, Mecklenburg County Register of Deeds, and more particularly described to wit:

Beginning at a #4 rebar, said point being the point of intersection of the right of way of Edenbridge Lane with the southern right of way of Windyrush Road (60' public right of way), and also being South 51 degrees 07 minutes 17 seconds West, 150.04 feet from a 1" open end pipe; Eduardo and Virginia Domenech's most northwestern corner, and running thence from said point of beginning with a curve to the left having a radius of 30.00 feet and an arc length of 54.98 feet, subtended by a chord of South 01 degrees 23minutes 06 seconds East 47.61 feet to a #4 rebar, thence South 53 degrees 53 minutes 30 seconds East 46.43 feet to a #4 rebar, thence with a curve to the right and having a radius of 175 feet and an arc length of 44.97 feet and being subtended by chord of South 46 degrees 31 minutes 49 seconds East 44.84 feet to a #4 rebar, thence South 39 degrees 10 minutes 08 seconds East 161.67 feet to a #4 rebar, thence with a curve to the right having a radius of 175.00 feet and an arc length of 158.63 feet and subtended by a chord of South 13 degrees 12 minutes 05 seconds East 153.25 feet to a #4 rebar, the common corner for lots 27 and 28 of Bellmore Hall Subdivision, thence continuing with the same curve to the right with a radius of 175.00' and an arc length of 116.26 feet and being subtended by a chord of South 31 degrees 47 minutes 55 seconds West 114.14 feet to a #4 rebar, the common corner of lots 25 and 26, thence running South 50 degrees 49 minutes 52 seconds West 144.33 feet to a #4 rebar where the right of way begins to taper to a width of 40 feet, thence South 57 degrees 57 minutes 23 seconds West 40.31 feet to a #4 rebar, thence along the 40' wide right of way the following 3 calls: (1) South 50 degrees 49 minutes 52 seconds West 126.80 feet, thence (2) North 39 degrees 10 minutes 08 seconds West 40.00 feet, thence (3) North 50 degrees 49 minutes 52 seconds East 126.80 feet to a #4 rebar, the point where the right of way begins to taper back to a width of 50 feet, thence North 43 degrees 42 minutes 22 seconds East 42.81 feet to a #4 rebar at the point of intersection of the western right of way of Banfield Place with the northern right of way of Edenbridge Lane, thence North 51 degrees 02 minutes 03 seconds East 87.52 feet to a #4 rebar, thence North 50 degrees 49 minutes 52 seconds East 54.33 feet to a #4 rebar, thence with a curve to the left with a radius of 125' an arc length of 196.35 feet and being subtended by a chord of North 05 degrees 49 minutes 52 seconds East 176.78 feet to a #4 rebar, thence North 39 degrees 10 minutes 08 seconds West 61.67 feet to a #4 rebar at the intersection of the southern right of way of Vanderhorn Lane with Edenbridge Lane, thence North 39 degrees 10 minutes 08 seconds West 90,00 feet to a #4 rebar at the intersection of the northern right of way of Vanderhorn Lane with Edenbridge Lane, thence North 39 degrees 10 minutes 08 seconds West 10.00 feet to a #4 rebar, thence with a curve to the left having a radius of 125.00 feet for an arc length of 32.12 feet and being subtended by a chord of North 46 degrees 31 minutes 49 seconds West 32.03 feet to a #4 rebar, thence North 53 degrees 53 minutes 30 seconds West 75.78 feet to a #4 rebar, thence with a curve to the left having a radius of 30.00 feet an arc length of 39.33 feet and subtended by a chord of South 88 degrees 32 minutes 53 seconds West 36.58 feet to a #4 rebar on the southern right of way of Windyrush Road, thence with the right of way of Windyrush Road North 50 degrees 59 minutes 16 seconds East

March 8, 2010 Resolution Book 42, Page 402

63.89 feet to a point, thence continuing with said right of way North 51 degrees 07 minutes 17 seconds East 50.03 feet to the point of beginning, and being 0.94 acres of right of way for Edenbridge Lane of Bellmore Hall Subdivision.

#### "EXHIBIT B-2"

## METES AND BOUNDS DESCRIPTION FOR BANEFIELD PLACE ABANDONMENT

Lying in Mecklenburg County, the City of Charlotte, North Carolina, and being a public right of way 50 feet in width, and dedicated as a public road named Banefield Place via the recording of a subdivision plat titled "Bellmore Hall Phase 1 – Map 1" in Map Book 50, Page 707 on August 8, 2008, Mecklenburg County Register of Deeds, and more particularly described to wit:

Beginning at a #4 rebar, said point being the point of intersection of the western right of way of Banefield Lane with the Southern intersection of Windyrush Road, to get to said point of beginning start at the most northeastern corner of Julie B. Kohlenberg-Tache's common corner with Bellmore Hall Subdivision and proceed with the southern right of way of Windyrush Road the following two calls: (1) North 51 degrees 03 minutes 18 seconds East 101.33 feet, thence North 51 degrees 10 minutes 45 seconds East 7.60 feet to the point of beginning: thence from said point of beginning North 51 degrees 10 minutes 45 seconds East 91.08 feet to a point, thence North 51 degrees 10 minutes 29 seconds East 18.92 feet to a point where the eastern right of way of Banefield Place intersects the southern right of way of Windyrush Road, thence with the eastern margin of Banefield Place a curve to the left having a radius of 30.00 feet and an arc length of 47.30 feet and subtended by a chord of South 06 degrees 00 minutes 11 seconds West 42.55 feet to a #4 rebar, thence South 39 degrees 10 minutes 08 seconds East 108.01 to a #4 rebar at the intersection of the northern right of way of Vanderhorn Lane with the eastern right of way of Banefield Lane, thence South 39 degrees 10 minutes 08 seconds East 90.00 feet to a #4 rebar at the intersection of the southern right of way of Vanderhorn Lane with the eastern right of way of Banefield Place, thence S 39 degrees 10 minutes 08 seconds East 166.67 feet to a #4 rebar, thence with a curve to the left having a radius of 20.00 feet an arc length of 31.42 feet and being subtended by a chord of South 84 degrees 10 minutes 09 seconds East 28.28 feet to a #4 rebar at the intersection of the northern right of way of Edenbridge Lane with the eastern right of way of Banefield Lane, and running thence with the northern margin of Edenbridge Lane South 51 degrees 02 minutes 03 seconds West 87.52 feet to a #4 rebar at the intersection of the northern right of way of Edenbridge Lane with the western right of way of Banefield Place, thence along the western right of way of Banefield Place with a curve to the left having a radius of 20.00 feet and an arc length of 28.93 feet and being subtended by chord of North 02 degrees 16 minutes 07 seconds East 26.47 feet to a #4 rebar, thence continuing along said western right of way N 39 degrees 10 minutes 08 seconds West 365.20 feet to a #4 rebar, thence with a curve to the left having a radius of 30.00 feet and arc length of 46.94 feet and being subtended by a chord of North 83 degrees 59 minutes 42 seconds West 42.30 feet to the point of beginning and being 0.49 acres of right of way shown as Banefield Place in Bellmore Hall Subdivision.

#### "EXHIBIT B-3"

## METES AND BOUNDS DESCRIPTION FOR VANDERHORN LANE ABANDONMENT

Lying in Mecklenburg County, the City of Charlotte, North Carolina, and being a public right of way 50 feet in width, and dedicated as a public road named Vanderhorn Lane via the recording of a subdivision plat titled "Bellmore Hall Phase 1 – Map 1" in Map Book 50, Page 707 on August 8, 2008, Mecklenburg County Register of Deeds, and more particularly described to wit:

Beginning at a #4 rebar, said point being the point of intersection of the eastern right of way of Banefield Place with the northern right of way of Vanderhorn Lane in Bellmore Hall Subdivision, and running thence with the northern right of way of Vanderhorn Lane with a curve to the left having a radius of 20.00 feet an arc length of 31.42 feet and being subtended by a chord of South 84 degrees 10 minutes 09 seconds East 28.28 feet to a #4 rebar on the northern margin of Vanderhorn Lane, thence with said northern right of way North 50 degrees 49 minutes 52 seconds East 159.33 feet, thence with a curve to the left having a radius of 20,00 feet and an arc length of 31.42 feet and subtended by a chord of North 05 degrees 49 minutes 52 seconds East 28.28 feet to a #4 rebar set at the point of intersection of the western right of way of Edenbridge Lane with the northern right of way of Vanderhorn Lane, thence with the western margin of Edenbridge Lane South 39 degrees 10 minutes 08 seconds East 90.00 feet to the point of intersection of the western right of way of Edenbridge Lane with the southern right of way of Vanderhorn Lane, thence with the southern right of way of Vanderhorn Lane and a curve to the left having a radius of 20.00 feet an arc length of 31.42 feet and subtended by a chord of North 84 degrees 10 minutes 07 seconds West 28.28 feet to a point, thence with said southern right of way South 50 degrees 49 minutes 52 seconds West 159.33 feet to #4 rebar, thence with a curve to the left having a radius of 20.00 feet an arc length of 31.42 feet and being subtended by a chord of South 05 degrees 49 minutes 51 seconds West 28.28 feet to a point at the intersection of the southern right of way of Vanderhorn Lane with the eastern right of way of Banefield Place, thence with the eastern margin of Banefield Place North 39 degrees 10 minutes 08 seconds West 90.00 feet to the point of beginning and being 0.24 acres of right of way shown as Vanderhorn Lane in Bellmore Hall Subdivision.

## ACTION A

## RESOLUTION

그 있는데 보는 문제 발표를 가는 하는 것이 하는 것들은 경험을 함께 보는 회사를 가는 경기를 가는 것이 되고 있다면 모든 모든 것이 되었다. 그 사람 하다는 것이 없는 것이 없는 것이 없는 것이 나를 하는 것이 없는 것이었다.

EXTRACT FROM THE MINUTES OF A regular
EXTRACT FROM THE MINUTES OF A regular MEETING OF THE Charlotte City Council HELD ON March 8, 2010.
The following resolution was introduced by,
seconded by, considered and adopted.
DECOLUMION AUMIONIETHS ANODETHS ADDROLING ASSEMBLIS AND
RESOLUTION AUTHORIZING, ADOPTING, APPROVING, ACCEPTING AND
RATIFYING THE EXECUTION OF THE GRANT AGREEMENT FOR PROJECT
NUMBER 3-37-0012-63 BETWEEN THE UNITED STATES OF AMERICA AND
THE CITY OF CHARLOTTE, NORTH CAROLINA
BE IT RESOLVED, by the CITY COUNCIL of THE CITY OF CHARLOTTE, NORTH CAROLINA
SECTION 1. That said <u>City Council</u> hereby
authorizes, adopts, approves, accepts and ratifies the execution of
a Grant Agreement between the Federal Aviation Administration on
behalf of the United States of America and the City of Charlotte,
North Carolina
SECTION 2. That the Execution of said Grant Agreement in
quadruplicate on behalf of said <u>City Council</u> by
T. J. Orr , Aviation Director and the impression of
the official seal of the <u>City of Charlotte</u> and the attestation
by Stephanie Kelly ; City Clerk is
hereby authorized, adopted, approved, accepted and ratified.
SECTION 3. That the Aviation Director is hereby
authorized to execute payment requests under these Grant Agreements
on behalf of said City of Charlotte .

## CERTIFICATION

I, Stephanie C. Kelly, City Clerk of the City of Charlotte, North Carolina, DO HEREBY CERTIFY that the foregoing is a true and exact copy of a Resolution adopted by the City Council of the city of Charlotte, North Carolina, in regular session convened on the 8<sup>th</sup> day March, 2010, the reference having been made in Minute Book 130, and recorded in full in Resolution Book 42, Pages (405-406).

WITNESS my hand and the corporate seal of the City of Charlotte, North Carolina, this the 11th day of Ma

ACTION A		RESOLUTION			, 2
EXTRACT MEETING HELD ON	FROM THE OF THE March 8,	MINUTES	OF A Charlotte	City	regular Council
The following	lowing resoluti	on was int	roduced by_		
RESOLUTI	ION AUTHORIZING,	ADOPTING,	APPROVING,	ACCEPTI	NG AND
RATIFYING THE	E EXECUTION OF T	THE GRANT A	GREEMENT FO	R PROJEC'	Г
NUMBER 3-37-	-0012-61 BETWEEN	N THE UNITE	D STATES OF	T AMERICA	AND
THE CITY OF C	CHARLOTTE, NORTH	d CAROLINA			
BE IT RE	ESOLVED, by the CHARLOTTE, NORTH		CITY COUNC	L	of
SECTION	1. That said	City Cou	ncil	he	ereby
authorizes, a	dopts, approves	, accepts a	nd ratifies	the exec	ution of
a Grant Agree	ement between t	he Federal	Aviation A	dministra	ation on
behalf of the	e United States	of America	and the Ci	ty of Cha	arlotte,
North Carolir	<u>1a</u>				
SECTION	2. That the E	Execution o	f said Grar	nt Agreeme	ent in
quadruplicate	e on behalf	of said	l <u>City</u>	Council	ру
T. J. Orr	_,Avia	ation Direc	tor and t	the impres	ssion of
the official	seal of the Cit	y of Charl	otte and	l the atte	estation
by <u>Stephani</u>	e Kelly ;	City Cler	k is	3	
hereby author	rized, adopted,	approved,	accepted ar	nd ratifie	∍d.
SECTION	3. That the _	Avia	tion Direct	or i	s hereby
authorized to	execute paymen	t requests	under these	Grant Ag	reements

on behalf of said \_\_\_\_ City of Charlotte \_.

## CERTIFICATION

I, Stephanie C. Kelly, City Clerk of the City of Charlotte, North Carolina, DO HEREBY CERTIFY that the foregoing is a true and exact copy of a Resolution adopted by the City Council of the city of Charlotte, North Carolina, in regular session convened on the 8<sup>th</sup> day March, 2010, the reference having been made in Minute Book 130, and recorded in full in Resolution Book 42, Pages (407-408).

WITNESS my hand and the corporate seal of the City of Pharlotte, North Carolina, this the 11th day of March 2010.

#### PRELIMINARY ASSESSMENT RESOLUTION

WHEREAS, on the 19<sup>th</sup> day of February, 2010, the property owners on that un-opened portion of Wright Avenue, lying between Lomax Avenue on the north and a point slightly north of an existing creek on the south, filed with the City of Charlotte Clerk a petition for improving said street in the following manner:

Build and improve the currently un-opened portion of **Wright Avenue** (dedicated by Map Book 3, Page 193) from Lomax Avenue to the south, ending just north of the creek at a point in the western property line of that property having tax parcel number 15719102. The portion of the road to be constructed shall consist of a street approximately 360 feet in length, together with sidewalk, planting strip, curb and gutter, and asphalt travel lanes, in cross-section from east to west as follows: a 5-foot wide sidewalk, a 4-foot wide planting strip, a 2-foot wide curb and gutter, two 9-foot wide travel lanes, and a 2-foot wide curb and gutter, all in accordance with design plans drawn by or for the City of Charlotte, labeled "Wright Avenue Improvement" and dated 9/2008.

WHEREAS, the Clerk of the City of Charlotte has certified to this City Council that said petition is sufficient in all respects, the same having been duly signed by at least 80% in number of the owners whose property represents a majority of all the lineal feet of frontage of the lands abutting upon the portion of street hereinabove described;

NOW, THEREFORE, BE IT RESOLVED by the City Council of the City of Charlotte, North Carolina:

- 1. That the above mentioned petition is found to be sufficient in all respects;
- 2. That it is intended that part of Wright Avenue lying between Lomax Avenue on the north and a point just north of an existing creek on the south be improved in the following manner:
  - by construction of a street approximately 360 feet in length, together with sidewalk, planting strip, curb and gutter, and asphalt travel lanes, in cross-section from east to west as follows: a 5-foot wide sidewalk, a 4-foot wide planting strip, a 2-foot wide curb and gutter, two 9-foot wide travel lanes, and a 2-foot wide curb and gutter, all in accordance with design plans drawn by or for the City of Charlotte, labeled "Wright Avenue Improvement" and dated 9/2008 under and by virtue of Chapter 160A, Article 10, of the General Statutes of North Carolina and the procedure therein established;
- 3. That 50 percent of the total cost of said improvement, exclusive of so much of the total cost as is incurred in improving street intersections, be hereafter assessed upon the properties abutting the improvements (according to the assessment basis set out in the petition.)

- 4. That the assessments herein provided for shall be payable in cash or if any property owner shall so elect, such owner shall have the option of paying the assessment in 10 equal annual installments, said installments to bear interest at a rate up to 8% percent per annum.
- 5. That a public hearing on all matters covered by this resolution shall be held on the 12<sup>th</sup> day of April, 2010, at 7:00 p.m. in the Council Chambers at 600 E. Fourth Street, Charlotte, NC in the Council Meeting Chamber.

Adopted this 8th day of March, 2010.

#### CERTIFICATION

I, Stephanie C. Kelly, City Clerk of the City of Charlotte, North Carolina, DO HEREBY CERTIFY that the foregoing is a true and exact copy of a Resolution adopted by the City Council of the city of Charlotte, North Carolina, in regular session convened on the 8<sup>th</sup> day March, 2010, the reference having been made in Minute Book 130, and recorded in full in Resolution Book 42, Pages (409-410).

WITNESS my hand and the corporate seal of the City of Charlotte, North Carolina, this the 11th day of March, 2010.

Agreement with the aforementioned groups.

# RESOLUTION PASSED BY THE CITY COUNCIL OF THE CITY OF CHARLOTTE, NORTH CAROLINA ON March 8, 2010

0			
A motion was made by	<u> </u>	and seconded by	
Carter	for the ad	and seconded by option of the following Resolution and upo	on being
put to a vote was duly adopted:			
WHEREAS, The Federal Gove carry vehicular traffic on public	•	s that all bridge structures 20 feet or grea ected every two years; and,	ter that
WHEREAS, The NCDOT will sl	hare the cost (	80%) of inspecting qualifying bridges; and	l,
WHEREAS, The City's portion and,	(20%) is estima	ated to be \$64,000 and is included in the	budget;
WHEREAS, City Council is ask NCDOT related to the inspection		a Municipal Agreement between the City tained bridges.	and
Executive of the Charlotte Department of the NCDOT to share the cost (8)	artment of Trar 80%) of inspec	this resolution authorizing the Key Busine resportation to execute a municipal agreen ting qualifying bridges on public roads eve y Council of the City of Charlotte and the I	nent with ery two

#### CERTIFICATION

of Transportation and Clerk of this Municipality are hereby empowered to sign and execute the

I, Stephanie C. Kelly, City Clerk of the City of Charlotte, North Carolina, DO HEREBY CERTIFY that the foregoing is a true and exact copy of a Resolution adopted by the City Council of the city of Charlotte, North Carolina, in regular session convened on the 8<sup>th</sup> day March, 2010, the reference having been made in Minute Book 130, and recorded in full in Resolution Book 42, Page 411.

WITNESS my hand and the corporate seal of the City of Charlotte, North Carolina, this the 1th day of March (1016)

#### CHARLOTTE CITY COUNCIL

### Resolution Authorizing Sale of Personal Property by Public Auction

Whereas, North Carolina G.S. 160A-270(b) allows the City Council to sell personal property at public auction upon adoption of a resolution authorizing the appropriate official to dispose of the property at public auction and;

Whereas, the City Manager has recommended that the property listed on the attached Exhibit A be declared as surplus and sold at public auction; now therefore,

Be it resolved, by the Charlotte City Council that the City Manager or his designee is authorized to sell by public auctions on April 17, 2010 at 10:00 a.m. the surplus property described on Exhibit A, and on April 24, 2010 at 10:00 a.m. the police unclaimed property items (no exhibit required), at the City-County Asset Recovery and Disposal facility, 3301 Rotary Drive, Charlotte, North Carolina, as per the terms and conditions as specified in the Auctioneer Services contract approved by this City Council and in accordance with G.S. 160A-270(b). The terms of the sale shall be net cash. The City Manager or his designee is directed to publish at least once and not less than ten days before the date of the auction, a copy of this resolution or a notice summarizing its content as required by North Carolina General Statute 160A-270(b).

#### CERTIFICATION

I, Stephanie C. Kelly, City Clerk of the City of Charlotte, North Carolina, DO HEREBY CERTIFY that the foregoing is a true and exact copy of a Resolution adopted by the City Council of the city of Charlotte, North Carolina, in regular session convened on the 8<sup>th</sup> day March, 2010, the reference having been made in Minute Book 130, and recorded in full in Resolution Book 42, Page 412.

WITNESS my hand and the corporate seal of the City of Gharlotte, North Carolina, this the 1

anthree DIN

enhanie C Kelly CMC City Cle

RESOLUTION DECLARING AN INTENT TO ABANDON AND CLOSE a portion of a 10-foot alleyway between Spruce Street and South Mint Street in the City of Charlotte, Mecklenburg County, North Carolina

Whereas, Greater Galilee Baptist Church has filed a petition to close a portion of a 10-foot alleyway between Spruce Street and South Mint Street in the City of Charlotte; and

Whereas, a portion of a 10-foot alleyway between Spruce Street and South Mint Street lies within the Wilmore Community beginning at the southeastern most corner of a property currently owned by Clarence Wall, Larry Sarratt, and Galilee Baptist Church (PID #11907138) and continuing west along the boundary of the above said property as a 10-foot wide alleyway for approximately 114 feet to its terminus at the southwestern most corner of a property currently owned by Greater Galilee Church and consisting of 1,132 square feet, as shown in the map marked "Exhibit A" and is more particularly described by metes and bounds in the document marked "Exhibit B" all of which are available for inspection in the office of the City Clerk, City Hall, Charlotte, North Carolina; and

Whereas, the procedure for closing streets and alleys as outlined in North Carolina General Statutes, Section 160A-299, requires that City Council first adopt a resolution declaring its intent to close the street and calling a public hearing on the question; said statute further requires that the resolution shall be published once a week for two successive weeks prior to the hearing, and a copy thereof be sent by registered or certified mail to all owners of property adjoining the street as shown on the county tax records, and a notice of the closing and public hearing shall be prominently posted in at least two places along said street or alley.

Now, therefore, be it resolved, by the City Council of the City of Charlotte, at its regularly scheduled session of March 8, 2010, that it intends to close a portion of a 10-foot alleyway between Spruce Street and South Mint Street and that the said street (or portion thereof) being more particularly described on a map and calls a public hearing on the question to be held at 7:00pm on Monday, the 12<sup>th</sup>, day of April 2010, in CMGC meeting chamber, 600 East 4<sup>th</sup> Street, Charlotte, North Carolina.

The City Clerk is hereby directed to publish a copy of this resolution in the Mecklenburg Times once a week for two successive weeks next preceding the date fixed here for such hearing as required by G.S. 160A-298 CERTIFICATION

I, Stephanie C. Kelly, City Clerk of the City of Charlotte, North Carolina, DO HEREBY CERTIFY that the foregoing is a true and exact copy of a Resolution adopted by the City Council of the city of Charlotte, North Carolina, in regular session convened on the 8<sup>th</sup> day March, 2010, the reference having been made in Minute Book 130, and recorded in full in Resolution Book 42, Page 413.

WITNESS my hand and the corporate seal of the City of Charlotte, North Carolina.

### A RESOLUTION AUTHORIZING THE REFUND OF PROPERTY TAXES

Reference is made to the schedule of "Taxpayers and Refunds Requested" attached to the Docket for consideration of the City Council. On the basis of that schedule, which is incorporated herein, the following facts are found:

- 1. The City-County Tax Collector has collected property taxes from the taxpayers set out on the list attached to the Docket.
- 2. The City-County Tax Collector has certified that those taxpayers have made proper demand in writing for refund of the amounts set out on the schedule within the required time limits.
- 3. The amounts listed on the schedule were collected through either a clerical or assessor error.

NOW, THEREFORE, BE RESOLVED by the City Council of the City of Charlotte, North Carolina, in regular session assembled this 8th day of March, 2010 that those taxpayers listed on the schedule of "Taxpayers and Refunds Requested" be refunded in the amounts therein set up and that the schedule and this resolution be spread upon the minutes of this meeting.

#### CERTIFICATION

I, Stephanie C. Kelly, City Clerk of the City of Charlotte, North Carolina, DO HEREBY CERTIFY that the foregoing is a true and exact copy of a Resolution adopted by the City Council of the city of Charlotte, North Carolina, in regular session convened on the 8<sup>th</sup> day March, 2010, the reference having been made in Minute Book 130, and recorded in full in Resolution Book 42, Pages (414-415).

WITNESS my hand and the corporate seal of the City of Charlotte, North Carolina, this the 14th day of March, 2010

Stephanie C. Kelly, CMC, C

## March 8, 2010 Resolution Book 42, Page 415

# TAXPAYERS AND REFUNDS REQUESTED (Clerical Error)

NAME	A	MOUNT
FIFTH THIRD BANK	\$	1,390.93
COVENANT PROMISE LLC	•	1,333.15
NATIONAL CITY MORTGAGE		355.56
WASHINGTON MUTUAL LOANS		132.99
MILL VALLEY HOMEOWNERS ASSOC INC THE		27.25
KEEBLER COMPANY		4,046.85
COUNTRYWIDE TAX SERVICE CORP		76.13
GENERAL ELECTRIC CAPITAL CORP - LSD EQ -PROPERTY TAX		5,691.33
HEIFNER-ROGERS LLC		240.36
HUNT, NIOTA G		12.84
CSV COMMERCIAL LOFTS CONDO OWNERS ASSOCIATION INC		956.75
VALU TREE R/E TAX SERVICE		126.57
BLOCK, JARED G		351.75
PLATT, WILLIAM W JR		798.48
SEIGLE 60 LLC		5,586.19
SMITH, WILLIAM D	•	154.57
HINTON, A E		17.75
FUNDERBURK, CALDWELL JR		2.04
MARKETING INSITES INC		70.84
UNITED MATERIALS, INC		161.02
TRYON TOWER LLC		2,791.70
HUNT, ROBERT J	,	23.62
INTEGRATED ID SYSTEMS INC		44.45
HALO TECHNOLOGIES INC		395.49
CHARLOTTE CITY CLUB INC		2,198.78
DOERRE CONSTRUCTION CO LLC		4,323.43
HASKELL, ELAINE TATSIS		908.95
PLATT, WILLIAM W JR		136.86
SWARINGEN LARRY F		71.49
GRANT THORNTON LLP		4,607.22
GENERAL MOTORS CORPORATION TAX STAFF - MC 482-C14-C66		1,016.43
SPECIAL SERVICE FREIGHT COMPANY OF THE CAROLINAS		21.84
CHASE HOME FINANCE LLC		22.02
WOOD, CHRISTOPHER O		21.97
DOERRE CONSTRUCTION CO LLC		41.44
SHARON MEDICAL ASSOCIATES PC		7,26
DELIAS RETAIL COMPANY #272		6.64
KO SUSHI		54.40
GREER, JAMES STEWART		2,629.61
FAUST, MATTHEW S		631.55
VALU TREE REAL ESTATE TAX SERVICES		227.01
TOTAL	\$	41,715.51

## A RESOLUTION AUTHORIZING THE REFUND OF CERTAIN BUSINESS PRIVILEGE LICENSES

Reference is made to the schedule of "Business Privilege License Refunds Requested" attached to the Docket for consideration of the City Council. On the basis of that schedule, which is incorporated herein, the following facts are found:

- 1. The City-County Tax Collector has collected certain taxes from the taxpayers set out on the list attached to the Docket.
- 2. The City-County Tax Collector has certified that those taxpayers have made proper demand in writing for refund of the amounts set out on the schedule within the required time limits.
- 3. The amounts listed on the schedule were collected through either a clerical or assessor error.

NOW, THEREFORE, BE RESOLVED by the City Council of the City of Charlotte, North Carolina, in regular session assembled this 8th day of March 2010 that those taxpayers listed on the schedule of "Business Privilege License Refunds Requested" be refunded in the amounts therein set up and that the schedule and this resolution be spread upon the minutes of this meeting.

#### CERTIFICATION

I, Stephanie C. Kelly, City Clerk of the City of Charlotte, North Carolina, DO HEREBY CERTIFY that the foregoing is a true and exact copy of a Resolution adopted by the City Council of the city of Charlotte, North Carolina, in regular session convened on the 8<sup>th</sup> day March, 2010, the reference having been made in Minute Book 130, and recorded in full in Resolution Book 42, Pages (416-417).

WITNESS my hand and the corporate seal of the City of Charlotte, North Carolina, this the 11th day of March, 2010

### A RESOLUTION AUTHORIZING CONDEMNATION PROCEEDINGS FOR THE ACQUISITION OF CERTAIN REAL PROPERTY

WHEREAS, the City Council of the City of Charlotte finds as a fact that it is necessary to acquire certain property as indicated below for the HARRISBURG AND ROBINSON CHURCH ROADS 16" WATER MAIN PROJECT; and

WHEREAS, the City either in good faith has undertaken to negotiate for the purchase of this property but has been unable to reach an agreement with the owners for the purchase price or, after reasonable diligence, has been unable to negotiate a purchase price;

NOW, THEREFORE, BE IT RESOLVED by the City Council of The City of Charlotte, that condemnation proceedings are hereby authorized to be instituted against the property indicated below, under the authority and procedures of the laws of the State of North Carolina:

#### PROPERTY DESCRIPTION:

Amount necessary for the HARRISBURG AND ROBINSON CHURCH ROADS 16" WATER MAIN PROJECT and estimated to be approximately 8,972 square feet (.206 acre) of temporary construction easement and any additional property or interest as the City may determine to complete the Project, as it relates to Tax Parcel Nos.: 108-064-91 and 108-064-97, said property currently owned by KINGSTREE HOMEOWNERS ASSOCIATION, INC., Any Other Parties in Interest, or the owners' successor-in-interest.

#### ESTIMATED JUST COMPENSATION:

Such estimated just compensation as may be determined based upon the takings required by the final construction plans.

IT IS FURTHER RESOLVED that the estimated just compensation for the property is hereby authorized to be deposited in the Office of the Clerk of Superior Court, Mecklenburg County, North Carolina, together with the filing of the Complaint and Declaration of Taking.

#### CERTIFICATION

I, Stephanie C. Kelly, City Clerk of the City of Charlotte, North Carolina, DO HEREBY CERTIFY that the foregoing is a true and exact copy of a Resolution adopted by the City Council of the city of Charlotte, North Carolina, in regular session convened on the 8<sup>th</sup> day March, 2010, the reference having been made in Minute Book 130, and recorded in full in Resolution Book 42, Page 418.

WITNESS my hand and the corporate seal of the City of Charlotte, North Carolina this the 1

March 8, 2010 Resolution Book 42, Page 419

## A RESOLUTION AUTHORIZING CONDEMNATION PROCEEDINGS FOR THE ACQUISITION OF CERTAIN REAL PROPERTY

WHEREAS, the City Council of the City of Charlotte finds as a fact that it is necessary to acquire certain property as indicated below for the HARRISBURG AND ROBINSON CHURCH ROADS 16" WATER MAIN PROJECT; and

WHEREAS, the City either in good faith has undertaken to negotiate for the purchase of this property but has been unable to reach an agreement with the owners for the purchase price or, after reasonable diligence, has been unable to negotiate a purchase price;

NOW, THEREFORE, BE IT RESOLVED by the City Council of The City of Charlotte, that condemnation proceedings are hereby authorized to be instituted against the property indicated below, under the authority and procedures of the laws of the State of North Carolina:

#### PROPERTY DESCRIPTION:

Amount necessary for the HARRISBURG AND ROBINSON CHURCH ROADS 16" WATER MAIN PROJECT and estimated to be approximately 4,938 square feet (.113 acre) of utility easement and temporary construction easement and any additional property or interest as the City may determine to complete the Project, as it relates to Tax Parcel No.: 108-064-98, said property currently owned by KINGSTREE HOMEOWNERS ASSOCIATION, INC., Any Other Parties in Interest, or the owners' successor-in-interest.

#### ESTIMATED JUST COMPENSATION:

Such estimated just compensation as may be determined based upon the takings required by the final construction plans.

IT IS FURTHER RESOLVED that the estimated just compensation for the property is hereby authorized to be deposited in the Office of the Clerk of Superior Court, Mecklenburg County, North Carolina, together with the filing of the Complaint and Declaration of Taking.

#### CERTIFICATION

I, Stephanie C. Kelly, City Clerk of the City of Charlotte, North Carolina, DO HEREBY CERTIFY that the foregoing is a true and exact copy of a Resolution adopted by the City Council of the city of Charlotte, North Carolina, in regular session convened on the 8<sup>th</sup> day March, 2010, the reference having been made in Minute Book 130, and recorded in full in Resolution Book 42, Page 419.

WITNESS my hand and the corporate seal of the Lity

Stephanie C. Kelly, CMC, City Cler

of Charlotte, North Cafolina, this the

### A RESOLUTION AUTHORIZING CONDEMNATION PROCEEDINGS FOR THE ACQUISITION OF CERTAIN REAL PROPERTY

WHEREAS, the City Council of the City of Charlotte finds as a fact that it is necessary to acquire certain property as indicated below for the STATESVILLE ROAD WIDENING (I-85 to SUNSET) PROJECT; and

WHEREAS, the City either in good faith has undertaken to negotiate for the purchase of this property but has been unable to reach an agreement with the owners for the purchase price or, after reasonable diligence, has been unable to negotiate a purchase price;

NOW, THEREFORE, BE IT RESOLVED by the City Council of The City of Charlotte, that condemnation proceedings are hereby authorized to be instituted against the property indicated below, under the authority and procedures of the laws of the State of North Carolina:

#### PROPERTY DESCRIPTION:

Amount necessary for the STATESVILLE ROAD WIDENING (I-85 to SUNSET) PROJECT and estimated to be approximately 4,121 square feet (.095 acre) of fee-simple, storm drainage easement, and temporary construction easement and any additional property or interest as the City may determine to complete the Project, as it relates to Tax Parcel Nos.: 045-302-06 and 045-302-05 said property currently owned by PAUL B. STEWART (a/k/a "Paul Barnes Stewart") and wife, JEAN B. STEWART (a/k/a "Jean Brown Stewart"), Any Other Parties in Interest, or the owners' successor-in-interest.

## ESTIMATED JUST COMPENSATION:

Such estimated just compensation as may be determined based upon the takings required by the final construction plans.

IT IS FURTHER RESOLVED that the estimated just compensation for the property is hereby authorized to be deposited in the Office of the Clerk of Superior Court, Mecklenburg County, North Carolina, together with the filing of the Complaint and Declaration of Taking.

#### CERTIFICATION

I, Stephanie C. Kelly, City Clerk of the City of Charlotte, North Carolina, DO HEREBY CERTIFY that the foregoing is a true and exact copy of a Resolution adopted by the City Council of the city of Charlotte, North Carolina, in regular session convened on the 8<sup>th</sup> day March, 2010, the reference having been made in Minute Book 130, and recorded in full in Resolution Book 42, Page 420.

WITNESS my hand and the corporate seal of the City of Charlotte, North Carolina, this the 11th day of March 2010