A RESOLUTION AUTHORIZING THE REFUND OF PROPERTY TAXES

Reference is made to the schedule of "Taxpayers and Refunds Requested" attached to the Docket for consideration of the City Council. On the basis of that schedule, which is incorporated herein, the following facts are found:

- The City-County Tax Collector has collected property taxes from the taxpayers set out on the list attached to the Docket.
- The City-County Tax Collector has certified that those taxpayers have made proper demand in writing for refund of the amounts set out on the schedule within the required time limits.
- The amounts listed on the schedule were collected through either a clerical or assessor error.

NOW, THEREFORE, BE RESOLVED by the City Council of the City of Charlotte, North Carolina, in regular session assembled this 28th day of August, 2006 that those taxpayers listed on the schedule of "Taxpayers and Refunds Requested" be refunded in the amounts therein set up and that the schedule and this resolution be spread upon the minutes of this meeting.

CERTIFICATION

I, Brenda R. Freeze, City Clerk of the City of Charlotte, North Carolina, DO HEREBY CERTIFY that the foregoing is a true and exact copy of a Resolution adopted by the City Council of the City of Charlotte, North Carolina, in regular session convened on the 28th day of August, 2006, the reference having been made in Minute Book 124, and recorded in full in Resolution Book 40, Page(s) 248-249.

WITNESS my hand and the corporate seal of the City of Charlotte, North Carolina, this the 28th day of August, 2006.

TAXPAYERS AND REFUNDS REQUESTED (Clerical Error)

	Name	Refu	nd Amount
2006-009205	PAPPAS DINO MIKE	\$	123.25
2006-009206	PAPPAS DINO MIKE		123.25
2006-009207	PAPPAS DINO MIKE		123.25
2006-009210	SOUTHERN KOREAN PRESBYTERIAN		3,426.87
2006-009211	PAPPAS TOMMY		123.25
2006-009212	PAPPAS TOMMY		123.25
2006-009213	PAPPAS TOMMY		123.25
2005-009166	GARNER CRAYMON L JR		62.16
2005-009195	MARKOVICH MICHAEL M		35.28
2006-009220	WATSON MONICA M		13.02
2006-009221	WATSON MONICA M		13.02
2006-009222	WATSON MONICA M		13.02
2006-009223	ROBINSON JOEL D		82.32
2006-009224	ROBINSON JOEL D		82.32
2006-009225	ROBINSON JOEL D		82.32
2006-009227	NATIONAL DIAGNOSTICS INC		386.96
2006-009228	BHARTI BRAJESH		360.36
	Total	\$	5,297.15

ACTION A

RESOLUTION

MEETING OF THE Charlotte City Council
HELD ON August 28, 2006
The following resolution was introduced by,
seconded by, read in full, considered
and adopted.
RESOLUTION AUTHORIZING, ADOPTING, APPROVING, ACCEPTING AND
RATIFYING THE EXECUTION OF THE GRANT AGREEMENTS FOR PROJECT
NUMBERS 3-37-0012-54 BETWEEN THE UNITED STATES OF
AMERICA AND _ THE CITY OF CHARLOTTE, NORTH CAROLINA
BE IT RESOLVED, by the CITY COUNCIL OF THE CITY OF CHARLOTTE, NORTH CAROLINA
SECTION 1. That said <u>City Council</u> hereby
authorizes, adopts, approves, accepts and ratifies the execution of
a Grant Agreement between the Federal Aviation Administration on
behalf of the United States of America and the City of Charlotte,
North Carolina
SECTION 2. That the Execution of said Grant Agreement in
quadruplicate on behalf of said <u>City Council</u> by
T. J. Orr , Aviation Director and the impression of
the official seal of the <u>City of Charlotte</u> and the attestation
by Brenda Freeze ; City Clerk is
hereby authorized, adopted, approved, accepted and ratified.
SECTION 3. That the Aviation Director is hereby
authorized to execute payment requests under these Grant Agreements
on behalf of said City of Charlotte .

CERTIFICATION

I, Brenda R. Freeze, City Clerk of the City of Charlotte, North Carolina, DO HEREBY CERTIFY that the foregoing is a true and exact copy of a Resolution adopted by the City Council of the City of Charlotte, North Carolina, in regular session convened on the 28th day of August, 2006, the reference having been made in Minute Book 123, and recorded in full in Resolution Book 40, Page(s) 250-251.

WITNESS my hand and the corporate seal of the City of Charlotte, North Carolina, this the 29th day of August, 2006.

-	200	-	570	-
A .	0.00	T (TAL	A
7.7	4	1	NTA	27

RESOLUTION

EXTRACT FROM THE MINUTES OF A regular
MEETING OF THE Charlotte City Council
HELD ON August 28, 2006
The following resolution was introduced by,
seconded by, considered and adopted.
RESOLUTION AUTHORIZING, ADOPTING, APPROVING, ACCEPTING AND
RATIFYING THE EXECUTION OF THE REIMBURSABLE AGREEMENTS SO-0703-07P
AND SO-0704-07P BETWEEN THE UNITED STATES OF AMERICA ANDTHE CITY
OF CHARLOTTE, NORTH CAROLINA
BE IT RESOLVED, by the CITY COUNCIL of THE CITY OF CHARLOTTE, NORTH CAROLINA
SECTION 1. That saidCity Council hereby
authorizes, adopts, approves, accepts and ratifies the execution of
the Reimbursable Agreements between the Federal Aviation
Administration on behalf of the United States of America and $\underline{\text{the}}$
City of Charlotte, North Carolina
SECTION 2. That the Execution of said Reimbursable
Agreements in triplicate on behalf of said _City Council by
T. J. Orr, Aviation Director and the impression of the
official seal of the <u>City of Charlotte</u> and the attestation by
Brenda Freeze ; City Clerk is hereby authorized, adopted,
approved, accepted and ratified.
SECTION 3. That upon receipt of requests by the Aviation

Director , the Finance Director is hereby authorized to issue

checks in payment of the amounts to be disbursed under these

Reimbursable Agreements on behalf of said City of Charlotte

CERTIFICATION

I, Brenda R. Freeze, City Clerk of the City of Charlotte, North Carolina, DO HEREBY CERTIFY that the foregoing is a true and exact copy of a Resolution adopted by the City Council of the City of Charlotte, North Carolina, in regular session convened on the 28th day of August, 2006, the reference having been made in Minute Book 123, and recorded in full in Resolution Book 40, Page(s) 252-253.

WITNESS my hand and the corporate seal of the City of Charlotte, North Carolina, this the 29th day of August, 2006.

RESOLUTION REGARDING PROPOSED DECLARATION OF WITHDRAWAL

WHEREAS, The Housing Authority of the City of Charlotte, NC has submitted to the City of Charlotte a proposed Declaration of Withdrawal of Dedication regarding a 10-foot alleyway running off of East 16th Street as depicted on a survey attached hereto as Exhibit A; and recorded in the Mecklenburg County Registry of Deeds Office in Map Book 230, Page 3, East End.

WHEREAS, pursuant to G.S. 136-95, the Property owners have requested that the City adopt a resolution indicating that the dedicated described in the proposed declaration of withdrawal is not part of a street plan adopted under G.S. 136-66.2

NOW, THEREFORE, BE IT RESOLVED by the City Council of the City of Charlotte, North Carolina that the street depicted on Exhibit A attached hereto is not part of a street plan adopted under G.S. 136-66.2.

BE IT FURTHER RESOLVED that a certified copy of this Resolution be filed in the Office of the Register of Deeds for Mecklenburg County, North Carolina.

CERTIFICATION

I, Brenda R. Freeze, City Clerk of the City of Charlotte, North Carolina, DO HEREBY CERTIFY that the foregoing is a true and exact copy of a Resolution adopted by the City Council of the City of Charlotte, North Carolina, in regular session convened on the 28th day of August, 2006, the reference having been made in Minute Book 124, and recorded in full in Resolution Book 40, Page 254.

WITNESS my hand and the corporate seal of the City of Charlotte, North Carolina, this the 28th day of August, 2006.

Brenda R. Freeze, CMC.

City Clark

STATE OF NORTH CAROLINA COUNTY OF MECKLENBURG

PROPOSED DECLARATION OF WITHDRAWAL

TO THE MEMBERS OF THE CITY COUNCIL OF THE CITY OF CHARLOTTE, MECKLENBURG COUNTY, NORTH CAROLINA

The HOUSING AUTHORITY OF THE CITY OF CHARLOTTE, N.C. and its Ground Lessee SEIGLE 60, LLC (the "petitioners") respectfully file this petition and request that a portion of an unused 10' alley located in the East End Subdivision on 16th Street, lying approximately 150.55 feet from the intersection from 16th Street and Seigle Avenue as shown on a survey attached hereto as Exhibit A and more particularly described by a metes and bounds legal description as shown on the survey and made a part hereof as Exhibit B, be withdrawn from public dedication in accordance with the provisions of Chapter 136, Section 96 of the General Statutes of North Carolina.

The alley was dedicated under a plat, dated September 26, 1907, and recorded in the Mecklenburg County Register of Deeds Office in Map Book 230 at Page 3. After an extensive search of records affecting the property, no record of acceptance by the City of Charlotte was found and a 1970 tax map showed the alley closed. Pursuant to N.C.G.S. 136-96, the alley is presumptively abandoned.

This proposed declaration of withdrawal is needed to incorporate a portion of the alley right of way into adjacent property owned by the petitioners for a proposed low-income multifamily housing development project.

In further support of this Petition, your petitioners respectfully allege that:

- 1. The petitioners own all property adjacent to that portion of alley to be withdrawn.
- 2. The withdrawal from public dedication of the alley located on 16th Street near Seigle Avenue is not contrary to the public interest.
- 3. The dedication described in this proposed declaration of withdrawal is not part of a street plan adopted under N.C.G.S. 136-66.2
- 4. No individual, partnership or corporation owning property in the vicinity of 16th Street near Seigle Avenue or in the subdivision in which it is located will be deprived of reasonable means of ingress and egress to his, her or its property by virtue of

the withdrawal.

- 5. No portion of the alley previously dedicated or conveyed by the dedicator was for street or highway purposes nor necessary to afford convenient ingress or egress to any lot or parcel of land sold and conveyed by the dedicator of such street or highway.
- 6. To the best of our knowledge, the alley has not been previously accepted by the North Carolina Department of Transportation or the City of Charlotte for maintenance.

WHEREFORE, petitioners respectfully request the City Council of the City of Charlotte approve this Petition to withdraw the alley from public dedication.

Respectfully submitted the 1st day of August, 2006

HOUSING AUTHORITY OF THE CITY OF CHARLOTTE, N.C. a public body corporate and politic

By its Attorney:

Catherine P. Liu

The Banks Law Firm, P. A.

P.O. Box 14350

Research Triangle Park, North Carolina 27709

Telephone: (919) 474-9137 ext. 239

Facsimile: (919) 474-9537

August 28, 2006 Resolution Book 40, Page 254c

WHEREFORE, petitioners respectfully request the City Council of the City of Charlotte approve this Petition to withdraw the alley from public dedication.

Respectfully submitted the __/S+__ day of August, 2006

SEIGLE 60, LLC, a North Carolina limited liability company

these of

By its Attorney:

Denise L. Presley
The Brockmann Law Firm, P.C.

8037 Corporate Center Drive, Suite 100

Charlotte, North Carolina 28226

Telephone: (704)541-5779 Facsimile: (704)542-9735




EXHIBIT B

LYING AND BEING in the City of Charlotte, Mecklenburg County, North Carolina and particularly described as follows:

BEGINNING at a PK Nail found at the intersection of the northwesterly margin of Seigle Avenue (50' public right- of- way) and the northeasterly margin of East 16th Street (50' public right-of-way) thence with the northeasterly margin of East 16th Street North 57-00-00 West 239.78' (passing iron pipes at 150.55' and 160.57', corners of an unused 10' alley, per Map Book 230, Page 3) to an Iron Pipe found at the southerly corner of the property of Patricia G. Newton (Deed Book 7075, Page 108); thence with the southeasterly line of Newton, North 32-44-31 East 149.34 feet to an Iron Pipe found at the corner of Lots 9, 15, 14 and 8, Block 20, the westerly corner of Florine B. Dennis (Deed Book 7541, Page 480), thence with, southwesterly line of Dennis South 56-45-22 East 49.79 feet to an Iron Pin set; thence continuing with the property of Dennis (Deed Book 17808, Page 630) South 58-19-30 East 30.09 feet to an Iron Pipe set on the northwesterly margin of 10' alley, the southerly corner of Dennis; thence, South 59-00-16 East 10.02 feet to an Iron Pin set on the southerly margin of aforementioned 10' alley, a corner of Haim Azizy (Deed Book 18576, Page 63); thence with the line of Azizy, Habitat for Humanity (Deed Book 10314, Page 97) and Abena Onyina Antwi and Kofi Antwi (Deed Book 10697, Page 801) South 56-56-02 East 150.55' to an Iron Pin set at the back of concrete walk on the northwesterly margin of Seigle Avenue; thence, with the margin of Seigle Avenue South 33-00-00 West 150.00 feet to the Beginning (passing an Iron Pin at 3.07 feet), containing 35,970 square feet, more or less, and being Lots 1,2,3,7 and 8 and a portion of 10' alley, Block 20 of East End Subdivision as recorded in Map Book 230, Page 3, all as shown on ALTA/ACSM LAND TITLE SURVEY by Andrew G. Zoutewelle, L-3089, dated February 3, 2006.

TOGETHER WITH any and all right, title, and interest, if any, in and to that portion of the 10' alley lying between the said Lots 1-3 and the said Lot 7 in Block 20 of East End as depicted on plat recorded in Map Book 230, Page 3, Mecklenburg County Public Registry.

Note: Map Book 230, Page 3 is attached.

RESOLUTION REGARDING PROPOSED DECLARATION OF WITHDRAWAL

WHEREAS, The Housing Authority of the City of Charlotte, NC has submitted to the City of Charlotte a proposed Declaration of Withdrawal of Dedication regarding a 10-foot alleyway running off of East 16th Street as depicted on a survey attached hereto as Exhibit A; and recorded in the Mecklenburg County Registry of Deeds Office in Map Book 230, Page 3, East End.

WHEREAS, pursuant to G.S. 136-95, the Property owners have requested that the City adopt a resolution indicating that the dedicated described in the proposed declaration of withdrawal is not part of a street plan adopted under G.S. 136-66.2

NOW, THEREFORE, BE IT RESOLVED by the City Council of the City of Charlotte, North Carolina that the street depicted on Exhibit A attached hereto is not part of a street plan adopted under G.S. 136-66.2.

BE IT FURTHER RESOLVED that a certified copy of this Resolution be filed in the Office of the Register of Deeds for Mecklenburg County, North Carolina.

CERTIFICATION

I, Brenda R. Freeze, City Clerk of the City of Charlotte, North Carolina, DO HEREBY CERTIFY that the foregoing is a true and exact copy of a Resolution adopted by the City Council of the City of Charlotte, North Carolina, in regular session convened on the 28th day of August, 2006, the reference having been made in Minute Book 124, and recorded in full in Resolution Book 40, Page 254.

WITNESS my hand and the corporate seal of the City of Charlotte, North Carolina, this the 28th day of August, 2006.

North Carolina Governor's Highway Safety Program Local Governmental Resolution Form GHSP-02-A

WHEREAS, the City of Charlotte (herein called the "Agency") has completed an application contract for traffic safety funding; and that the Charlotte City Council (herein called the "Governing Body") has thoroughly considered the problem identified and has reviewed the project as described in the contract;

THEREFORE, NOW BE IT RESOLVED BY THE CHARLOTTE CITY COUNCIL IN OPEN MEETING ASSEMBLED IN THE CITY OF CHARLOTTE, NORTH CAROLINA, THIS 28TH DAY OFAUGUST, 2006, AS FOLLOWS:

- That the project referenced above is in the best interest of the Governing Body and the general public; and
- 2. That Capt. David Haggist is authorized to file, on behalf of the Governing Body, an Application contract in the form prescribed by the Governor's Highway Safety Program in the amount of \$53,724 to be made to the Governing Body to assist in defraying the cost of the project described in the contract application; and
- That the Governing Body als formally appropriated the cash contribution of \$17,908 as required by the project contract; and
- 4. That the Project Director designated in the application contract shall furnish or make arrangement for other appropriate persons to furnish such information, data, documents and reports as required by the contract, if approved, or as may be required by the Governor's Highway Safety Program; and
- That certified copies of this resolution be included as part of the contract referenced above; and
- 6. That this resolution shall take effect immediately upon its adoption DONE AND ORDERED in open meeting by Mayor Pat McCrory

DATE: August 28, 2006

ATTESTED BY Brenda Freeze

CERTIFICATION

I, Brenda R. Freeze, City Clerk of the City of Charlotte, North Carolina, DO HEREBY CERTIFY that the foregoing is a true and exact copy of a Resolution adopted by the City Council of the City of Charlotte, North Carolina, in regular session convened on the 28th day of August, 2006, the reference having been made in Minute Book 124, and recorded in full in Resolution Book 40, Page(s) 255-256.

WITNESS my hand and the corporate seal of the City of Charlotte, North Carolina, this the 28th day of August, 2006.

A RESOLUTION AUTHORIZING CONDEMNATION PROCEEDINGS FOR THE ACQUISITION OF CERTAIN REAL PROPERTY

WHEREAS, the City Council of the City of Charlotte finds as a fact that it is necessary to acquire certain property as indicated below for BRIAR CREEK RELIEF SEWER-PH. I PROJECT; and

WHEREAS, the City either in good faith has undertaken to negotiate for the purchase of this property but has been unable to reach an agreement with the owners for the purchase price or, after reasonable diligence, has been unable to negotiate a purchase price;

NOW, THEREFORE, BE IT RESOLVED by the City Council of The City of Charlotte, that condemnation proceedings are hereby authorized to be instituted against the property indicated below, under the authority and procedures of the laws of the State of North Carolina:

PROPERTY DESCRIPTION:

Amount necessary for the BRIAR CREEK RELIEF SEWER-PH. I PROJECT and estimated to be approximately 3,843 square feet (.088 acre) of sanitary sewer easement and temporary construction easement and any additional property or interest as the City may determine to complete the Project, as it relates to Tax Parcel No. 175-111-85, said property currently owned by SAMUEL R. SHIREY and wife, LAURA H. SHIREY; JILL JEWETT, Trustee; MARINE MIDLAND MORTGAGE CORPORATION, Beneficiary, and Any Other Parties in Interest, or the owners' successor-in-interest.

ESTIMATED JUST COMPENSATION:

Such estimated just compensation as may be determined based upon the takings required by the final construction plans.

IT IS FURTHER RESOLVED that the estimated just compensation for the property is hereby authorized to be deposited in the Office of the Clerk of Superior Court, Mecklenburg County, North Carolina, together with the filing of the Complaint and Declaration of Taking.

CERTIFICATION

I, Brenda R. Freeze, City Clerk of the City of Charlotte, North Carolina, DO HEREBY CERTIFY that the foregoing is a true and exact copy of a Resolution adopted by the City Council of the City of Charlotte, North Carolina, in regular session convened on the 28th day of August, 2006, the reference having been made in Minute Book 124, and recorded in full in Resolution Book 40, Page 257.

WITNESS my hand and the corporate seal of the City of Charlotte, North Carolina, this the 28th day of August, 2006.

A RESOLUTION AUTHORIZING CONDEMNATION PROCEEDINGS FOR THE ACQUISITION OF CERTAIN REAL PROPERTY

WHEREAS, the City Council of the City of Charlotte finds as a fact that it is necessary to acquire certain property as indicated below for BRIAR CREEK RELIEF SEWER-PH. I PROJECT; and

WHEREAS, the City either in good faith has undertaken to negotiate for the purchase of this property but has been unable to reach an agreement with the owners for the purchase price or, after reasonable diligence, has been unable to negotiate a purchase price;

NOW, THEREFORE, BE IT RESOLVED by the City Council of The City of Charlotte, that condemnation proceedings are hereby authorized to be instituted against the property indicated below, under the authority and procedures of the laws of the State of North Carolina:

PROPERTY DESCRIPTION:

Amount necessary for the BRIAR CREEK RELIEF SEWER-PH. I PROJECT and estimated to be approximately 6,282 square feet (.144 acre) of sanitary sewer easement and temporary construction easement and any additional property or interest as the City may determine to complete the Project, as it relates to Tax Parcel No. 175-111-67, said property currently owned by SAMUEL R. SHIREY and wife, LAURA H. SHIREY, and Any Other Parties in Interest, or the owners' successor-in-interest.

ESTIMATED JUST COMPENSATION:

Such estimated just compensation as may be determined based upon the takings required by the final construction plans.

IT IS FURTHER RESOLVED that the estimated just compensation for the property is hereby authorized to be deposited in the Office of the Clerk of Superior Court, Mecklenburg County, North Carolina, together with the filing of the Complaint and Declaration of Taking.

CERTIFICATION

I, Brenda R. Freeze, City Clerk of the City of Charlotte, North Carolina, DO HEREBY CERTIFY that the foregoing is a true and exact copy of a Resolution adopted by the City Council of the City of Charlotte, North Carolina, in regular session convened on the 28th day of August, 2006, the reference having been made in Minute Book 124, and recorded in full in Resolution Book 40, Page 258.

WITNESS my hand and the corporate seal of the City of Charlotte, North Carolina, this the 28th day of August, 2006.

A RESOLUTION AUTHORIZING CONDEMNATION PROCEEDINGS FOR THE ACQUISITION OF CERTAIN REAL PROPERTY

WHEREAS, the City Council of the City of Charlotte finds as a fact that it is necessary to acquire certain property as indicated below for BRIAR CREEK RELIEF SEWER-PH. I PROJECT; and

WHEREAS, the City either in good faith has undertaken to negotiate for the purchase of this property but has been unable to reach an agreement with the owners for the purchase price or, after reasonable diligence, has been unable to negotiate a purchase price;

NOW, THEREFORE, BE IT RESOLVED by the City Council of The City of Charlotte, that condemnation proceedings are hereby authorized to be instituted against the property indicated below, under the authority and procedures of the laws of the State of North Carolina:

PROPERTY DESCRIPTION:

Amount necessary for the BRIAR CREEK RELIEF SEWER-PH. I PROJECT and estimated to be approximately 1,888 square feet (.048 acre) of sanitary sewer easement and any additional property or interest as the City may determine to complete the Project, as it relates to Tax Parcel No. 153-105-21, said property currently owned by R. DANIEL WERTS (a/k/a Robert Daniel Werts) and spouse, if any, MECKLENBURG COUNTY TAX COLLECTOR, and Any Other Parties in Interest, or the owners' successor-in-interest.

ESTIMATED JUST COMPENSATION:

Such estimated just compensation as may be determined based upon the takings required by the final construction plans.

IT IS FURTHER RESOLVED that the estimated just compensation for the property is hereby authorized to be deposited in the Office of the Clerk of Superior Court, Mecklenburg County, North Carolina, together with the filing of the Complaint and Declaration of Taking.

CERTIFICATION

I, Brenda R. Freeze, City Clerk of the City of Charlotte, North Carolina, DO HEREBY CERTIFY that the foregoing is a true and exact copy of a Resolution adopted by the City Council of the City of Charlotte, North Carolina, in regular session convened on the 28th day of August, 2006, the reference having been made in Minute Book 124, and recorded in full in Resolution Book 40, Page 259.

WITNESS my hand and the corporate seal of the City of Charlotte, North Carolina, this the 28th day of August, 2006.

A RESOLUTION AUTHORIZING CONDEMNATION PROCEEDINGS FOR THE ACQUISITION OF CERTAIN REAL PROPERTY

WHEREAS, the City Council of the City of Charlotte finds as a fact that it is necessary to acquire certain property as indicated below for the JEFFERSON STORM WATER CAPITAL IMPROVEMENTS-PHASE I PROJECT; and

WHEREAS, the City either in good faith has undertaken to negotiate for the purchase of this property but has been unable to reach an agreement with the owners for the purchase price or, after reasonable diligence, has been unable to negotiate a purchase price;

NOW, THEREFORE, BE IT RESOLVED by the City Council of The City of Charlotte, that condemnation proceedings are hereby authorized to be instituted against the property indicated below, under the authority and procedures of the laws of the State of North Carolina:

PROPERTY DESCRIPTION:

Amount necessary for the JEFFERSON STORM WATER CAPITAL IMPROVEMENTS-PHASE I PROJECT and estimated to be approximately 2,168 square feet (.050 acre) of storm drainage easement, utility easement, and temporary construction easement and any additional property or interest as the City may determine to complete the Project, as it relates to Tax Parcel No. 187-213-19, said property currently owned by NELSON DETWEILER and wife, JILL B. DETWEILER, and Any Other Parties in Interest, or the owners' successor-in-interest.

ESTIMATED JUST COMPENSATION:

Such estimated just compensation as may be determined based upon the takings required by the final construction plans.

IT IS FURTHER RESOLVED that the estimated just compensation for the property is hereby authorized to be deposited in the Office of the Clerk of Superior Court, Mecklenburg County, North Carolina, together with the filing of the Complaint and Declaration of Taking.

CERTIFICATION

I, Brenda R. Freeze, City Clerk of the City of Charlotte, North Carolina, DO HEREBY CERTIFY that the foregoing is a true and exact copy of a Resolution adopted by the City Council of the City of Charlotte, North Carolina, in regular session convened on the 28th day of August, 2006, the reference having been made in Minute Book 124, and recorded in full in Resolution Book 40, Page 260.

WITNESS my hand and the corporate seal of the City of Charlotte, North Carolina, this the 28th day of August, 2006.

A RESOLUTION AUTHORIZING CONDEMNATION PROCEEDINGS FOR THE ACQUISITION OF CERTAIN REAL PROPERTY

WHEREAS, the City Council of the City of Charlotte finds as a fact that it is necessary to acquire certain property as indicated below for the ROZZELLES FERRY ROAD STREETSCAPE PROJECT; and

WHEREAS, the City either in good faith has undertaken to negotiate for the purchase of this property but has been unable to reach an agreement with the owners for the purchase price or, after reasonable diligence, has been unable to negotiate a purchase price;

NOW, THEREFORE, BE IT RESOLVED by the City Council of The City of Charlotte, that condemnation proceedings are hereby authorized to be instituted against the property indicated below, under the authority and procedures of the laws of the State of North Carolina:

PROPERTY DESCRIPTION:

Amount necessary for the ROZZELLES FERRY ROAD STREETSCAPE PROJECT and estimated to be approximately 352 square feet (.008 acre) of sidewalk and utility easement and temporary construction easement and any additional property or interest as the City may determine to complete the Project, as it relates to Tax Parcel No. 069-041-20, said property currently owned by RONALD L. PIERCE; ELONEY S. PIERCE; RANDY P. HELTON, Trustee; AMERICAN COMMUNITY BANK, Beneficiary; MECKLENBURG COUNTY TAX COLLECTOR; TAICHENNA MURRAY, Possible Judgment Creditor; CHARLOTTE-MEKCLENBURG HOSPITAL AUTHORITY, Possible Judgment Creditor, and Any Other Parties in Interest, or the owners' successor-in-interest.

ESTIMATED JUST COMPENSATION:

Such estimated just compensation as may be determined based upon the takings required by the final construction plans.

IT IS FURTHER RESOLVED that the estimated just compensation for the property is hereby authorized to be deposited in the Office of the Clerk of Superior Court, Mecklenburg County, North Carolina, together with the filing of the Complaint and Declaration of Taking.

CERTIFICATION

I, Brenda R. Freeze, City Clerk of the City of Charlotte, North Carolina, DO HEREBY CERTIFY that the foregoing is a true and exact copy of a Resolution adopted by the City Council of the City of Charlotte, North Carolina, in regular session convened on the 28th day of August, 2006, the reference having been made in Minute Book 124, and recorded in full in Resolution Book 40, Page 261.

WITNESS my hand and the corporate seal of the City of Charlotte, North Carolina, this the 28th day of August, 2006.

A RESOLUTION AUTHORIZING CONDEMNATION PROCEEDINGS FOR THE ACQUISITION OF CERTAIN REAL PROPERTY

WHEREAS, the City Council of the City of Charlotte finds as a fact that it is necessary to acquire certain property as indicated below for the ROZZELLES FERRY ROAD STREETSCAPE PROJECT; and

WHEREAS, the City either in good faith has undertaken to negotiate for the purchase of this property but has been unable to reach an agreement with the owners for the purchase price or, after reasonable diligence, has been unable to negotiate a purchase price;

NOW, THEREFORE, BE IT RESOLVED by the City Council of The City of Charlotte, that condemnation proceedings are hereby authorized to be instituted against the property indicated below, under the authority and procedures of the laws of the State of North Carolina:

PROPERTY DESCRIPTION:

Amount necessary for the ROZZELLES FERRY ROAD STREETSCAPE PROJECT and estimated to be approximately 923 square feet (.021 acre) of sidewalk and utility easement and temporary construction easement and any additional property or interest as the City may determine to complete the Project, as it relates to Tax Parcel No. 071-143-05, said property currently owned by LATONYA R. DAVIS and spouse, if any; MECKLENBURG COUNTY TAX COLLECTOR; NORTH CAROLINA DEPARTMENT OF REVENUE; TRUSTEE FOR RICHARD EURY; TRUSTEE FOR TOMMY T. QUICK; UNITED STATES OF AMERICA, and Any Other Parties in Interest, or the owners' successorin-interest.

ESTIMATED JUST COMPENSATION:

Such estimated just compensation as may be determined based upon the takings required by the final construction plans.

IT IS FURTHER RESOLVED that the estimated just compensation for the property is hereby authorized to be deposited in the Office of the Clerk of Superior Court, Mecklenburg County, North Carolina, together with the filing of the Complaint and Declaration of Taking.

CERTIFICATION

I, Brenda R. Freeze, City Clerk of the City of Charlotte, North Carolina, DO HEREBY CERTIFY that the foregoing is a true and exact copy of a Resolution adopted by the City Council of the City of Charlotte, North Carolina, in regular session convened on the 28th day of August, 2006, the reference having been made in Minute Book 124, and recorded in full in Resolution Book 40, Page 262.

WITNESS my hand and the corporate seal of the City of Charlotte, North Carolina, this the 28th day of August, 2006.

RESOLUTION CLOSING A PORTION OF PERIMETER PARKWAY LOCATED BETWEEN PERIMETER WOODS DRIVE AND W.T. HARRIS BOULEVARD IN THE CITY OF CHARLOTTE, MECKLENBURG COUNTY, NORTH CAROLINA

WHEREAS, pursuant to the provisions of Chapter 160A-299 of the General Statutes of North Carolina, the City Council has caused to be published a Resolution of Intent to close a portion of Perimeter Parkway located between Perimeter Woods Drive and W.T. Harris Boulevard which calls for a public hearing on the question and:

WHEREAS, the petitioner has caused a copy of the Resolution of Intent to close a portion of Perimeter Parkway located between Perimeter Woods Drive and W.T. Harris Boulevard to be sent by registered or certified mail to all owners of property adjoining the said street and prominently posted a notice of the closing and public hearing in at least 2 places along said street or alley, all as required by G.S. 160A-299; and

WHEREAS, the petitioner will provide an access easement to Charlotte-Mecklenburg Utilities, BellSouth Telecommunications, Inc., Duke Power Company, Piedmont Natural Gas, and all other owners of existing underground utilities and telecommunications to maintain their facilities as shown on the attached maps marked "Exhibit A-1, A-4, A-5 & A-6".

WHEREAS, the public hearing was held on the 28th day of August, 2006 and City Council determined that the closing of a portion of Perimeter Parkway located between Perimeter Woods Drive and W.T. Harris Boulevard is not contrary to the public interest, and that no individual, firm or corporation owning property in the vicinity thereof will be deprived of reasonable means of ingress and egress to his or its property.

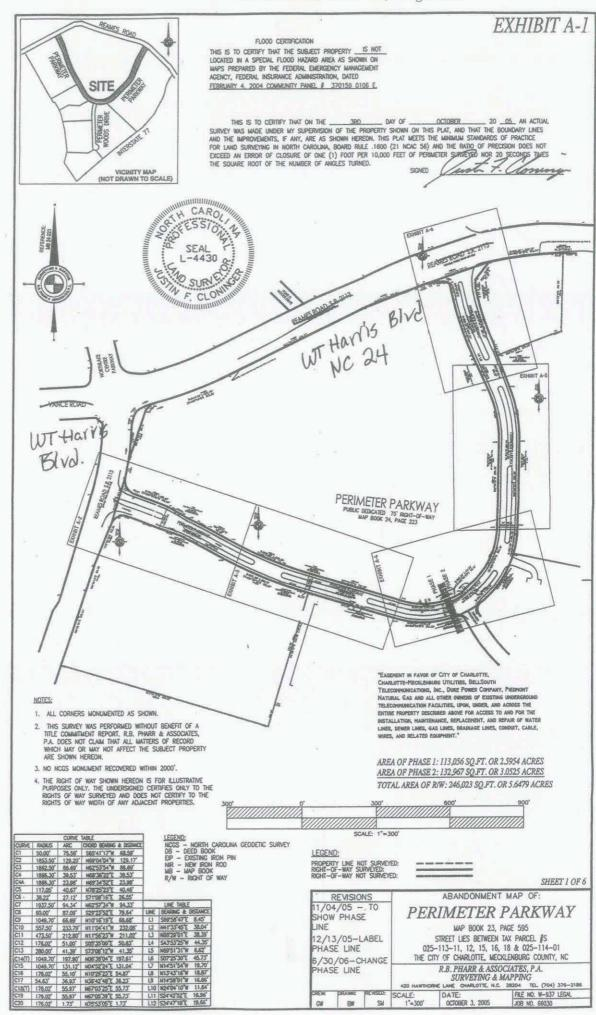
NOW, THEREFORE, BE IT RESOLVED by the City Council of the City of Charlotte, North Carolina at its regularly assembled meeting of August 28, 2006, that the Council hereby orders the closing of a portion of Perimeter Parkway located between Perimeter Woods Drive and W.T. Harris Boulevard in the City of Gharlotte Mecklenburg County, North Carolina as shown in the maps marked "Exhibit A-1, A-4, A-5 & A-6", and is more particularly described by metes and bounds in document marked "Exhibit B and C", both of which are attached hereto and made a part hereof. This abandonment will be contingent upon the petitioner/developer dedicating/recording the right-of-way needed for the realignment of Perimeter Parkway, posting a construction bond to include the cost of the new roadway and City approval of the subdivision plan.

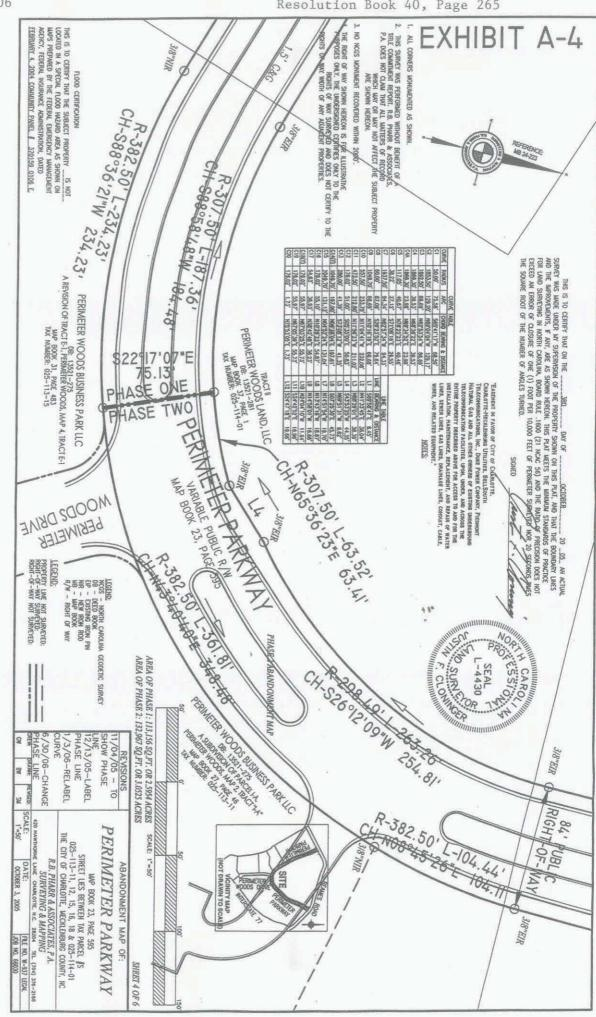
BE IT FURTHER RESOLVED that a certified copy of this Resolution be filed in the Office of the Register of Deeds for Mecklenburg County, North Carolina.

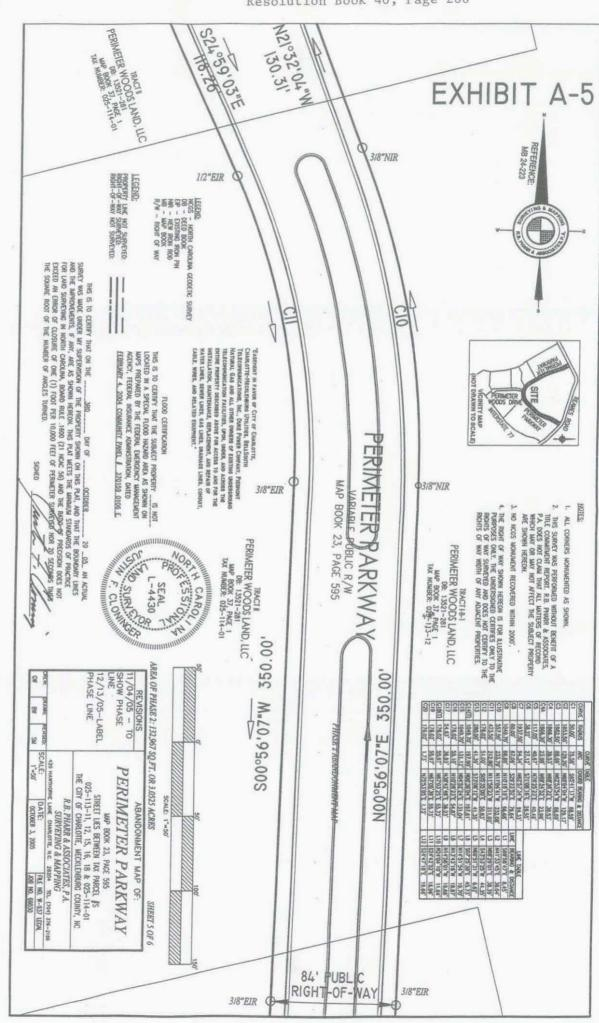
CERTIFICATION

I, Brenda R. Freeze, City Clerk of the City of Charlotte, North Carolina, DO HEREBY CERTIFY that the foregoing is a true and exact copy of a Resolution adopted by the City Council of the City of Charlotte, North Carolina, in regular session convened on the 28th day of August, 2006, the reference having been made in Minute Book 124, and recorded in full in Resolution Book 40, Page(s) 263-270.

WITNESS my hand and the corporate seal of the City of Charlotte, North Carolina, this the 28th day of August, 2006.







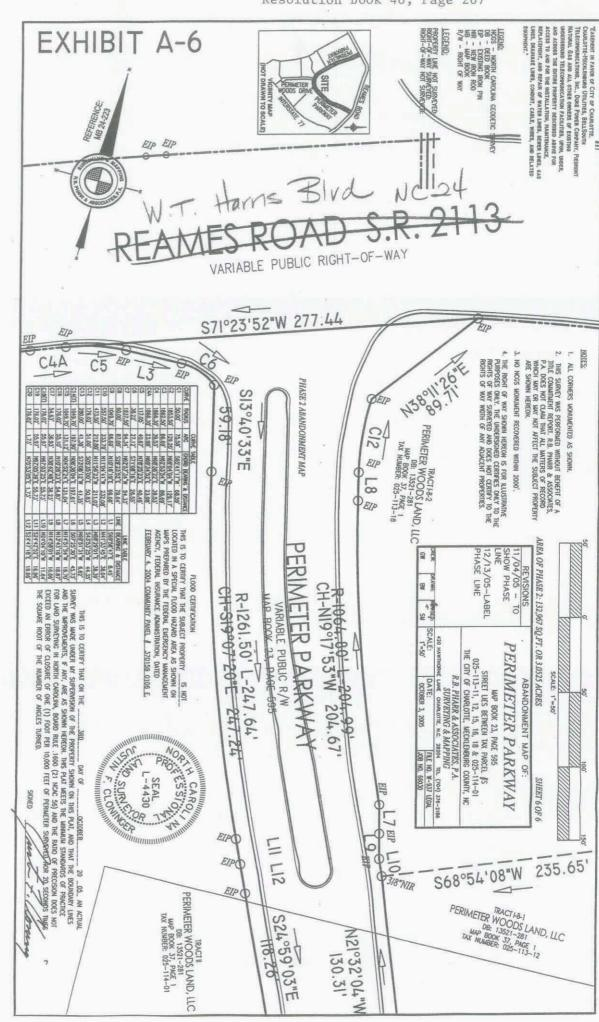
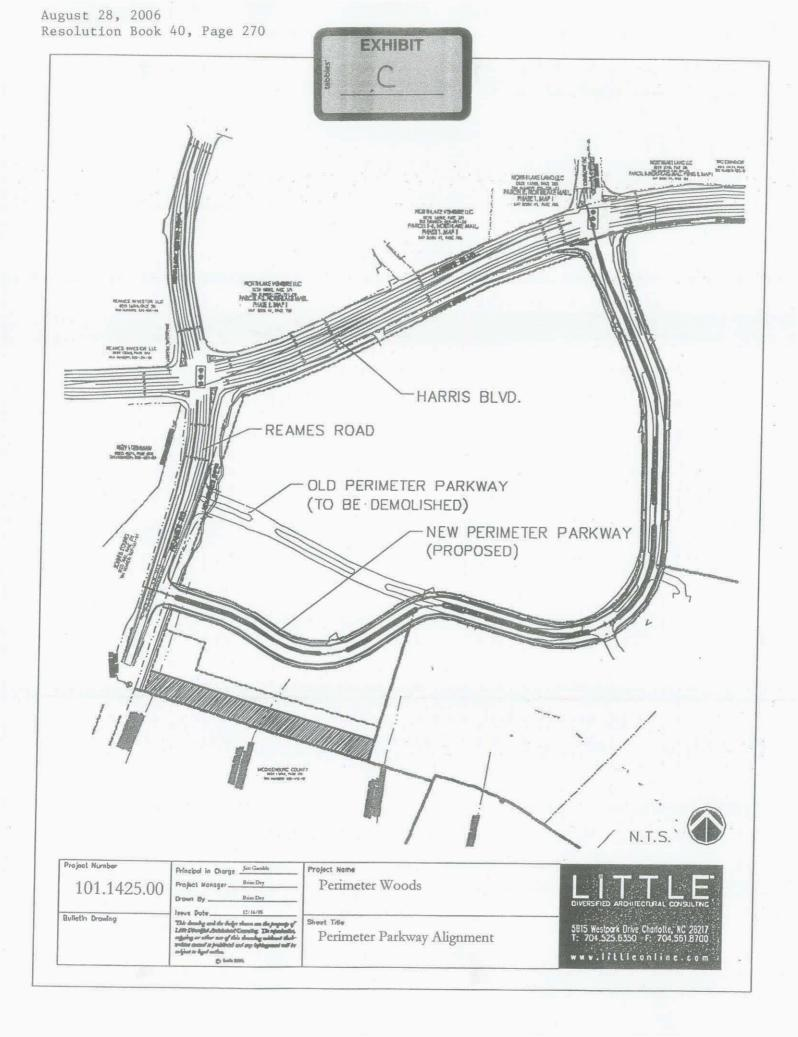


EXHIBIT B (Phase 2)

TO LOCATE THE POINT OF BEGINNING, commence at an existing iron pin located at the common intersection of the easterly right-of-way margin of Reames Road (S.R. 2113, a variable width public right-of-way), the northerly right-of-way margin of Perimeter Parkway (a variable width public right-of-way) as shown on Map Book 23 at Page 595, Mecklenburg County Registry, and the southerly boundary of the property owned (now or formerly) by Perimeter Woods Land, LLC as described in Deed Book 13521 at Page 281, Map Book 37 at Page 1, Tract II, Mecklenburg County Registry; thence with the northerly margin of said Perimeter Parkway and the southerly boundary of the Perimeter Woods Land, LLC property the following nine (9) courses and distances: (1) with the arc of a circular curve to the left having a radius of 60.00 feet, an arc distance of 87.09 feet, said arc being subtended by a chord bearing S. 29-23-52 E. 79.64 feet to an existing iron pin; (2) S. 69-51-31 E. 6.62 feet to a 3/8" new iron rod; (3) with the arc of a circular curve to the right having a radius of 1,946.50 feet, an arc distance of 135.68 feet. said arc being subtended by a chord bearing S. 69-04-04 E. 135.66 feet to an existing iron rod: (4) S. 60-07-51 E. 92.50 feet to a 3/8" existing iron rod; (5) with the arc of a circular curve to the left having a radius of 1,937.50 feet, an arc distance of 94.34 feet, said arc being subtended by a chord bearing S. 62-57-34 E. 94.33 feet to a 1/2" existing iron rod; (6) S. 61-33-53 E. 110.00 feet to a 3/8" existing iron rod; (7) with the arc of a circular curve to the left having a radius of 1,599.50 feet, an arc distance of 335.00 feet, said arc being subtended by a chord bearing S. 67-33-53 E. 334.39 feet to a 3/8" existing iron rod; (8) S. 73-33-53 E. 390.00 feet to a 3/8" existing iron rod; and (9) with the arc of a circular curve to the left having a radius of 307.50 feet, an arc distance of 187.36 feet, said arc being subtended by a chord bearing S. 88-58-48 E. 184.48 feet to a point located in the northerly margin of Perimeter Parkway and the southerly boundary of the Perimeter Woods Land, LLC property, such point being the point and place of BEGINNING; thence from said Beginning point continuing along the northerly margin of Perimeter Parkway the following thirteen (13) courses and distances: (1) with the arc of a circular curve to the left having a radius of 307.50 feet, an arc distance of 63.52 feet, said arc being subtended by a chord bearing N. 65-36-23 E. 63.41 feet to a 3/8" existing iron rod; (2) N. 43-53-25 E. 44.35 feet to a 3/8" existing iron rod; (3) with the arc of a circular curve to the left having a radius of 298.49 feet, an arc distance of 263.26 feet, said arc being subtended by a chord bearing N. 26-12-09 E. 254.81 feet to a 3/8" existing iron rod; (4) N. 00-56-07 E. 350.00 feet to a 3/8" existing iron rod; (5) with the arc of a circular curve to the left having a radius of 473.50 feet, an arc distance of 212.80 feet, said arc being subtended by a chord bearing N. 11-56-23 W. 211.02 feet to a 1/2" existing iron rod; (6) N. 24-59-03 W. 118.26 feet to an existing iron pin; (7) N. 24-47-18 W. 19.66 feet to an existing iron pin; (8) N. 24-42-52 W. 16.96 feet to an existing iron pin; (9) with the arc of a circular curve to the right having a radius of 1,261.50 feet, an arc distance of 247.64 feet, said arc being subtended by a chord bearing N. 19-07-20 W. 247.24 feet to an existing iron pin; (10) N. 13-40-33 W. 59.18 feet to an existing iron pin; (11) with the arc of a circular curve to the left having a radius of 38.22 feet, an arc distance of 27.12 feet, said arc being subtended by a chord bearing N. 71-08-16 W. 26.55 feet to an existing iron pin; (12) S. 88-29-01 W. 38.39 feet to an existing iron pin; and (13) with the arc of a circular curve to the left having a radius of 117.05 feet, an arc distance of 40.67 feet, said arc being subtended by a chord bearing S. 78-25-23 W. 40.46 feet to an existing iron pin located in the southerly margin of Reames Road (S.R. 2113, a variable width right-of-way); thence with the southerly margin of Reames Road N. 71-

23-52 E. 277.44 feet to an existing iron pin located in the westerly boundary of the property owned (now or formerly) by Perimeter Woods Land, LLC as described in Deed Book 13521 at Page 281, Mecklenburg County Registry, and the easterly margin of Perimeter Parkway; thence with the westerly boundary of the Perimeter Woods Land, LLC property and the easterly margin of Perimeter Parkway the following twelve (12) courses and distances: (1) S. 38-11-26 W. 89.71 feet to an existing iron pin; (2) with the arc of a circular curve to the left having a radius of 176.02 feet, an arc distance of 51.00 feet, said arc being subtended by a chord bearing S. 05-35-00 E. 50.83 feet to an existing iron pin; (3) S. 13-43-16 E. 18.87 feet to an existing iron pin; (4) with the arc of a circular curve to the left having a radius of 1,064.80 feet, an arc distance of 204.99 feet, said arc being subtended by a chord bearing S. 19-17-53 E. 204.67 feet to an existing iron pin; (5) S. 14-51-54 E. 19.70 feet to an existing iron pin; (6) S. 14-58-01 E. 16.66 feet to an existing iron pin; (7) S. 24-04-10 E. 11.64 feet to a 3/8" new iron rod; (8) S. 21-32-04 E. 130.31 feet to a 3/8" new iron rod; (9) with the arc of a circular curve to the right having a radius of 557.50 feet, an arc distance of 233.79 feet, said arc being subtended by a chord bearing S. 11-04-41 E. 232.08 feet to a 3/8" new iron rod; (10) S. 00-56-07 W. 350.00 feet to a 3/8" existing iron rod; (11) with the arc of a circular curve to the right having a radius of 382.50 feet, an arc distance of 104.44 feet, said arc being subtended by a chord bearing S. 08-45-26 W. 104.11 feet to a 3/8" new iron rod; and (12) with the arc of a circular curve to the right having a radius of 382.50 feet, an arc distance of 361.81 feet, said arc being subtended by a chord bearing S. 43-40-40 W. 348.48 feet to a point located in the southerly margin of Perimeter Parkway and the northerly boundary of the property owned (now or formerly) by Perimeter Woods Business Park LLC as described in Deed Book 13521 at Page 275, A Revision of Tract E-1, Perimeter Woods, Map 4, Tract E-1, Map Book 31 at Page 483, Mecklenburg County Registry; thence crossing the width of Perimeter Parkway N, 22-17-07 W, 75.13 feet to the POINT OR PLACE OF BEGINNING, containing 3.0525 acres, or 132,967 square feet, and being further identified as Phase 2 on the Abandonment Map of Perimeter Parkway prepared by R.B. Pharr & Associates, P.A., dated October 3, 2005, last revised June 30, 2006, reference to which this survey is hereby made.



RESOLUTION CLOSING A PORTION OF PERIMETER PARKWAY LOCATED BETWEEN PERIMETER WOODS DRIVE AND REAMES ROAD IN THE CITY OF CHARLOTTE, MECKLENBURG COUNTY, NORTH CAROLINA

WHEREAS, pursuant to the provisions of Chapter 160A-299 of the General Statutes of North Carolina, the City Council has caused to be published a Resolution of Intent to close a portion of Perimeter Parkway located between Perimeter Woods Drive and Reames Road which calls for a public hearing on the question and:

WHEREAS, the petitioner has caused a copy of the Resolution of Intent to close a portion of Perimeter Parkway located between Perimeter Woods Drive and Reames Road to be sent by registered or certified mail to all owners of property adjoining the said street and prominently posted a notice of the closing and public hearing in at least 2 places along said street or alley, all as required by G.S. 160A-299; and

WHEREAS, the petitioner will provide an access easement to Charlotte-Mecklenburg Utilities, BellSouth Telecommunications, Inc., Duke Power Company, Piedmont Natural Gas, and all other owners of existing underground utilities and telecommunications to maintain their facilities as shown on the attached maps marked "Exhibit A-1, A-2, A-3 & A-4".

WHEREAS, the public hearing was held on the 28th day of August, 2006 and City Council determined that the closing of a portion of Perimeter Parkway located between Perimeter Woods Drive and Reames Road is not contrary to the public interest, and that no individual, firm or corporation owning property in the vicinity thereof will be deprived of reasonable means of ingress and egress to his or its property.

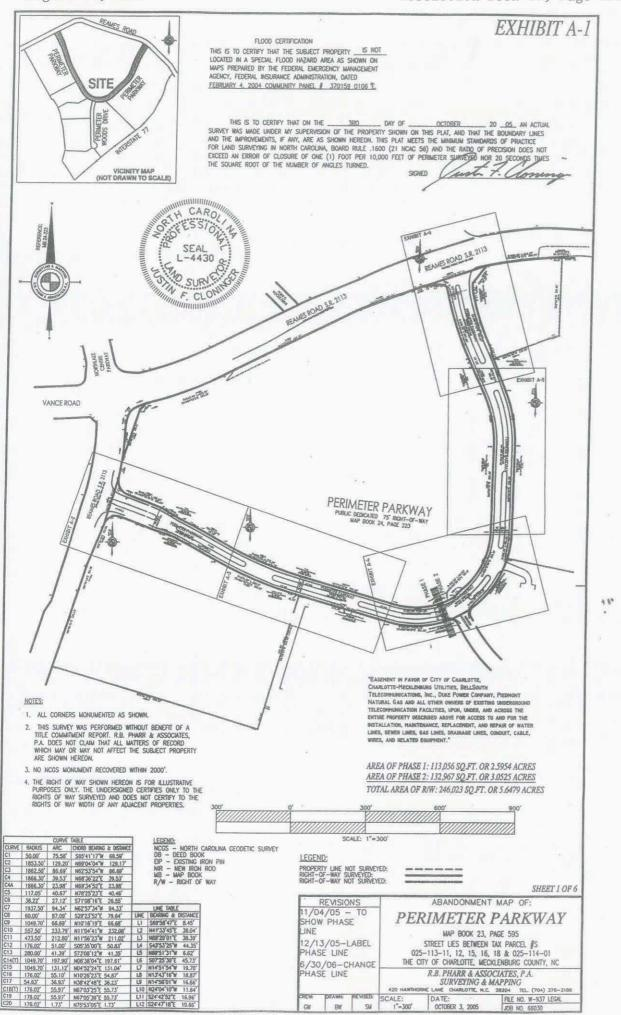
NOW, THEREFORE, BE IT RESOLVED by the City Council of the City of Charlotte, North Carolina at its regularly assembled meeting of August 28, 2006, that the Council hereby orders the closing of a portion of Perimeter Parkway located between Perimeter Woods Drive and Reames Road in the City of Charlotte Mecklenburg County, North Carolina as shown in the maps marked "Exhibit A-1, A-2, A-3 & A-4", and is more particularly described by metes and bounds in document marked "Exhibit B and C", both of which are attached hereto and made a part hereof. This abandonment will be contingent upon the petitioner/developer dedicating/recording the right-of-way needed for the realignment of Perimeter Parkway, posting a construction bond to include the cost of the new roadway and City approval of the subdivision plan.

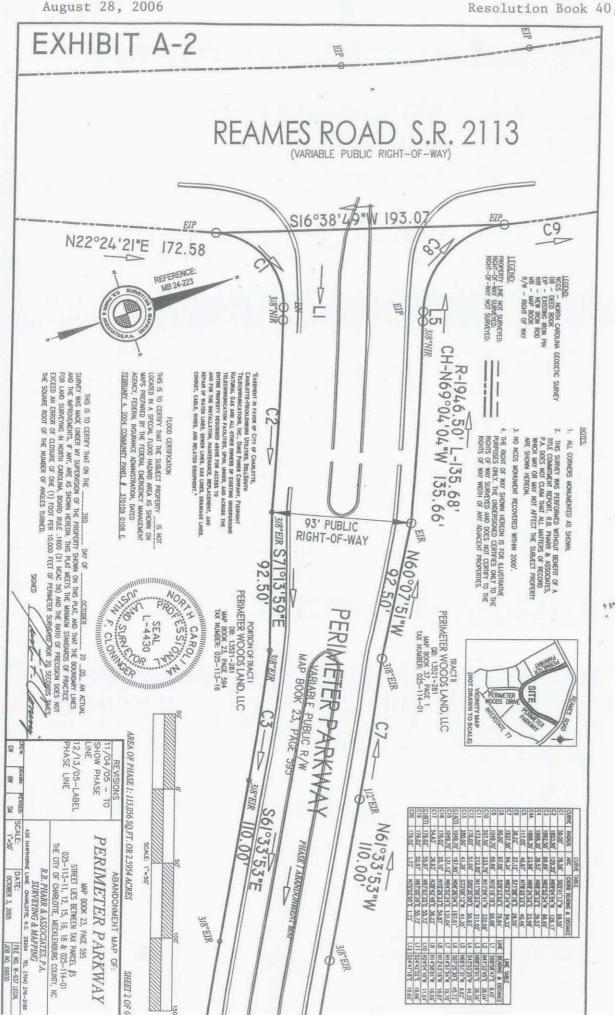
BE IT FURTHER RESOLVED that a certified copy of this Resolution be filed in the Office of the Register of Deeds for Mecklenburg County, North Carolina.

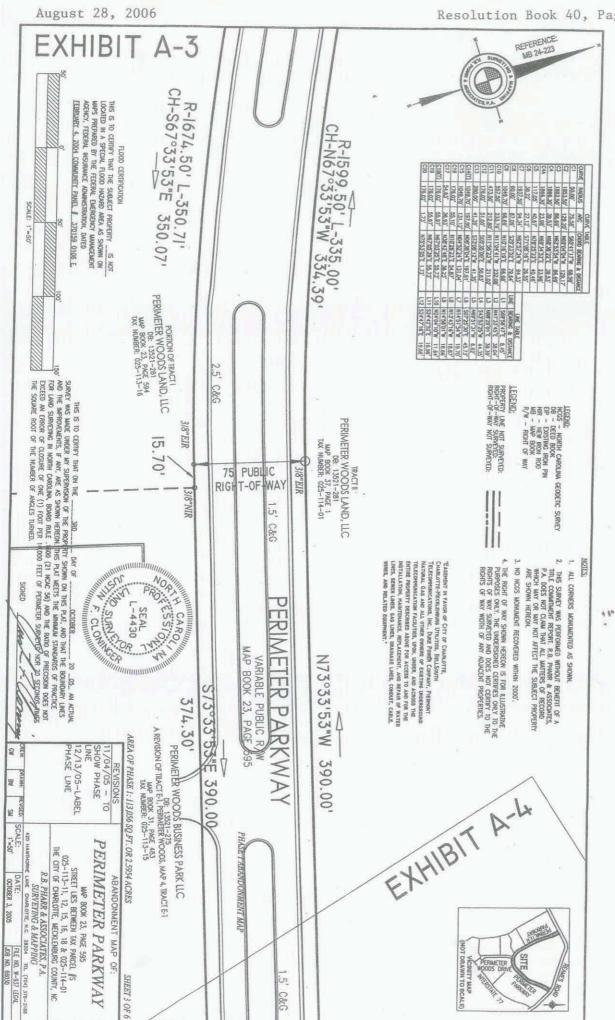
CERTIFICATION

I, Brenda R. Freeze, City Clerk of the City of Charlotte, North Carolina, DO HEREBY CERTIFY that the foregoing is a true and exact copy of a Resolution adopted by the City Council of the City of Charlotte, North Carolina, in regular session convened on the 28th day of August, 2006, the reference having been made in Minute Book 124, and recorded in full in Resolution Book 40, Page(s) 271-278.

WITNESS my hand and the corporate seal of the City of Charlotte, North Carolina, this the 28th day of August, 2006.







4.40

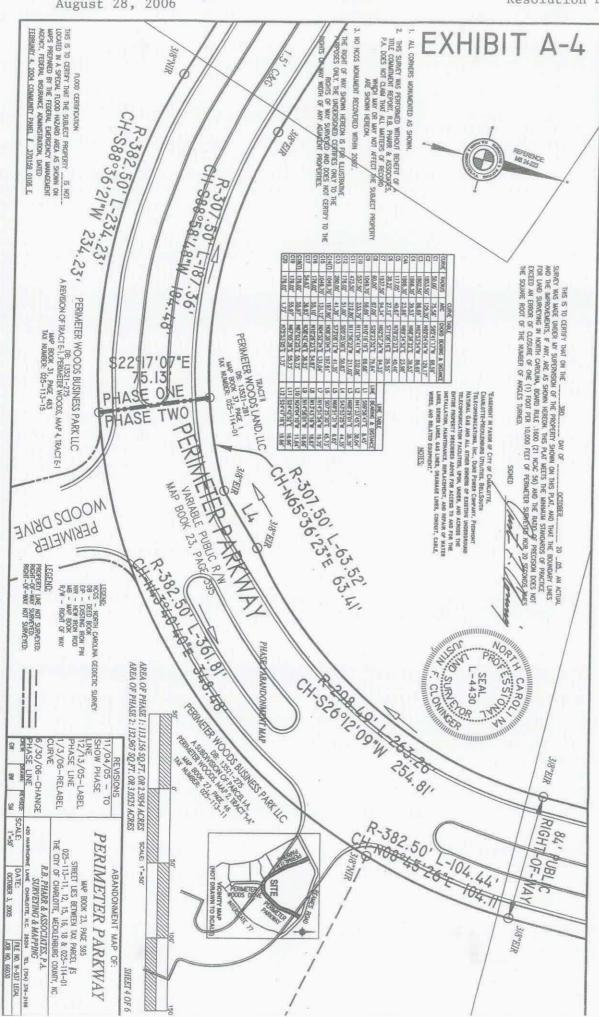
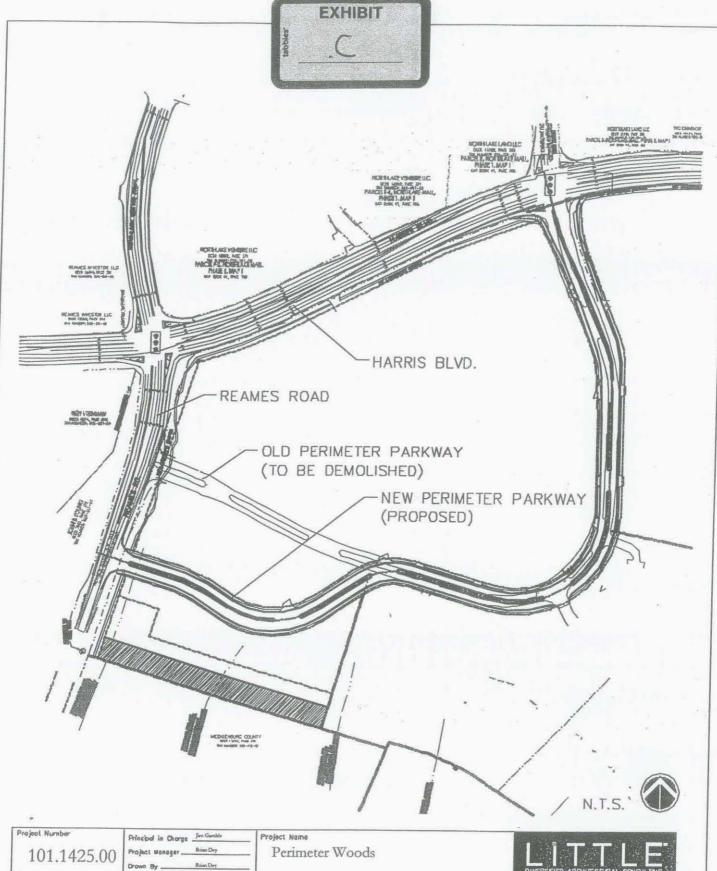


EXHIBIT B (Phase 1)

BEGINNING at an existing iron pin located at the common intersection of the easterly right-ofway margin of Reames Road (S.R. 2113, a variable width public right-of-way), the northerly right-of-way margin of Perimeter Parkway (a variable width public right-of-way) as shown on Map Book 23 at Page 595, Mecklenburg County Registry, and the southerly boundary of the property owned (now or formerly) by Perimeter Woods Land, LLC as described in Deed Book 13521 at Page 281, Map Book 37 at Page 1, Tract II, Mecklenburg County Registry; thence with the northerly margin of said Perimeter Parkway and the southerly boundary of the Perimeter Woods Land, LLC property the following nine (9) courses and distances: (1) with the arc of a circular curve to the left having a radius of 60.00 feet, an arc distance of 87.09 feet, said arc being subtended by a chord bearing S. 29-23-52 E. 79.64 feet to an existing iron pin; (2) S. 69-51-31 E. 6.62 feet to a 3/8" new iron rod; (3) with the arc of a circular curve to the right having a radius of 1,946.50 feet, an arc distance of 135.68 feet, said arc being subtended by a chord bearing S. 69-04-04 E. 135.66 feet to an existing iron rod; (4) S. 60-07-51 E. 92.50 feet to a 3/8" existing iron rod; (5) with the arc of a circular curve to the left having a radius of 1,937.50 feet, an arc distance of 94.34 feet, said arc being subtended by a chord bearing S. 62-57-34 E. 94.33 feet to a 1/2" existing iron rod; (6) S. 61-33-53 E. 110.00 feet to a 3/8" existing iron rod; (7) with the arc of a circular curve to the left having a radius of 1,599.50 feet, an arc distance of 335.00 feet, said arc being subtended by a chord bearing S. 67-33-53 E. 334.39 feet to a 3/8" existing iron rod; (8) S. 73-33-53 E. 390.00 feet to a 3/8" existing iron rod; and (9) with the arc of a circular curve to the left having a radius of 307.50 feet, an arc distance of 187.36 feet, said arc being subtended by a chord bearing N. 88-58-48 E. 184.48 feet to a point located in the northerly margin of Perimeter Parkway and the southerly boundary of the Perimeter Woods Land, LLC property; thence crossing the width of Perimeter Parkway S. 22-17-07 E 75.13 feet to a point located in the southerly margin of Perimeter Parkway and the northerly boundary of the property owned (now or formerly) by Perimeter Woods Business Park LLC as described in Deed Book 13521 at Page 275, A Revision of Tract E-1, Perimeter Woods, Map 4, Tract E-1, Map Book 31 at Page 483, Mecklenburg County Registry; thence with the southerly margin of Perimeter Parkway the following nine (9) courses and distances: (1) with the arc of a circular curve to the right having a radius of 382.50 feet, an arc distance of 234.23 feet, said arc being subtended by a chord bearing S. 88-36-21 W. 234.23 feet to a 3/8" new iron rod; (2) N. 73-33-53 W. 390.00 feet to a 3/8" existing iron rod; (3) with the arc of a circular curve to the right having a radius of 1,674.50 feet, an arc distance of 350.71 feet, said arc being subtended by a chord bearing N. 67-33-53 W. 350.07 feet to a 3/8" existing iron rod; (4) N. 61-33-53 W. 110.00 feet to a 3/8" existing iron rod; (5) with the arc of a circular curve to the left having a radius of 1,862.50 feet, an arc distance of 86.69 feet, said arc being subtended by a chord bearing N. 62-53-54 W. 86.69 feet to a 3/8" existing iron rod; (6) N. 71-13-59 W. 92.50 feet to a 3/8" existing iron rod; (7) with the arc of a circular curve to the left having a radius of 1,853.50 feet, an arc distance of 129.20 feet, said arc being subtended by a chord bearing N. 69-04-04 W. 129.17 feet to a 3/8" new iron rod; (8) N. 69-58-47 W. 8.45 feet to a 3/8" new iron rod; and (9) with the arc of a circular curve to the left having a radius of 50.00 feet, an arc distance of 75.58 feet, said arc being subtended by a chord bearing S. 65-41-17 W. 68.59 feet to an existing iron pin located in the easterly margin of said Reames Road; thence with the easterly margin of Reames Road N. 16-38-49 E. 193.07 feet to the POINT OR PLACE OF BEGINNING, containing 2.5954 acres, or 113,056 square feet, and being further identified as Phase I on the Abandonment Map of Perimeter Parkway prepared by R.B. Pharr &

August 28, 2006 Resolution Book 40, Page 277

Associates, P.A., dated October 3, 2005, last revised June 30, 2006, reference to which this survey is hereby made.



Project Number

101.1425.00

Project Manager Briefly

Project Name

Proj

August 28, 2006 Resolution Book 40, Page 279

Extract of Minutes of a regular meeting of the City Council of the City of Charlotte, North Carolina held in the Meeting Chamber at the Charlotte-Mecklenburg Government Center, 600 East Fourth Street, Charlotte, North Carolina 28202, at 7:00 p.m. on August 28, 2006.

* * :

A regular meeting of the City Council of the City of Charlotte, North Carolina (the "City Council") was held in the Meeting Chamber at the Charlotte-Mecklenburg Government Center, 600 East Fourth Street, Charlotte, North Carolina 28202, at 7:00 p.m. on August 28, 2006 (the "Meeting"), after proper notice, and was called to order by the Mayor, and upon the roll being called, the following members of the City Council answered present: Councilmember Barnes, Burgess, Carter, Dulin, Foxx, Kinsey, Lassiter, Lochman, Mumford and Turner.

The following members of the City Council were absent: Councilmember Mitchell

Also present: Mayor

Burgess , Council Member of the City Council of the City of Charlotte, North Carolina (the "City"), introduced the following Bond Order, copies of which have been made available to the City Council:

BOND ORDER AUTHORIZING THE ISSUANCE OF \$85,200,000 GENERAL OBLIGATION PUBLIC IMPROVEMENTS BONDS OF THE CITY OF CHARLOTTE, NORTH CAROLINA

WHEREAS, the City Council of the City of Charlotte, North Carolina (the "City Council") has ascertained and hereby determines that it is necessary to pay the capital costs of constructing, reconstructing, enlarging, extending and improving certain streets, including streets and roads constituting a part of the State highway system or otherwise the responsibility of the State and including the cost of related studies, streetscape and pedestrian improvements, relocation of utilities, plans and design; acquiring, constructing, reconstructing, widening, extending, paving, resurfacing, grading or improving streets, roads, intersections, parking lots and bicycle paths; acquiring, constructing, reconstructing or improving sidewalks, curbs, gutters, drains, bridges, overpasses, underpasses and grade crossings and providing related landscaping, lighting and traffic controls, signals and markers; and the acquisition of land and rights-of-way in land required therefor; and

WHEREAS, an application has been filed with the Secretary of the Local Government Commission of North Carolina requesting Commission approval of the General Obligation Public Improvements Bonds hereinafter described as required by the Local Government Bond Act, and the City Clerk has notified the City Council that the application has been accepted for submission to the Local Government Commission.

NOW, THEREFORE, BE IT ORDERED by the City Council of the City of Charlotte, North Carolina, as follows:

- Section 3. A sworn statement of the City's debt has been filed with the City Clerk and is open to public inspection.
- Section 4. This bond order shall take effect when approved by the voters of the City at a referendum scheduled for November 7, 2006.

Burgess , Council Member of the City Council of the City of Charlotte, North Carolina (the "City"), then introduced the following Bond Order, copies of which have been made available to the City Council:

BOND ORDER AUTHORIZING THE ISSUANCE OF \$25,000,000 GENERAL OBLIGATION NEIGHBORHOOD IMPROVEMENT BONDS OF THE CITY OF CHARLOTTE, NORTH CAROLINA

WHEREAS, the City Council of the City of Charlotte, North Carolina (the "City Council") has ascertained and hereby determines that it is necessary to pay the capital costs of infrastructure improvements in various neighborhoods of the City, including the cost of related studies, plans and design; acquiring, constructing, reconstructing, improving, installing or providing curbs, gutters, storm drainage and sidewalks; paving, resurfacing, grading or improving streets, roads and intersections; and providing related landscaping and lighting and acquiring any necessary equipment, land, interests in land and rights-of-way therefor; and

WHEREAS, an application has been filed with the Secretary of the Local Government Commission of North Carolina requesting Commission approval of the General Obligation Neighborhood Improvement Bonds hereinafter described as required by the Local Government Bond Act, and the City Clerk has notified the City Council that the application has been accepted for submission to the Local Government Commission.

NOW, THEREFORE, BE IT ORDERED by the City Council of the City of Charlotte, North Carolina, as follows:

- Section 1. In order to raise the money required for the housing purposes described above, in addition to any funds which may be made available for such purpose from any other source, General Obligation Neighborhood Improvement Bonds of the City are hereby authorized and shall be issued pursuant to the Local Government Finance Act of North Carolina. The maximum aggregate principal amount of such General Obligation Neighborhood Improvement Bonds authorized by this order shall be \$25,000,000.
- Section 2. A tax sufficient to pay the principal of and interest on said General Obligation Neighborhood Improvement Bonds when due shall be annually levied and collected.
- Section 3. A sworn statement of the City's debt has been filed with the City Clerk and is open to public inspection.
- Section 4. This bond order shall take effect when approved by the voters of the City at a referendum scheduled for November 7, 2006.

- Section 1. In order to raise the money required for the public improvement purposes described above, in addition to any funds which may be made available for such purpose from any other source, General Obligation Public Improvements Bonds of the City are hereby authorized and shall be issued pursuant to the Local Government Finance Act of North Carolina. The maximum aggregate principal amount of such General Obligation Public Improvements Bonds authorized by this order shall be \$85,200,000.
- Section 2. A tax sufficient to pay the principal of and interest on said General Obligation Public Improvements Bonds when due shall be annually levied and collected.
- Section 3. A sworn statement of the City's debt has been filed with the City Clerk and is open to public inspection.
- Section 4. This bond order shall take effect when approved by the voters of the City at a referendum scheduled for November 7, 2006.
- Burgess , Council Member of the City Council of the City of Charlotte, North Carolina (the "City"), then introduced the following Bond Order, copies of which have been made available to the City Council:

BOND ORDER AUTHORIZING THE ISSUANCE OF \$10,000,000 GENERAL OBLIGATION HOUSING BONDS OF THE CITY OF CHARLOTTE, NORTH CAROLINA

WHEREAS, the City Council of the City of Charlotte, North Carolina (the "City Council") has ascertained and hereby determines that it is necessary to pay the capital costs of acquiring, constructing, developing, equipping and furnishing housing projects for the benefit of persons of low income, or moderate income, or low and moderate income, including without limitation loans, grants, interest supplements and other programs of financial assistance to persons of low income, or moderate income, or low and moderate income, and developers of housing for persons of low income, or moderate income, or low and moderate income, and construction of infrastructure improvements related thereto and the acquisition of land and rights-of-way required therefor; and

WHEREAS, an application has been filed with the Secretary of the Local Government Commission of North Carolina requesting Commission approval of the General Obligation Housing Bonds hereinafter described as required by the Local Government Bond Act, and the City Clerk has notified the City Council that the application has been accepted for submission to the Local Government Commission.

NOW, THEREFORE, BE IT ORDERED by the City Council of the City of Charlotte, North Carolina, as follows:

- Section 1. In order to raise the money required for the housing purposes described above, in addition to any funds which may be made available for such purpose from any other source, General Obligation Housing Bonds of the City are hereby authorized and shall be issued pursuant to the Local Government Finance Act of North Carolina. The maximum aggregate principal amount of such General Obligation Housing Bonds authorized by this order shall be \$10,000,000.
- Section 2. A tax sufficient to pay the principal of and interest on said General Obligation Housing Bonds when due shall be annually levied and collected.

CERTIFICATION

I, Brenda R. Freeze, City Clerk of the City of Charlotte, North Carolina, DO HEREBY CERTIFY that the foregoing is a true and exact copy of a Resolution adopted by the City Council of the City of Charlotte, North Carolina, in regular session convened on the 28th day of August, 2006, the reference having been made in Minute Book 124, and recorded in full in Resolution Book 40, Page(s) 279-282.

WITNESS my hand and the corporate seal of the City of Charlotte, North Carolina, this the 28th day of August, 2006.

Extract of Minutes of a regular meeting of the City Council of the City of Charlotte, North Carolina held in the Meeting Chamber at the Charlotte-Mecklenburg Government Center, 600 East Fourth Street, Charlotte, North Carolina 28202, at 7:00 p.m. on August 28, 2006.

* * *

A regular meeting of the City Council of the City of Charlotte, North Carolina (the "City Council") was held in the Meeting Chamber at the Charlotte-Mecklenburg Government Center, 600 East Fourth Street, Charlotte, North Carolina 28202, at 7:00 p.m. on August 28, 2006 (the "Meeting"), after proper notice, and was called to order by the Mayor, and upon the roll being called, the following members of the City Council answered present: Councilmember Barnes, Burgess, Carter, Dulin, Foxx, Kinsey, Lassiter, Lochman, Mumford and Turner.

The following members of the City Council were absent: Councilmember Mitchell

Also present: Mayor

Councilmember <u>Burgess</u> introduced the following resolution (the "Resolution"), a summary of which had been provided to each Council member, a copy of which was available with the City Clerk and which was read by title:

RESOLUTION OF THE CITY OF CHARLOTTE, NORTH CAROLINA REGARDING BOND ORDERS AUTHORIZING THE ISSUANCE OF \$85,200,000 GENERAL OBLIGATION PUBLIC IMPROVEMENTS BONDS, AUTHORIZING THE ISSUANCE OF \$10,000,000 GENERAL OBLIGATION HOUSING BONDS AND \$25,000,000 GENERAL OBLIGATION NEIGHBORHOOD IMPROVEMENTS BONDS, SETTING A PUBLIC HEARING THEREON AND DIRECTING PUBLICATION OF A NOTICE OF SAID PUBLIC HEARING

WHEREAS, bond orders entitled:

"BOND ORDER AUTHORIZING THE ISSUANCE OF \$85,200,000 GENERAL OBLIGATION PUBLIC IMPROVEMENTS BONDS OF THE CITY OF CHARLOTTE, NORTH CAROLINA;"

"BOND ORDER AUTHORIZING THE ISSUANCE OF \$10,000,000 GENERAL OBLIGATION HOUSING BONDS OF THE CITY OF CHARLOTTE, NORTH CAROLINA;" and

"BOND ORDER AUTHORIZING THE ISSUANCE OF \$25,000,000 GENERAL OBLIGATION NEIGHBORHOOD IMPROVEMENTS BONDS OF THE CITY OF CHARLOTTE, NORTH CAROLINA;"

have been introduced at a meeting of the City Council (the "City Council") of the City of Charlotte, North Carolina this 28th day of August, 2006; and

August 28, 2006 Resolution Book 40, Page 284

WHEREAS, the City Council desires to provide for the holding of a public hearing thereon on September 11, 2006 and the submission of a statement of debt in connection therewith as required by The Local Government Bond Act.

NOW, THEREFORE, BE IT RESOLVED BY THE CITY COUNCIL OF THE CITY OF CHARLOTTE, NORTH CAROLINA that the public hearing on said bond orders shall be held on the 11th day of September, 2006 at 7:00 p.m. in the Meeting Chamber, Charlotte-Mecklenburg Government Center, 600 East Fourth Street, Charlotte, North Carolina, 28202.

BE IT FURTHER RESOLVED that the City Clerk is hereby directed to cause a copy of said bond orders to be published with a notice of such hearing in the form prescribed by law in the *Charlotte Observer* on or before the 1st day of September, 2006.

BE IT FURTHER RESOLVED that the Director of Finance is hereby directed to file prior to publication of the bond orders with the notice of such public hearing, a statement setting forth the debt incurred or to be incurred, the net debt of the City, the assessed value of property subject to taxation by the City and the percentage that net debt of the City bears to the assessed value of property subject to taxation.

BE IT FURTHER RESOLVED that this Resolution shall become effective on the date of its adoption.

Upon motion of Councilmember Burgess, seconded by Councilmember Carter, the foregoing resolution entitled: "Resolution of the City of Charlotte, North Carolina Regarding Bond Orders Authorizing the Issuance of \$85,200,000 General Obligation Public Improvements Bonds, Authorizing the Issuance of \$10,000,000 General Obligation Housing Bonds and \$25,000,000 General Obligation Neighborhood Improvements Bonds, Setting a Public Hearing Thereon and Directing Publication of a Notice of Said Public Hearing" was adopted by the following vote: Unanimous

AYES:			
	3		
		4.	
NIAVO.			
INAIS.			

CERTIFICATION

I, Brenda R. Freeze, City Clerk of the City of Charlotte, North Carolina, DO HEREBY CERTIFY that the foregoing is a true and exact copy of a Resolution adopted by the City Council of the City of Charlotte, North Carolina, in regular session convened on the 28th day of August, 2006, the reference having been made in Minute Book 124, and recorded in full in Resolution Book 40, Page(s) 23-285.

WITNESS my hand and the corporate seal of the City of Charlotte, North Carolina, this the 28th day of August, 2006.

RCA of Council support for US National Whitewater Center

RESOLUTION PASSED BY THE CITY COUNCIL OF THE CITY OF CHARLOTTE, NORTH CAROLINA ON AUGUST 28, 2006

A motion was made	e byBurgess	and seconded by
Carter	for the adoption of the following Resolution, and	upon being put to a
vote was duly adop	ted:	

WHEREAS, the U.S. NATIONAL WHITEWATER CENTER, INC. (hereinafter referred to as "Developer") is developing the U.S. National Whitewater Center ("Center"), an outdoor recreation and environmental learning center open to the public and consisting of mountain-biking trails, a climbing center, running trails, camping area, and a multiplechannel, customized whitewater river for rafting, canoeing, and kayaking, and located near the intersection of I-85 and 1-485 along the Catawba River; and,

WHEREAS, the permanent public access to the Center will be by means of a to be constructed public road known as the Whitewater Parkway; and,

WHEREAS, while the Whitewater Parkway is being built, the desirable temporary public access to the Center is by Hawfield Road, which is maintained by the North Carolina Department of Transportation ("NCDOT"); and,

WHEREAS, the State of North Carolina has allocated at least \$1,000,000 to the construction of access to the Center; and,

WHEREAS, NCDOT Division 10 staffhas stated that the allocation of these funds for this project will not be subject to the equity formula;

NOW, THEREFORE, BE IT RESOLVED that the City Council of the City of Charlotte, North Carolina supports the request for the use of these funds to construct improvements for both permanent and temporary access to the Center.

CERTIFICATION

I, Brenda R. Freeze, City Clerk of the City of Charlotte, North Carolina, DO HEREBY CERTIFY that the foregoing is a true and exact copy of a Resolution adopted by the City Council of the City of Charlotte, North Carolina, in regular session convened on the 28th day of August, 2006, the reference having been made in Minute Book 124, and recorded in full in Resolution Book 40, Page 286.

WITNESS my hand and the corporate seal of the City of Charlotte, North Carolina, this the 28th day of August, 2006.