> Petition No. 2005-14 Petitioner: Provident Development Group

APPROVED BY CITY COUNCIL DATE 7/18/05

ORDINANCE NO. 3020-Z

AN ORDINANCE AMENDING THE CITY CODE WITH RESPECT TO THE ZONING ORDINANCE.

BE IT ORDAINED BY THE CITY COUNCIL OF THE CITY OF CHARLOTTE:

Section 1. That the Official Zoning Maps referenced in Section 1.104 of the City of Charlotte Zoning Ordinance are hereby amended by changing the zoning of the property described on the attached map from R-5 LW-CA, R-MH LLW-CA, Inst(CD) LW-CA and LLW-CA and I-2 LLW-CA to MX-2 LW-CA and LLW-CA, Innovative and NS LLW-CA.

<u>Section 2</u>. The development and use of the property hereby rezoned shall be governed by the predetermined ordinance requirements applicable to such district category, the approved site plan for the district, and any additional approved rules, regulations, and conditions, all of which shall constitute the zoning regulations for the approved district and are binding on the property as an amendment to the regulations and to the Zoning Maps.

Section 3. That this ordinance shall become effective upon its adoption.

APPROVED AS TO FOR Attorney

CERTIFICATION

I, Brenda R. Freeze, City Clerk of the City of Charlotte, North Carolina, DO HEREBY CERTIFY that the foregoing is a true and exact copy of an Ordinance adopted by the City Council of the City of Charlotte, North Carolina, in regular session convened on the 18th day of July, 2005, the reference having been made in Minute Book 122, and recorded in full in Ordinance Book 53, Page(s) 762-763.

WITNESS my hand and the corporate seal of the City of Charlotte, North Carolina, this the 24th day of January, 2006.

Brenda R. Freeze, CMC, City Clerk

Petition #: 2005-014

Petitioner: Provident Development Group

Zoning Classification (Existing): R-5, LW-CA (single family residential), R-MHLLW-CA

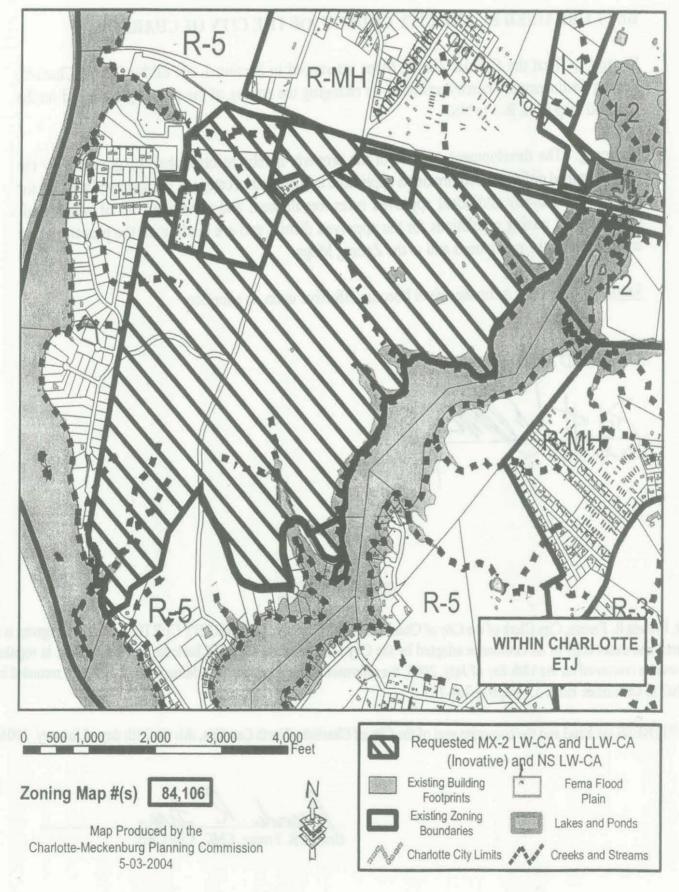
(manufactured housing) Inst (CD), LW-CA and LLW-CA (institutional conditional district)

and I-2, LLW-CA (general industrial)

Zoning Classification (Requested): <u>MX-2</u>, <u>LW-CA</u> and <u>LLW-CA</u>, <u>Innovative</u> (mixed use development innovative) and <u>NS</u>, <u>LLW-CA</u> (neighborhood services)

*All affected zoning designations fall within the Lake Wylie or Lower Lake Wylie Critical Area, Watershed Overlay District Acreage & Location : Approximately 596.46 acres located on both sides of Amos Smith Road,

south of Old Dowd Road



> Petition No. 2005-21 Petitioner: Baucqm's Nursery Company

APPROVED BY CITY COUNCIL DATE 71805

ORDINANCE NO. 3021-Z

AN ORDINANCE AMENDING THE CITY CODE WITH RESPECT TO THE ZONING ORDINANCE.

BE IT ORDAINED BY THE CITY COUNCIL OF THE CITY OF CHARLOTTE:

<u>Section 1.</u> That the Official Zoning Maps referenced in Section 1.104 of the City of Charlotte Zoning Ordinance are hereby amended by changing the zoning of the property described on the attached map from R-3 to NS.

<u>Section 2</u>. The development and use of the property hereby rezoned shall be governed by the predetermined ordinance requirements applicable to such district category, the approved site plan for the district, and any additional approved rules, regulations, and conditions, all of which shall constitute the zoning regulations for the approved district and are binding on the property as an amendment to the regulations and to the Zoning Maps.

Section 3. That this ordinance shall become effective upon its adoption.

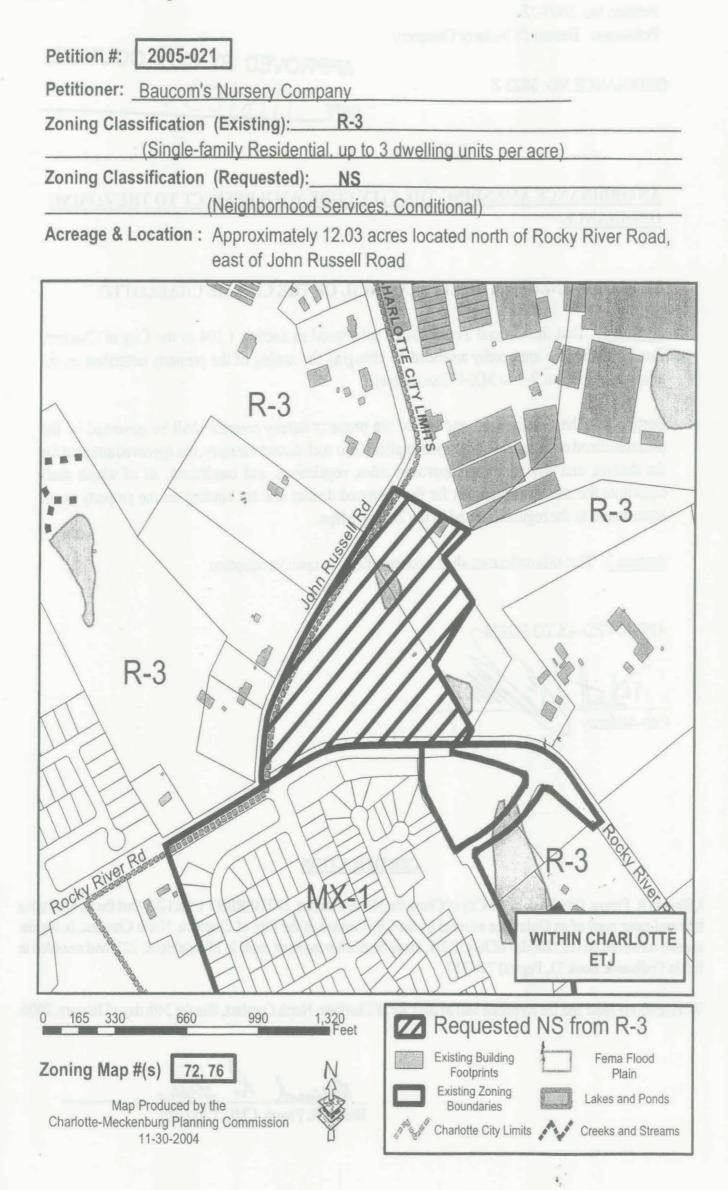
APPROVED AS TO FORM:

CERTIFICATION

I, Brenda R. Freeze, City Clerk of the City of Charlotte, North Carolina, DO HEREBY CERTIFY that the foregoing is a true and exact copy of an Ordinance adopted by the City Council of the City of Charlotte, North Carolina, in regular session convened on the 18th day of July, 2005, the reference having been made in Minute Book 122, and recorded in full in Ordinance Book 53, Page(s) 764-765.

WITNESS my hand and the corporate seal of the City of Charlotte, North Carolina, this the 24th day of January, 2006.

Brenda R. Freeze, CMC, City Clerk



> Petition No. 2005-22 Petitioner: Baucom's Nursery Company

ORDINANCE NO. 3022-Z

APPROVED BY CITY COUNCIL

AN ORDINANCE AMENDING THE CITY CODE WITH RESPECT TO THE ZONING ORDINANCE.

BE IT ORDAINED BY THE CITY COUNCIL OF THE CITY OF CHARLOTTE:

<u>Section 1.</u> That the Official Zoning Maps referenced in Section 1.104 of the City of Charlotte Zoning Ordinance are hereby amended by changing the zoning of the property described on the attached map from R-3 to MX-1 (Innovative).

<u>Section 2</u>. The development and use of the property hereby rezoned shall be governed by the predetermined ordinance requirements applicable to such district category, the approved site plan for the district, and any additional approved rules, regulations, and conditions, all of which shall constitute the zoning regulations for the approved district and are binding on the property as an amendment to the regulations and to the Zoning Maps.

Section 3. That this ordinance shall become effective upon its adoption.

180

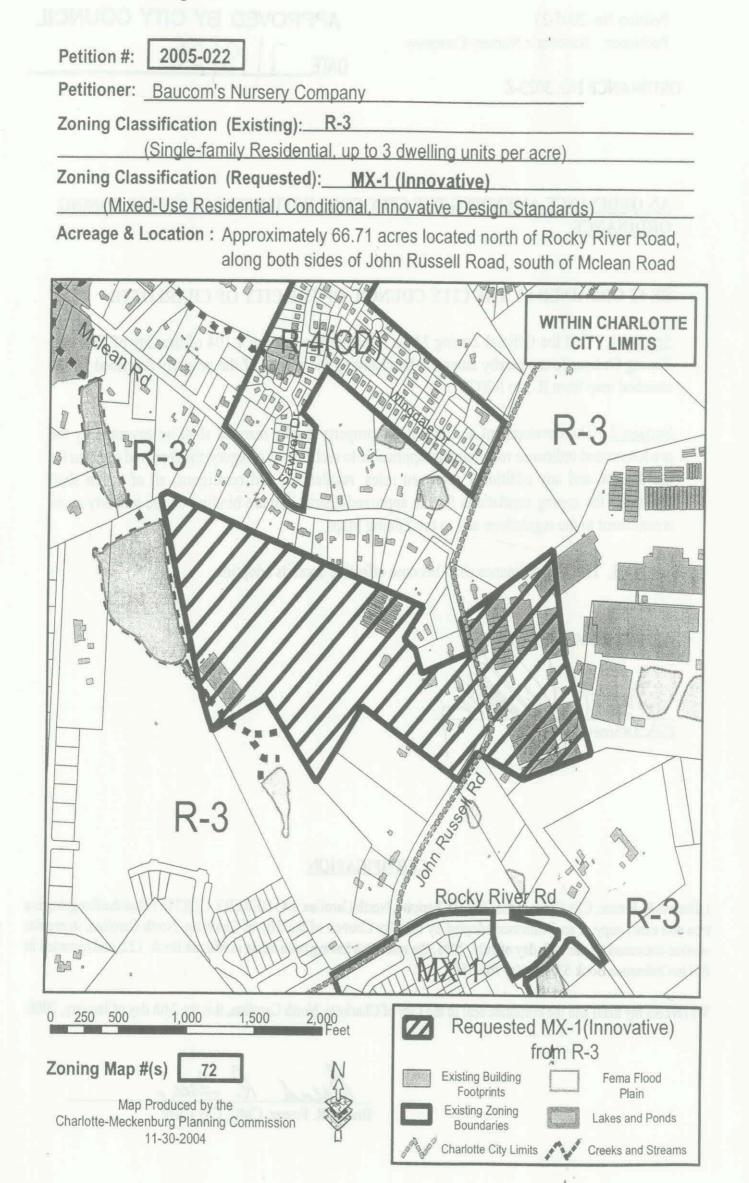
APPROVED AS TO FORM

CERTIFICATION

I, Brenda R. Freeze, City Clerk of the City of Charlotte, North Carolina, DO HEREBY CERTIFY that the foregoing is a true and exact copy of an Ordinance adopted by the City Council of the City of Charlotte, North Carolina, in regular session convened on the 18th day of July, 2005, the reference having been made in Minute Book 122, and recorded in full in Ordinance Book 53, Page(s) 766-767.

WITNESS my hand and the corporate seal of the City of Charlotte, North Carolina, this the 24th day of January, 2006.

Brenda R. Freeze, CMC



> Petition No. 2005-23 Petitioner: Baucom's Nursery Company

APPROVED BY CITY COUNCIL DATE 711805

ORDINANCE NO. 3023-Z

AN ORDINANCE AMENDING THE CITY CODE WITH RESPECT TO THE ZONING ORDINANCE.

BE IT ORDAINED BY THE CITY COUNCIL OF THE CITY OF CHARLOTTE:

<u>Section 1.</u> That the Official Zoning Maps referenced in Section 1.104 of the City of Charlotte Zoning Ordinance are hereby amended by changing the zoning of the property described on the attached map from R-3 to I-2(CD).

<u>Section 2</u>. The development and use of the property hereby rezoned shall be governed by the predetermined ordinance requirements applicable to such district category, the approved site plan for the district, and any additional approved rules, regulations, and conditions, all of which shall constitute the zoning regulations for the approved district and are binding on the property as an amendment to the regulations and to the Zoning Maps.

Section 3. That this ordinance shall become effective upon its adoption.

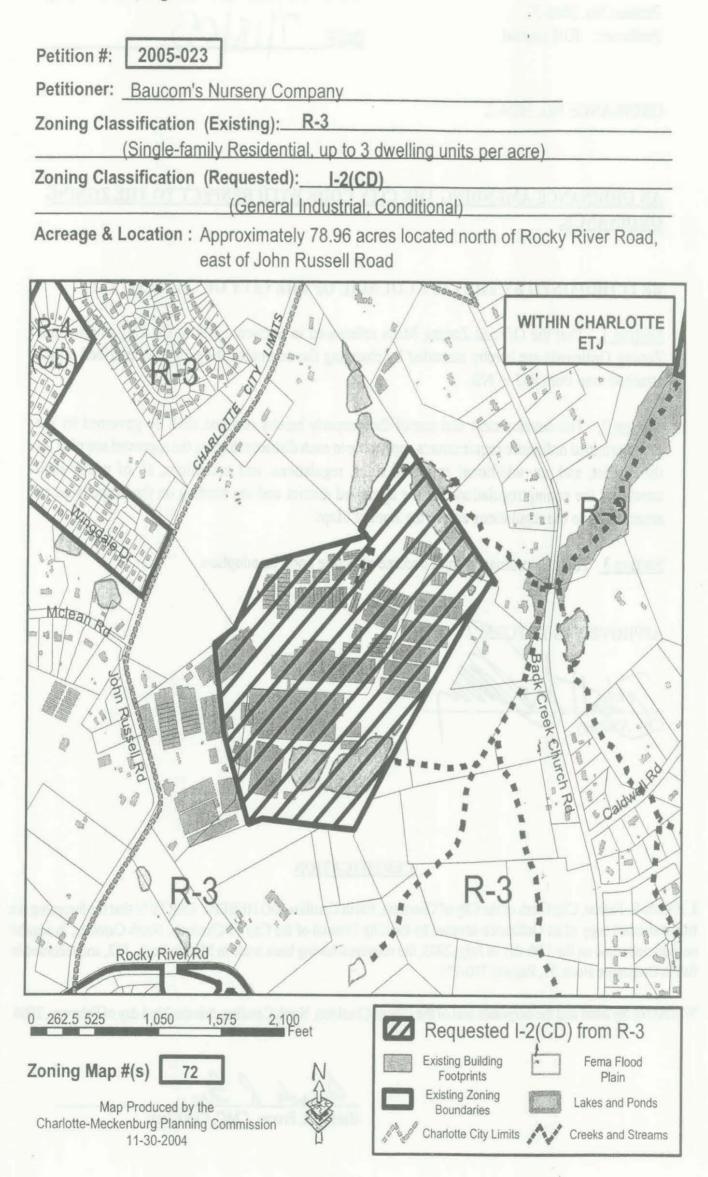
180

APPROVED AS TO FORM

CERTIFICATION

I, Brenda R. Freeze, City Clerk of the City of Charlotte, North Carolina, DO HEREBY CERTIFY that the foregoing is a true and exact copy of an Ordinance adopted by the City Council of the City of Charlotte, North Carolina, in regular session convened on the 18th day of July, 2005, the reference having been made in Minute Book 122, and recorded in full in Ordinance Book 53, Page(s) 768-769.

WITNESS my hand and the corporate seal of the City of Charlotte, North Carolina, this the 24th day of January, 2006.



> Petition No. 2005-27 Petitioner: JDH Capital

APPROVED BY CITY COUNCIL

ORDINANCE NO. 3024-Z

AN ORDINANCE AMENDING THE CITY CODE WITH RESPECT TO THE ZONING ORDINANCE.

BE IT ORDAINED BY THE CITY COUNCIL OF THE CITY OF CHARLOTTE:

<u>Section 1.</u> That the Official Zoning Maps referenced in Section 1.104 of the City of Charlotte Zoning Ordinance are hereby amended by changing the zoning of the property described on the attached map from R-3 to NS.

<u>Section 2</u>. The development and use of the property hereby rezoned shall be governed by the predetermined ordinance requirements applicable to such district category, the approved site plan for the district, and any additional approved rules, regulations, and conditions, all of which shall constitute the zoning regulations for the approved district and are binding on the property as an amendment to the regulations and to the Zoning Maps.

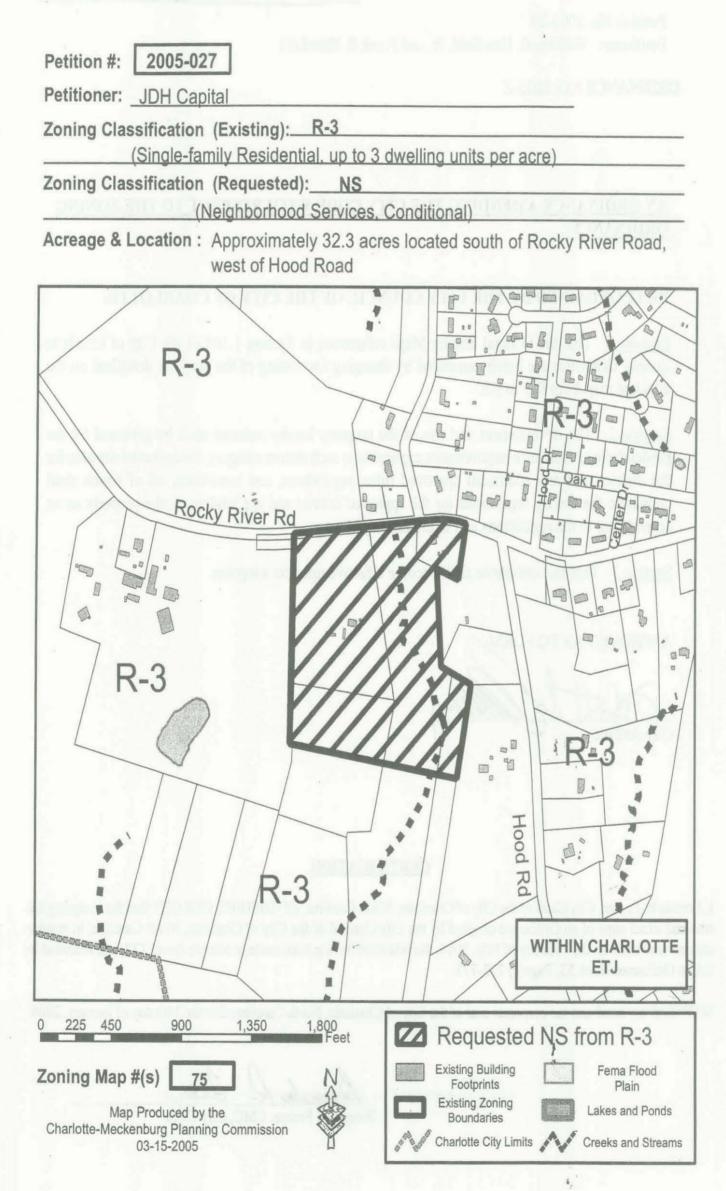
Section 3. That this ordinance shall become effective upon its adoption.

APPROVED AS TO FORM ttorney

CERTIFICATION

I, Brenda R. Freeze, City Clerk of the City of Charlotte, North Carolina, DO HEREBY CERTIFY that the foregoing is a true and exact copy of an Ordinance adopted by the City Council of the City of Charlotte, North Carolina, in regular session convened on the 18th day of July, 2005, the reference having been made in Minute Book 122, and recorded in full in Ordinance Book 53, Page(s) 770-771.

WITNESS my hand and the corporate seal of the City of Charlotte, North Carolina, this the 22nd day of February, 2006.



APPROVED BY CITY COUNCIL.

Petition No. 2005-29 Petitioner: William B. Hawfield, Jr. and Frank E. Hawfield

ORDINANCE NO. 3025-Z

AN ORDINANCE AMENDING THE CITY CODE WITH RESPECT TO THE ZONING ORDINANCE.

BE IT ORDAINED BY THE CITY COUNCIL OF THE CITY OF CHARLOTTE:

<u>Section 1.</u> That the Official Zoning Maps referenced in Section 1.104 of the City of Charlotte Zoning Ordinance are hereby amended by changing the zoning of the property described on the attached map from R-3 to NS.

<u>Section 2</u>. The development and use of the property hereby rezoned shall be governed by the predetermined ordinance requirements applicable to such district category, the approved site plan for the district, and any additional approved rules, regulations, and conditions, all of which shall constitute the zoning regulations for the approved district and are binding on the property as an amendment to the regulations and to the Zoning Maps.

Section 3. That this ordinance shall become effective upon its adoption.

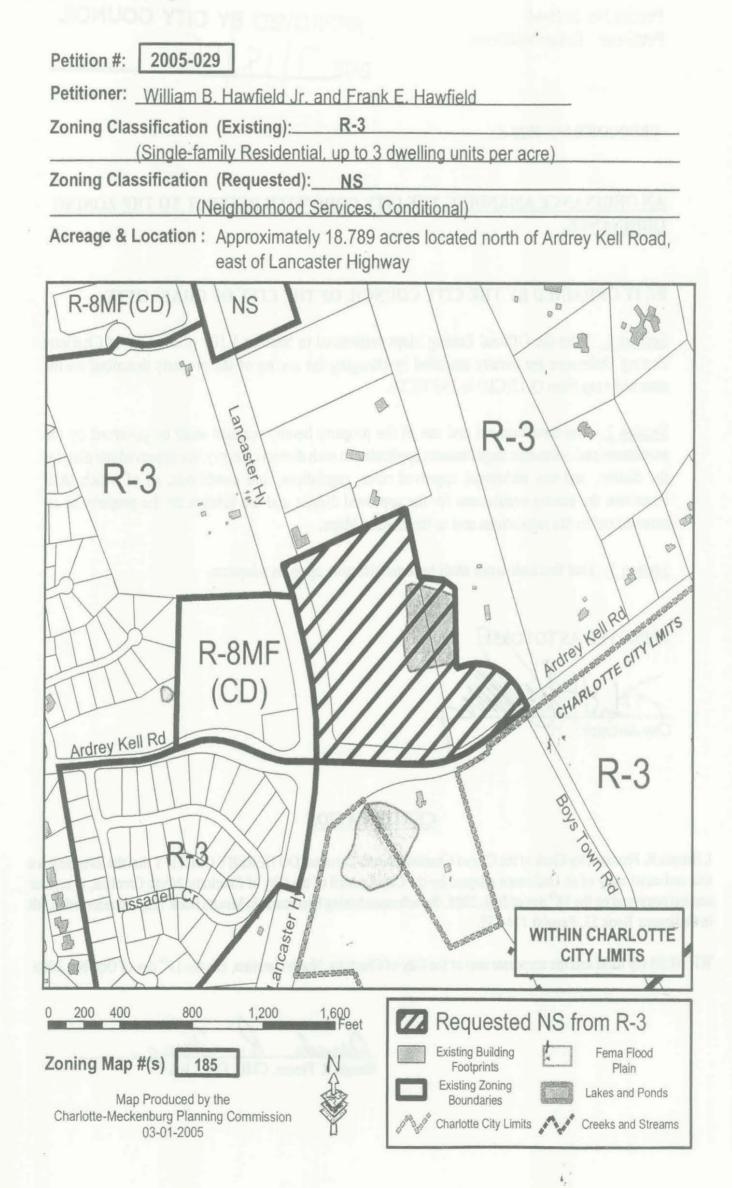
APPROVED AS TO FORM

CERTIFICATION

I, Brenda R. Freeze, City Clerk of the City of Charlotte, North Carolina, DO HEREBY CERTIFY that the foregoing is a true and exact copy of an Ordinance adopted by the City Council of the City of Charlotte, North Carolina, in regular session convened on the 18th day of July, 2005, the reference having been made in Minute Book 122, and recorded in full in Ordinance Book 53, Page(s) 772-773.

WITNESS my hand and the corporate seal of the City of Charlotte, North Carolina, this the 24th day of January, 2006.

2



> Petition No. 2005-64 Petitioner: Robert Middleton

APPROVED BY CITY COUNCIL DATE 71805

ORDINANCE NO. 3026-Z

AN ORDINANCE AMENDING THE CITY CODE WITH RESPECT TO THE ZONING ORDINANCE.

BE IT ORDAINED BY THE CITY COUNCIL OF THE CITY OF CHARLOTTE:

<u>Section 1.</u> That the Official Zoning Maps referenced in Section 1.104 of the City of Charlotte Zoning Ordinance are hereby amended by changing the zoning of the property described on the attached map from O-15(CD) to INST(CD).

<u>Section 2</u>. The development and use of the property hereby rezoned shall be governed by the predetermined ordinance requirements applicable to such district category, the approved site plan for the district, and any additional approved rules, regulations, and conditions, all of which shall constitute the zoning regulations for the approved district and are binding on the property as an amendment to the regulations and to the Zoning Maps.

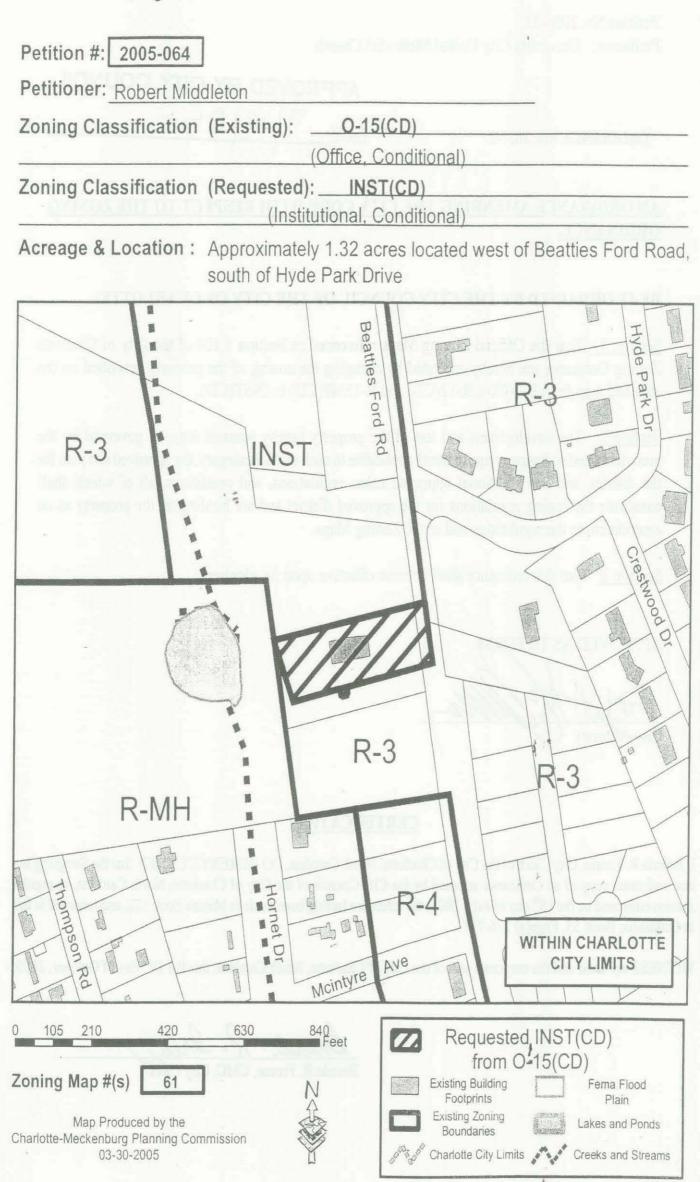
Section 3. That this ordinance shall become effective upon its adoption.

APPROVED AS TO FORM

CERTIFICATION

I, Brenda R. Freeze, City Clerk of the City of Charlotte, North Carolina, DO HEREBY CERTIFY that the foregoing is a true and exact copy of an Ordinance adopted by the City Council of the City of Charlotte, North Carolina, in regular session convened on the 18th day of July, 2005, the reference having been made in Minute Book 122, and recorded in full in Ordinance Book 53, Page(s) 774-775.

WITNESS my hand and the corporate seal of the City of Charlotte, North Carolina, this the 19th day of October, 2005.



> Petition No. 2005-83 Petitioner: Univergity City United Methodist Church

APPROVED BY CITY COUNCIL

ORDINANCE NO. 3027-Z

AN ORDINANCE AMENDING THE CITY CODE WITH RESPECT TO THE ZONING ORDINANCE.

BE IT ORDAINED BY THE CITY COUNCIL OF THE CITY OF CHARLOTTE:

<u>Section 1.</u> That the Official Zoning Maps referenced in Section 1.104 of the City of Charlotte Zoning Ordinance are hereby amended by changing the zoning of the property described on the attached map from B-2(CD), R-12(CD) and R-15MF(CD) to INST(CD).

<u>Section 2</u>. The development and use of the property hereby rezoned shall be governed by the predetermined ordinance requirements applicable to such district category, the approved site plan for the district, and any additional approved rules, regulations, and conditions, all of which shall constitute the zoning regulations for the approved district and are binding on the property as an amendment to the regulations and to the Zoning Maps.

Section 3. That this ordinance shall become effective upon its adoption.

124

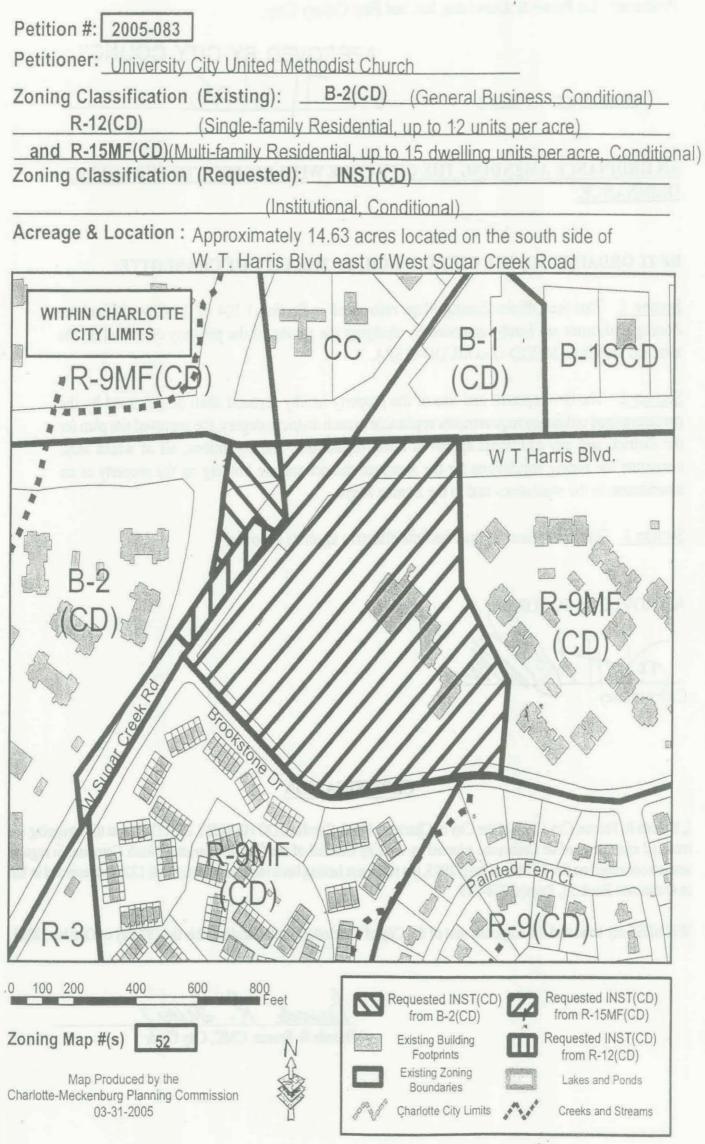
APPROVED AS TO FORM

orney

CERTIFICATION

I, Brenda R. Freeze, City Clerk of the City of Charlotte, North Carolina, DO HEREBY CERTIFY that the foregoing is a true and exact copy of an Ordinance adopted by the City Council of the City of Charlotte, North Carolina, in regular session convened on the 18th day of July, 2005, the reference having been made in Minute Book 122, and recorded in full in Ordinance Book 53, Page(s) 776-777.

WITNESS my hand and the corporate seal of the City of Charlotte, North Carolina, this the 19th day of October, 2005.



4,

Petition No. 2005-84 Petitioner: Lat Purser & Associates, Inc. and First Colony Corp.

APPROVED BY CITY COUNCIL

ORDINANCE NO. 3028-Z

AN ORDINANCE AMENDING THE CITY CODE WITH RESPECT TO THE ZONING ORDINANCE.

BE IT ORDAINED BY THE CITY COUNCIL OF THE CITY OF CHARLOTTE:

<u>Section 1.</u> That the Official Zoning Maps referenced in Section 1.104 of the City of Charlotte Zoning Ordinance are hereby amended by changing the zoning of the property described on the attached map from MUDD-O to MUDD-O SPA.

<u>Section 2</u>. The development and use of the property hereby rezoned shall be governed by the predetermined ordinance requirements applicable to such district category, the approved site plan for the district, and any additional approved rules, regulations, and conditions, all of which shall constitute the zoning regulations for the approved district and are binding on the property as an amendment to the regulations and to the Zoning Maps.

Section 3. That this ordinance shall become effective upon its adoption.

APPROVED AS TO FORM Homey

CERTIFICATION

I, Brenda R. Freeze, City Clerk of the City of Charlotte, North Carolina, DO HEREBY CERTIFY that the foregoing is a true and exact copy of an Ordinance adopted by the City Council of the City of Charlotte, North Carolina, in regular session convened on the 18th day of July, 2005, the reference having been made in Minute Book 122, and recorded in full in Ordinance Book 53, Page(s) 778-779

WITNESS my hand and the corporate seal of the City of Charlotte, North Carolina, this the 19th day of October, 2005.

Petition #: 2005-084

Petitioner: Lat Purser & Associates, INC. and First Colony Corporation

Zoning Classification (Existing): ____MUDD-O

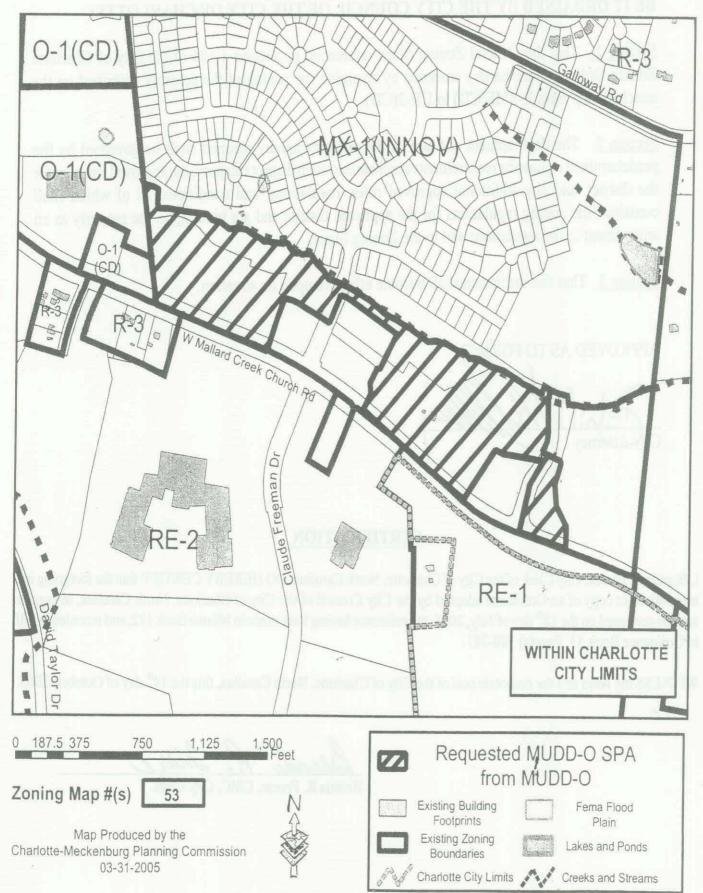
(Mixed-Use Urban Development District, Optional, Conditional

.

Zoning Classification (Requested): MUDD-O SPA

(Mixed-Use Urban Development District, Optional, Conditional, Site Plan Amendment)

Acreage & Location : Approximately 24 acres located north of W Mallard Creek Church Rd and its intersection with Claude Freeman Dr.



> Petition No. 2005-87 Petitioner: Blue Sky Partners

ORDINANCE NO. 3029-Z

AN ORDINANCE AMENDING THE CITY CODE WITH RESPECT TO THE ZONING ORDINANCE.

APPROVED BY OITY COUNCIL

BE IT ORDAINED BY THE CITY COUNCIL OF THE CITY OF CHARLOTTE:

<u>Section 1.</u> That the Official Zoning Maps referenced in Section 1.104 of the City of Charlotte Zoning Ordinance are hereby amended by changing the zoning of the property described on the attached map from R-8MF(CD) to UR-2(CD).

<u>Section 2</u>. The development and use of the property hereby rezoned shall be governed by the predetermined ordinance requirements applicable to such district category, the approved site plan for the district, and any additional approved rules, regulations, and conditions, all of which shall constitute the zoning regulations for the approved district and are binding on the property as an amendment to the regulations and to the Zoning Maps.

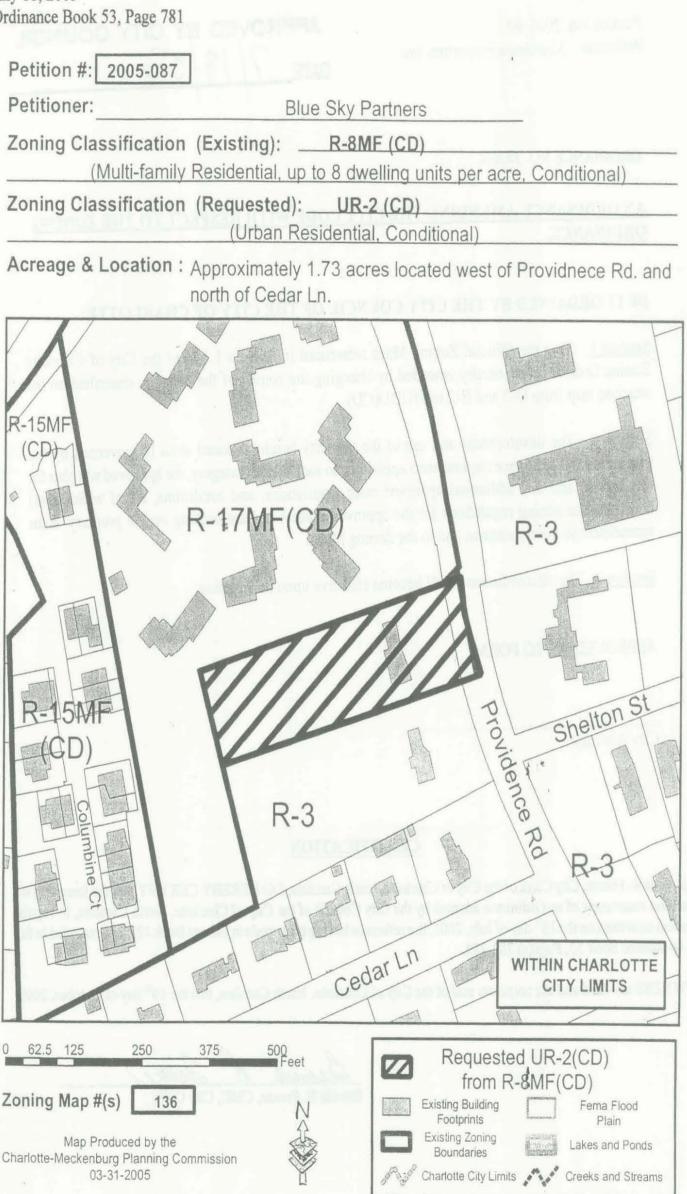
Section 3. That this ordinance shall become effective upon its adoption.

APPROVED AS TO FORM

CERTIFICATION

I, Brenda R. Freeze, City Clerk of the City of Charlotte, North Carolina, DO HEREBY CERTIFY that the foregoing is a true and exact copy of an Ordinance adopted by the City Council of the City of Charlotte, North Carolina, in regular session convened on the 18th day of July, 2005, the reference having been made in Minute Book 122, and recorded in full in Ordinance Book 53, Page(s) 780-781.

WITNESS my hand and the corporate seal of the City of Charlotte, North Carolina, this the 19th day of October, 2005.



> Petition No. 2005-90 Petitioner: Morehead Properties, Inc.

ORDINANCE NO. 3030-Z

AN ORDINANCE AMENDING THE CITY CODE WITH RESPECT TO THE ZONING ORDINANCE.

DATE

APPROVED BY CITY COUNCIL

BE IT ORDAINED BY THE CITY COUNCIL OF THE CITY OF CHARLOTTE:

<u>Section 1.</u> That the Official Zoning Maps referenced in Section 1.104 of the City of Charlotte Zoning Ordinance are hereby amended by changing the zoning of the property described on the attached map from O-2 and B-2 to MUDD(CD).

<u>Section 2</u>. The development and use of the property hereby rezoned shall be governed by the predetermined ordinance requirements applicable to such district category, the approved site plan for the district, and any additional approved rules, regulations, and conditions, all of which shall constitute the zoning regulations for the approved district and are binding on the property as an amendment to the regulations and to the Zoning Maps.

Section 3. That this ordinance shall become effective upon its adoption.

APPROVED AS TO FORM:

City Attorney

CERTIFICATION

I, Brenda R. Freeze, City Clerk of the City of Charlotte, North Carolina, DO HEREBY CERTIFY that the foregoing is a true and exact copy of an Ordinance adopted by the City Council of the City of Charlotte, North Carolina, in regular session convened on the 18th day of July, 2005, the reference having been made in Minute Book 122, and recorded in full in Ordinance Book 53, Page(s) 782-783.

WITNESS my hand and the corporate seal of the City of Charlotte, North Carolina, this the 19th day of October, 2005.

Petition #: 2005-090

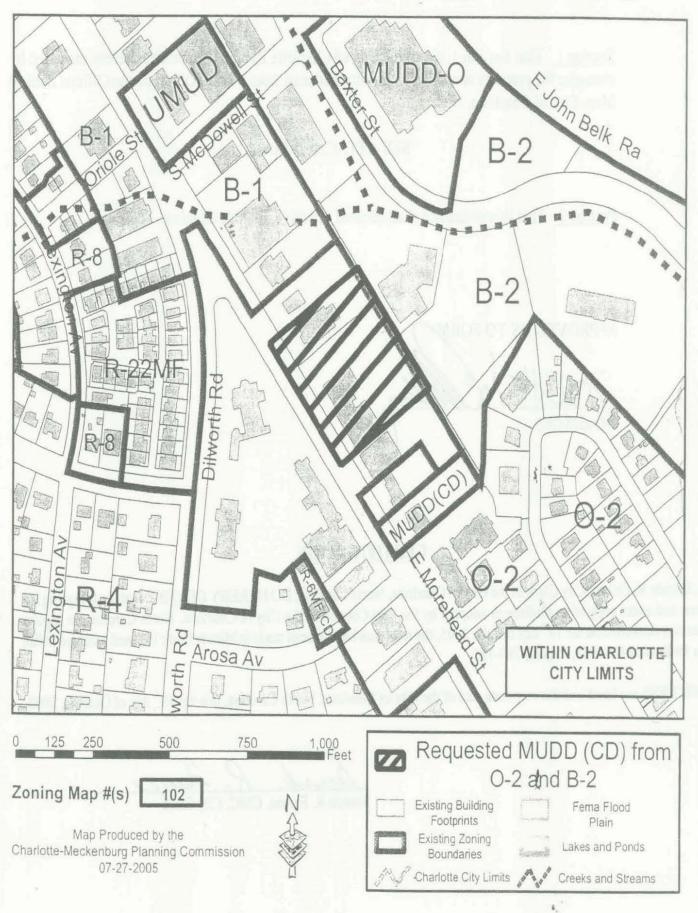
Petitioner: Morehead Properties, Incorporated

Zoning Classification (Existing): ____O-2 (Office) and

B-2 (General Business)

Zoning Classification (Requested): <u>MUDD (CD)</u> (Mixed-Use Urban Development District, Conditional)

Acreage & Location : Approximately 2.9 acres located east of E. Morehead St. and south of the intersection of E. Morehead and Dilworth Rd.



CITY ZONE CHANGE	
AFT THE THE COULT	1
L	
ORDINANCE NO. 3031-Z	

Petition No. 2005-91 Petitioner: HHHunt Corporation

ZONING REGULATIONS

BE IT ORDAINED BY THE CITY COUNCIL OF THE CITY OF CHARLOTTE:

Section 1. That Section 1.104 of the City of Charlotte Zoning Ordinance is hereby amended by changing the property identified on the attached map from I-2 to TOD-M on the Official Zoning Map, City of Charlotte, N.C.

SEE ATTACHED MAP

Section 2. That this ordinance shall become effective upon its adoption.

APPROVED AS TO FORM Attorney

CERTIFICATION

I, Brenda R. Freeze, City Clerk of the City of Charlotte, North Carolina, DO HEREBY CERTIFY that the foregoing is a true and exact copy of an Ordinance adopted by the City Council of the City of Charlotte, North Carolina, in regular session convened on the 18th day of July, 2005, the reference having been made in Minute Book 122, and recorded in full in Ordinance Book 53, Page(s) 784-785.

WITNESS my hand and the corporate seal of the City of Charlotte, North Carolina, this the 19th day of October, 2005.

Brenda R. Freeze, CMC, City Clerk

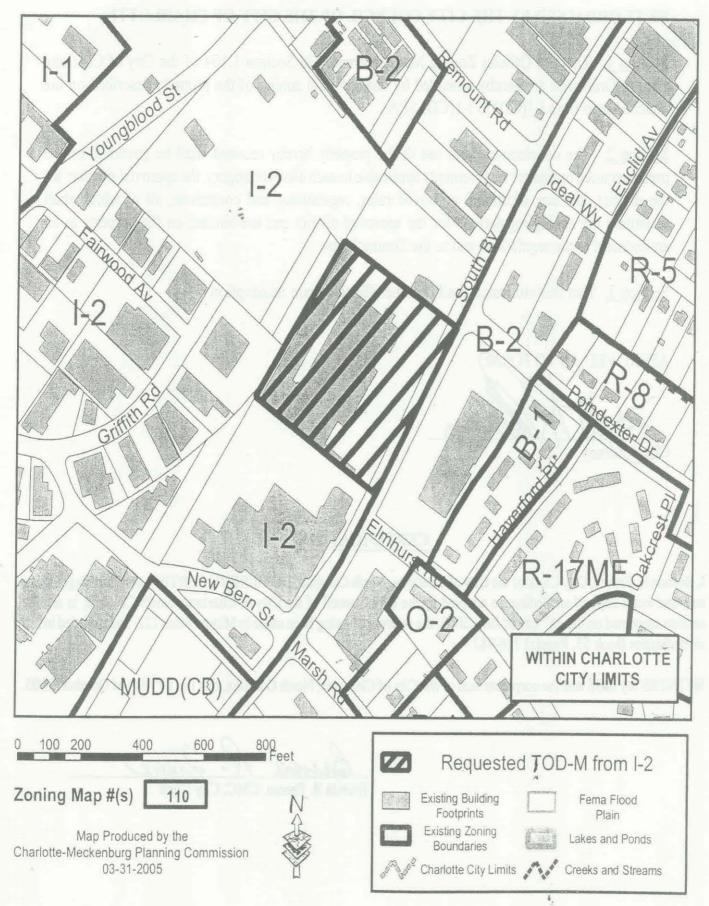
Petition #: 2005-091

Petitioner: HH Hunt Corp. by James Nicholson

(General Industrial)

Zoning Classification (Requested): <u>TOD-M</u> (Transit Oriented Development, Mixed-use)

Acreage & Location : Approximately 4.919 acres located west of South Blvd and north of New Bern St.



> Petition No. 2005-94 Petitioner: Samaritan's Purse.

ORDINANCE NO. 3032-Z

AN ORDINANCE AMENDING THE CITY CODE WITH RESPECT TO THE ZONING ORDINÁNCE.

BE IT ORDAINED BY THE CITY COUNCIL OF THE CITY OF CHARLOTTE:

<u>Section 1.</u> That the Official Zoning Maps referenced in Section 1.104 of the City of Charlotte Zoning Ordinance are hereby amended by changing the zoning of the property described on the attached map from I-1(CD) to I-1(CD) SPA.

<u>Section 2</u>. The development and use of the property hereby rezoned shall be governed by the predetermined ordinance requirements applicable to such district category, the approved site plan for the district, and any additional approved rules, regulations, and conditions, all of which shall constitute the zoning regulations for the approved district and are binding on the property as an amendment to the regulations and to the Zoning Maps.

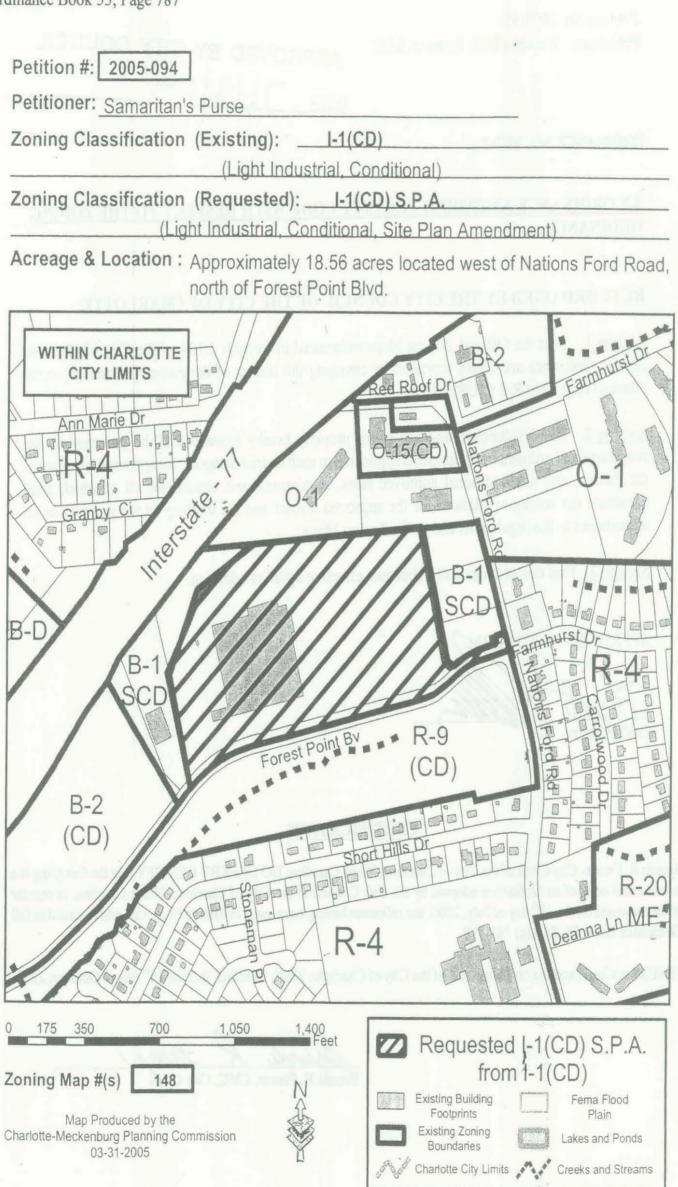
Section 3. That this ordinance shall become effective upon its adoption.

APPROVED AS TO FORM Srnev

CERTIFICATION

I, Brenda R. Freeze, City Clerk of the City of Charlotte, North Carolina, DO HEREBY CERTIFY that the foregoing is a true and exact copy of an Ordinance adopted by the City Council of the City of Charlotte, North Carolina, in regular session convened on the 18th day of July, 2005, the reference having been made in Minute Book 122, and recorded in full in Ordinance Book 53, Page(s) 786-787.

WITNESS my hand and the corporate seal of the City of Charlotte, North Carolina, this the 19th day of October, 2005.



> Petition No. 2005-95. Petitioner: Westerly Hills Partners, LLC.

APPROVED BY CITY COUNCIL

ORDINANCE NO. 3033-Z

AN ORDINANCE AMENDING THE CITY CODE WITH RESPECT TO THE ZONING ORDINANCE.

BE IT ORDAINED BY THE CITY COUNCIL OF THE CITY OF CHARLOTTE:

<u>Section 1.</u> That the Official Zoning Maps referenced in Section 1.104 of the City of Charlotte Zoning Ordinance are hereby amended by changing the zoning of the property described on the attached map from R-8 to UR-2(CD).

<u>Section 2</u>. The development and use of the property hereby rezoned shall be governed by the predetermined ordinance requirements applicable to such district category, the approved site plan for the district, and any additional approved rules, regulations, and conditions, all of which shall constitute the zoning regulations for the approved district and are binding on the property as an amendment to the regulations and to the Zoning Maps.

Section 3. That this ordinance shall become effective upon its adoption.

0.00 F

APPROVED AS TO FORM

CERTIFICATION

I, Brenda R. Freeze, City Clerk of the City of Charlotte, North Carolina, DO HEREBY CERTIFY that the foregoing is a true and exact copy of an Ordinance adopted by the City Council of the City of Charlotte, North Carolina, in regular session convened on the 18th day of July, 2005, the reference having been made in Minute Book 122, and recorded in full in Ordinance Book 53, Page(s) 788-789.

WITNESS my hand and the corporate seal of the City of Charlotte, North Carolina, this the 19th day of October, 2005.

Petition #: 2005-095

Petitioner: Westerly Hills Partners, LLC

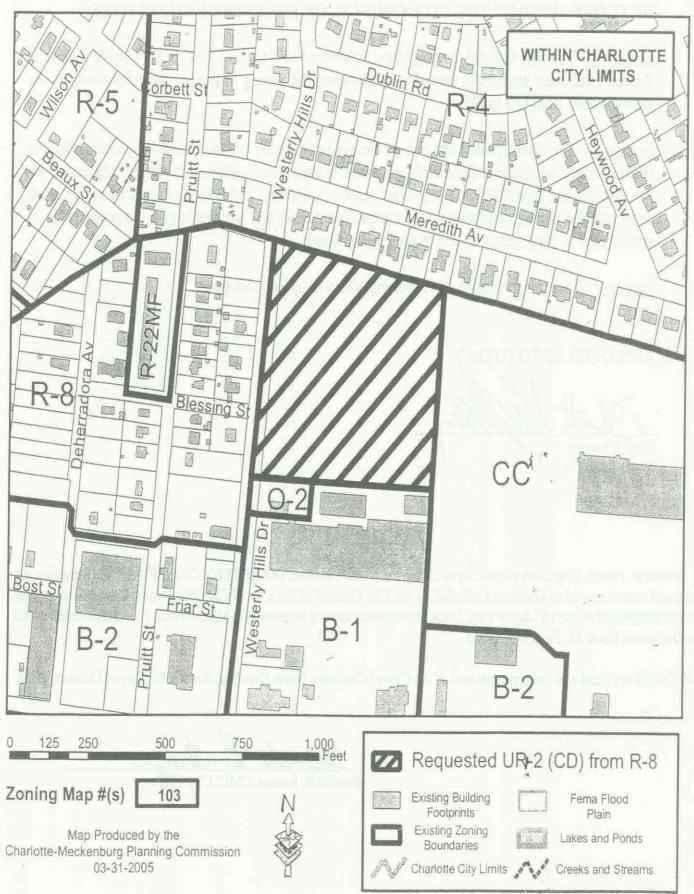
Zoning Classification (Existing): _____R-8___

(Single-family Residential, up to 8 dwelling units per acre)

Zoning Classification (Requested): <u>UR-2 (CD)</u>

(Urban Residential, Conditional)

Acreage & Location : Approximately 7.26 acres located east of Westerly Hills Dr. and south of Meredith Ave.



> Petition No. 2005-96 Petitioner: Friendship CDC.

ORDINANCE NO. 3034-Z

AN ORDINANCE AMENDING THE CITY CODE WITH RESPECT TO THE ZONING ORDINANCE.

BE IT ORDAINED BY THE CITY COUNCIL OF THE CITY OF CHARLOTTE:

<u>Section 1.</u> That the Official Zoning Maps referenced in Section 1.104 of the City of Charlotte Zoning Ordinance are hereby amended by changing the zoning of the property described on the attached map from O-2 to NS.

<u>Section 2</u>. The development and use of the property hereby rezoned shall be governed by the predetermined ordinance requirements applicable to such district category, the approved site plan for the district, and any additional approved rules, regulations, and conditions, all of which shall constitute the zoning regulations for the approved district and are binding on the property as an amendment to the regulations and to the Zoning Maps.

Section 3. That this ordinance shall become effective upon its adoption.

1.1.4

APPROVED AS TO FORM

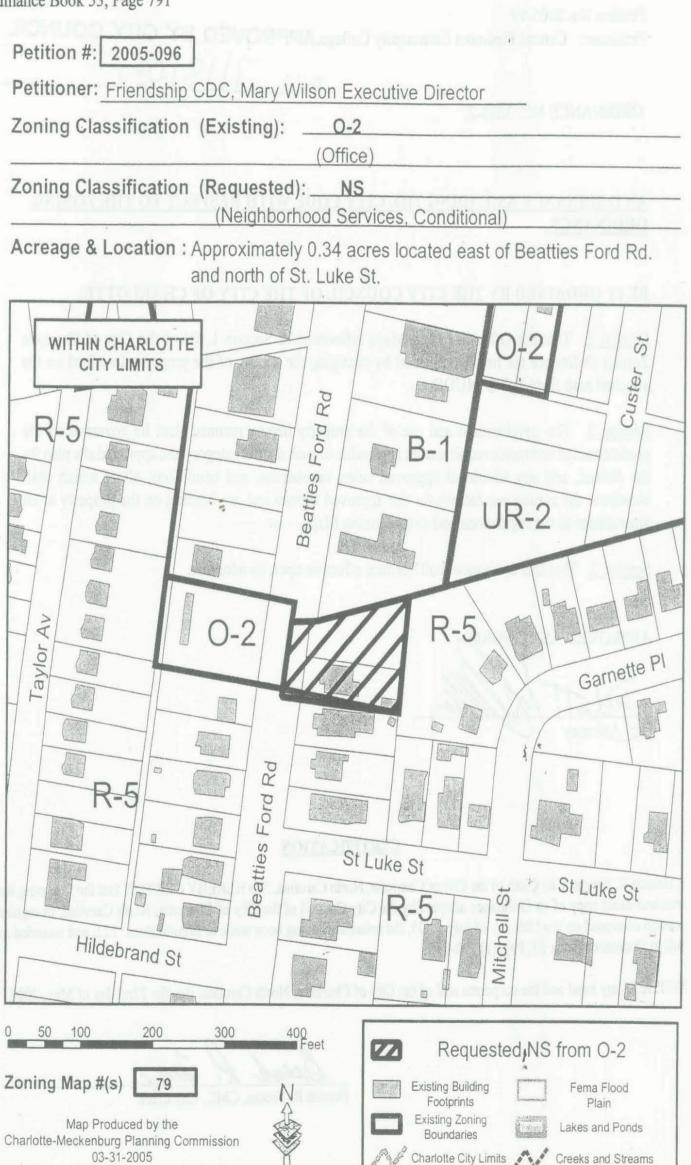
City Attorney

CERTIFICATION

I, Brenda R. Freeze, City Clerk of the City of Charlotte, North Carolina, DO HEREBY CERTIFY that the foregoing is a true and exact copy of an Ordinance adopted by the City Council of the City of Charlotte, North Carolina, in regular session convened on the 18th day of July, 2005, the reference having been made in Minute Book 122, and recorded in full in Ordinance Book 53, Page(s) 790-791.

WITNESS my hand and the corporate seal of the City of Charlotte, North Carolina, this the 19th day of October, 2005.

Brenda R Freeze, CMC.



Petition No. 2005-99 Petitioner: Central Piedmont Community College. APPROVED BY CITY COUNCIL

DAI

ORDINANCE NO. 3035-Z

AN ORDINANCE AMENDING THE CITY CODE WITH RESPECT TO THE ZONING ORDINANCE.

BE IT ORDAINED BY THE CITY COUNCIL OF THE CITY OF CHARLOTTE:

<u>Section 1.</u> That the Official Zoning Maps referenced in Section 1.104 of the City of Charlotte Zoning Ordinance are hereby amended by changing the zoning of the property described on the attached map from B-2 to MUDD-O.

<u>Section 2</u>. The development and use of the property hereby rezoned shall be governed by the predetermined ordinance requirements applicable to such district category, the approved site plan for the district, and any additional approved rules, regulations, and conditions, all of which shall constitute the zoning regulations for the approved district and are binding on the property as an amendment to the regulations and to the Zoning Maps.

Section 3. That this ordinance shall become effective upon its adoption.

APPROVED AS TO FORM

CERTIFICATION

I, Brenda R. Freeze, City Clerk of the City of Charlotte, North Carolina, DO HEREBY CERTIFY that the foregoing is a true and exact copy of an Ordinance adopted by the City Council of the City of Charlotte, North Carolina, in regular session convened on the 18th day of July, 2005, the reference having been made in Minute Book 122, and recorded in full in Ordinance Book 53, Page(s) 792-793.

WITNESS my hand and the corporate seal of the City of Charlotte, North Carolina, this the 22nd day of May, 2006.

Petition #: 2005-099

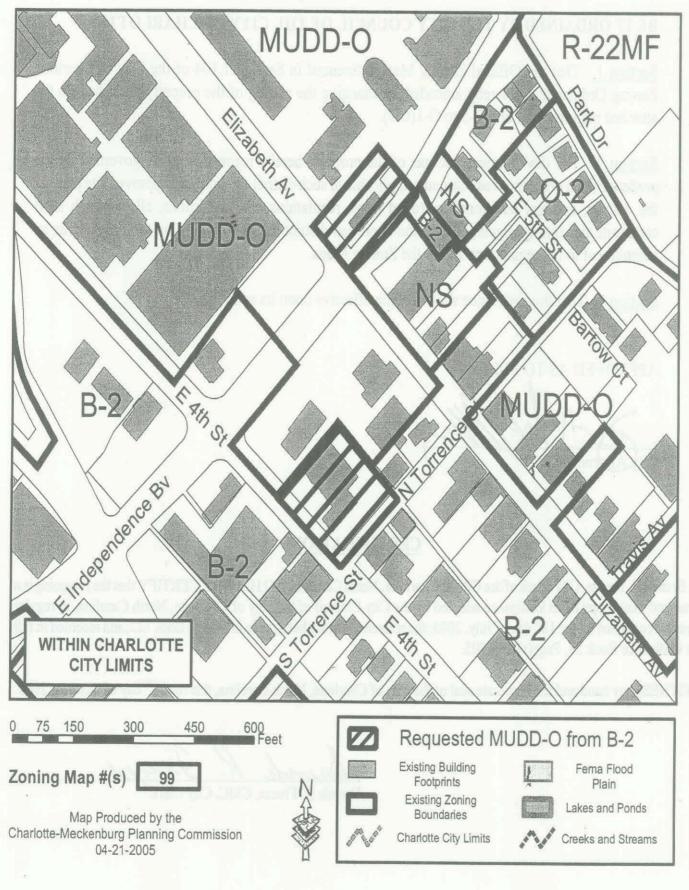
Petitioner: Central Piedmont Community College

Zoning Classification (Existing): B-2 (General Business)

Zoning Classification (Requested): <u>MUDD-O</u>

(Mixed Use Development District, Optional, Conditional)

Acreage & Location : Approximately 1.186 total acres located at the intersection of E. 4th St. and N. Torrernce St. and the intersection of Elizabeth Ave. and Independence Blvd.



> Petition No. 2005-97 Petitioner: Allen Properties of Charlotte Inc..

ORDINANCE NO. 3036-Z

AN ORDINANCE AMENDING THE CITY CODE WITH RESPECT TO THE ZONING ORDINANCE.

BE IT ORDAINED BY THE CITY COUNCIL OF THE CITY OF CHARLOTTE:

<u>Section 1.</u> That the Official Zoning Maps referenced in Section 1.104 of the City of Charlotte Zoning Ordinance are hereby amended by changing the zoning of the property described on the attached map from I-1 and R-5 to O-1(CD).

<u>Section 2</u>. The development and use of the property hereby rezoned shall be governed by the predetermined ordinance requirements applicable to such district category, the approved site plan for the district, and any additional approved rules, regulations, and conditions, all of which shall constitute the zoning regulations for the approved district and are binding on the property as an amendment to the regulations and to the Zoning Maps.

Section 3. That this ordinance shall become effective upon its adoption.

1 1

APPROVED BY CITY COUNCIL

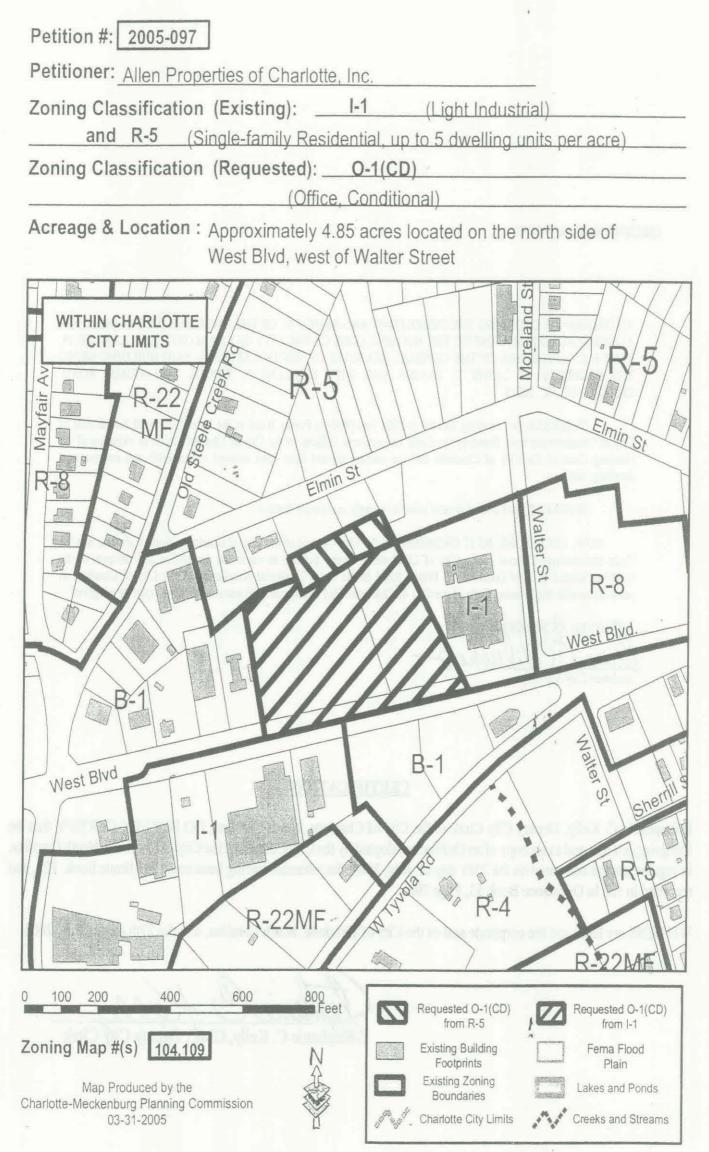
APPROVED AS TO FORM

CERTIFICATION

I, Brenda R. Freeze, City Clerk of the City of Charlotte, North Carolina, DO HEREBY CERTIFY that the foregoing is a true and exact copy of an Ordinance adopted by the City Council of the City of Charlotte, North Carolina, in regular session convened on the 18th day of July, 2005, the reference having been made in Minute Book 122, and recorded in full in Ordinance Book 53, Page(s) 794-795.

WITNESS my hand and the corporate seal of the City of Charlotte, North Carolina, this the 19th day of October, 2005.

Brenda R. Freeze, CMC, City Clerk



4