#### CITY ZONE CHANGE

Petition No. 00-20 Fairfield Residential, LLC

ORDINANCE NO. 1555-Z

#### ZONING REGULATIONS

#### BE IT ORDAINED BY THE CITY COUNCIL OF THE CITY OF CHARLOTTE:

Section 1. That Section 1.104 of the City of Charlotte Zoning Ordinance is hereby amended by changing the property identified as approximately 3.3 acres located between South Church Street and Winnifred Street, north of West Bland Street (tax parcel 073-271-08) from General Industrial (I-2) to Mixed Use Development District (MUDD) on the Official Zoning Map, City of Charlotte, N.C.

## SEE ATTACHED MAP

Section 2. That this ordinance shall become effective upon its adoption.

APPROVED AS TO FORM:

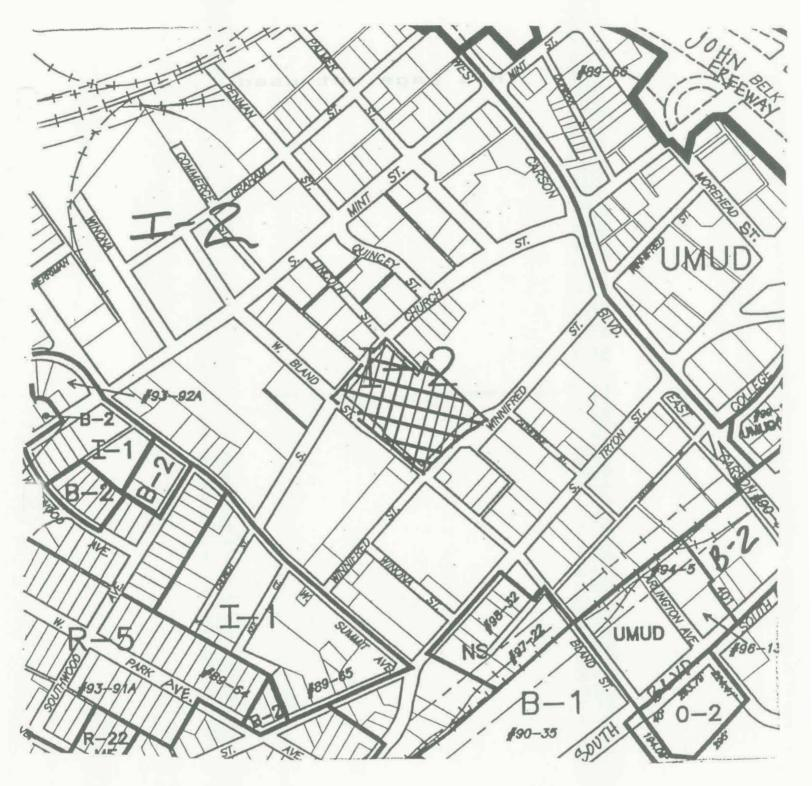
City Attorney

I, Brenda R. Freeze City Clerk of the City of Charlotte, North Carolina, DO HEREBY CERTIFY that the foregoing is a true and exact copy of an Ordinance adopted by the City Council of the City of Charlotte, North Carolina, in regular session convened on the 19th day of June, 2000, the reference having been made in Minute Book 115, and recorded in full in Ordinance Book 50 , Page(s) 360-361

WITNESS my hand and the corporate seal of the City of Charlotte, North Carolina, this the 6th day of July , 2000.

Brenda R. Freeze, CMC, City Clerk

June 19, 2000 Ordinance Book 50, Page 361 Petition #: 2000-20 Petitioner: Fairfield Residential, LLC Hearing Date: MAY 19, 2000 Classification (Existing): I-2 Zoning Classification (Requested): MUDD Location: Approximately 3.3 acres located between S. Church Street and Winnifred Street, north of W. Bland Street.



Zoning Map #(s): 102

Scale: 1" = 400'

Profilment P. 2000-20 Profilment Parinield Residented, CEC Handles Dates May 18, 2440 Classification (Science): 13 Contes Classification (Represented): MUDD Longers, Approximately 13 with Incited Informer.

This page not used

#### CITY ZONE CHANGE

Petition No. 00-37 J. T. Cochrane, N. Griffin, and P.E. Lewis, Sr.

ORDINANCE NO. 1556-Z

## ZONING REGULATIONS

## BE IT ORDAINED BY THE CITY COUNCIL OF THE CITY OF CHARLOTTE:

<u>Section 1.</u> That Section 1.104 of the City of Charlotte Zoning Ordinance is hereby amended by changing the property identified as approximately 18.4 acres located on the east side of West Sugar Creek Road, and south of Enoch Drive (tax parcels 043-103-27 and 043-103-09) from R-3 (Single Family) to R-5 (Single Family) on the Official Zoning Map, City of Charlotte, N.C.

#### SEE ATTACHED MAP

Section 2. That this ordinance shall become effective upon its adoption.

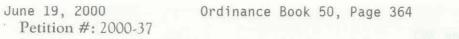
APPROVED AS TO FORM:

I, <u>Brenda R. Freeze</u> City Clerk of the City of Charlotte, North Carolina, DO HEREBY CERTIFY that the foregoing is a true and exact copy of an Ordinance adopted by the City Council of the City of Charlotte, North Carolina, in regular session convened on the 19<sup>th</sup> day of June, 2000, the reference having been made in Minute Book <u>115</u>, and recorded in full in Ordinance Book <u>50</u>, Page(s) <u>363-364</u>.

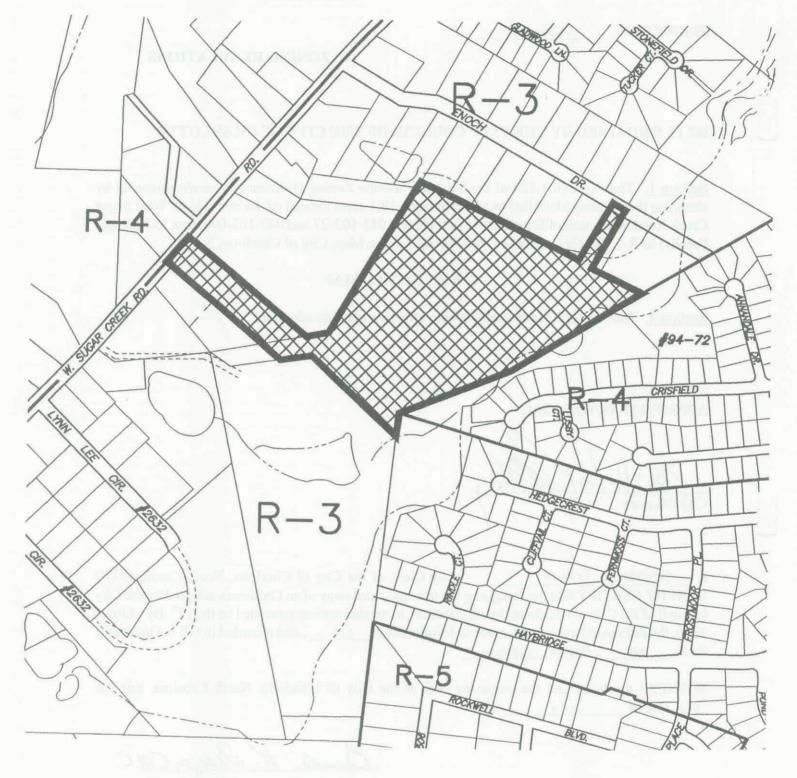
WITNESS my hand and the corporate seal of the City of Charlotte, North Carolina, this the <u>6th day of</u> July , 2000.

Bunda R. Freye, CMC

Brenda R. Freeze, CMC, City Clerk



- Petitioner: Jennifer T. Cochrane, Naomi Griffin and Phillip E. Lewis, Sr.
- Hearing Date: May 18, 2000
- Zoning Classification (Existing): R-3
- Zoning Classification (Requested): R-5
- Location: Approximately 18.446 acres located on the east side of W. Sugar Creek Road, south of Enoch Drive.



Zoning Map #(s): 59

Scale: 1"= 400'

This page not used

#### CITY ZONE CHANGE

Petition No. 00-40 Camden Square Associates, LLC

ORDINANCE NO. 1557-Z

#### ZONING REGULATIONS

## BE IT ORDAINED BY THE CITY COUNCIL OF THE CITY OF CHARLOTTE:

<u>Section 1.</u> That Section 1.104 of the City of Charlotte Zoning Ordinance is hereby amended by changing the property identified as approximately 6.5 acres located on the southeast corner of South Tryon Street and West Worthington Avenue (tax parcels 121-012-01,02, 07-10,12-17) from I-2 (General Industrial) and UMUD (Uptown Mixed Use District) to MUDD (Mixed Use Development District) on the Official Zoning Map, City of Charlotte, N.C.

#### SEE ATTACHED MAP

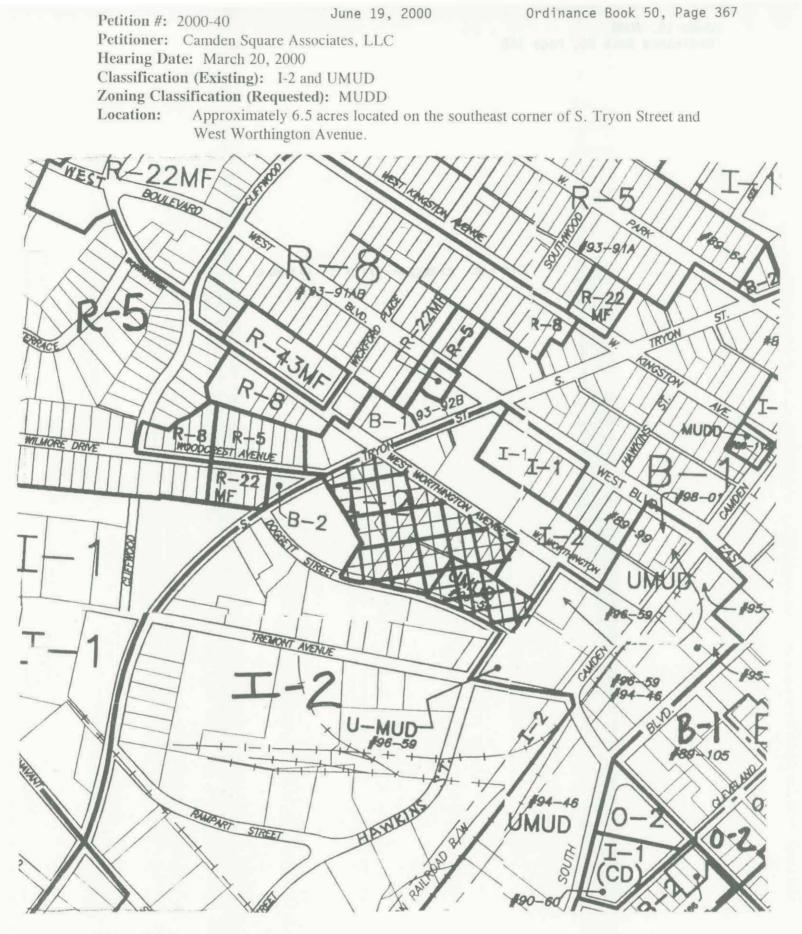
Section 2. That this ordinance shall become effective upon its adoption.

APPROVED AS TO FORM:

I,  $2/c_{4}$  City Clerk of the City of Charlotte, North Carolina, DO HEREBY CERTIFY that the foregoing is a true and exact copy of an Ordinance adopted by the City Council of the City of Charlotte, North Carolina, in regular session convened on the 19<sup>th</sup> day of June, 2000, the reference having been made in Minute Book \_//5\_, and recorded in full in Ordinance Book \_50\_\_\_, Page(s) \_3(6-367\_

WITNESS my hand and the corporate seal of the City of Charlotte, North Carolina, this the  $\underline{/94}$  day of  $\underline{)}$ , 2000.

Han S. Dieher, and



Zoning Map #(s): 102, 103

Scale: 1" = 400'

This page not used

#### CITY ZONE CHANGE

Petition No. 00-54 Thompson Children's Home, Inc.

ORDINANCE NO. 1558-Z

#### ZONING REGULATIONS

## BE IT ORDAINED BY THE CITY COUNCIL OF THE CITY OF CHARLOTTE:

<u>Section 1.</u> That Section 1.104 of the City of Charlotte Zoning Ordinance is hereby amended by changing the property identified as approximately 40 acres located at the end of St. Peter's Lane, north of Margaret Wallace Road (tax parcel 165-151-05) from R-4 (Single Family) to INST (Institutional) on the Official Zoning Map, City of Charlotte, N.C.

# SEE ATTACHED MAP

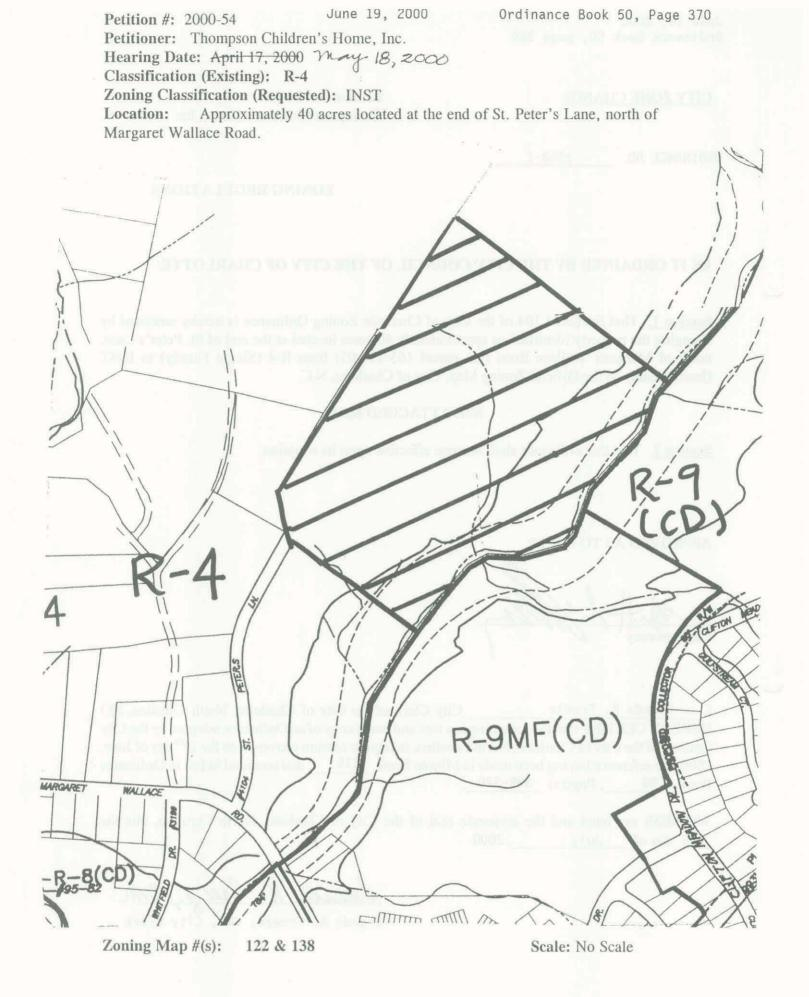
Section 2. That this ordinance shall become effective upon its adoption.

APPROVED AS TO FORM:

I, <u>Brenda R. Freeze</u> City Clerk of the City of Charlotte, North Carolina, DO HEREBY CERTIFY that the foregoing is a true and exact copy of an Ordinance adopted by the City Council of the City of Charlotte, North Carolina, in regular session convened on the  $19^{th}$  day of June, 2000, the reference having been made in Minute Book <u>115</u>, and recorded in full in Ordinance Book <u>50</u>, Page(s) <u>369-370</u>.

WITNESS my hand and the corporate seal of the City of Charlotte, North Carolina, this the <u>6th</u> day of <u>July</u>, 2000.

Brenda R. Freeze, CMC, City Clerk



#### MOTTA TRADE SPINOS

# This page not used

elements the perpense determined as approximately 7.3 errors forsited at the current of buildory stread and Month Devictions denset and East 32<sup>rd</sup> Stream (the purch 0850780110mm Oriented barbarbarbarbarbarb). Speci Light Industrial (1-1) as the Official Controp Man. Clay of Devices St.

#### AM GRHDATTA dels

NUMBER OF THE REPORT OF THE DEPOSITION STREET, THE REPORT OF THE REPORT OF

Figure 1: Presses City (1988) City (1988) of the City of Charlette, Much Carolina, DO Carolin

with the X we hand and the composite and of the City of Chinkows, North Cardins, this the

Brands R. France, ChC. City Clark.

#### CITY ZONE CHANGE

Petition No. 00-70 Highland Mills, LLC

ORDINANCE NO. 1559-Z

#### ZONING REGULATIONS

#### BE IT ORDAINED BY THE CITY COUNCIL OF THE CITY OF CHARLOTTE:

<u>Section 1.</u> That Section 1.104 of the City of Charlotte Zoning Ordinance is hereby amended by changing the property identified as approximately 9.3 acres located at the corner of Mallory Street and North Davidson Street and East 33<sup>rd</sup> Street (tax parcel 08307801) from General Industrial (I-2) to Light Industrial (I-1) on the Official Zoning Map, City of Charlotte, N.C.

#### SEE ATTACHED MAP

Section 2. That this ordinance shall become effective upon its adoption.

APPROVED AS TO FORM:

Sr. Dr. City Attorney

I, <u>Brenda R. Freeze</u> City Clerk of the City of Charlotte, North Carolina, DO HEREBY CERTIFY that the foregoing is a true and exact copy of an Ordinance adopted by the City Council of the City of Charlotte, North Carolina, in regular session convened on the 19<sup>th</sup> day of June, 2000, the reference having been made in Minute Book <u>115</u>, and recorded in full in Ordinance Book <u>50</u>, Page(s) <u>372-373</u>.

WITNESS my hand and the corporate seal of the City of Charlotte, North Carolina, this the <u>6th</u> day of <u>July</u>, 2000.

Bunda R. Freye, CMC

Brenda R. Freeze, CMC, City Clerk

June 19, 2000

Ordinance Book 50, Page 3/3

Petition #: 2000-70 Petitioner: Highland Mills, LLC Hearing Date: May 18, 2000 Zoning Classification (Existing): I-2

Zoning Classification (Requested): I-1 Location: Approximately 9.3 acres to

Approximately 9.3 acres located at the corner of Mallory Street and North Davidson Street, at the corner of Davidson Street and East 33<sup>rd</sup> Street and on the south side of Norfolk-Southern Railroad line.



Zoning Map #(s): 89

Scale: 1" = 300'

This page not used

100 H 1 1 H 100

Southed Mapping Contracts

## CITY ZONE CHANGE

Petition No. 00-74 The YMCA of Greater Charlotte

ORDINANCE NO. 1560-Z

## ZONING REGULATIONS

# BE IT ORDAINED BY THE CITY COUNCIL OF THE CITY OF CHARLOTTE:

Section 1. That Section 1.104 of the City of Charlotte Zoning Ordinance is hereby amended by changing the property identified as approximately 22.9 acres located at the corner of Providence Road and Providence Road West, north of Community House Road (tax parcel 229-041-07) from R-12PUD (Single Family Planned Unit Development) to INST (Institutional) on the Official Zoning Map, City of Charlotte, N.C.

## SEE ATTACHED MAP

Section 2. That this ordinance shall become effective upon its adoption.

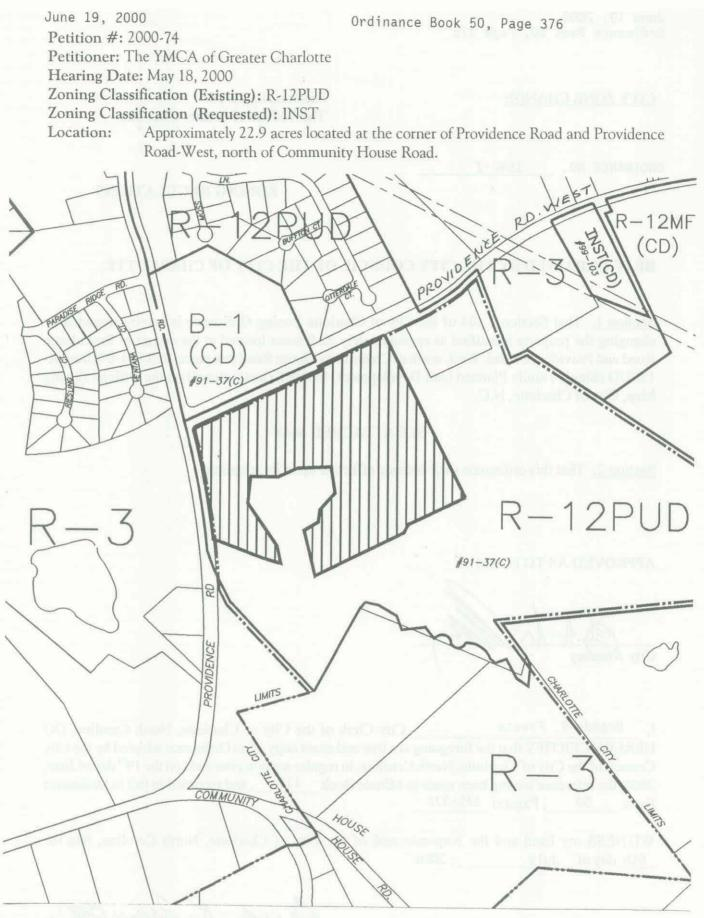
APPROVED AS TO FORM:

City Attorney

Brenda R. Freeze I. City Clerk of the City of Charlotte, North Carolina, DO HEREBY CERTIFY that the foregoing is a true and exact copy of an Ordinance adopted by the City Council of the City of Charlotte, North Carolina, in regular session convened on the 19th day of June, 2000, the reference having been made in Minute Book 115, and recorded in full in Ordinance Book 50 , Page(s) 375-376

WITNESS my hand and the corporate seal of the City of Charlotte, North Carolina, this the 6th\_day of \_July , 2000.

Brenda R. Freeze, CMC, City Clerk



Zoning Map #(s): 182

Scale: 1" = 510'

# This page not used

Alternating the property (doubtled as approximately T, i mean to share an earlier term former of the internetion of the internetion during the property (doubtled to the constraint of the internetion of the property (doubtled to the property (doubtle

AVM UTACHED PAYS

Section 3. That this artituines dual became effective upon its adoption

and the contraction

( <u>Brands</u> R. Leasts <u>Cardina</u> Check of the Cley of Charlette, Needs Candins, DO (1998) (1998) (2004) (2

WITMESS dig Terral and the propertie and of the City of Chaddine, Morely Caroline, this the 6th day of \_ 201 y

Brands S. Franze, GW., City Clark

CITY ZONE CHANGE

Petition No. 00-75 GDL Properties, Inc.

ORDINANCE NO. 1561-Z

ZONING REGULATIONS

#### BE IT ORDAINED BY THE CITY COUNCIL OF THE CITY OF CHARLOTTE:

Section 1. That Section 1.104 of the City of Charlotte Zoning Ordinance is hereby amended by changing the property identified as approximately 7.1 acres located at the northwestern corner of the intersection of Brookshire Boulevard and Mount Holly-Huntersville Road (tax parcel 023-271-33) from R-12MF(CD) (Multi-family) and O-15(CD) (Office) to B-1 (Neighborhood Business) on the Official Zoning Map, City of Charlotte, N.C.

## SEE ATTACHED MAP

Section 2. That this ordinance shall become effective upon its adoption.

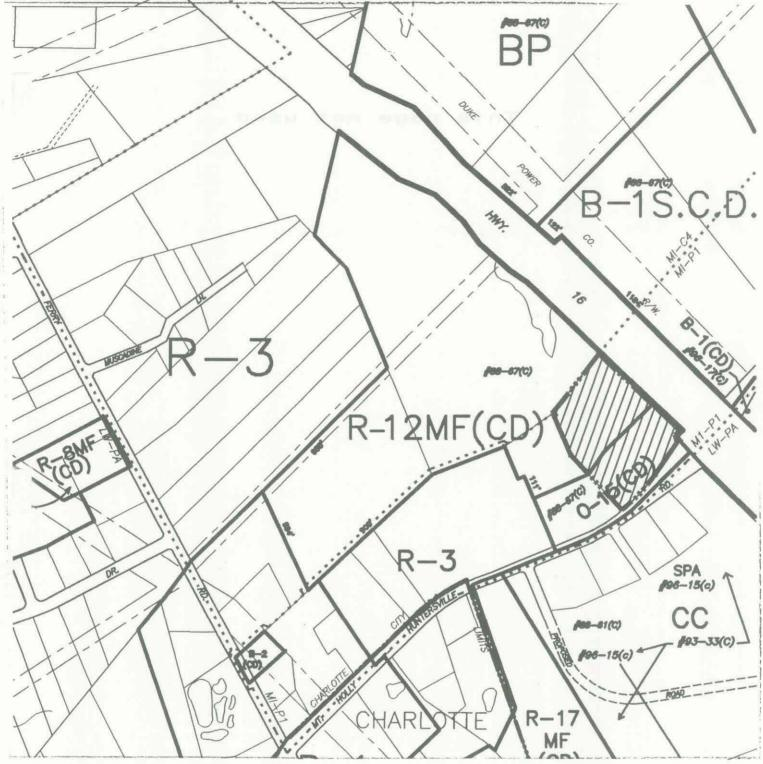
APPROVED AS TO FORM:

Brenda R. Freeze \_\_\_\_\_City Clerk of the City of Charlotte, North Carolina, DO I, HEREBY CERTIFY that the foregoing is a true and exact copy of an Ordinance adopted by the City Council of the City of Charlotte, North Carolina, in regular session convened on the 19th day of June, 2000, the reference having been made in Minute Book \_\_\_\_\_, and recorded in full in Ordinance Book 50 , Page(s) <u>378-379</u>.

WITNESS my hand and the corporate seal of the City of Charlotte, North Carolina, this the 6th day of <u>July</u>, 2000.

Brenda R. Freeze, CMC, City Clerk

June 19, 2000 Petition #: 2000-75 Petitioner: GDL Properties, LLC Hearing Date: APRIL-17, 2000 Zoning Classification (Existing): R-12MF(CD) and O-15(CD) Zoning Classification (Requested): B-1 Location: Approximately 7.1 acres located at the northwestern corner of the intersection of Brookshire Boulevard and Mount Holly-Huntersville Road.



Zoning Map #(s): 48

Scale: 1" = 500'

Italianes CDL Propries LL

Freedon Dates Alizaberth Stored

Zoning Chadification (Ilsinhuis ft. 17

Zuming Checkle intern (Bernscholt: Feb.

This page not used

April 1" = 500

Semine Many Party

#### CITY ZONE CHANGE

Petition No. 00-77 Mildred Almond and J. Toalson

ORDINANCE NO. 1562-Z

## ZONING REGULATIONS

# BE IT ORDAINED BY THE CITY COUNCIL OF THE CITY OF CHARLOTTE:

<u>Section 1.</u> That Section 1.104 of the City of Charlotte Zoning Ordinance is hereby amended by changing the property identified as approximately 14.6 acres located south of Mallard Creek Road and Odell School Road, east of Mallard Creek Place and Shelly Pines Drive (tax parcel 029-061-99) from R-3 (Single Family) to R-4 (Single Family) on the Official Zoning Map, City of Charlotte, N.C.

## SEE ATTACHED MAP

Section 2. That this ordinance shall become effective upon its adoption.

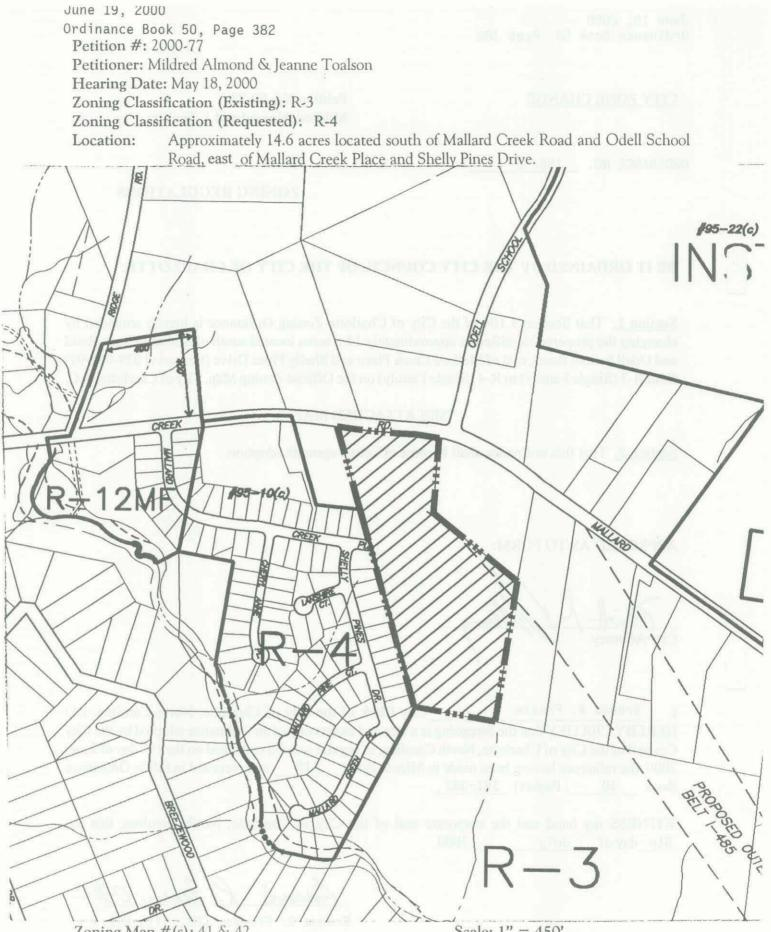
APPROVED AS TO FORM:

I, <u>Brenda R. Freeze</u> City Clerk of the City of Charlotte, North Carolina, DO HEREBY CERTIFY that the foregoing is a true and exact copy of an Ordinance adopted by the City Council of the City of Charlotte, North Carolina, in regular session convened on the 19<sup>th</sup> day of June, 2000, the reference having been made in Minute Book <u>115</u>, and recorded in full in Ordinance Book <u>50</u>, Page(s) <u>381-382</u>.

WITNESS my hand and the corporate seal of the City of Charlotte, North Carolina, this the <u>6th</u> day of <u>July</u>, 2000.

Sunda R. Freeze CMC

Brenda R. Freeze, CMC, City Clerk



Zoning Map #(s): 41 & 42

Scale: 1" = 450'

#### This page not used

Section 1.1. From research 1:1000 on the Units of the Units of Sounds Continuence of Particle Afford (1.16ad), total stated on the of Sound (1.16ad), total of Tables Lenses (2.7 and (1.16ad), total (1.16ad), total of Tables Lenses (2.7 and (1.16ad), total of Tables (2.6 ad), total of Tables (2.6 ad),

#### AND ALL VERILE AND A SUS

Section 2. First this provint and frequent basis around the first two and the states (m.

APPROVED AS TO FORME

(1) Brands we process (20) Clerk on the Corr of Clerkins, March Cambra, DO Ration, DO Ration, DO Ration, DO Rational States of the Clerkins of the Clerkins and the Clerkins of the Clerkins (20) C

Stands R. Frieds (1975), 61th Chiefs

CITY ZONE CHANGE

Petition No. 00-79 The Everett Company

ORDINANCE NO. 1563-Z

ZONING REGULATIONS

#### BE IT ORDAINED BY THE CITY COUNCIL OF THE CITY OF CHARLOTTE:

<u>Section 1.</u> That Section 1.104 of the City of Charlotte Zoning Ordinance is hereby amended by changing the property identified as approximately 0.5 acres located on the south side of Sardis Road, west of Timber Lane and east of Providence Road (tax parcel 187-011-04) from R-3 (Single Family) to R-12MF (Multi-Family) on the Official Zoning Map, City of Charlotte, N.C.

#### SEE ATTACHED MAP

Section 2. That this ordinance shall become effective upon its adoption.

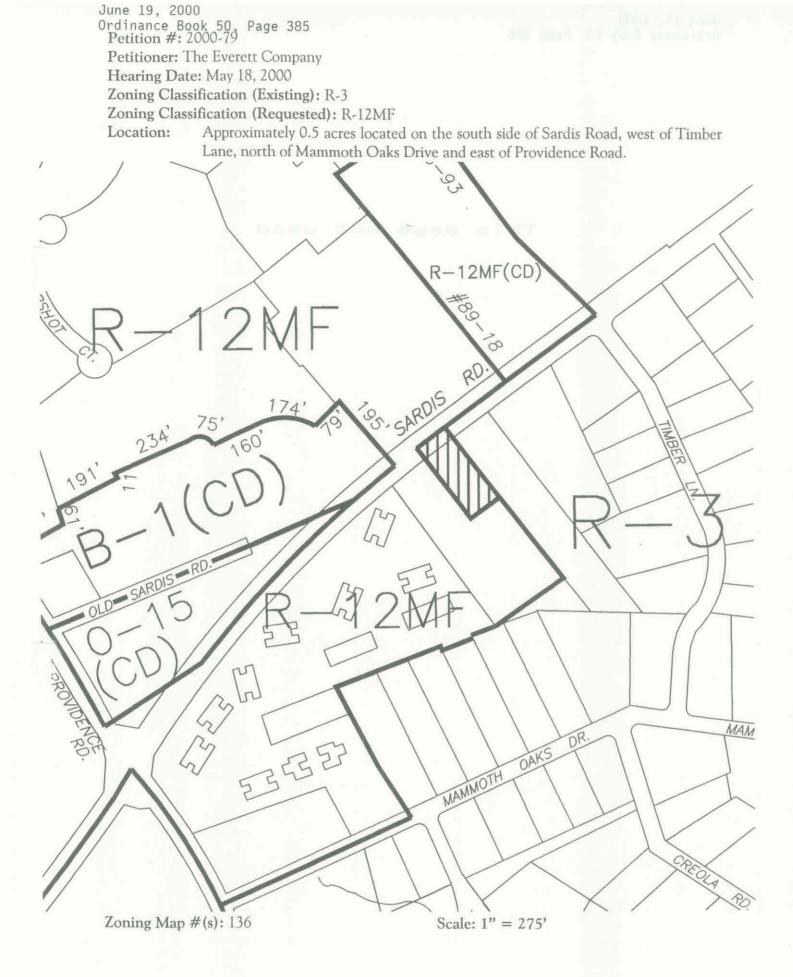
APPROVED AS TO FORM:

I, <u>Brenda R. Freeze</u> City Clerk of the City of Charlotte, North Carolina, DO HEREBY CERTIFY that the foregoing is a true and exact copy of an Ordinance adopted by the City Council of the City of Charlotte, North Carolina, in regular session convened on the 19<sup>th</sup> day of June, 2000, the reference having been made in Minute Book <u>115</u>, and recorded in full in Ordinance Book <u>50</u>, Page(s) <u>384-385</u>.

WITNESS my hand and the corporate seal of the City of Charlotte, North Carolina, this the <u>6th</u>day of <u>July</u>, 2000.

Brenda R. Freye, CMC

Brenda R. Freeze, CMC, City Clerk



This page not used

) the s good process

## CITY ZONE CHANGE

Petition No. 00-86 Hickory Grove Baptist Church

ORDINANCE NO. 1564-Z

## ZONING REGULATIONS

# BE IT ORDAINED BY THE CITY COUNCIL OF THE CITY OF CHARLOTTE:

<u>Section 1.</u> That Section 1.104 of the City of Charlotte Zoning Ordinance is hereby amended by changing the property identified as approximately 0.73 acres located on the west side of East W.T. Harris Boulevard, south of Trysting Road (tax parcel 103-211-02) from R-I (Religious Institutional) to INST (Institutional) on the Official Zoning Map, City of Charlotte, N.C.

## SEE ATTACHED MAP

Section 2. That this ordinance shall become effective upon its adoption.

APPROVED AS TO FORM:

Aftorney

I, <u>Brenda R. Freeze</u> City Clerk of the City of Charlotte, North Carolina, DO HEREBY CERTIFY that the foregoing is a true and exact copy of an Ordinance adopted by the City Council of the City of Charlotte, North Carolina, in regular session convened on the 19<sup>th</sup> day of June, 2000, the reference having been made in Minute Book <u>115</u>, and recorded in full in Ordinance Book <u>50</u>, Page(s) <u>387-388</u>.

WITNESS my hand and the corporate seal of the City of Charlotte, North Carolina, this the <u>6th</u> day of <u>July</u>, 2000.

Brenda R. Freeze, CMC, City Clerk

June 19, 2000 Ordinance Book 50, Page 388 Petition #: 2000-86 Petitioner: Hickory Grove Baptist Church Hearing Date: June 19, 2000 - May 18, 2000 Zoning Classification (Existing): R-I Zoning Classification (Requested): INST Approximately 0.73 acres located on the west side of East W.T. Harris Boulevard, Location: south of Trysting Road. KINDLING CT. + CHURCH CARVED B (CD) 12 #98-73 HICTOP. INST. tore (CD) -----HOOOH HARRI-#91-28 RYSTING RD R-3 20 PL R - 12LN. CHURCH 30 ESM BIRD MF 3 #91-64 -3 (CD)#97-35 MONS Zoning Map #(s): 99

Scale: No Scale

AN ORDENANCE DRUDERING THE DEMOLFICE AND REMOVAL BUTHE DIVELLING AT MUT N CALDWELL ST. PURSUANT TO THE HOUSEND COUL OF THE CITY OF CHARLOTTE AND ARTICLE IN PART & CRAPTER 160A OF THE CENTRAL STATUTES OF MORTE CARDELINA, SAID BUILDING BURNO THE PROPERTY OF MALIDE FIFTEN REVIEWO AT MUT N CALDWELL ST. CRARCOTTE, NO 2006

# This page not used

Costs of the Code References of the City of Charlent to be in relations for the Code Reference for the City of Charlent of the City of Charlent to be in relation of the Housing Code of the City of Charlent to the Housing Code of the City of Charlents and Antician (Investigation) and the City of Charlent to the Housing Code of the City of Charlents and Anticiae (F, Fren & Contex) (Investigation) in the City of Charlent to the Housing Code of the City of Charlents and Anticiae (F, Fren & Contex) (Investigation) (Investi

With HERE and overmets) in we fulled to comply with sold order served by a weather and a weather served by the the Mark leaders Times on 2/18/2000 and on 4/18/2000

NOW, THEREPORE, BB IT ORDAINED by the City Connell of the City of Charlengt, North Constant that the Code Enforcement Official of the City of Charlengtis learning endered to cause the description and memoral of the dwelling located at 1017 N. Catrinell, St. In the City of Charlents in accordings with the Housing Code of the City of Charlente and America 13, Part 6, Chapter 1604, of the Connel, Statutes of North Creating.

The Optimum that become effective upon its helioptical

#### NOUVORUDRO

1. Unsuch Frenze, City Cheft of the City of Charlons, Morth Carolina, DO HERRIGY CRATIEY that the freegoing is a true and exact copy of an Ordinance adopted by the City Costacil of the City of Charlons, Namb Carolina, in regular sension convened an the 26th. day of Juna \_\_\_\_\_ 2000, the reference having bern made in Mineto Rock, 10<sup>th</sup> , and recorded to full in Ordinance Back 30 , of Papelol 200.

Carel 98-01000