January 12, 1998 Resolution Book 34, Page 854

A RESOLUTION PROVIDING FOR PUBLIC HEARING ON PETITION NO. 97-99 FOR ZONING CHANGES.

WHEREAS, the City Council has determined that there might be an issue pertaining to whether or not the City has complied with G.S. Section 160A-384.

NOW, THEREFORE, BE IT RESOLVED by the City Council of the City of Charlotte that a new public hearing will be held on petition no. 97-99 in the Meeting Chamber located in the Charlotte Mecklenburg Government Center, Lobby Level, at 600 East Fourth Street beginning at six o'clock, or as soon as thereafter as scheduled on the agenda, on Monday the 16th day of February, 1998, on petition no. 97-99.

BE IT FURTHER RESOLVED that notice of the said hearing on petition no. 97-99 be published as required by law and other applicable statutory notice requirements be met.

CERTIFICATION

I, Brenda R. Freeze, City Clerk of the City of Charlotte, North Carolina, DO HEREBY CERTIFY that the foregoing is a true and exact copy of a Resolution adopted by the City Council of the City of Charlotte, North Carolina, in regular session convened on the 12th day of January, 1998, the reference having been made in Minute Book 111, and recorded in full in Resolution Book 34, Page(s) 854.

WITNESS my hand and the corporate seal of the City of Charlotte, North Carolina, this the 15th day of January, 1998.

Brenda R. Freeze, CMC, City Clerk

RESOLUTION DECLARING AN INTENT TO ABANDON AND CLOSE A PORTION OF HANOVER ROAD LOCATED BETWEEN BAY STREET AND LABURNUM AVENUE IN THE CITY OF CHARLOTTE, MECKLENBURG COUNTY, NORTH CAROLINA

WHEREAS, James Payseur has filed a Petition to close a portion of Hanover Road in the City of Charlotte; and

WHEREAS, that portion of Hanover Road petitioned to be closed lies between Bay Street and Laburnum Avenue shown on a map marked "Exhibit A" and is more particularly described by metes and bounds in a document marked "Exhibit B," all of which are available for inspection in the Office of the City Clerk, Charlotte-Mecklenburg Government Center, Charlotte, North Carolina.

WHEREAS, the procedure for closing streets and alleys as outlined in North Carolina General Statutes, Section 160A-299, requires that Council first adopt a resolution declaring its intent to close the street and calling a public hearing on the question; said Statute further requires that the resolution shall be published once a week for two successive weeks prior to the hearing, and a copy thereof be sent by registered or certified mail to all owners of property adjoining the street as shown on the county tax records, and a notice or the closing and public hearing shall be prominently posted in at least two places along said street or alley; and

NOW, THEREFORE, BE IT RESOLVED, by the City Council of the City of Charlotte, at its regularly scheduled session of January 12, 1998, that it intends to close a portion of Hanover Road lying between Bay Street and Laburnum Avenue, said street (or portion thereof) being more particularly described on a map and by a metes and bounds description available for inspection in the City Clerk's office, and hereby calls a public hearing on the question to be held at 7:00 p.m., on Monday the 9th day of February, 1998, in the Council's Meeting Chamber, Charlotte-Mecklenburg Government Center, 600 E. Fourth St., Charlotte, NC.

The City Clerk is hereby directed to publish a copy of this resolution in the *Mecklenburg Times* once a week for two successive weeks next preceding the date fixed here for such hearing, as required by N.C.G.S. 160A-299.

January 12, 1998 Resolution Book 34, Page 856

CERTIFICATION

I, Brenda Freeze, City Clerk of the City of Charlotte that the foregoing is a true and exact copy of a Reso	e, North Carolina, DO HEREBY CERTIFY Olution adopted by the City Council of the City
of Charlotte, North Carolina, in regular session conv	vened on the 12th day of January, 1998, the
reference having been made in Minute Book 1	and recorded in full in Resolution
Book34, Page(s)855-856	
WITNESS my hand and the corporate seal of the Ci 15th day of January, 1998.	Brenda R. Freeze, City Clerk

Cartforn

RESOLUTION AUTHORIZING EXECUTION BY THE MAYOR OF A NINETY-NINE YEAR LEASE WITH 120 WEST MOREHEAD, LLC FOR THE GRANITE "HORSE TROUGH" FOUNTAIN STORED IN ELMWOOD CEMETERY.

WHEREAS, the City owns a granite fountain commonly referred to as the "horse trough fountain" (hereinafter the "Fountain"), which was donated to the City in 1911 by the National Humane Alliance of New York to provide drinking water for horses and was originally located at the center of East Morehead Street and South Boulevard;

WHEREAS, the Fountain was moved to and stored in Elmwood Cemetery in the late 1920's and has remained in that location to date, suffering from neglect and disrepair;

WHEREAS, the City received an offer from 120 West Morehead, LLC to restore and display the Fountain in exchange for a long-term lease with the City, the terms and conditions of which are set out in that document entitled "Lease Agreement" attached hereto as Exhibit A;

WHEREAS, it is in the public interest to have the Fountain restored and displayed to the public; and

WHEREAS, public notice of the City's intent to authorize execution of the Lease Agreement was advertised in The Mecklenburg Times on December 23, 1997.

NOW, THEREFORE, BE IT RESOLVED by the City Council of the City of Charlotte, in regular session duly assembled, that the Mayor of the City is hereby authorized and directed, in accordance with the provisions and authority of N.C.G.S. §160A-272, to execute and deliver, on behalf of the City, a Lease Agreement between the City of Charlotte and 120 West Morehead, LLC for the rental of the Fountain as set out in the terms and conditions of said Lease Agreement.

CERTIFICATION

I, Brenda R. Freeze , Cit	y Clerk of the City of Charlotte, North Carolina, do
hereby certify that the foregoing is a tr	ue and exact coy of a Resolution adopted by the City
	n Carolina, in regular session convened on the 12th day of
January , 1998 and the reference have recorded in full in Resolutions Book	ving been made in Minute Book 111, Page, and Page 857.
Witness my hand and the corpo	orate seal of the City of Charlotte, North Carolina, this the
	Brenda R. Freeze, CMC, City Clerk

A RESOLUTION AUTHORIZING THE REFUND OF CERTAIN TAXES

Reference is made to the schedule of "Taxpayers and Refunds Requested" attached to the Docket for consideration of the City Council. On the basis of that schedule, which is incorporated herein, the following facts are found:

- 1. The City-County Tax Collector has collected certain taxes from the taxpayers set out on the list attached to the Docket.
- 2. The City-County Tax Collector has certified that those taxpayers have made proper demand in writing for refund of the amounts set out on the schedule within the required time limits.
- 3. The amounts listed on the schedule were collected through either a clerical or assessor error.

NOW, THEREFORE, BE RESOLVED by the City Council of the City of Charlotte, North Carolina, in regular session assembled this 12th day of January, 1998 that those taxpayers listed on the schedule of "Taxpayers and Refunds Requested" be refunded in the amounts therein set up and that the schedule and this resolution be spread upon the minutes of this meeting.

CERTIFICATION

I, Brenda R. Freeze, City Clerk of the City of Charlotte, North Carolina, DO HEREBY CERTIFY that the foregoing is a true and exact copy of a Resolution adopted by the City Council of the City of Charlotte, North Carolina, in regular session convened on the 12th day of January, 1998, the reference having been made in Minute Book 111, and recorded in full in Resolution Book 34, Page(s) 858-859.

WITNESS my hand and the corporate seal of the City of Charlotte, North Carolina, this the 15th day of January, 1998.

Brende R. July Brenda R. Freeze, CMC, City Clerk

TAXPAYERS AND REFUNDS REQUESTED MORE THAN \$100

Name	Amount of Refund			
Clerical Error				
Hendrix Lexus	\$1,381.82			
Hendrix Lexus	1,173.86			
General Electric Capital Corp	1,230.48			
Two Brats Production Inc	474.46			
Back Yard Burgers	321.44			
Back Yard Burgers	423.85			
Back Yard Burgers	336.41			
Chick-Fil-A	1,700.60			
Board of Equalization Review Adjustment				
Helms Louis M., Jr.	343.82			
Image Plus Inc	107.31			
Total	<u>\$7,494.05</u>			

EXTRACT FROM MINUTES OF MEETING OF THE CITY COUNCIL OF THE CITY OF CHARLOTTE

A regular meeting of the City Council of the City of Charlotte, North Carolina, was held in the Meeting Chamber at the Charlotte-Mecklenburg Government Center, 600 East Fourth Street, in Charlotte, North Carolina, the regular place of meeting, at 7:00 p.m. on January 12, 1998. Present: Mayor Pat McCrory _ presiding, and Councilmembers Autrey, Baker, Cannon, Greene, Jackson, Majeed, Reid, Rousso, Sellers, Spencer, and Wheeler Absent: <u>None</u> Also Present: Pam Syfert, City Manager, DeWitt McCarley, City Attorney, and Brenda R. Freeze, City Clerk Councilmember Rousso ____ introduced the following resolution, a summary of which had been provided to each Councilmember, a copy of which was available with the City Clerk and which was read by title: RESOLUTION APPROVING INSTALLMENT CONTRACT FINANCING FOR EQUIPMENT IN AN AGGREGATE PRINCIPAL AMOUNT UP \$11,750,000 AND THE SALE OF CERTIFICATES OF PARTICIPATION

THEREIN AND AUTHORIZING THE EXECUTION AND DELIVERY OF RELATED DOCUMENTS IN CONNECTION THEREWITH

WHEREAS, by resolution adopted on June 23, 1997, the City Council (the "City Council") of the City of Charlotte (the "City") approved in principle installment contract financing for certain of the City's general equipment requirements (the "Equipment") in an aggregate principal amount up to \$12,500,000 and authorized the City staff to proceed with plans and to investigate and negotiate the selection and terms for such financing;

WHEREAS, there have been submitted to this meeting forms of the following documents (the "Financing Documents") with respect to the financing for the Equipment:

- (1) Installment Payment Contract, to be dated as of January 15, 1998 (the "Contract"), between the City and New Charlotte Corporation (the "Corporation"), as counterparty, pursuant to which the Corporation will advance moneys to the City for the purchase of the Equipment and the City agrees to make periodic installment payments (the "Installment Payments") to repay the moneys so advanced, with interest;
- (2) Trust Agreement, to be dated as of January 15, 1998 (the "Trust Agreement"), between the Corporation and First Union National Bank, as trustee (the "Trustee"), pursuant to which there are to be executed and delivered Certificates of Participation, Series 1998A (FY1998 Equipment Acquisition Project) (the "Certificates") representing interests in rights to receive the Installment Payments under the Contract;
- (3) Preliminary Official Statement to be dated on or about January 13, 1998 (the "Preliminary Official Statement") which, as supplemented with certain pricing information, is to be the Official Statement to be dated on or about January 22, 1998 (the "Official Statement"), pursuant to which the Certificates are to be offered and sold to the public;

- (4) Contract of Purchase to be dated on or about January 22, 1998 (the "Purchase Contract") between First Union Capital Markets Corp., NationsBanc Montgomery Securities, Inc. and Interstate/Johnson Lane Corporation, (collectively, the "Underwriters") and the Corporation, pursuant to which the Underwriters agree to purchase the Certificates for sale to the public; and
- (5) Letter of Representation to be dated on or about January 22, 1998 (the "Letter of Representation"), which is an exhibit to the Purchase Contract, from the City to the Underwriters regarding certain matters in connection with the financing and information about the City in the Official Statement;

WHEREAS, the obligations of the City to make Installment Payments and other payments pursuant to the Contract shall constitute limited obligations of the City payable solely from currently budgeted appropriations of the City and shall not constitute a pledge of the faith and credit of the City within the meaning of any constitutional debt limitation;

WHEREAS, no deficiency judgment may be rendered against the City in any action for breach of a contractual obligation under the Contract, and the taxing power of the City is not and may not be pledged in any way directly or indirectly or contingently to secure any moneys due under the Contract;

WHEREAS, as security for repayment of the moneys advanced to the City and the other obligations of the City under the Contract, the City will grant to the Corporation a security interest in the Equipment pursuant to the Contract which the Corporation will assign to the Trustee under the Trust Agreement; and

WHEREAS, the City Council desires to approve the Financing Documents and to authorize other actions in connection therewith;

NOW, THEREFORE, BE IT RESOLVED by the City Council of the City, as follows:

Section 1. All actions of the City to effectuate the proposed financing, including the selection of the Underwriters, are hereby ratified, approved and authorized pursuant to and in accordance with the transactions contemplated by the Financing Documents.

Section 2. The acquisition of the Equipment, the financing thereof and the granting of security interests all as provided in the Financing Documents and described in this Resolution and the agreements and documents referenced herein are hereby ratified and approved.

Section 3. The City Council hereby finds and confirms that (i) financing of the Equipment by installment contract, under the circumstances, is preferable to a bond issue due to time constraints and (ii) the proceeds of the financing will be used exclusively for the acquisition of the Equipment and the costs and expenses of such financing and for no other capital projects of the City.

Section 4. Each of the Contract, the Purchase Contract and Letter of Representation is hereby approved in substantially the form submitted to this meeting, and each of the Mayor or the City Manager is hereby authorized to execute

and deliver each of those documents in the name and on behalf of the City, with such changes, insertions or omissions as the persons executing such documents may approve, their execution and delivery thereof to constitute conclusive evidence of such approval. The City Clerk is hereby authorized to affix the seal of the City to each of said documents as may be appropriate and to attest to the same.

Section 5. Each of the Trust Agreement (including the form of Certificate) and the Purchase Contract is hereby approved in substantially the form submitted to this meeting, with such changes, insertions or omissions as appropriate and as the officers of the City executing the Contract may approve, the execution and delivery of the Contract to constitute conclusive evidence of such approval.

Section 6. Each of the Preliminary Official Statement and the Official Statement in the form of the Preliminary Official Statement submitted to this meeting, is hereby approved in substantially such form, with such changes, insertions and omissions as appropriate, and the use thereof by the Underwriters in connection with the public offering and sale of the Certificates is hereby authorized. Each of the Mayor or the City Manager is hereby authorized to execute and deliver in the name and on behalf of the City the final Official Statement in substantially such form, with such changes, insertions and omissions as the person executing the final Official Statement may approve, the execution and

delivery thereof to constitute conclusive evidence of such approval.

Section 7. Each of the Mayor, the City Manager and the Director of Finance are authorized to approve all details of the financing of the Equipment, including, without limitation, the amount advanced under the Contract (which shall not exceed \$11,750,000), the maturities, the principal amounts and the interest amounts of the Installment Payments (which annual principal amounts shall not exceed \$3,000,000 and which interest amounts (calculated with respect to the Certificates) shall not exceed 6.50% per annum on a true interest cost basis), the term of the Contract (which shall not be less than two years and shall not equal or exceed five years from its date), and the Underwriters' discount (exclusive of any original issue discount) (which shall not exceed 1.5% of the principal amount of the Certificates). Execution of the Contract by the Mayor or the City Manager shall conclusively evidence such approval of all such details of said financing.

Section 8. The Mayor, the City Manager, the Director of Finance, the City Treasurer and the City Attorney are hereby authorized to take any and all such further action, including approval of modifications to the Financing Documents, and to execute and deliver for and on behalf of the City such other documents and certificates (including, without limitation, agreements with securities depositories, financing statements, appropriate tax certificates and agreements and other documents and agreements (including repurchase agreements)

relating to the investment of the proceeds from the execution and delivery of the Certificates) as they may deem necessary or advisable to carry out the intent of this resolution and to effect the installment financing pursuant to the Contract and the other Financing Documents. The City Clerk is hereby authorized to affix the seal of the City to such documents and certificates as may be appropriate and to attest to the same and to execute and deliver such certificates as may be needed. In addition, said officers are hereby authorized to cooperate with the Underwriters in preparing and filing such filings under state securities or "blue sky" laws (including special consents to service of process) as the Underwriters may request and as the Mayor, the City Manager or the Director of Finance shall determine.

Section 9. This Resolution shall become effective immediately upon its adoption.

Thereupo	n, upon mo	tion of	Councilme	mber	Rousso	
seconded by	Councilme	ember _	Wheeler		the	foregoing
resolution er	ntitled "RI	ESOLUTIO	N APPROVIN	IG INSTA	LLMENT	CONTRACT
FINANCING FOR	EQUIPMENT	IN AN	AGGREGATE	PRINCIPA	L AMOU	NT UP TO
\$11,750,000 A	ND THE SALE	OF CERT	PIFICATES (OF PARTIC	IPATIO	N THEREIN
AND AUTHORIZIN	G THE EXECU	TION AND	DELIVERY	OF RELAT	ED DOC	UMENTS IN
CONNECTION THE	REWITH" was	adopted	and passe	d by the	follow	ing vote:
AYES: _	Unanimous		<u> </u>			
						·
NOES: _	None				_	

Charlotte, North Carolina, DO HEREBY CERTIFY that the foregoing is a true copy of so much of the recorded proceedings of the City Council of said City at a regular meeting held on January 12, 1998, as relates in any way to the authorization of an installment contract financing by said City and that references regarding said proceedings are recorded in Minute Book No. 111 of said City Council, beginning at page ___ and ending at page ___, and a full copy of the foregoing resolution is recorded in Resolution Book No. 34 of said City Council, beginning at page 860 and ending at page 868.

I HEREBY FURTHER CERTIFY that a schedule of regular meetings of said City Council, stating that regular meetings of said City Council are held (with certain exceptions not applicable to said meeting) at the Charlotte-Mecklenburg Government Center, 600 East Fourth Street, in Charlotte, North Carolina, in the Conference Center on the first Monday of each month at 5:00 P.M. (workshop); and in the Meeting Chamber on the second Monday of each month at 7:00 P.M., the third Monday of each month at 6:00 P.M. (zoning), and the fourth Monday of each month at 7:00 P.M., has been on file in the office of the City Clerk as of a date not less than seven days before the date of said meeting in accordance with G.S. § 143-318.12.

January 12, 1998 Resolution Book 34, Page 868

WITNESS my hand and the seal of said City, this $\underline{15th}$ day of January, 1998.

Brenda R. Freeze City Clerk

(SEAL)

Brenda R. Freeze, CMC

A RESOLUTION OF THE CITY COUNCIL OF THE CITY OF CHARLOTTE AMENDING THE FIVE-YEAR CAPITAL INVESTMENT PLAN FOR FISCAL YEARS 1998 TO 2002 TO INCLUDE AN ADDITIONAL WATER MAIN PROJECT UNDER CMUD'S FIVE YEAR REIMBURSABLE CONTRACT.

WHEREAS, the City of Charlotte recognizes the importance of developing longrange capital investment planning to maintain the growth and vitality of the community; and

WHEREAS, the City of Charlotte continuously develops and reviews the policy, financial and planning assumptions and impacts of capital investment projects for the City; and

WHEREAS, the City of Charlotte has a five-year Capital Investment Plan based on policy assumptions, so stated in the FY98-02 Capital Investment Plan that balance the potential physical development planning with long-range financial capacity; and

WHEREAS, the five-year Capital Investment Plan requires amendment from time to time to account for planning changes and changes resulting from financial resource availability.

NOW, THEREFORE, BE IT RESOLVED, by the City Council of the City of Charlotte, in its regular session duly assembled, that it does hereby amend the Capital Investment Plan for fiscal years 1998 to 2002 to add the Eastfield Road Water Main project to the Charlotte Mecklenburg Utility Department's five year reimbursable contract.

This 12th day of January, 1998

Approved as to form:

CERTIFICATION

I, Brenda R. Freeze, City Clerk of the City of Charlotte, North Carolina, DO HEREBY CERTIFY that the foregoing is a true and exact copy of a Resolution adopted by the City Council of the City of Charlotte, North Carolina, in regular session convened on the 12th day of January, 1998, the reference having been made in Minute Book 111, and recorded in full in Resolution Book 34, Page(s) 869.

WITNESS my hand and the corporate seal of the City of Charlotte, North Carolina, this the 15th day of January, 1998.

Brenda R. Freeze, CMC, City Clerk

A RESOLUTION AUTHORIZING CONDEMNATION PROCEEDINGS FOR THE ACQUISITION OF CERTAIN REAL PROPERTY

WHEREAS, the City Council of the City of Charlotte finds as a fact that it is necessary to acquire certain property as indicated below for the 1997 ANNEXATION-STEELE CREEK WEST PROJECT; and

WHEREAS, the City either in good faith has undertaken to negotiate for the purchase of this property but has been unable to reach an agreement with the owners for the purchase price or, after reasonable diligence, has been unable to negotiate a purchase price;

NOW, THEREFORE, BE IT RESOLVED by the City Council of The City of Charlotte, that condemnation proceedings are hereby authorized to be instituted against the property indicated below, under the authority and procedures of the laws of the State of North Carolina:

PROPERTY DESCRIPTION:

Amount necessary for the 1997 ANNEXATION-STEELE CREEK WEST PROJECT; and estimated to be approximately 9,995 square feet (0.230 acre) for a permanent sanitary sewer easement and 7,955 square feet (0.183 acre) for a temporary construction easement; and any additional property or interest as the City may determine to complete the Project, as it relates to Tax Parcel No. 199-212-13, said property currently owned by KALTEZES PARTNER-SHIP, or the owners' successor-in-interest.

ESTIMATED JUST COMPENSATION:

Such estimated just compensation as may be determined based upon the takings required by the final construction plans.

IT IS FURTHER RESOLVED that the estimated just compensation for the property is hereby authorized to be deposited in the Office of the Clerk of Superior Court, Mecklenburg County, North Carolina, together with the filing of the Complaint and Declaration of Taking.

CERTIFICATION

I, Brenda R. Freeze, City Clerk of the City of Charlotte, North Carolina, DO HEREBY CERTIFY that the foregoing is a true and exact copy of a Resolution adopted by the City Council of the City of Charlotte, North Carolina, in regular session convened on the 12th day of January, 1998, the reference having been made in Minute Book 111, and recorded in full in Resolution Book 34, Page(s) 870-871.

WITNESS my hand and the corporate seal of the City of Charlotte, North Carolina, this the 15th day of January, 1998.

Brenda R. Freeze, CMC, City Clerk

A RESOLUTION AUTHORIZING CONDEMNATION PROCEEDINGS FOR THE ACQUISITION OF CERTAIN REAL PROPERTY

WHEREAS, the City Council of the City of Charlotte finds as a fact that it is necessary to acquire certain property as indicated below for the MILTON ROAD WIDEN-ING IMPROVEMENTS PROJECT; and

WHEREAS, the City either in good faith has undertaken to negotiate for the purchase of this property but has been unable to reach an agreement with the owners for the purchase price or, after reasonable diligence, has been unable to negotiate a purchase price;

NOW, THEREFORE, BE IT RESOLVED by the City Council of The City of Charlotte, that condemnation proceedings are hereby authorized to be instituted against the property indicated below, under the authority and procedures of the laws of the State of North Carolina:

PROPERTY DESCRIPTION:

Amount necessary for the MILTON ROAD WIDENING IMPROVEMENTS PROJECT and estimated to be approximately 2,350 square feet (0.05 acre) for fee-simple and 2,522 square feet (0.06 acre) for a temporary construction easement; and any additional property or interest as the City may determine to complete the Project, as it relates to Tax Parcel No. 107-011-10, said property currently owned by D. C. PATEL and wife, TARA D. PATEL, or the owners' successor-in-interest.

ESTIMATED JUST COMPENSATION:

Such estimated just compensation as may be determined based upon the takings required by the final construction plans.

IT IS FURTHER RESOLVED that the estimated just compensation for the property is hereby authorized to be deposited in the Office of the Clerk of Superior Court, Mecklenburg County, North Carolina, together with the filing of the Complaint and Declaration of Taking.

CERTIFICATION

I, Brenda R. Freeze, City Clerk of the City of Charlotte, North Carolina, DO HEREBY CERTIFY that the foregoing is a true and exact copy of a Resolution adopted by the City Council of the City of Charlotte, North Carolina, in regular session convened on the 12th day of January, 1998, the reference having been made in Minute Book 111, and recorded in full in Resolution Book 34, Page(s) 872-873.

WITNESS my hand and the corporate seal of the City of Charlotte, North Carolina, this the 15th day of January, 1998.

Brenda R. Freeze, CMC, City Clerk

BK: 09479 PG: 0912/0923 #:0027 28.00

RESOLUTION CLOSING PORTIONS OF OLD WILMOUNT ROAD LOCATED WEST OF OAK LAKE BOULEVARDAND NORTH OF NEW WILMOUNT ROAD MECKLENBURG COUNTY, NORTH CAROLINA.

WHEREAS, pursuant to the provisions of Chapter 160A-299 of the General Statutes of North Carolina, the City Council has caused to be published a Resolution of Intent to Close a portion of old WILMOUNT Road which calls for a public hearing on the question; and

WHEREAS, the petitioner has caused a copy of the Resolution of Intent to Close a portion of old WILMOUNT Road to be sent by registered or certified mail to all owners of property adjoining the said street (or portion thereof), and prominently posted a notice of the closing and public hearing in at least two places along portions of old WILMOUNT Road, as required by N.C.G.S. 160A-299; and

WHEREAS, the public hearing was held on the 12th day of January, 1998, and City Council determined that the closing of old WILMOUNT Road is not contrary to the public interest, and that no individual, firm or corporation owning property in the vicinity thereof will be deprived of reasonable means of ingress and egress to his or its property. An easement will be provided by Frank S. Spratt and wife, Margaret H. Spratt to the State of North Carolina as reflected in "Exhibit B", attached hereto and made a part hereof.

NOW, THEREFORE, BE IT RESOLVED by the City Council of the City of Charlotte, North Carolina at its regularly assembled meeting of January 12, 1998 that the Council hereby orders the closing of old WILMOUNT Road in the City of Charlotte, Mecklenburg County, North Carolina as described below:

(Metes and Bounds Description)
See attached Exhibit A which is incorporated herein by reference.

BE IT FURTHER RESOLVED that a certified copy of this Resolution be filed in the Office of the Register of Deeds for Mecklenburg County, North Carolina.

CERTIFICATION

Brenda R. Freeze, City Gle

Drawn by: City of Charlotte

Return to: City of Charlotte - Box

J. Wh

EXHIBIT A

(Includes the attached 2A, 2B, 2C, 3A, 4A, and 4B Tracts)

TRACT 2A

A certain tract or parcel of land lying and being in the City of Charlotte, Mecklenburg County, NC, and being a portion of that larger tract as described in Deed Book 7135 Page 856 of the Mecklenburg County Registry, and being further described as follows:

Beginning at a concrete monument at the intersection of the northern right-of-way of Yorkmont Road and the eastern right-of-way of Oak Lake Boulevard, thence with said right-of-way of Oak Lake Boulevard for four calls: first call being N. 29-59-42 W. 121.97 feet; second call being N. 16-06-35 E. 33.55 feet to a point; third call being along a curve to the left with an arc of 13.03 feet and a radius of 711.50 feet (chord bearing N. 15-33-14 E. with a chord distance of 13.03 feet) to a point; fourth call continuing along said curve with an arc 11.67 feet and a radius of 711.50 feet (chord bearing N. 14-35-31 E. with a chord distance of 11.67 feet) to a point, the True Point and Place of Beginning. Thence continuing along said curve an arc of 33.40 feet and a radius of 711.50 feet (chord bearing N. 12-46-37 E. with a chord distance of 33.40 feet) to a point; thence along a curve to the left with an arc of 424.81 feet and a radius of 978.05 feet (chord bearing N. 63-50-26 E. with a chord distance of 421.47 feet) to a point; thence N. 52-52-10 E. 246.12 feet to a point; thence S. 49-36-16 E. 30.73 feet to a point; thence S. 52-52-10 W. 252.34 feet to a point; thence along a curve to the right with an arc of 452.35 feet and a radius of 1008.05 feet (chord bearing S. 64-16-30 W. with a chord distance of 448.57 feet) to a point; the True Point of Beginning and containing approximately 0.474 acres.

TRACT 2B

A certain tract or parcel of land lying and being in the City of Charlotte, Mecklenburg County, NC, and being a portion of that larger tract as described in Deed Book 5218 Page 507 of the Mecklenburg County Registry, and being further described as follows:

Beginning at a concrete monument at the intersection of the northern right-of-way of Yorkmont Road and the eastern right-of-way of Oak Lake Boulevard, thence with said right-of-way of Oak Lake Boulevard for three calls: first call being N 29-59-42 W. 121.97 feet; second call being N. 16-06-35- E. 33.55 feet to a point; third call being along a curve to the left with an arc distance of 13.03 feet and a radius of 711.50 feet (chord bearing N. 15-33-14 E. with a chord distance of 13.03 feet) to a point, the True Point of Beginning. Thence continuing along said curve with an arc of 11.67 feet and a radius of 711.50 feet (chord bearing N. 14-35-31 E. with a chord distance of 11.67 feet) to a point; thence along a curve to the left with an arc of 452.35 feet and a radius of 1008.05 feet (chord bearing N. 64-16-30 E. with a chord distance of 448.57 feet) to a point; thence N. 52-52-10 E. 335.24 feet to a point; thence N. 37-07-51 W. 30.00 feet to a concrete monument; thence. N. 52-52-10 E. 128.28 feet to a point; thence S. 49-33-53 E. 7.39 feet to a point; thence S. 34-17-09 W. 165.64 feet to a point; thence S. 52-52-10 W. 307.76 feet to a point; thence along a curve to the right with an arc of 289.30 feet and a radius of 1038.05 feet (chord bearing S. 59-25-30 W. with a chord distance of 288.37 feet) to a point; thence S. 78-39-19 W. 180.69 feet to a point, the True Point of Beginning and containing approximately 0.582 acres.

TRACT 2C

A certain tract or parcel of land lying and being in the City of Charlotte, Mecklenburg County, NC, and being further described as follows:

Beginning at a concrete monument at the intersection of the northern right-of-way of Yorkmont Road and the eastern right-of-way of Oak Lake Boulevard, thence with said right-of-way of Oak Lake Boulevard for two calls: first call being N. 29-59-42 W. 121.97 feet; second call being N. 16-06-35 E. 24.56 feet to a point, the True Point of Beginning. Thence continuing along said right-of-way for two calls: first call being N. 16-06-35 E. 8.99 feet; second call being along a curve to the left with an arc of 13.03 feet and a radius of 711.50 feet (chord bearing N. 15-33-14 E. with a chord distance of 13.03 feet) to a point; thence N. 78-39-19 E. 180.69 feet to a point; thence along a curve to the right with an arc of 179.56 feet with a radius of 1038.05 feet (chord bearing S. 72-21-52 W. with a chord distance of 179.33 feet) to a point, thence S. 78-33-35 W. 12.52 feet to a point the True Point of Beginning, and containing approximately 0.054 acres.

TRACT 3A

A certain tract or parcel of land lying and being in the City of Charlotte, Mecklenburg County, NC, and being a portion of that larger tract as described in Deed Book 664 Page 255 of the Mecklenburg County Registry, and being further described as follows:

Beginning at a point at N.C.G.S. Monument "Ditch" N=529,885.33, E=1,423,324.62, grid factor 0.9998393 (1927 datum); thence two courses and distances as follows: (1) N. 79-17-45 E., a ground distance of 2,499.82 feet and grid distance of 2,499.42 feet to a #5 rebar in the easterly margin of Meadow Oak Drive and (2) S. 49-36-16 E. 340.82 feet to a point being the intersection of the northerly margin of Old Wilmont Road and the southwestern most point of the corner of Frank S. Spratt (now or formerly), the True Point of Beginning. Thence N. 52-52-10 E. 89.53 feet to a concrete monument; thence S. 37-07-51 E. 30.00 feet to a point; thence S. 52-52-10 W. 82.90 feet to a point; thence N. 49-36-16 W. 30.73 feet to a point; the True Point of Beginning and containing approximately 0.059 acres.

NPCHLT1:10631.1-EX (CN2) 021653-0

TRACT 4A

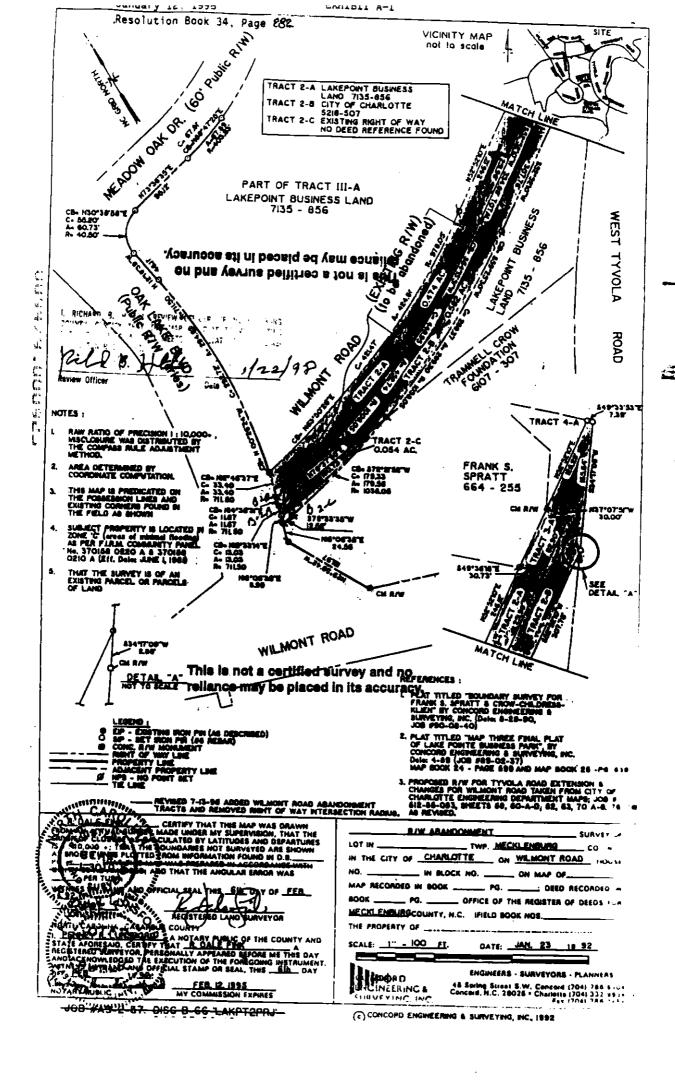
A certain tract or parcel of land lying and being in the City of Charlotte, Mecklenburg County, NC, and being a portion of that larger tract as described in Deed Book 5218 Page 507 of the Mecklenburg County Registry, and being further described as follows:

Beginning at a point at N.C.G.S. Monument "Ditch" N=529,885.33, E=1,423,324.62, grid factor 0.9998393 (1927 datum); and thence from said point three courses and distances as follows: (1) N. 79-17-45 E., a ground distance of 2,499.82 feet and grid distance of 2,499.42 feet to an existing #5 rebar in the easterly margin of Meadow Oak Drive; (2) S. 49-36-16 E. 340.82 feet to a point being the intersection of the northerly margin of Old Wilmont Road and the southwestern most point of the corner of Frank S. Spratt (now or formerly) and (3) N. 52-52-10 E. 89.53 feet to a concrete monument the True Point of Beginning. Thence N. 32-18-37 E. 77.39 feet to a concrete monument; thence N. 16-45-38 W. 84.63 feet to a point; thence along a curve to the left with an arc distance of 2.86 feet and a radius of 87.00 feet (chord bearing N. 51-45-56 E. with a chord distance of 2.86 feet) to a point; thence S. 49-33-53 E. 109.13 feet to a point; thence S. 52-10 W. 128.28 feet to a concrete monument, the True Point of Beginning and containing approximately 0.103 acres.

TRACT 4B

A certain tract or parcel of land lying and being in the City of Charlotte, Mecklenburg County, NC, and being a portion of that larger tract as described in Deed Book 5218 Page 507 of the Mecklenburg County Registry, and being further described as follows:

Beginning at a point at N.C.G.S. Monument "Ditch" N=529,885.33, E=1,423,324.62, grid factor 0.9998393 (1927 datum); and thence from said point five courses and distances as follows: (1) N. 79-17-45 E., a ground distance of 2,499.82 feet and grid distance of 2,499.42 feet to an existing #5 rebar in the easterly margin of Meadow Oak Drive; (2) S. 49-36-16 E. 340.82 feet to a point being the intersection of the northerly margin of Old Wilmont Road and the southwestern most point of the corner of Frank S. Spratt (now or formerly); (3) N. 52-52-10 E. 89.53 feet to a concrete monument; (4) N. 32-18-37 E. 77.39 feet to a concrete monument; and (5) N. 16-45-38 W. 84.63 feet to a point, the True Point of Beginning. Thence N. 16-45-38 W. 5.18 feet to a point; thence S. 49-33-53 E. 4.92 feet to a point; thence along a curve to the right with an arc of 2.86 feet and a radius of 87.00 feet (chord bearing S. 51-45-56 W. with a chord distance of 2.86 feet to a point, the True Point of Beginning and containing approximately 6.89 square feet.



408 #A3 62 37 DISG B-GG-LAKPT2PRJ-DISC 33-06-45

.

CONCORD ENGINEERING & SURVEYING INC. 1992

SURVEYING, INC.

45 Spring Street S.W. Cancerd (704) 785-540-Concord, N.C. 28025 • Challette (704) 332-9334 Fax (704) 786-7464

This page not used

Resolution Book 34, Page 885

JUDITH A GIBSON REG OF DEEDS MECK NO FILED FOR REGISTRATION 01/21/98 12:35 K: 09457 PG: 0485/0487 #:0174 10.00

BK: 09457 PG: 0485/0487 #:0174 10.00
RESOLUTION CLOSING A PORTION OF OVERHILL ROAD LOCATED BETWEEN HARRIS ROAD AND THE REAR OF LOTS FRONTING ON CASSAMIA PLACE IN THE CITY OF CHARLOTTE, MECKLENBURG COUNTY, IN THE CITY OF CHARLOTTE, MECKLENBURG COUNTY, NORTH CAROLINA.

WHEREAS, pursuant to the provisions of Chapter 160A-299 of the General Statutes of North Carolina, the City Council has caused to be published a Resolution of Intent to close a portion of Overhill Road, which calls for a public hearing on the question; and

WHEREAS, the petitioner has caused a copy of the Resolution of Intent to close a portion of Overhill Road to be sent by registered mail to all owners of property adjoining the said street (or portion thereof), and prominently posted a notice of the closing and public hearing in at least two places along said portion of Overhill Road, all as required by G.S. 160A-299; and

WHEREAS, the petition will provide an easement to Duke Power Company and BellSouth Telecommunications, Inc. to maintain their facilities as shown on the map attached hereto and made a part hereof marked "Exhibit A-2," and,

WHEREAS, the public hearing was held on the 8th day of December, 1997, and City Council determined that the closing of said portion of Overhill Road is not contrary to the public interest, and that no individual, firm or corporation owning property in the vicinity thereof will be deprived or reasonable means of ingress and egress to his or its property.

NOW, THEREFORE, BE IT RESOLVED by the City Council of the City of Charlotte, North Carolina at its regularly assembled meeting of January 12, 1998 that the Council hereby orders the closing of said portion of Overhill Road in the City of Charlotte, Mecklenburg County, North Carolina as described in a metes and bounds description marked "Exhibit B."

BE IT RESOLVED that a certified copy of this Resolution be filed in the Office of the Register of Deeds for Mecklenburg County, North Carolina.

CERTIFICATION

I, Brenda Freeze, City Clerk of the City of Charlotte, North Carolina do hereby certify that the foregoing is a true and exact copy of a Resolution adopted by the City Council of the City of Charlotte, North Carolina, in regular session convened on the 12th day of January, 1998. The reference having been made in Minute Book 111 page, and recorded in full in Resolution Book 34 __, page 885-887.

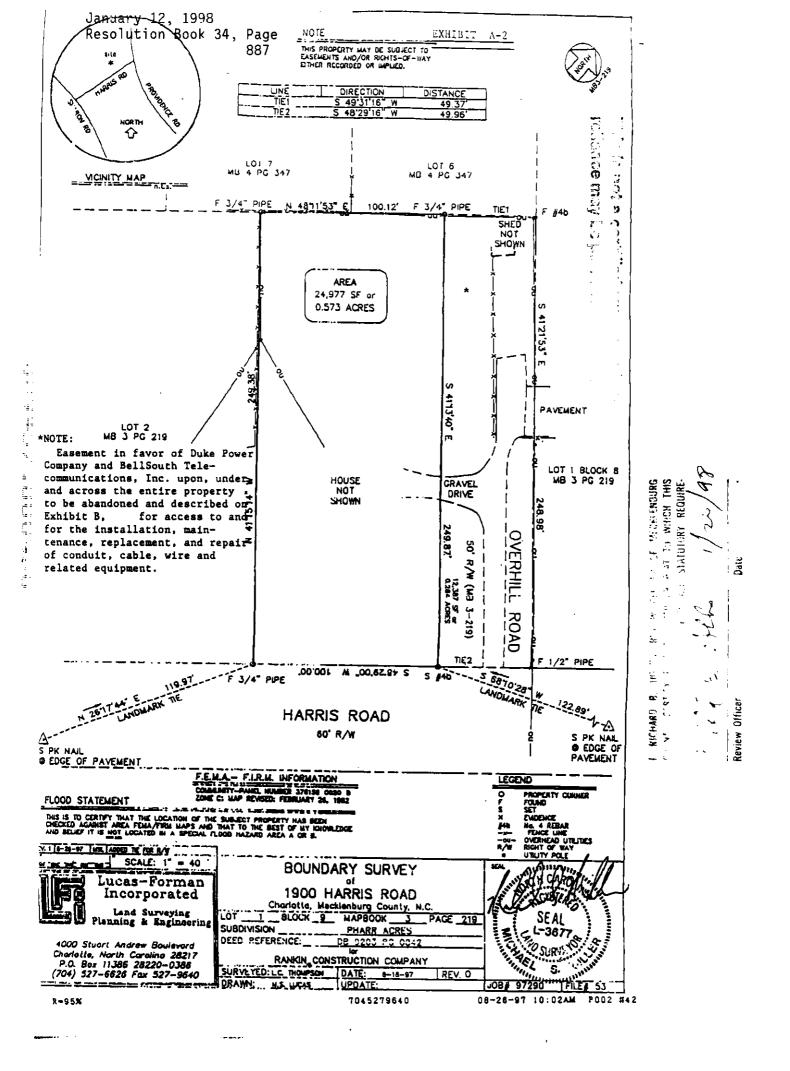
WITNESS my hand and the corporate seal of the City of Charlotte, North Carolina, this the <u>15th</u> day of <u>January</u>, 1998.

Drawn by: City of Charles, a

Return to: City of Charlette - Box

Exhibit B

Being a strip of land representing the unopened portion of Overhill Road, and being more particularly described as follows: Beginning at an old iron located in the northwesterly margin of the sixty foot right of way of Harris Road, said iron also marking the easternmost corner of Lot 1 in Block 9 of Pharr Acres, as shown on map thereof recorded in Map Book 3, page 219, Mecklenburg Registry; thence with said northwesterly margin of Harris Road, N 48-29-16 E 49.96 feet to an iron marking the southernmost corner of Lot 1 in Block 8 of Pharr Acres, as shown on the above map; thence with the southwesterly side line of said lot N 41-21-53 W 248.98 feet to an old iron, the northwesterly rear corner of said lot; thence S 49-31-16 W 49.37 feet to an iron marking the northeasterly rear corner of Lot 1 in Block 9 of Pharr Acres as shown on the above map; thence with the northeasterly side line of said Lot 1 in Block 9, S 41-13-40 E 249.87 feet to the point of beginning, as shown on a survey prepared by Michael S. Miller, Registered Surveyor, dated August 18, 1997.



RESOLUTION CLOSING PORTIONS OF COLLINGWOOD DRIVE AND APPLEGATE ROAD LYING BETWEEN THE 4400 BLOCK OF COLLINGWOOD DRIVE AND THE 4500 BLOCK OF APPLEGATE ROAD IN THE CITY OF CHARLOTTE, MECKLENBURG COUNTY, IN THE CITY OF CHARLOTTE, MECKLENBURG COUNTY, NORTH CAROLINA.

WHEREAS, pursuant to the provisions of Chapter 160A-299 of the General Statutes of North Carolina, the City Council has caused to be published a Resolution of Intent to close portions of Collingwood Drive and Applegate Road; which calls for a public hearing on the question; and

WHEREAS, the petitioner has caused a copy of the Resolution of Intent to close portions of Collingwood Drive and Applegate Road to be sent by registered mail to all owners of property adjoining the said streets (or portion thereof), and prominently posted a notice of the closing and public hearing in at least two places along said portions of Collingwood Drive and Applegate Road, all as required by G.S. 160A-299; and

WHEREAS, the petitioner will provide an access easement to the Charlotte Mecklenburg Utility Department to maintain their facilities as shown on the attached map marked Exhibit A.

WHEREAS, the public hearing was held on the 8th day of December, 1997, and City Council determined that the closing of said portions of Collingwood Drive and Applegate Road is not contrary to the public interest, and that no individual, firm or corporation owning property in the vicinity thereof will be deprived or reasonable means of ingress and egress to his or its property.

NOW, THEREFORE, BE IT RESOLVED by the City Council of the City of Charlotte, North Carolina at its regularly assembled meeting of January 12, 1998 that the Council hereby orders the closing of said portions of Collingwood Drive and Applegate Road in the City of Charlotte, Mecklenburg County, North Carolina as described in a metes and bounds description marked "Exhibit B."

BE IT RESOLVED that a certified copy of this Resolution be filed in the Office of the Register of Deeds for Mecklenburg County, North Carolina.

CERTIFICATION

I, Brenda Freeze, City Clerk of the City of Charlotte, North Carolina do hereby certify that the foregoing is a true and exact copy of a Resolution adopted by the City Council of the City of Charlotte, North Carolina, in regular session convened on the 12th day of January, 1998. The reference having been made in Minute Book 111, page, and recorded in full in Resolution Book 34, page 888-890.

WITNESS my hand and the corporate seal of the City of Charlot Carolina, this the <u>15th</u> day of <u>January</u>, 1998.

Pronds B. Ensers

1/ Whits

Brawn by: City of Physics. a Reform to: City of Charlotte - Box

EXHIBIT B

LEGAL DESCRIPTION

The second secon

PORTIONS OF APPLEGATE ROAD AND COLLINGWOOD DRIVE RIGHTS-OF-WAY TO BE ABANDONED:

Being a parcel of property located in Charlotte, Mecklenburg County, North Carolina, and being more particularly described as follows:

BEGINNING at a point marking the northeast corner of Lot 28 of Map Book 7 Page 259, and running thence from said point with two (2) lines of the Charlotte Park & Recreation Commission (Deed Book 1719 Page 0391) the following calls: (1) N 36-03-00 W 41.17 feet to a point;

(2) with the arc of a circular curve to the right having a radius of 164.19 feet an arc distance of 242.71 feet (chord: N 06-17-51 E 221.21 feet) to a point, the southwest corner of Lot 61 of Map Book 7 Page 483; thence S 36-03-00 E 50.31feet to a point, the northwest corner of Lot 60 of Map Book 7 Page 483; thence with two (2) lines of the Charlotte Park & Recreation Commission (Deed Book 1719 Page 0391) the following two calls:

(1) with the arc of a circular curve to the left having a radius of 114.19 feet an arc distance of 164.14 feet (chord: S 05-07-49 W 150.37 feet) to a point;

(2) S 36-03-00 E 45.70 feet to a point, the westernmost corner of Lot 27 of Map Book 7 Page 259; thence S 59-07-40 W 50.20 feet to THE POINT AND PLACE OF BEGINNING, containing 0.283 acres or 12,343 square feet, as shown on map by Lucas-Forman, Inc., dated September 4, 1997.

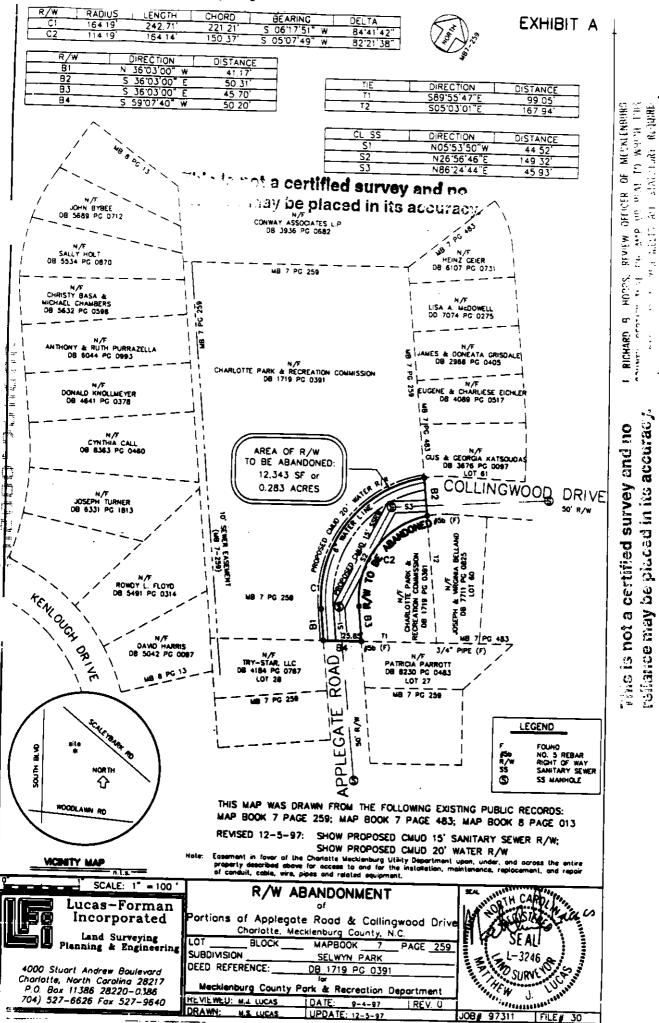
SEAL LECCS

SEAL

SEAL

SURVE

9/4/91



M.S. LUCAS

refigure may be placed in its accuracy. Fine is not a certified survey and no

i iV

all.

a.

. .

Date

CITY OF CHARLOTTE

RESOLUTION APPROVING THE MECKLENBURG COUNTY SOLID WASTE MANAGEMENT 10-YEAR PLAN DATED JULY 1, 1997

WHEREAS, better planning for solid waste will help protect public health and the environment, provide for an improved solid waste management system, better utilize our natural resources, control the cost of solid waste management; and

WHEREAS, NC General Statute 130A-309.09A(b) requires each unit of local government, either individually or in cooperation with other units of local government, to develop a 10-year comprehensive solid waste management plan; and

WHEREAS, the City of Charlotte entered into the Solid Waste Management Plan Interlocal Agreement with Mecklenburg County wherein the City approved the Mecklenburg County Solid Waste Management Plan dated September 1988(the "Plan"); and

WHEREAS, the City adopted a Resolution on October 8, 1990 approving changes to the Plan reflected in the document entitled "Mecklenburg County Solid Waste Management Plan Proposed 1990 Revisions"; and

WHEREAS, the City adopted a Resolution on July 27, 1992 approving amendments to the Plan in the document entitled "Mecklenburg County Solid Waste Management Plan" dated January 8, 1992; and

WHEREAS, the Mecklenburg County Board of Commissioners, upon advice of its Waste Management Advisory Board, on September 2, 1997 approved revisions to the Plan as reflected in the attached document entitled "Mecklenburg County Solid Waste Management 10-Year Plan" dated July 1, 1997; and

WHEREAS, Mecklenburg County has requested that the City also approved the revised Plan.

NOW, THEREFORE, BE IT RESOLVED by the City Council of the City of Charlotte that the City does hereby approve the revisions to the Mecklenburg County Solid Waste Management Plan as outlined in the attached document entitled "Mecklenburg County Solid Waste Management 10-Year Plan" dated July 1, 1997.

This Resolution shall be effective immediately upon its adoption.				
Approved the _	12th day of	January	, 1998.	

January 12, 1998 Resolution Book 34, Page 892

APPROVED AS TO FORM:

CERTIFICATION

I, Brenda R. 1	Freeze, City Clerk o	f the City of Charlotte, Nor	th Caroli	ina, do he	reby certify that
		copy of a Resolution adopte			
		lar session convened on the			
		nade in the Minute Book _			
		, Page(s)_891-892	_		•
WITNESS m	y hand and the corp	orate seal of the City of Cha	arlotte, N	North Care	olina, this the
15th day	of January	, 1998.			,

Brenda R. Freeze, CMC, Lity Clerk