# APPROVED BY CITY COUNCIL

Petition No. 98-23 City of Charlotte

# DATE FEBRUARY 16, 1998

ZONING REGULATIONS

MAP AMENDMENT NO. \_\_\_\_\_

ORDINANCE NO. 990-Z

BE IT ORDAINED BY THE CITY COUNCIL OF THE CITY OF CHARLOTTE:

Section 1. That Section 1.104 of the City of Charlotte Zoning Ordinance is hereby amended by changing the property identified as approximately 2.7 acres located on the northwest corner of West Tyvola Road and Yormont Road at Oak Lake Boulevard (tax parcels 143-123-01&02) from I-1 (county zoning) to I-1 (city zoning) on the Official Zoning Map, City of Charlotte, N.C.

#### SEE ATTACHED MAP

Section 2. That this ordinance shall become effective upon its adoption.

APPROVED AS TO FORM:

Jr. On City Attorney

I, Nancy S. Gilbert , Deputy City Clerk of the City of Charlotte, North Carolina, DO HEREBY CERTIFY that the foregoing is a true and exact copy of an Ordinance adopted by the City Council of the City of Charlotte, North Carolina, in regular session convened on the 16th day of February , 1998, the reference having been made in Minute Book 111 , and recorded in full in Ordinance Book 48 , Page(s) 393-394.

WITNESS my hand and the corporate seal of the City of Charlotte, North Carolina, this the 20th day of February , 1998.

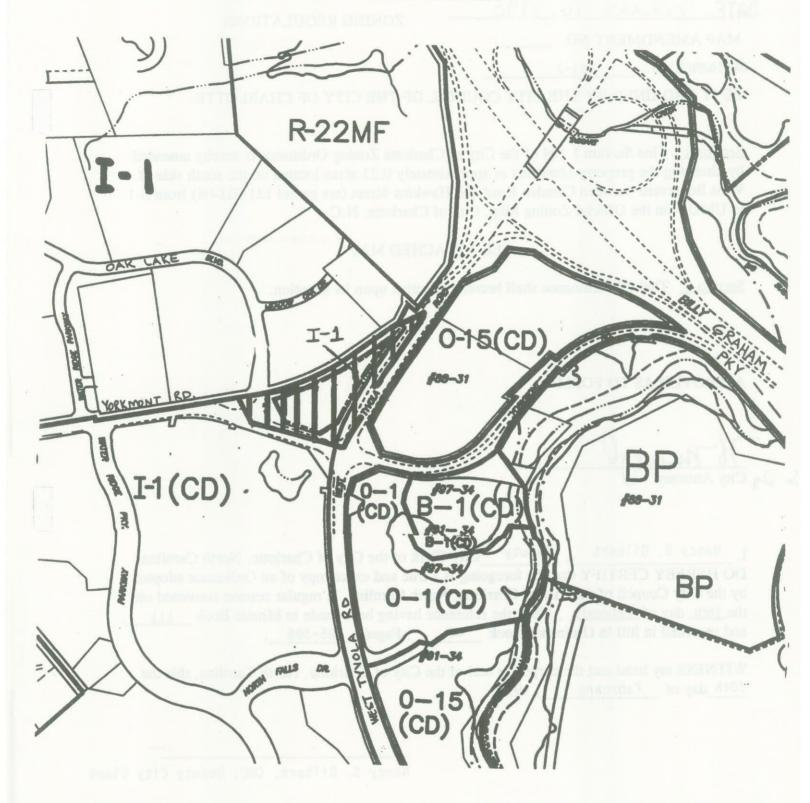
Nancy S. Gilbert, CMC, Deputy City Clerk

Ordinance Book 48, Page 394 Petition #: 98-23

Petitioner: City of Charlotte Hearing Date: March 16, 1998 Zoning Classification (Existing): I-1 Zoning Classification (Requested): I-1

Approximately 2.65 acres located on the northwest corner of WestTyvola Road Location:

and Yorkmont Road at Oak Lake Boulevard.



Zoning Map #(s): 109 & (127)

Scale: No Scale

CITY ZONE CHANGE  APPROVED BY CITY COUNCIL	Petition No. 98-01 Camden Square Associates, LLC
MAP AMENDMENT NO	ZONING REGULATIONS
ORDINANCE NO. 991-Z	
BE IT ORDAINED BY THE CITY COUNCIL	L OF THE CITY OF CHARLOTTE:
Section 1. That Section 1.104 of the City of Comby changing the property identified as approximate West Boulevard between Camden Road and Hato UMUD on the Official Zoning Map, City of	nately 0.23 acres located on the south side of wkins Street (tax parcel 121-021-08) from B-1
SEE ATTA	CHED MAP
Section 2. That this ordinance shall become eff	fective upon its adoption.
APPROVED AS TO FORM:	
So. Do. City Attorney	
I, Nancy S. Gilbert, Deputy City Cl DO HEREBY CERTIFY that the foregoing is a by the City Council of the City of Charlotte, No the 16th day of February, 1998, the reference and recorded in full in Ordinance Book 48	orth Carolina, in regular session convened on the having been made in Minute Book 111

WITNESS my hand and the corporate seal of the City of Charlotte, North Carolina, this the

Nancy S. Gilbert, CMC, Deputy City Clerk

20th day of February , 1998.

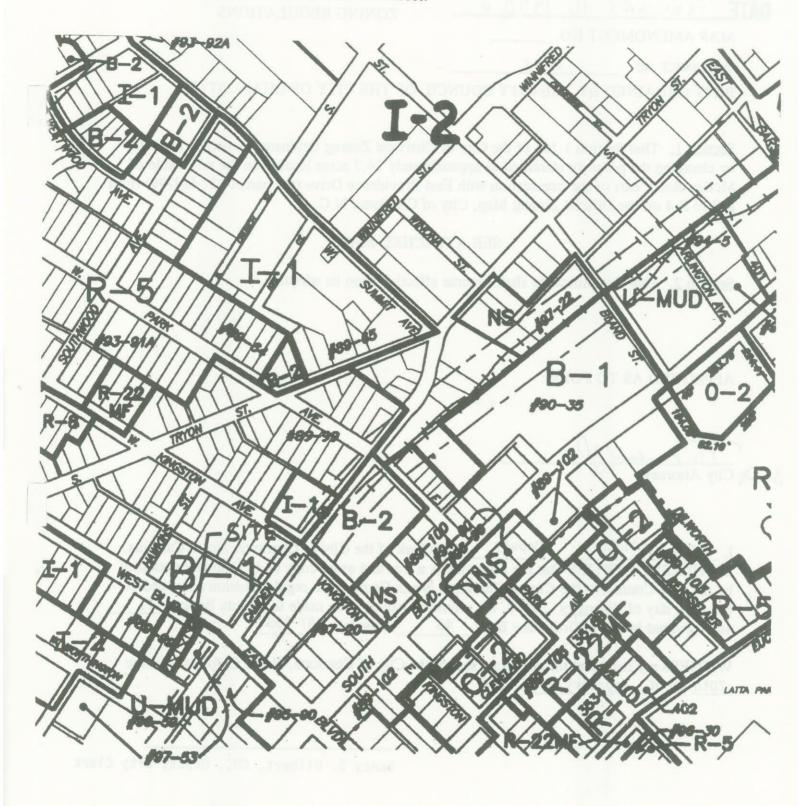
1 en lat. 10, 1330 Ordinance Book 48, Page 396 **Petition #:** 98-01

Petitioner: Camden Square Associates, LLC

Hearing Date: January 20, 1998 Zoning Classification (Existing): B-1 Zoning Classification (Requested): UMUD

Approximately 0.23 acres located on the south side of West Boulevard between

Camden Road and Hawkins Street.



Zoning Map #(s): 102

Scale: 1"=400'

# APPROVED BY CITY COUNCIL

Petition No. 98-02 LandCraft Properties, Inc.

DATE FEBRUARY	16, 1998
---------------	----------

ZONING REGULATIONS

MAP AMENDMENT NO. \_\_\_\_\_

ORDINANCE NO. 992-Z

BE IT ORDAINED BY THE CITY COUNCIL OF THE CITY OF CHARLOTTE:

<u>Section 1.</u> That Section 1.104 of the City of Charlotte Zoning Ordinance is hereby amended by changing the property identified as approximately 14.7 acres located on the north side of McKee Road, east of the intersection with East Providence Drive (tax parcel 227-651-99) from R-3 to R-4 on the Official Zoning Map, City of Charlotte, N.C.

#### SEE ATTACHED MAP

Section 2. That this ordinance shall become effective upon its adoption.

APPROVED AS TO FORM:

Sr. Dg. City Attorney

I, Nancy S. Gilbert, Deputy City Clerk of the City of Charlotte, North Carolina, DO HEREBY CERTIFY that the foregoing is a true and exact copy of an Ordinance adopted by the City Council of the City of Charlotte, North Carolina, in regular session convened on the 16th day of February, 1998, the reference having been made in Minute Book 111 and recorded in full in Ordinance Book 48, Page(s) 397-398.

WITNESS my hand and the corporate seal of the City of Charlotte, North Carolina, this the 20th day of February, 1998.

Nancy S. Gilbert, CMC, Deputy City Clerk

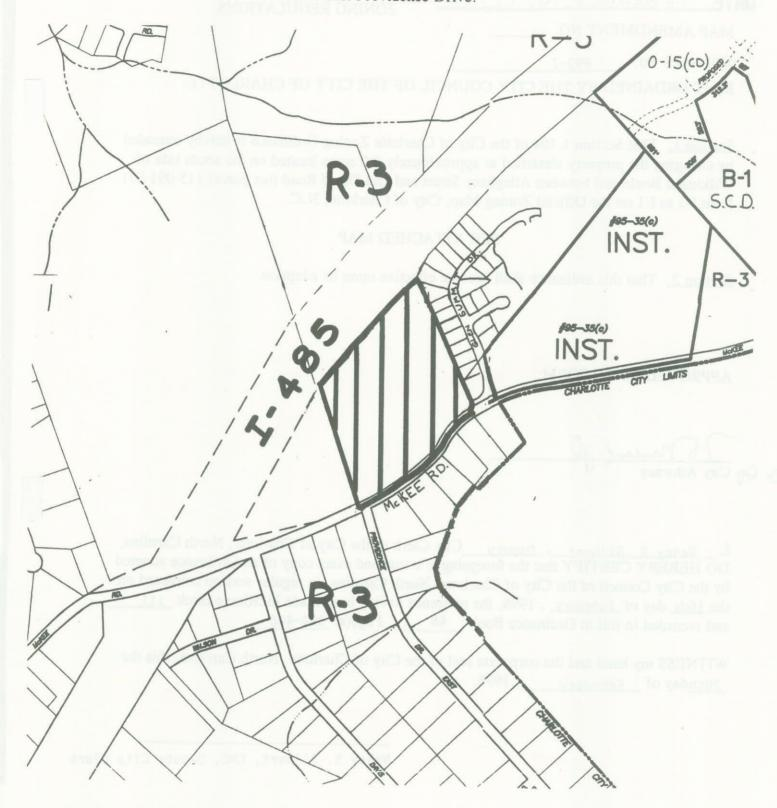
Petition #: 98-02

Petitioner: LandCraft Properties, Inc. Hearing Date: January 20, 1998 Zoning Classification (Existing): R-3 Zoning Classification (Requested): R-4

Location:

Approximately 14.664 acres located on the north side of McKee Road, east of

the intersection with East Providence Drive.



Zoning Map #(s): 178, (164), (165), and (179)

Scale: No Scale

# APPROVED BY CITY COUNCIL

Petition No. 98-04 Stan and Chris Middleton

DA	T	E	FE	B	RU	AR	1	16,	19	9	8	my'ta:

**ZONING REGULATIONS** 

MAP AMENDMENT NO. \_\_\_\_\_

ORDINANCE NO. 993-Z

BE IT ORDAINED BY THE CITY COUNCIL OF THE CITY OF CHARLOTTE:

<u>Section 1.</u> That Section 1.104 of the City of Charlotte Zoning Ordinance is hereby amended by changing the property identified as approximately 2.0 acres located on the south side of Wilkinson Boulevard between Alleghany Street and Old Dowd Road (tax parcel 115-091-07) from I-2 to I-1 on the Official Zoning Map, City of Charlotte, N.C.

#### SEE ATTACHED MAP

Section 2. That this ordinance shall become effective upon its adoption.

APPROVED AS TO FORM:

2. Dp. City Attorney

WITNESS my hand and the corporate seal of the City of Charlotte, North Carolina, this the 20thday of February, 1998.

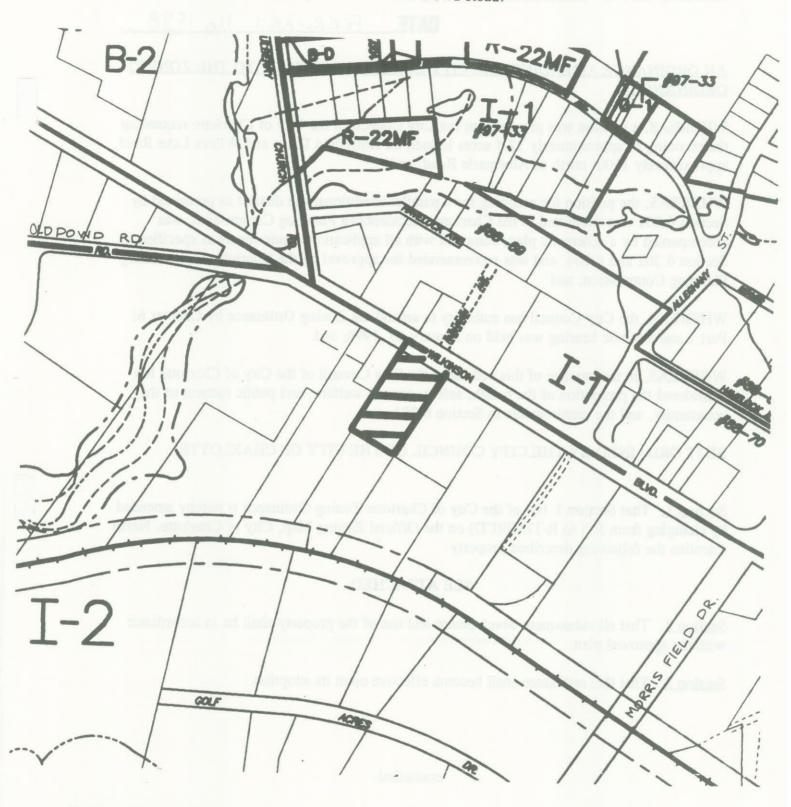
Nancy S. Gilbert, CMC, Deputy City Clerk

February 16, 1998 Ordinance Book 48, Page 400 Perition #: 98-04

Petitioner: Stan and Chris Middleton Hearing Date: January 20, 1998 Zoning Classification (Existing): I-2 Zoning Classification (Requested): I-1

Approximately 2.022 acres located on the south side of Wilkinson Boulevard

between Alleghany Street and Old Dowd Road.



Zoning Map #(s): 104

Scale: 1"=400'

CITY CD

Petition No. 98-05 The Herman Group, LLC

ORDINANCE NO. 994-Z

APPROVED BY CITY COUNCIL

DATE FEBRUARY 16, 1998

## AN ORDINANCE AMENDING THE CITY CODE WITH RESPECT TO THE ZONING ORDINANCE.

WHEREAS, a petition was presented to the City Council of the City of Charlotte requesting the rezoning of approximately 17.5 acres located on Hollyfield Drive and Wilora Lake Road, approximately 1000' north of Albemarle Road; and

WHEREAS, the petition for rezoning for a parallel conditional use district as permitted by Section 6.201 was submitted to the Charlotte-Mecklenburg Planning Commission, was accompanied by a schematic plan, complied with all application requirements as specified in Section 6.202 and 6.204, and was recommended for approval by the Charlotte-Mecklenburg Planning Commission; and

WHEREAS, the City Council has authority to amend the Zoning Ordinance by Chapter 6: Part 1 and a public hearing was held on January 20, 1998; and

WHEREAS, in the passage of this ordinance the City Council of the City of Charlotte has considered the promotion of the health, safety, general welfare, and public interest of the community, and the requirements in Section 6.204.

BE IT ORDAINED BY THE CITY COUNCIL OF THE CITY OF CHARLOTTE:

<u>Section 1.</u> That Section 1.104 of the City of Charlotte Zoning Ordinance is hereby amended by changing from R-3 to R-17MF(CD) on the Official Zoning Map, City of Charlotte, North Carolina the following described property:

#### SEE ATTACHED

<u>Section 2.</u> That all subsequent development and use of the property shall be in accordance with the approved plan.

Section 3. That this ordinance shall become effective upon its adoption.

-continued-

APPROVED AS TO FORM:

St. Dop. City Attorney

I, Nancy S. Gilbert, Deputy City Clerk of the City of Charlotte, North Carolina, DO HEREBY CERTIFY that the foregoing is a true and exact copy of an Ordinance adopted by the City Council of the City of Charlotte, North Carolina, in regular session convened on the 16th day of February, 1998, the reference having been made in Minute Book 111 and recorded in full in Ordinance Book 48, Page(s) 401-405.

WITNESS my hand and the corporate seal of the City of Charlotte, North Carolina, this the 20th day of February , 1998.

Nancy S. Gilbert, CMC, Deputy City Clerk

Petition No. 98-05 The Herman Group, LLC

### PARALLEL CONDITIONAL USE PERMIT

This is a parallel conditional use permit approved by the Charlotte City Council to The Herman Group, LLC and successors-in-interest of the property described as tax parcels 103-111-02&17 and described in detail further in the ordinance, identified below, approved by the City Council.

In approving this parallel conditional use permit, the Charlotte City Council amended Chapter 6: Part 2 of the City of Charlotte Zoning Ordinance and the official zoning map. The property now has a parallel conditional use district zoning classification of R-17MF(CD) on the official zoning map.

This parallel conditional use permit is subject to and incorporates by reference all of the following: the schematic plan, the supporting text, all attached conditions, and Chapter 6: Part 1 and 2 of the City of Charlotte Zoning Ordinance, all of which preceding are binding upon the property and all subsequent development and use of the property. A failure to comply with any of the above may result in revocation of the parallel conditional use permit in accordance with the authority of the City Council under Chapter 6: Part 1 of the City of Charlotte Zoning Ordinance.

Three years from the date of approval of this parallel conditional use permit, the Planning Commission shall determine if active efforts to develop in accordance with approved plans have occurred. If active efforts to develop have not occurred, then a report shall be forwarded to the City Council which may recommend that action be initiated to remove the parallel conditional use district in accordance with Chapter 6: Part 1.

98-05

# CONDITIONAL MULTI-FAMILY REZONING THE HERMAN GROUP, LLC

BEGINNING at an existing nail and cap in the centerline of Wilora Lake Road (with an existing 60' right-of-way), thence proceeding N. 3-54-58 W. 1054.83 feet to an existing nail and cap in the centerline of Wilora Lake Road, thence proceeding along said centerline with an arc of a curve to the left with a radius of 527.13 feet, arc length of 197.69 feet, and a chord bearing of N. 14-35-04 W. 196.52 feet to an existing iron nail in the centerline of Wilora Lake Road, thence proceeding along said centerline, N. 25-15-09 W. 90.01 feet to an existing nail and cap in the center of the intersection of Wilora Lake Road and Hollyfield Drive, thence proceeding along the centerline of Hollyfield Drive (with an existing 60' right-of-way) N. 67-16-21 E. 174.65 feet to an existing nail and cap in said centerline, thence proceeding along said centerline with an arc with a curve to the right with a radius of 150.73 feet, an arc length of 176.59 and a chord bearing of S. 79-16-55 E. 166.85 feet to an existing nail and cap in the centerline of Hollyfield Drive, thence proceeding S.45-49-38 E. 473.63 feet to an existing iron pin on said centerline, thence proceeding along said centerline with an arc with a curve to the right with a radius of 392.47, an arc length of 286.55 feet and a chord bearing of S. 24-18-34 E. 279.08 feet to an existing iron pin, thence proceeding S. 2-47-30 E. 408.34 feet to an existing iron pin on said centerline, thence proceeding along said centerline with an arc with a curve to the left with a radius of 287.45 feet, an arc length of 299.57 feet and a chord bearing of S. 32-39-12 E. 286.18 feet to an existing iron pin in said centerline, thence proceeding along said centerline S. 82-30-53 E. 107.57 feet to an existing nail and cap on the center of the intersection with Hollyfield Drive (with a 60' right-of-way) and Jenkins Avenue (with a 60' right-of-way), thence proceeding along the centerline of Jenkins Avenue S. 27-29-13 W. 23.46 feet to an existing iron pin on said centerline of Jenkins Avenue, thence proceeding S. 86-18-09 W. 880.43' to the point and place of BEGINNING as shown on a survey prepared by Hucks and Associates, Inc. and dated October 26, 1985.

TLH/lt/51C103

February 16, 1998

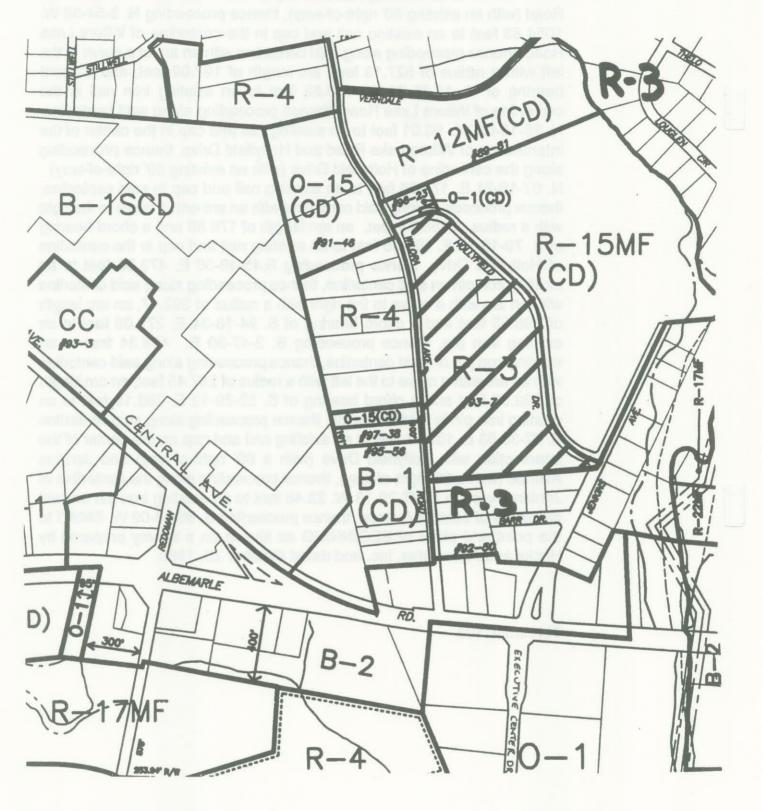
Ordinance Boo 48, Page 405 Petition #: 98-05

Petitioner: The Herman Group, LLC Hearing Date: January 20, 1998 Zoning Classification (Existing): R-3

Zoning Classification (Requested): R-17MF(CD)

Location: Approximately 17.5 acres located on Hollyfield Drive and Wilora Lake Road,

approximately 1000' north of Albemarle Road.



Zoning Map #(s): 113

Scale: No Scale

CITY CD

Petition No. 98-06 Jupiter Hospitality, Inc.

ORDINANCE NO. 995-Z

APPROVED BY CITY COUNCIL

MIE FEBRUARY 16, 1998

AN ORDINANCE AMENDING THE CITY CODE WITH RESPECT TO THE ZONING ORDINANCE.

WHEREAS, a petition was presented to the City Council of the City of Charlotte requesting the rezoning of approximately 2.0 acres located on the north side of Griffith Road at Kenley Lane; and

WHEREAS, the petition for rezoning for a parallel conditional use district as permitted by Section 6.201 was submitted to the Charlotte-Mecklenburg Planning Commission, was accompanied by a schematic plan, complied with all application requirements as specified in Section 6.202 and 6.204, and was recommended for approval by the Charlotte-Mecklenburg Planning Commission; and

WHEREAS, the City Council has authority to amend the Zoning Ordinance by Chapter 6: Part 1 and a public hearing was held on January 20, 1998; and

WHEREAS, in the passage of this ordinance the City Council of the City of Charlotte has considered the promotion of the health, safety, general welfare, and public interest of the community, and the requirements in Section 6.204.

BE IT ORDAINED BY THE CITY COUNCIL OF THE CITY OF CHARLOTTE:

Section 1. That Section 1.104 of the City of Charlotte Zoning Ordinance is hereby amended by changing from I-2 to I-1(CD) on the Official Zoning Map, City of Charlotte, North Carolina the following described property:

#### SEE ATTACHED

Section 2. That all subsequent development and use of the property shall be in accordance with the approved plan.

Section 3. That this ordinance shall become effective upon its adoption.

-continued-

APPROVED AS TO FORM:

S. Do. City Attorney

I, Nancy S. Gilbert Deputy City Clerk of the City of Charlotte, North Carolina, DO HEREBY CERTIFY that the foregoing is a true and exact copy of an Ordinance adopted by the City Council of the City of Charlotte, North Carolina, in regular session convened on the 16th day of February , 1998, the reference having been made in Minute Book 111, and recorded in full in Ordinance Book 48, Page(s) 407.

WITNESS my hand and the corporate seal of the City of Charlotte, North Carolina, this the 20thday of February, 1998.

Nancy S. Gilbert, CMC, Deputy City Clerk

Petition No. 98-06 Jupiter Hospitality, Inc.

### PARALLEL CONDITIONAL USE PERMIT

This is a parallel conditional use permit approved by the Charlotte City Council to Jupiter Hospitality, Inc. and successors-in-interest of the property described as tax parcel 169-141-02 and described in detail further in the ordinance, identified below, approved by the City Council.

In approving this parallel conditional use permit, the Charlotte City Council amended Chapter 6: Part 2 of the City of Charlotte Zoning Ordinance and the official zoning map. The property now has a parallel conditional use district zoning classification of I-1(CD) on the official zoning map.

This parallel conditional use permit is subject to and incorporates by reference all of the following: the schematic plan, the supporting text, all attached conditions, and Chapter 6: Part 1 and 2 of the City of Charlotte Zoning Ordinance, all of which preceding are binding upon the property and all subsequent development and use of the property. A failure to comply with any of the above may result in revocation of the parallel conditional use permit in accordance with the authority of the City Council under Chapter 6: Part 1 of the City of Charlotte Zoning Ordinance.

Three years from the date of approval of this parallel conditional use permit, the Planning Commission shall determine if active efforts to develop in accordance with approved plans have occurred. If active efforts to develop have not occurred, then a report shall be forwarded to the City Council which may recommend that action be initiated to remove the parallel conditional use district in accordance with Chapter 6: Part 1.

February 16, 1998 **Petition #:** 98-06

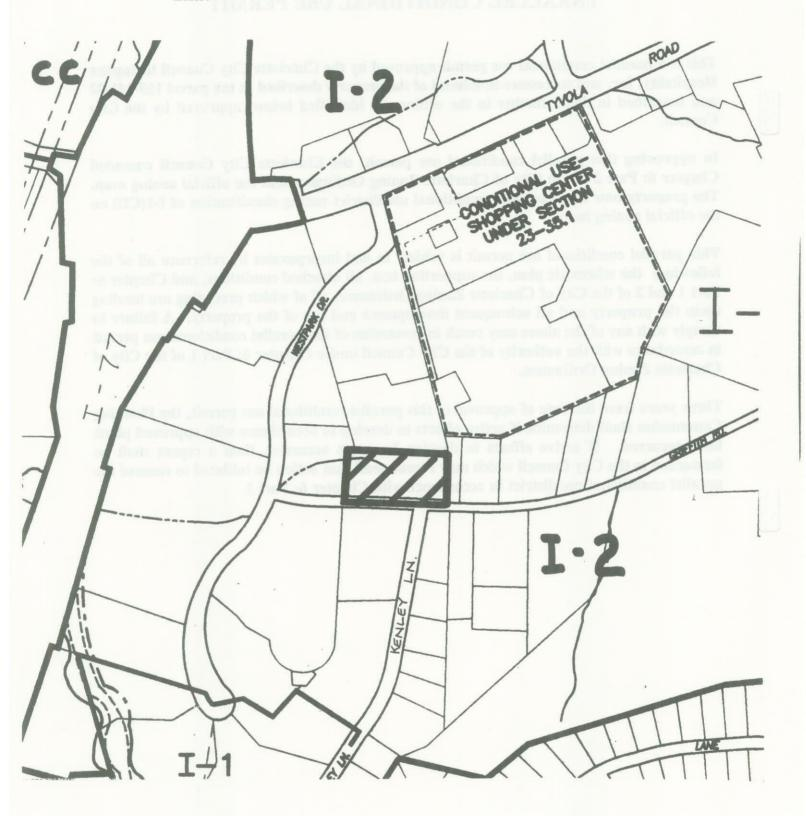
Ordinance Book 48, Page 409

Petitioner: Jupiter Hospitality, Inc. Hearing Date: January 20, 1998 Zoning Classification (Existing): I-2

Zoning Classification (Requested): I-1(CD)

Location: Approximately 2.0 acres located on the north side of Griffith Road at Kenley

Lane.



Zoning Map #(s): 134

Scale: 1"=400'

CITY CD

Petition No. 98-08 Summit Properties Partnership

ORDINANCE NO. \_\_\_\_996-Z

APPROVED BY CITY COUNCIL

MIE FEBRUARY 16, 1998

AN ORDINANCE AMENDING THE CITY CODE WITH RESPECT TO THE ZONING ORDINANCE.

WHEREAS, a petition was presented to the City Council of the City of Charlotte requesting the rezoning of approximately 38.6 acres located on the east side of Providence Road West, just south of the Elm Lane West intersection; and

WHEREAS, the petition for rezoning for a parallel conditional use district as permitted by Section 6.201 was submitted to the Charlotte-Mecklenburg Planning Commission, was accompanied by a schematic plan, complied with all application requirements as specified in Section 6.202 and 6.204, and was recommended for approval by the Charlotte-Mecklenburg Planning Commission; and

WHEREAS, the City Council has authority to amend the Zoning Ordinance by Chapter 6: Part 1 and a public hearing was held on January 20, 1998; and

WHEREAS, in the passage of this ordinance the City Council of the City of Charlotte has considered the promotion of the health, safety, general welfare, and public interest of the community, and the requirements in Section 6.204.

BE IT ORDAINED BY THE CITY COUNCIL OF THE CITY OF CHARLOTTE:

<u>Section 1.</u> That Section 1.104 of the City of Charlotte Zoning Ordinance is hereby amended by changing from R-3 to R-12MF(CD) on the Official Zoning Map, City of Charlotte, North Carolina the following described property:

#### SEE ATTACHED

 $\underline{\text{Section 2.}}$  That all subsequent development and use of the property shall be in accordance with the approved plan.

Section 3. That this ordinance shall become effective upon its adoption.

-continued-

APPROVED AS TO FORM:

S. Do. City Attorney

I, Nancy S. Gilbert, Deputy City Clerk of the City of Charlotte, North Carolina, DO HEREBY CERTIFY that the foregoing is a true and exact copy of an Ordinance adopted by the City Council of the City of Charlotte, North Carolina, in regular session convened on the 16th day of February, 1998, the reference having been made in Minute Book 111, and recorded in full in Ordinance Book 48, Page(s) 410-414.

WITNESS my hand and the corporate seal of the City of Charlotte, North Carolina, this the 20th day of February , 1998.

Nancy S. Gilert, CMC, Deputy City Clerk

Petition No. 98-08 Summit Properties Partnership

## PARALLEL CONDITIONAL USE PERMIT

This is a parallel conditional use permit approved by the Charlotte City Council to Summit Properties Partnership and successors-in-interest of the property described as tax parcels 229-101-03&04 and as portions of tax parcels 229-101-02&07 and described in detail further in the ordinance, identified below, approved by the City Council.

In approving this parallel conditional use permit, the Charlotte City Council amended Chapter 6: Part 2 of the City of Charlotte Zoning Ordinance and the official zoning map. The property now has a parallel conditional use district zoning classification of R-12MF(CD) on the official zoning map.

This parallel conditional use permit is subject to and incorporates by reference all of the following: the schematic plan, the supporting text, all attached conditions, and Chapter 6: Part 1 and 2 of the City of Charlotte Zoning Ordinance, all of which preceding are binding upon the property and all subsequent development and use of the property. A failure to comply with any of the above may result in revocation of the parallel conditional use permit in accordance with the authority of the City Council under Chapter 6: Part 1 of the City of Charlotte Zoning Ordinance.

Three years from the date of approval of this parallel conditional use permit, the Planning Commission shall determine if active efforts to develop in accordance with approved plans have occurred. If active efforts to develop have not occurred, then a report shall be forwarded to the City Council which may recommend that action be initiated to remove the parallel conditional use district in accordance with Chapter 6: Part 1.

# BOUNDARY DESCRIPTION PROVIDENCE ROAD WEST SUMMIT PROPERTIES

BEGINNING at a point in the right-of-way line of Providence Road West, said point being the northwesterly corner of tract 1-C, T.C. Robinson, Deed Book 2008, Page 154, and Map Book 8, Page 333, and intersecting with the southwesterly corner of a tract owned by T.C. Robinson, Deed Book 1653, Page 639, of the Mecklenburg Public Registry, and running thence with said right-of-way of Providence Road West two courses as follows: (1) N. 12-05-05 E. 83.52 feet; (2) N. 01-00-12 E. 1,029.73 feet; thence S. 84-04-55 E. 1,075.65 feet to an intersection with the right-of-way of proposed Rea Road Extension; thence with said right-of-way seven courses as follows: (1) S. 39-46-30 E. 37.04 feet; (2) with the arc of a circular curve to the right, having a radius of 1,860.23 feet, an arc distance of 152.26 feet; (3) S. 35-16-30 E. 127.96 feet; (4) S. 26-12-37 E. 175.61 feet; (5) with the arc of a circular curve to the right, having a radius of 1,870.06 feet, an arc distance of 463.52 feet; (6) S. 12-26-30 E. 223.43 feet; (7) thence S. 11-21-00 E. 32.76 feet; thence N. 75-19-39 W. 638.46 feet; thence S. 16-25-37 W. 195.64 feet; thence S. 48-35-37 W. 405.51 feet; thence S. 45-19-23 W. 99.59 feet; thence N. 82-20-53 W. 706.31 feet to a point in the right-of-way line of Providence Road West; thence with said right-of-way N. 15-29-39 E. 238.57 feet to the point of BEGINNING and containing 38.58 acres.

Ordinance Book 48 Page 414

Petition #: 98-08

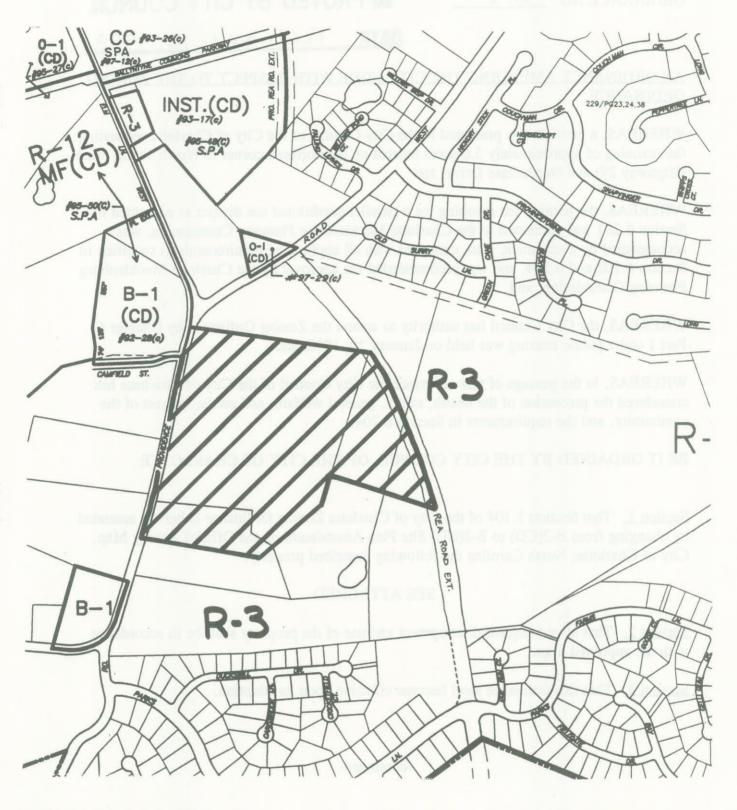
Petitioner: Summit Properties Partnership

Hearing Date: January 20, 1998 Zoning Classification (Existing): R-3

Zoning Classification (Requested): R-12MF(CD)

Location: Approximately 32.58 acres located on the east side of Providence Road West,

just south of the Elm Lane West intersection.



Zoning Map #(s): 181

Scale: No Scale

CD SITE PLAN AMENDMENT

Petition No. 98-10 David Bagley

ORDINANCE NO. \_\_997-Z

APPROVED BY CITY COUNCIL

WIE FEBRUARY 16, 1998

AN ORDINANCE AMENDING THE CITY CODE WITH RESPECT TO THE ZONING ORDINANCE.

WHEREAS, a petition was presented to the City Council of the City of Charlotte requesting the rezoning of approximately 5.0 acres located on the northern corner of North Tryon Street (Highway 29) and Northchase Drive; and

WHEREAS, the petition for rezoning for a parallel conditional use district as permitted by Section 6.201 was submitted to the Charlotte-Mecklenburg Planning Commission, was accompanied by a schematic plan, complied with all application requirements as specified in Section 6.202 and 6.204, and was recommended for approval by the Charlotte-Mecklenburg Planning Commission; and

WHEREAS, the City Council has authority to amend the Zoning Ordinance by Chapter 6: Part 1 and a public hearing was held on January 20, 1998; and

WHEREAS, in the passage of this ordinance the City Council of the City of Charlotte has considered the promotion of the health, safety, general welfare, and public interest of the community, and the requirements in Section 6.204.

BE IT ORDAINED BY THE CITY COUNCIL OF THE CITY OF CHARLOTTE:

Section 1. That Section 1.104 of the City of Charlotte Zoning Ordinance is hereby amended by changing from B-2(CD) to B-2(CD) Site Plan Amendment on the Official Zoning Map, City of Charlotte, North Carolina the following described property:

#### SEE ATTACHED

Section 2. That all subsequent development and use of the property shall be in accordance with the approved plan.

Section 3. That this ordinance shall become effective upon its adoption.

-continued-

APPROVED AS TO FORM:

So Og City Attorney

I, Nancy S. Gilbert, Deputy City Clerk of the City of Charlotte, North Carolina, DO HEREBY CERTIFY that the foregoing is a true and exact copy of an Ordinance adopted by the City Council of the City of Charlotte, North Carolina, in regular session convened on the 16th day of February, 1997, the reference having been made in Minute Book and recorded in full in Ordinance Book 48, Page(s) 415-418.

WITNESS my hand and the corporate seal of the City of Charlotte, North Carolina, this the 20th day of February, 1998.

Nancy S. Gilbert, CMC, Deputy City Clerk

Petition No. 98-10 David Bagley

#### PARALLEL CONDITIONAL USE PERMIT

This is a parallel conditional use permit approved by the Charlotte City Council to David Bagley and successors-in-interest of the property described as tax parcel 089-121-08 and described in detail further in the ordinance, identified below, approved by the City Council.

In approving this parallel conditional use permit, the Charlotte City Council amended Chapter 6: Part 2 of the City of Charlotte Zoning Ordinance and the official zoning map. The property now has a parallel conditional use district zoning classification of B-2(CD) S.P.A. on the official zoning map.

This parallel conditional use permit is subject to and incorporates by reference all of the following: the schematic plan, the supporting text, all attached conditions, and Chapter 6: Part 1 and 2 of the City of Charlotte Zoning Ordinance, all of which preceding are binding upon the property and all subsequent development and use of the property. A failure to comply with any of the above may result in revocation of the parallel conditional use permit in accordance with the authority of the City Council under Chapter 6: Part 1 of the City of Charlotte Zoning Ordinance.

Three years from the date of approval of this parallel conditional use permit, the Planning Commission shall determine if active efforts to develop in accordance with approved plans have occurred. If active efforts to develop have not occurred, then a report shall be forwarded to the City Council which may recommend that action be initiated to remove the parallel conditional use district in accordance with Chapter 6: Part 1.

repruary 10, 1998 Ordinance Book 48 Page 418 Petition #: 98-10

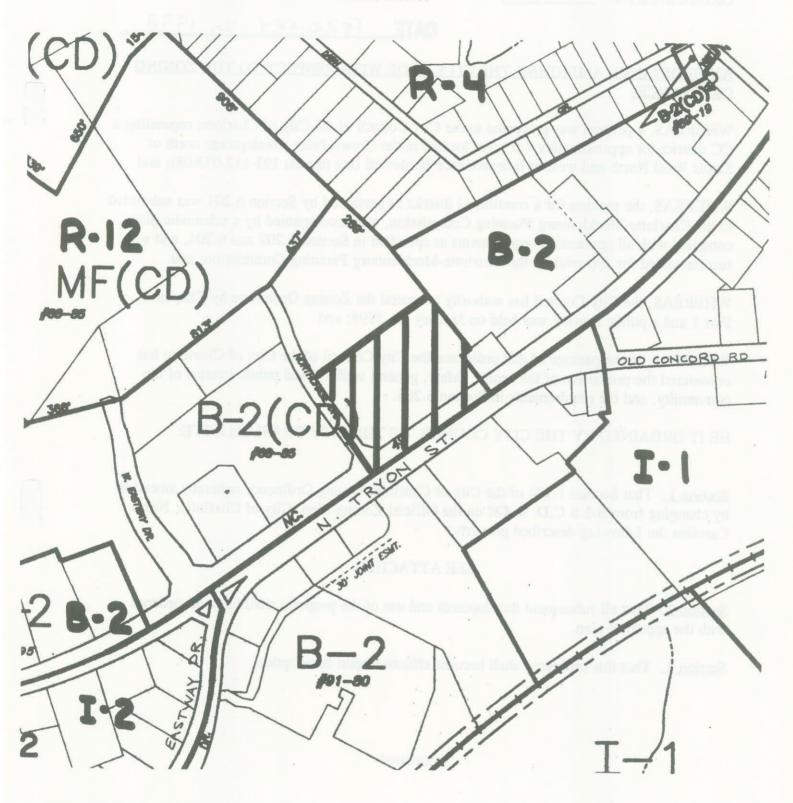
Petitioner: David Bagley Hearing Date: January 20, 1998

Zoning Classification (Existing): B-2(CD)

Zoning Classification (Requested): B-2(CD) S.P.A.

Approximately 5.0 acres located on the northern corner of North Tryon Street

(Highway 29) and Northchase Drive.



Zoning Map #(s): 77

Scale: 1"=400"

CITY CC DISTRICT

Petition No. 98-11 Kmart Corporation

ORDINANCE NO. 998-Z

APPROVED BY CITY COUNCIL

DATE FEBRUARY 16, 1998

AN ORDINANCE AMENDING THE CITY CODE WITH RESPECT TO THE ZONING ORDINANCE.

WHEREAS, a petition was presented to the City Council of the City of Charlotte requesting a CC district for approximately 7.0 acres located in the Crown Point development north of Sardis Road North and west of Independence Boulevard (tax parcels 193-112-07&08); and

WHEREAS, the petition for a conditional district as permitted by Section 6.201 was submitted to the Charlotte-Mecklenburg Planning Commission, was accompanied by a schematic plan, complied with all application requirements as specified in Section 6.202 and 6.204, and was recommended for approval by the Charlotte-Mecklenburg Planning Commission; and

WHEREAS, the City Council has authority to amend the Zoning Ordinance by Chapter 6: Part 1 and a public hearing was held on January 20, 1998; and

WHEREAS, in the passage of this ordinance the City Council of the City of Charlotte has considered the promotion of the health, safety, general welfare, and public interest of the community, and the requirements in Section 6.204.

BE IT ORDAINED BY THE CITY COUNCIL OF THE CITY OF CHARLOTTE:

<u>Section 1.</u> That Section 1.104 of the City of Charlotte Zoning Ordinance is hereby amended by changing from B-1 S.C.D. to CC on the Official Zoning Map, City of Charlotte, North Carolina the following described property:

#### SEE ATTACHED

Section 2. That all subsequent development and use of the property shall be in accordance with the approved plan.

Section 3. That this ordinance shall become effective upon its adoption.

-continued-

APPROVED AS TO FORM:

J. Do. City Attorney

I, Nancy S. Gilbert , Deputy City Clerk of the City of Charlotte, North Carolina, DO HEREBY CERTIFY that the foregoing is a true and exact copy of an Ordinance adopted by the City Council of the City of Charlotte, North Carolina, in regular session convened on the 16th day of February , 1998, the reference having been made in Minute Book 111 and recorded in full in Ordinance Book 48 , Page(s) 419-421

WITNESS my hand and the corporate seal of the City of Charlotte, North Carolina, this the 20th day of February, 1998.

Nancy S. Gilbert, CMC, Deputy City Clerk

February 16, 1998 Ordinance Book 48, Page 421 **Petition #:** 98-11

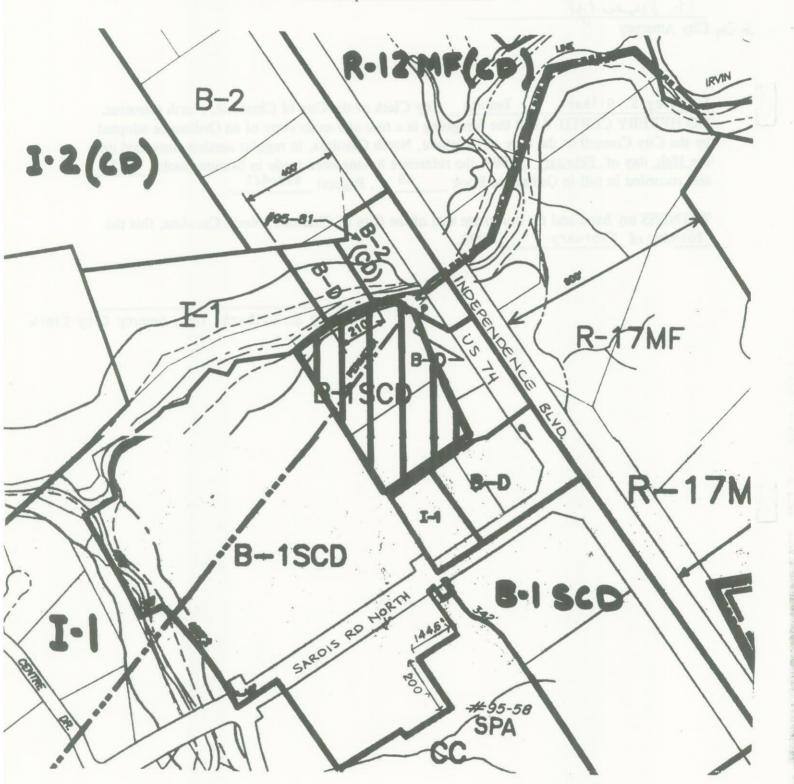
Petitioner: Kmart Corportation Hearing Date: January 20, 1998

Zoning Classification (Existing): B-1 SCD Zoning Classification (Requested): CC

Location:

Approximately 7 acres located in the Crown Point development north of Sardis

Road North and west of Independence Boulevard.



Zoning Map #(s): 138 & 144

Scale: 1" = 400"

### APPROVED BY CITY COUNCIL

DATE FEBRUARY 16, 1998

July 15, 1997 Revised 7/29/97 Revised 8/19/97 Revised 2/16/98

Petition No. 98-12

Petitioner: Charlotte-Mecklenburg Planning Commission

ORDINANCE NO. 999

AN ORDINANCE AMENDING APPENDIX A OF THE CITY CODE - ZONING ORDINANCE

## BE IT ORDAINED BY THE CITY COUNCIL OF THE CITY OF CHARLOTTE:

Section 1. Appendix A, "Zoning" of the Code of the City of Charlotte is hereby amended as follows:

Amend CHAPTER 4: DEVELOPMENT APPROVAL, by adding a new section as 1. follows:

Section 4.106. Public notification process for certain land uses.

#### (1) Purpose

There are certain land uses which, because of their nature or scale, may have particular impacts on both the immediate area and the community as a whole. While these uses may be permitted under prescribed conditions, the neighboring property owners as well as the general public should have the opportunity to learn about these uses, present relative information that may affect the extent or design of the project, to rebutt information supplied by the permit applicant, to ask questions, and to present any pertinent evidence regarding the petition and the requirements of this ordinance. Part of this process will be accomplished through the means of a public forum.

#### (2) Notification process

In order to facilitate the exchange of information and dialogue, the following process is established for certain land uses so specified:

The Zoning Administrator will cause the subject site to be posted (a) with a notice stating that the proposed use has been requested, where additional information may be obtained, and establishing a date, time and place for a public forum. The Zoning

Administrator will also mail a notice to affected property owners, as shown on the current City tax abstracts, within 100 feet of the proposed site including those across a street as well as those neighborhood leaders, as listed by the Planning department, within one mile of the proposed site. Such notice will be posted and mailed within 10 working days from the time that the Zoning Administrator determines that the application is complete. The public forum should be held within 30-calendar days of the posting of the sign(s) and the mailing of the notices.

- (b) Any applicant shall be responsible for supplying the Zoning Administrator with postage paid envelopes addressed to adjacent property owners and neighborhood leaders as noted above. Any error in an owner's or neighborhood leaders' list or any other procedural error or omission shall not invalidate the issuance of an otherwise properly issued permit.
- (c) The Zoning Administrator shall not render a decision on the proposed use until a minimum of 21 calendar days has elapsed following the date of the forum. The 21-day period may be used by all parties to submit written statements of rebuttal to the Zoning Administrator. The Zoning Administrator will consider only those rebuttal statements that relate to the compliance of the proposed use with the provisions of this ordinance.
- (d) Within five business days after making a decision on the issuance of a permit, the Zoning Administrator will mail a notice of his decision to the affected property owners and any other persons who commented on the proposed issuance of the permit whose addresses are known.
- 2. Amend CHAPTER 9: <u>GENERAL DISTRICTS</u>, PART 1: TABLE OF USES AND HIERARCHY OF DISTRICTS, Section 9.101. <u>Table of Uses</u>, as follows:
  - Add the following to the list of INDUSTRIAL USES in proper alphabetical order;

Medical waste disposal facilities as a principal use.

Solid waste transfer station

And place the symbol "PC" in the I-2 district for both uses.

b. Add the following to the ACCESSORY USES AND STRUCTURES in proper alphabetical order

Medical waste disposal facilities as an accessory use

And place the symbol "PC" in the Institutional, Office (O-1, O-2, O-3), Business (B-1, B-2, B-D and BP), and Industrial (I-1, I-2) districts.

Amend CHAPTER 9: <u>GENERAL DISTRICTS</u>, PART 11: INDUSTRIAL, Section 9.1103. <u>Uses permitted under prescribed conditions</u> as follows:

Add the following uses to the end and assign them the next sequential numbers:

Medical waste disposal facilities, as a principal use (I-2 only), subject to Section 12.525.

Solid waste transfer stations (I-2 only), subject to Section 12.526.

- 4. Amend CHAPTER 12: <u>DEVELOPMENT STANDARDS OF GENERAL</u>

  <u>APPLICABILITY</u>, PART 5: SPECIAL REQUIREMENTS FOR CERTAIN USES, as follows:
  - a. Amend Section 12.503. Land clearing and inert debris landfill (LCID): off site, by
    - (1) Inserting a new paragraph after the section title as follows:

Section 12.503. Land clearing an inert debris landfill (LCID): off-site.

Application. Applications for an off-site LCID zoning permit must be submitted to the Zoning Administrator, who will consider and determine entitlement to the permit based upon the regulations contained in this Section 12.503. Before a decision is rendered there shall be a notification period and a public forum as described in Section 4.106. Public notification process for certain land uses. Applications for minor changes or modifications which will not alter the basic relationship to surrounding properties will be submitted to the Zoning Administrator who will consider and determine entitlement based upon these same regulations. Additions to any existing building or structure of 10% or 1,000 square feet, whichever is less, will not require the notification period and public forum. However, if additional land is being considered as part of the request, the notification period and public forum requirements will apply.

A land clearing and inert debris landfill (LCID): off-site, may be established in any district subject to the following specific conditions:

- (2) Deleting the entire subsection (9) which reads as follows:
  - The applicant must provide a list of the names and addresses, as shown on the County tax abstracts, for all property owners which adjoin or are across the street from the proposed use, and envelopes with the names, addresses, and proper postage affixed. The Zoning Administrator will mail a notification to the affected property owners advising them of the proposed development and when and where the plans may be inspected. The Zoning Administrator will not determine whether a permit will be issued for the proposed use until at least 15 working days from the date of mailing of the notices. The Zoning Administrator will consider all comments received on the application in making a determination on the application. The Zoning Administrator will cause the site to be posted with a notice stating that the proposed use has been requested and where additional information about the request can be obtained. The applicant will be responsible for the cost of the posting of the site. Within five business days after making a decision on the issuance of a permit, the Zoning Administrator will mail a notice of his decision to the affected property owners and any other persons who commented on the proposed issuance of the permit whose addresses are known.
- b. Amend Section 12.505. Quarries, as follows:
  - (1) Insert a new paragraph immediately after the section title as follows:

Section 12.505. Quarries.

Application. Applications for a quarry zoning permit must be submitted to the Zoning Administrator, who will consider and determine entitlement to the permit based upon the regulations contained in this Section 12.505. Before a decision is rendered there shall be a notification period and a public forum as described in Section 4.106. Public notification process for certain land uses. Applications for minor changes or modifications which will not alter the basic relationship to surrounding properties will be submitted to the Zoning Administrator who will consider and determine entitlement based upon these same regulations but without the notification period and public forum. Additions to any existing building or structure of 10% or 1,000 square

feet, whichever is less, will not require the notification period and public forum. However, if additional land is being considered, the notification period and public forum requirements will apply.

Quarries may be established in the General Industrial (I-2) district subject to the requirements of this Section:

(2) Amend subsection (1), by changing the minimum size for a quarry from the current 20 acres to 100 acres.

Amend subsection (3) Dimensional requirements, by deleting the entire subsection which reads as follows:

(3) Dimensional requirements for quarries are specified below.

Required minimum distance from any public right-of-way or from adjacent property that is zoned:	Residential, Institutional, Research, Office, or Business	Industrial	
To any building or extraction area, road, or pit	100 feet	50 feet	
To any crushing of rock, processing of stone gravel or other material	300 feet	200 foot	
	Joo Icci	200 feet	
To any blasting	500 feet	400 feet	

and replacing it with the following:

(3) Dimensional requirements for quarries are specified below.

Required minimum distance from any public right-of-way or from adjacent property that is zoned:	Residential	Institutional, Research, Office, or Business	Industrial
To any building or extraction area, road, driveway or pit	200 feet *	100 feet *	50 feet *
To any crushing of rock, processing of stone gravel or other material	300 feet	300 feet	200 feet
To any blasting	500 feet	500 feet	400 feet

- \* All existing trees and vegetation are to remain in an undisturbed condition. Where the natural growth is inadequate to materially screen the quarry site from the view of adjoining properties and from a public street, vegetation will be provided according to Class A buffer requirements. When the site is adjoining residentially zoned property, the exterior 100 feet of the 200 foot separation must contain vegetation equivalent to a Class A buffer adjacent to the exterior property. When adjacent to any nonresidential zoning district, a 50-foot Class A buffer will be provided at the exterior property lines. This 50-foot buffer can be the same minimum distance separation as stated above. The access to the site and utilities serving the site may cross all of these areas, however, underground utility areas will be replanted after installation. It is the intent of this provision that these driveways and utilities be basically in a straight line and as nearly perpendicular to the property line as possible.
- (3) Amend subsection (5) by deleting the entire paragraph which reads as follows:
  - (5) The quarry and all its buildings, pits, and processing equipment must provide a Class A buffer to any abutting property in a residential district. Existing trees and vegetation must be maintained within 100 feet of abutting property lines and any public street right-of-way. This buffer may be reduced to Class C buffer if the site is located in an industrial district. Where the natural growth within 100 feet of the abutting property line or right-of-way is inadequate to materially screen the quarry site

from the view of abutting properties, screening, in accordance with the requirements of Section 12.303, must be provided. Access to the site and utilities serving the site may cross this 100 foot area. However, underground utility areas should be replanted after installation to the extent possible.

After the above paragraph is deleted for subsection (5), replace with the word "Reserved".

(4) Amend subsection (8) by adding the following after the first sentence:

Acceleration/deceleration lanes will be provided unless the appropriate transportation department determines they are not suitable at that particular location.

and deleting the last sentence which reads as follows:

All driveways which serve the site must be wide enough to accommodate two-way traffic at all times and an area on the site must be provided to accommodate vehicles entering the site so that no traffic waiting to enter the site will be backed up on any public right-of-way.

and replacing it with the following:

All access driveways which serve the site for ingress or egress must be wide enough to accommodate two lanes of traffic. An area on the site must be provided between the entrance off the street and the quarrying operation to accommodate ten vehicles and no vehicles will be allowed to back up on any public right-of-way.

- (5) Delete the entire subsection (9) which reads as follows:
  - (9) An application for a quarry site must provide a list of the names and addresses, as shown on the County tax abstracts, for all property owners which abut or are across the street from the proposed use and envelopes with the names, addresses, and proper postage affixed. The Zoning Administrator will mail a notification to the affected property owners advising them of the proposed development and when and where the plans may be inspected. The Zoning Administrator will not determine whether a permit will be issued for the proposed use until at least 15

working days from the date of mailing of the notices. The Zoning Administrator will consider all comments received on the application in making a determination on the application. The Zoning Administrator will cause the site to be posted with a notice stating that the proposed use has been requested and where additional information about the request can be obtained. The applicant will be responsible for the cost of the posting of the site. Within five business days after making a decision on the issuance of a permit, the Zoning Administrator will mail a notice of his decision to the affected property owners and any other persons who commented on the proposed issuance of the permit whose addresses are known.

c. Amend Section 12.507. <u>Sanitary landfills</u>, by adding the following new paragraph after the first paragraph:

Applications for a sanitary landfill zoning permit must be submitted to the Zoning Administrator, who will consider and determine entitlement to the permit based upon the regulations contained in this Section 12.507. Before a decision is rendered there shall be a notification period and public forum as described in Section 4.106. Public notification process for certain land uses. Applications for minor changes or modifications which will not alter the basic relationship to surrounding properties will be submitted to the Zoning Administrator who will consider and determine entitlement based upon these same regulations. Additions to any existing building or structure of 10% or 1,000 square feet, whichever is less, will not require the notification period and public forum. However, if additional land is being considered, the notification period and public forum requirements will apply.

and deleting the entire subsection (7) which reads as follows:

(7) The applicant must provide a list of the names and addresses, as shown on the County tax abstracts, for all property owners which abut or are across the street from the proposed use and envelopes with the names, addresses, and proper postage affixed. The Zoning Administrator will mail a notification to the affected property owners advising them of the proposed development and when and where the plans may be inspected. The Zoning Administrator will not determine whether a permit will be issued for the proposed use until at least 15 working days from the date of mailing of the notices. The Zoning Administrator will consider all comments received on the application in making a determination on the application. The Zoning Administrator will cause the site to be posted

with a notice stating that the proposed use has been requested and where additional information about the request can be obtained. The applicant will be responsible for the cost of the posting of the site. Within five business days after making a decision on the issuance of a permit, the Zoning Administrator will mail a notice of his decision to the affected property owners and any other persons who commented on the proposed issuance of the permit whose addresses are known.

d. Add a new section 12.525 as follows:

### Section 12.525. Medical waste disposal facilities

- (1) Intent. Thousands of cubic feet of medical waste are handled in Mecklenburg County and its environs in pursuit of health care for area citizens each year. Therefore, it is incumbent upon local government to assume its responsible role in the management of these materials. Starting from this premise, the purposes of these regulations are:
  - (a) To assure that medical waste disposal facilities are sited in a manner consistent with the public health, safety and welfare;
  - (b) To assure that the risks to the community are minimized to the greatest extent reasonably possible; and
  - (c) To assure that the decisions with regard to the siting of medical waste disposal facilities are made in an objective fashion.
- (2) <u>Definitions</u>. For purposes of these regulations the following terms are defined:
  - (a) Medical waste means any solid waste which is generated in the diagnosis, treatment, or immunization of human beings or animals, in research pertaining thereto, or in the production or testing of biological mater, but does not include any hazardous waste identified or listed pursuant to the most current North Carolina General Statutes, radioactive waste, household waste as defined in Federal Regulations or those substances excluded from the definition of "Solid Waste" in the latest General Statutes. In the event that the definition of "Medical Waste" as defined therein is amended to include additional wastes within the definition of "Medical Waste" as defined therein is amended to include additional wastes within the definition of "Medical Waste", this definition shall be automatically amended to include

said additional wastes;

- (b) A medical waste disposal facility is a building, structure or use of land devoted, or intended to be devoted, to the storage, treatment or disposal of medical waste and that contains process equipment for the treatment of medical waste;
- (c) Process equipment means any equipment or device for treating medical waste which requires any type of state or local permit in order to treat medical waste; and
- (d) Treatment means any process, including steam sterilization, chemical treatment, incineration or other methods approved by the North Carolina Commission for Health Services which changes the character or composition of medical waste so as to render it noninfectious.
- Application. Applications for medical waste disposal facility zoning permit must be submitted to the Zoning Administrator, who will consider and determine entitlement to the permit based upon the regulations contained in this Section. Before a decision is rendered there shall be a notification period and a public forum as described in Section 4.106. Public notification process for certain land uses. Applications for minor changes or modifications which will not alter the basic relationship to surrounding properties will be submitted to the Zoning Administrator who will consider and determine entitlement based upon these same regulations but without the notification period and public forum. Additions to any existing building or structure of 10% or 1,000 square feet, whichever is less, will not require the notification period and public forum. However, if additional land is being considered, the notification period and public forum requirements will apply.

Applications for medical waste disposal facility must include the following information:

- (a) Maps of the area within 500 feet of the exterior property lines of the proposed site, and including the proposed site, which show:
  - (i) all dwelling units, places of public assembly, other principal buildings and structures and streets;
  - (ii) all significant topographical features;

- (iii) all surface water;
- (iv) all sanitary sewer systems;
- (v) all storm water management system; and
- (vi) all wells.
- (b) An engineering certification for the proposed site concerning the factors of:
  - (i) surface water drainage;
  - (ii) flooding; and
  - (iii) prevailing wind direction.
- (c) Copies of applications (or permits if they have been received) to the appropriate local, State and/or federal agencies for any of the following permits which are required for the facility:
  - (i) air quality permits;
  - (ii) solid waste permits; and
  - (iii) waste water disposal permits.
- (d) A certification from the Mecklenburg County Director of Environmental Protection that the facility and its operations as proposed are consistent with the best commercially available design specifications and operating practices.
- (4) Special Requirements. Medical waste disposal facilities as a principal use may be permitted within the General Industrial (I-2) district and are subject to all appropriate provisions of these regulations and the following supplementary requirements. Medical waste disposal facilities as an accessory use may be permitted within the institutional district, office districts, business districts and industrial districts, and are subject to all appropriate provisions of this ordinance and the following supplementary requirements.
  - (a) All storage, treatment and loading facilities handling medical waste as a principal use must be located at least 300 feet from

- any property zoned residential or used for residential purposes; as an accessory use, 100 feet;
- (b) Fences which are not easily climbed and are a minimum of 7 feet high must be installed as safety devices around all portions of the facility directly involved in the storage and handling of medical waste;
- (c) Access to medical waste disposal facilities must not make use of any residential collector or residential local streets;
- (d) All surface water and ground water on the site must be controlled so as to minimize to the greatest extent reasonable the probability of contamination from medical waste;
- (e) All sanitary sewer and storm water management systems on the site must be protected so as to minimize to the greatest extent reasonable the probability of contamination by medical waste; and
- (f) After approval for the zoning permit, the facility must be operated in accordance with all applicable provisions of the appropriate State and federal legislation and must hold the proper valid permit(s) issued by the appropriate State and federal agencies governing the facility's operation.
- (5) Factors. As a prerequisite to approval of an application for a medical waste disposal facility zoning permit, the Zoning Administrator will take into consideration in reviewing the application and submitted material that:
  - (a) That safe and adequate access to the facility for general, service and emergency purposes will not require the use of any residential collector or residential local streets;
  - (b) That the operation of the facility will not produce fumes, odors, noise, dust, smoke or gases which will substantially adversely affect nearby properties; and
  - (c) That all surface water, ground water, sanitary sewer systems and storm water management systems will be controlled so as to minimize to the greatest extent reasonable the probability of contamination by medial waste.

e. Add a new section 15.526 as follows:

## Section 12.526. Solid Waste Transfer Stations

A solid waste transfer station is a facility which receives and temporarily stores solid waste as defined by this ordinance at a location other than the generation site, and which facilitates the transfer of accumulated solid waste to another facility for further processing or disposal. This term does not include recycling centers nor portable storage containers used for the collection of municipal waste.

Solid waste transfer stations may be established in the General Industrial (I-2) district subject to the requirements of this section:

- Applications for a solid waste transfer station must be submitted to the Zoning Administrator, who will consider and determine entitlement to the permit based upon the regulations contained in this Section. Before a decision is rendered there shall be a notification period and public forum as described in Section 4.106. Public notification process for certain land uses. Application for minor changes or modifications which will not alter the basic relationship to surrounding properties will be submitted to the Zoning Administrator who will consider and determine entitlement based upon these same regulations. Additions to any existing building or structure of 10% or 1,000 square feet, whichever is less, will not require the notification period and public forum. However, if additional land is being considered, the notification period and public forum requirements will apply.
- 2. Minimum site size is 10 acres.
  - 3. All on-site processing and transferring of solid waste will be conducted entirely within an enclosed building(s). An enclosed building for these purposes is one in which the walls, doors and roof are made of solid materials but may contain windows and skylights.
  - Doors to the building(s) shall remain closed except to temporarily allow transport trucks to enter and exit the building.
  - 5. Vehicle access to the site will be paved and will be provided only from any Class I, II, III, III-C or IV street or from any street built to commercial or industrial standards which leads directly from a Class I, II, III, III-C or IV street. Acceleration/deceleration lanes will be provided unless the appropriate transportation department determines

they are not suitable at that particular location. All access driveways which serve the site for ingress or egress must be wide enough to accommodate two lanes of traffic. An area on the site must be provided between the entrance off the street and the solid waste transfer building to accommodate a minimum of ten vehicles and no vehicles will be allowed to back up on any public right-of-way.

- 6. All activities of a solid waste transfer station must be located a minimum of 50 feet from any exterior property line, except the minimum shall be increased to 500 feet from any residential zoning district or from any lot line of property used for a residential dwelling unit.
  - 7. All existing trees and vegetation on the solid waste transfer station site are to remain in an undisturbed condition for the distances specified in item 6 above. Where the natural growth is inadequate to materially screen the site from the view of adjoining properties and from a public street, vegetation will be provided according to Class A buffer requirements. When the site is adjoining residentially zoned property, the exterior 100 feet must contain vegetation equivalent to a Class A buffer adjacent to the exterior property. When adjacent to any nonresidential zoning district, a 50-foot Class A buffer will be provided at the exterior property line. This 50-foot buffer can be the same minimum distance separation as stated above. The access to the site and utilities serving the site may cross all of these areas, however, underground utility areas will be replanted after installation. It is the intent of this provision that these driveways and utilities be basically in a straight line and as nearly perpendicular to the property line as possible.
  - 8. When solid waste transfer stations are adjoining any residential zoning district, the facility may not be operated on Sunday or earlier than 7:00 a.m. or later than 6:00 p.m. on any other day.
  - Solid waste transfer stations must be served by public water and sewer facilities.

N ORDINANCE TO AMEND ORDINANCE NO. 187-X, THE 1997-SE RUDGET ORDINANC

Section 2. That this ordinance shall become effective upon its adoption.

Approved as to form:

City Attorney

I, Nancy S. Gilbert, Deputy City Clerk of the City of Charlotte, North Carolina, DO HEREBY CERTIFY that the foregoing is a true and exact copy of an Ordinance adopted by the City Council of the City of Charlotte, North Carolina, in regular session convened on the  $16^{\tau h}$  day of FERROARY, 1998, the reference having been made in Minute Book 111, and recorded in full in Ordinance Book 48, Page(s) 422-436

WITNESS my hand and the corporate seal of the City of Charlotte, North Carolina, this the 20th day of February, 1998.

Nancy S. Gilbert, CMC, Deputy City Clerk