ORDINANCE NO. 3635-X

AN ORDINANCE ORDERING THE DEMOLITION AND REMOVAL OF THE DWELLING AT 2111 EDISON STREET PURSUANT TO THE HOUSING CODE OF THE CITY OF CHARLOTTE AND ARTICLE 19, PART 6, CHAPTER 160A OF THE GENERAL STATUTES OF NORTH CAROLINA, SAID BUILDING BEING THE PROPERTY OF EDWARD H. BROWN RESIDING AT 1301 DELAWARE AVENUE SW, N-302, WASHINGTON, DC 20024.

WHEREAS, the dwelling located at 2111 Edison Street in the City of Charlotte has been found by the Director of the Community Development Department to be in violation of the Housing Code of the City of Charlotte and the owners thereof have been ordered to demolish and remove said dwelling, all pursuant to the Housing Code of the City of Charlotte and Article 19, Part 6, Chapter 160A of the General Statutes of North Carolina; and

WHEREAS, said owner(s) have failed to comply with said order served by advertisement on the 28th day of August, 1992 and the 25th day of June, 1993.

NOW, THEREFORE, BE IT ORDAINED by the City Council of the City of Charlotte, North Carolina, that the Director of the Community Development Department is hereby ordered to cause the demolition and removal of the dwelling located at 2111 Edison Street in the City of Charlotte in accordance with the Housing Code of the City of Charlotte and Article 19, Part 6, Chapter 160A of the General Statutes of North Carolina.

This Ordinance shall become effective upon its adoption.

APPROVED AS TO FORM:

CERTIFICATION

I, BRENDA FREEZE, City Clerk of the City of Charlotte, North Carolina, DO HEREBY CERTIFY that the foregoing is a true and exact copy of an Ordinance adopted by the City Council of the City of Charlotte, North Carolina, in regular session convened on the 27th day of September ______, 19 93 , the reference having been made in Minute Book 103 , and recorded in full in Ordinance Book 43 , at Page(s) 244 _____.

WITNESS my hand and the corporate seal of the City of Charlotte, North Carolina, this the <u>30th</u> day of <u>September</u>, 19<u>93</u>.

Brenda R. Freeze, City Clerk

September 27, 1993 Ordinance Book 43, Page 245

ORDINANCE NO. 3636-X

AN ORDINANCE TO AMEND ORDINANCE NO. 3585-X, THE 1993-94 BUDGET ORDINANCE, ESTIMATING FEDERAL GRANT REVENUES AND PROVIDING AN APPROPRIATION FOR AIRPORT LAND ACQUISITION AND AIRFIELD IMPROVEMENTS.

BE IT ORDAINED by the City Council of the City of Charlotte, North Carolina;

<u>Section 1.</u> That the sum of \$12,996,340 is hereby estimated to be available from the Federal Aviation Administration.

<u>Section 2.</u> That the sum of \$12,996,340 is hereby appropriated to as follows:

Fund/Center	Amount		
Fund 2073; Center 562.28	\$ 3,799,135		
Fund 2073; Center 562.30	7,571,949		
Fund 2077; Center 562.12	240,494		
Fund 2080; Center 528.04	1,384,762		
TOTAL	\$12,996,340		

<u>Section 3.</u> That the appropriation level of Fund 2073, Center 562.30 is hereby reduced by \$7,571,949 in Airport Pre-DBO funds which shall revert to the original source of Airport Pre-DBO Fund Balance (7401).

<u>Section 3.</u> All ordinances or parts of ordinances in conflict herewith are hereby repealed.

Section 4. This ordinance shall become effective immediately.

Approved as to form:

W. Unde 6.20 Underhill,

Read, approved and adopted by the City Council of the City of Charlotte, North Carolina, in regular session convened on the 22nd day of September, 1993,the reference having been made in Minute Book 103, and is recorded in full in Ordinance Book 43, at page(s) 245.

,

Brenda R. Freeze City Clerk

	07 1000	APPROVED BY CITY CUUNCIL				
September Ordinance	27, 1993 Book 43,	Page 246	DATE_	9/2 - 6:2	3	-

Petition No. <u>93-46A</u> City of Charlotte U.S. 29/N.C. 49 Annexation Area

ORDINANCE NO. 3637-Z

MAP AMENDMENT NO.

ZONING REGULATIONS

BE IT ORDAINED BY THE CITY COUNCIL OF THE CITY OF CHARLOTTE:

Section 1. That Section 1.104 of the City of Charlotte Zoning Ordinance is hereby amended by change from R-12(CD), R-15MF(CD), R-3, R-4, R-12MF(CD), B-1, B-1(CD), I-2, I-2(CD) to Same on the Official Zoning Map, City of Charlotte, N.C. the following described property:

SEE ATTACHED MAP

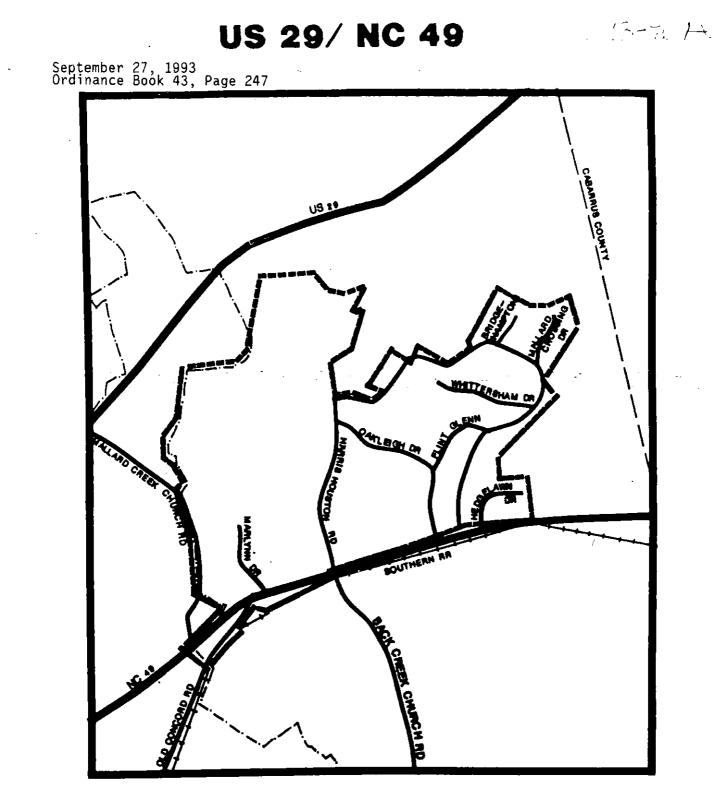
Section 2. That this ordinance shall become effective upon its adoption.

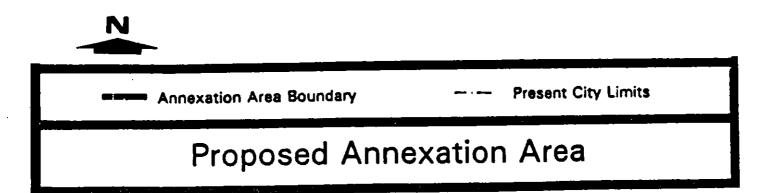
APPROVED AS TO FORM:

Attorney

Read, approved and adopted by the City Council of the City of Charlotte, North Carolina, in regular session convened on the 27th day of <u>September</u>, 19 93, the reference having been made in Minute Book 103, at page xxxxx xxxx and is recorded in full in Ordinance Book 43, Page(s) 246-2481.

Brenda R. Freeze City Clerk





93-41.1-

PROPOSED ANNEXATION AREA #2 FY 93

US 29/NC 49

Beginning at a point in the centerline of the Southern Railroad at a point where the Northerly right-of-way margin of Mallard Creek Church Road intersects the centerline of said Southern Railroad (if extended across Old Concord Road); thence in a Northwesterly direction crossing Old Concord Road following along the Northerly right-of-way margin of Mallard Creek Church Road approximately 160.0 feet to a point being the intersection of the Easterly rightof-way margin of Mallard Creek Church Road with the Northwesterly right-of-way margin of Old Concord Road; thence continuing in a Northwesterly direction along the Easterly right-of-way margin of Mallard Creek Church Road as having a bearing and distance as follows: North 40-56 West 161.96 feet; thence North 39-47-50 West 117.27 feet to a point, said joint being the intersection of the Easterly margin of Mallard Creek Church Road with the Northerly property line as shown on a boundary survey recorded in Deed Book 6039, Page 526; thence continuing in a Northwesterly direction along the Easterly right-of-way margin of Mallard Creek Church Road as having bearing and distance as follows: North 39-47-20 West 16.54 feet; thence North 38-39-20 West 199.37 feet to a point, said point being the intersection of the Northeasterly right-of-way margin of Mallard Creek Church Road and the Northerly property line of the property as described in Deed Book 6039, Page 526; thence continuing in a Northwesterly direction with the Northeasterly right-of-way margin of Mallard Creek Church Road as having a

- 33 -

September 27, 1993 Ordinance Book 43, Page 248A

2

bearing and distance as follows: North 30-35 West 140.20 feet; North 40-35 West 84.80 feet to a point, said point being the intersection of the Southerly right-of-way margin of University Boulevard with the Westerly property line of the property as described in Deed Book 5753, Page 785; thence crossing University Boulevard in a Northwesterly direction approximately 150.0 feet to a point being the intersection of the Northeasterly right-of-way margin of Mallard Creek Road with the Northwesterly right-of-way margin of University City Boulevard; thence in a Northeasterly direction with said margin North 50-36-03 East approximately 678.17 feet to a point, said point being on the Northerly property line of the property described in Deed Book 4966, Page 729; thence continuing with the right-of-way margin and along the property lines of the property as described in Deed Book 5997, Page 73 for the following courses: 1) North 48-54-50 East 379.90 feet; 2) In a Northeasterly direction with the said margin with an arc of a circular curve to the right having a radius of 2,939.79 feet, an arc distance of 24.66 feet, chord bearing and distance of North 48-45-32 East 24.66 feet; 3) North 17-35-23 East 95.81 feet to a point on the Northwesterly right-of-way margin of University City Boulevard; 4) North 60-35-57 East 81.87 feet; thence 5) North 41-46-50 East 242.95 feet; thence 6) North 59-45-16 West 147.04 feet to a point; 7) North 59-59-04 West 629.89 feet to a point, said point being the Northwesterly corner of a property described in Deed Book 5997, Page 73; thence in a Northerly direction running with the Easterly right-of-way margin of Mallard Creek Church Road approximately 1,526.99 feet to a point in the said Easterly

- 34 -

September 27, 1993 Ordinance Book 43, Page 248B

right-of-way located within a Duke Power Company right-of-way, said point also being on a line as described in Deed Book 4521, Page 699, Tract 6, Parcel 1; thence continuing with the Easterly rightof-way margin of Mallard Creek Church Road with said deed for eight (8) courses: 1) North 8-01-23 West 174.64 feet; 2) North 10-45-15 West 76.95 feet; 3) North 17-19-58 West 230.08 feet; 4) North North 39-00-11 West 90.12 feet; 25-57-19 West 179.24 feet; 5) thence leaving the Easterly right-of-way margin of Mallard Creek Church Road, 6) North 27-29-06 East approximately 220.0 feet to a point; 7) North 50-51-54 West 125.0 feet; 8) North 24-13-31 East 180.93 feet to a point being the Southeasterly corner of property as described in Deed Book 5529, Page 861; thence with the Southerly property line of said deed North 74-00 West 234.47 feet to a point in the Easterly margin of Bonnie Cone Lane; thence in a Northerly direction with the arc of a circular curve to the left having a radius of 372.15 feet, and a distance of 100.0 feet to a point, said point being the Southwest corner of lot as described in Deed Book 3970, Page 619; thence in a Northwesterly direction along the Easterly right-of-way margin of Bonnie Cone Lane with the Westerly property line of the said deed for two (2) courses: 1) Along the arc of a circular curve to the left having a radius of 372.15 feet, an arc distance of 65.0 feet to a point; 2) North 6-57 West 55.0 feet to a point being the Northwesterly corner of said deed, said point also being the terminus of the Easterly right-of-way margin of Bonnie Cone Lane; thence crossing the terminus of Bonnie Cone Lane to a point being the terminus of the Westerly right-of-way margin of Bonnie Cone Lane, said point also being a corner in the

- 35 -

September 27, 1993 Ordinance Book 43, Page 248C

Easterly line of property described in Deed Book 5647, Page 528; thence with said deed for the following three (3) courses: 1) North 6-57-40 West 357.01 feet; thence 2) With the arc of a circular curve to the right having a radius of 239.90 feet, an arc distance of 115.28 feet; thence leaving the Westerly margin of Bonnie Cone Lane, (if extended), 3) North 69-22-17 West 108.96 feet to a point being the most Northerly corner of the property as described in said Deed Book 5647, Page 528 in the Southerly rightof-way margin of Stone Quarry Road; thence in a Northeasterly direction following along the Southerly right-of-way margin of Stone Quarry Road approximately 519.62 feet to a point on the Southerly right-of-way margin of Stone Quarry Road, said point also being a Southeasterly corner as described in Deed Book 4521, Page 695, Tract 6, Parcel 1; thence with said deed North 12-38-59 East approximately 436.31 feet to a point; thence North 6-48-35 East 835.55 feet to a point being the Northerly most corner described in Deed Book 4521, Page 695; thence in a Northeasterly direction approximately 270.0 feet crossing a 68 foot Duke Power right-of-way to a point being the Southwesterly corner of the property described in Deed Book 1867, Page 397; thence with the Southerly property line of said deed as follows: 1) North 80-00 East 580.0 feet to a point; thence 2) North 85-00 East 120.0 feet to a point in the centerline of Mallard Creek, point also being the Southwesterly corner of property described in Deed Book 3658, Page 87; thence in a Northeasterly direction along the Southerly property line of said deed and with the center of Mallard Creek for four (4) courses: 1) North 14-26 East 122.09 feet; 2) North 35-27 East 231.85 feet; 3)

- 36 -

September 27, 1993 Ordinance Book 43, Page 248D

North 57-15 East 134.65 feet; 4) North 85-39 East 646.45 feet to a point in the center of Mallard Creek, point being a Northwestern corner of lot as described in Deed Book 4019, Page 340; thence in a Northeasterly direction with the centerline of Mallard Creek approximately 300 feet to a Westerly corner of lot as described in Deed Book 3008, Page 393; thence continuing in a Northeasterly and Easterly direction with the centerline of Mallard Creek and the Westerly and Northerly line of lot as described in said Deed Book 3008, Page 393 for approximately 1,900.0 feet to a point on the Westerly right-of-way margin of Blockbuster Boulevard; thence crossing Blockbuster Boulevard as having a bearing and distance of South 84-26-55 East 70.12 feet to a point on the Western right-ofway margin of Block Buster Boulevard, said point also being a Northwesterly corner of lot as described in Deed Book 6393, Page 269; thence with the Northerly property line of said Deed Book 6393, Page 269 and with the centerline of Mallard Creek the following ten (10) courses and distances: 1) South 84-26-55 East 30.09 feet; 2) South 84-26-55 East 101.08 feet; 3) South 78-47-44 East 322.27 feet; 4) South 35-12-33 East 226.03 feet; 5) South 51-21-21 East 71.91 feet; 6) South 14-02-05 East 46.75 feet; 7) South 31-55-55 East 133.09 feet; 8) South 21-44-36 East 60.14 feet; 9) South 64-54-20 East 154.55 feet; 10) North 79-39-27 East 78.37 feet to a point in the centerline of Mallard Creek, being a Northwesterly corner of lot as described in Deed Book 6417, Page 01; thence with the Northerly line of said Deed Book 6417, Page 01 and the centerline of Mallard Creek the following two (2) courses and distances: 1) South 80-16-34 East 321.44 feet; 2) North 56-

- 37 -

September 27, 1993 Ordinance Book 43, Page 248E

46-26 East 135.39 feet; thence leaving Mallard Creek and running with the Easterly and Southerly lines of lot as described in said Deed Book 6417, Page 01 the following five (5) courses and 1) Due South 589.61 feet; 2) South 57-41-50 East distances: 508.16 feet; 3) Due South 660.23 feet; 4) South 55-20-30 West 492.37 feet; 5) North 82-31-08 West 535.27 feet to a point on the Easterly right-of-way margin of Blockbuster Boulevard; thence with the Easterly margin of Blockbuster Boulevard in a Southerly direction the following four (4) courses and distances: 1) With a curve to the right having an arc distance of 109.39 feet and a radius of 989.93 feet, having a chord bearing and distance of South 7-25-12 East 109.33 feet; 2) South 4-15-15 East 569.42 feet; 3) With a curve to the left having an arc distance of 133.36 feet and a radius of 919.93 feet, having a chord bearing and distance of South 8-24-26 East 133.24 feet; 4) South 12-33-37 East 11.06 feet to a point on the Northern right-of-way margin of Harris Houston Road where it intersects with the Easterly right-of-way margin of Blockbuster Boulevard; thence with the Northerly right-of-way margin of Harris Houston Road approximately 1,470 feet to a point in the Westerly line of a lot as described in Deed Book 2197, Page 210; thence with a portion of the Westerly line of said lot North 54-52 West approximately 244 feet to a point being a Southwesterly corner of lot as described in Deed Book 6017, Page 308; thence with the Westerly and Northerly line of said lot the following two (2) courses and distances: 1) North 46-53-22 West 283.08 feet to a point in a Duke Power right-of-way; 2) North 50-56 East 171.75 feet to a point being a Northwesterly corner of lot as described in

- 38 -

September 27, 1993 Ordinance Book 43, Page 248F

Deed Book 6116, Page 567; thence with a Northerly line of said lot North 50-56 East 179.66 feet to a point being a Northwesterly corner of lot as described in Deed Book 3169, Page 99; thence with the Northerly and Easterly line of said lot the following two (2) North 51-17 East 310.0 feet; thence courses and distances: 1) leaving the said Duke Power right-of-way 2) South 52-32-40 East 125.0 feet to a point being a Northeasterly corner of lot as described in Deed Book 2086, Page 129; thence with the Easterly line of said lot South 52-26 East 190.0 feet to a point on the Northerly right-of-way margin of Harris Houston Road; thence with the Northerly right-of-way margin of Harris Houston Road in a Easterly direction for approximately 2,286 feet to a point on the Northerly right-of-way margin of Harris Houston Road, point also being a Southerly corner of lot as described in Deed Book 5926, Page 633; thence with the Westerly and Northerly lines of said lot the following three (3) courses and distances: 1) North 63 West 117.86 feet; 2) North 3 West 112.58 feet; 3) North 50-06-41 East 108.19 feet to a Northwest corner of Lot 65 as shown on recorded Map Book 22, Page 860; thence with the rear lot line of said lot North 19 degrees East 85.0 feet to a Northwest corner of Lot 64 as shown on recorded plat 22, Page 776; thence with the rear lot lines of Lot 64, 63, 62, 60, 59, 58, 57, 56, 55, 54, 53, 52 the following five (5) courses and distances: 1) North 19 East 131.40 feet; 2) North 32 East 225.0 feet; 3) North 22 East 405.0 feet; 4) North 55 East 185.0 feet; 5) South 34-45 East 170.0 feet to a point in the rear lot line of Lot 23 as shown on recorded Map Book 21, Page 860; thence with a rear line of said lot North 9-30 East 85.0 feet

- 39 -

September 27, 1993 Ordinance Book 43, Page 248G

to a Westerly corner of lot described as "Common Open Space" on said recorded Map Book 21, Page 860; thence with the Westerly line of said "Common Open Space" North 18-26-02 West 301.08 feet to a point in the centerline of Mallard Creek, said point also being a Northwesterly corner of said "Common Open Space"; thence with the Easterly line of said "Common Open Space" and the centerline of Mallard Creek the following ten (10) courses and distances: 1) South 80-45-02 East 173.08 feet; 2) South 50-46-11 East 47.41 feet; 3) South 71-03-12 East 139.45 feet; 4) South 60-42-50 East 66.60 feet; 5) South 52-47-28 East 182.87 feet; 6) South 60-29-50 East 181.99 feet; 7) South 52-02-11 East 125.28 feet; 8) South 61-13-56 East 70.23 feet; 9) North 81-25-15 East 82.84 feet; 10) North 63-38-56 East 78.13 feet to a point being a Northwesterly corner of lot as described in Deed Book 5715, Page 821 in the centerline of Mallard Creek; thence with the Northerly and Easterly line of said lot and with the centerline of Mallard Creek, the following eleven (11) courses and distances: 1) North 67-21-32 East 196.57 feet; 2) North 55-09-42 East 115.29 feet; 3) South 77-07-49 East 114.83 feet; 4) South 46-30-09 East 92.02 feet; 5) North 83-30-18 East 83.65 feet; 6) North 25-22-38 East 96.06 feet; 7) North 49-27-46 East 194.56 feet; 8) North 84-29-06 East 160.53 feet; 9) North 28-21-24 East 90.82 feet; thence leaving Mallard Creek 10) South 28-19-04 East 287.24 feet; 11) South 3-54-33 West 1,042.71 feet to a point being a Northeasterly corner of Lot F18 as shown on recorded Map Book 21, Page 505; thence with the rear lot lines of Lots F18, F19, and F20 of said recorded Map Book 21, Page 505 South 3-54-33 West 402.99 feet to a point being a Northern

ŝ

- 40 -

September 27, 1993 Ordinance Book 43, Page 248H

corner of lot as described in Deed Book 5132, page 523; thence with the Northeasterly and Southeasterly line of said lot two (2) courses and distances as follows: 1) South 66-30 East 745.0 feet; 2) South 41 West 800.0 feet to the Northeasterly lot corner of Lot 47 as shown on recorded Map Book 21, Page 602; thence with the Easterly line of Lot 47 crossing Water Moss Lane and with the Easterly line of Lot 46 and Lot 33 of said recorded Map Book 21, Page 602 South 11-24-42 East 453.17 feet to a Northeasterly corner of Lot 32 as shown on recorded Map Book 21, Page 530; thence with the rear lot lines of Lots 32, 31, 30, 29, 28, 27, 26, 14, 13, 12, of said recorded Map Book 21, Page 530 the following three (3) South 11-24-42 East 20.0 feet; 2) 1) courses and distances: South 44-31-13 West 1,189.41 feet; 3) North 87-02-27 West 153.03 feet to a point in the rear line of Lot 9 as shown on recorded Map Book 21, Page 681; thence with a portion of the rear lot line of Lot 9, 10, 11, 12, 13 South 12-11-17 East 572.17 feet to a point in the rear lot line of Lot 48 as shown on recorded Map Book 22, Page 868; thence with the rear lot lines of Lots 48, 47, 46, 42, 41, 37, and across "possible thoroughfare" the following two (2) courses and distances: 1) South 86-37-44 East 578.36 feet; 2) South 2-01-20 West 806.91 feet to a Northeasterly corner of lot as described in Deed Book 5403, Page 810; thence with the Easterly line of said deed South 2-03-43 West approximately 310.0 feet to a point being the Northeasterly corner of lot as described in Deed Book 6346, Page 343; thence with the Northerly line of said deed North 88-18-27 West 209.49 feet to a point; said point being the Northwesterly most corner of said property as described in said

- 41 -

September 27, 1993 OrdinanceBook 43, Page 2481

deed; thence in a Southwesterly direction with the Westerly line of said Deed Book 6346, Page 343 having a bearing and distance of South 01-52-10 West approximately 303 feet to a point; said point being on the Southerly right-of-way margin of University City Boulevard (NC Hwy. 49); thence with the Southerly right-of-way margin of University City Boulevard (NC Hwy. 49) in a Westerly direction approximately 5,398 feet to a point where the Southerly right-of-way margin of University City Boulevard (NC Hwy. 49) intersects with the Easterly right-of-way margin of Back Creek Church Road; thence in a Southerly direction with the Easterly right-of-way margin of Back Creek Church Road approximately 100 feet to a point in the centerline of the Southern Railroad; thence in a Westerly direction with the centerline of Southern Railroad approximately 3,810 feet to the point or place of beginning.

- 42 -

September 27, 1993 Ordinance Book 43, Page 249

APPROVED BY CITY COUNC"

Petition No. <u>93-46B</u> City of Charlotte Providence Road/Providence Road West Annexation Area

ORDINANCE NO. 3638-Z

MAP AMENDMENT NO.

ZONING REGULATIONS

BE IT ORDAINED BY THE CITY COUNCIL OF THE CITY OF CHARLOTTE:

<u>Section 1.</u> That Section 1.104 of the City of Charlotte Zoning Ordinance is hereby amended by change from R-3, Inst., R-15MF(CD), and B-1SCD to Same on the Official Zoning Map, City of Charlotte, N.C. the following described property:

SEE ATTACHED MAP

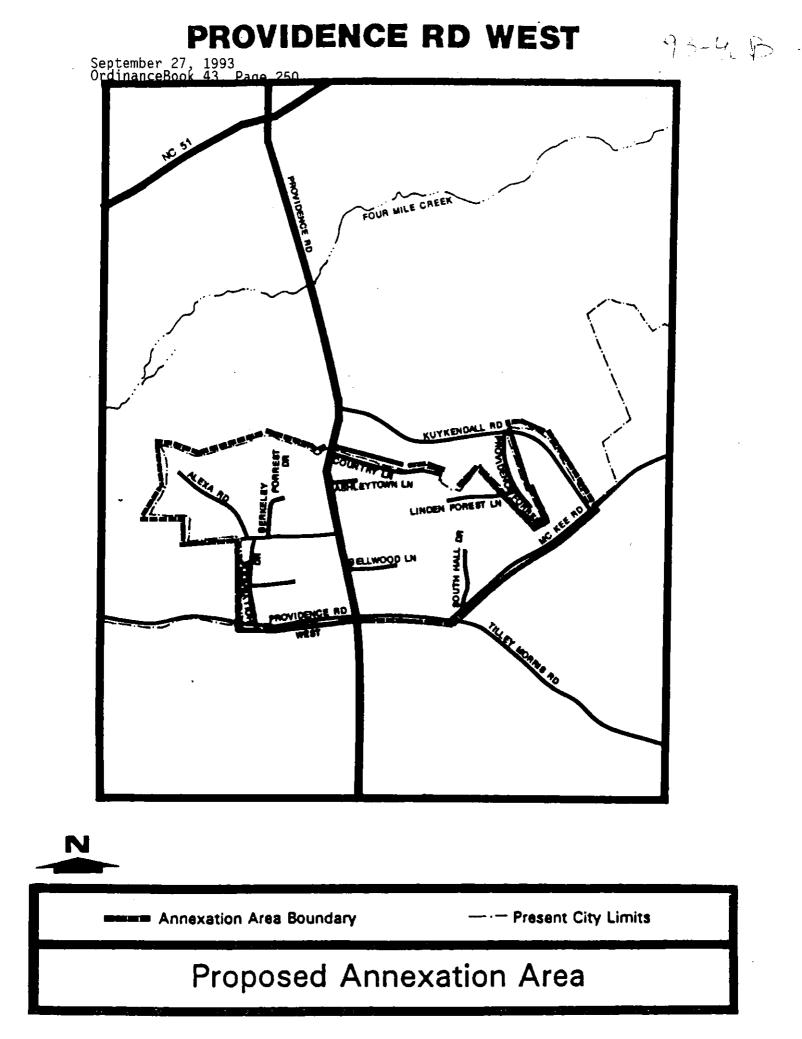
Section 2. That this ordinance shall become effective upon its adoption.

APPROVED AS TO FORM:

Willdeshill p-City Attorney

Read, approved and adopted by the City Council of the City of Charlotte, North Carolina, in regular session convened on the <u>27th</u> day of <u>September</u>, 19 <u>93</u>, the reference having been made in Minute Book <u>103 xxak pagexxxxxx</u> and is recorded in full in Ordinance Book 43, Page 249-251F.

Brende R. Freng



APPENDIX B LEGAL DESCRIPTION 93-4083

PROPOSED ANNEXATION AREA #4 FY93 PROVIDENCE ROAD/PROVIDENCE ROAD WEST

Beginning at a point where a line 40 feet West of and parallel with the centerline of Kuykendall Road (SR 3441), if extended intersects with a line 40 feet South of and parallel with the centerline of McKee Road (SR 3440); thence, in a Southwesterly direction following along a line 40 feet South of and parallel with the centerline of McKee Road (SR 3440) crossing Tilly Morris Road and continuing for a distance of 4,527 feet to a point; said point being the intersection of McKee Road (SR 3440) 40 feet South of and normal to the centerline of said road and Tilly Morris Road; thence in a westerly direction following along a line 40 feet South of and parallel with the centerline of McKee Road (SR 3440) approximately 2,133 feet to a point; said point being the intersection of Providence Road West (SR 3626), 40 feet South of and normal to the centerline of said road, and the centerline of Providence Road (NC Highway 16) 40 feet South of and normal to the centerline of Providence Road West (SR 3626) and McKee Road (SR 3440) 40 feet south of and normal to the centerline of said road; thence, in a Westerly direction following a line 40 feet South of and parallel with the centerline of Providence Road West (SR 3626) approximately 2,982 feet to a point; said point being located 40 feet South of and normal to the centerline of Providence Road West (SR 3626); thence, crossing Providence Road West (SR 3626) and continuing in a Northeast direction following along the Easterly lot line of Lot

- 34 -

September 27, 1993 Ordinance Book 43, Page 251A

3 as shown on said recorded Map Book 4, page 281 as having a bearing of North 3-00 East approximately 2,358 feet to a point; said point being the Northeast corner of Lot 3; thence, in a Southwesterly direction following along the Northerly lot line of Lot 3 as shown on said recorded Map Book 4, page 281 as having a bearing and distance of South 88-45 West 1,450 feet to a point, said point being the Northwest corner of Lot 3 as shown on recorded Map Book 4, page 281; thence, in a Northwesterly direction following along the Northerly lot line of Lot 23 as shown on recorded Map Book 6, page 893 as having a bearing of North 87-09 West approximately 80 feet to a point in the Northerly lot line of Lot 23 as shown on recorded Map Book 6, page 893; thence, in a Northerly direction following along the Easterly lot line of lot as described in said Deed Book 4341, page 918 as having a bearing and distance as follows: North 12-03-10 West 131.13 feet, North 2-40-23 East 530 feet to a point; said point being the Northeast corner of lot as described in said Deed Book 4341, page 918; thence, in a Westerly direction following along the Northerly lot line of lot as described in said Deed Book 4341, page 918 as having a bearing and distance as follows: South 72-26-50 West 55.90 feet, North 89-48-55 West 393.82 feet, North 33-49 West 62.89 feet, North 14-41-20 West 44.81 feet, South 89-17-40 West 29.47 feet, North 75-28-40 West 61.99 feet, North 67-23-35 West 81.04 feet, South 83-07-50 West 56.14 feet, South 56-01-20 West 66.30 feet, South 69-37-10 West 83.68 feet, South 74-26-00 West 55.0 feet, North 63-01-40 West 55.28 feet to a point; said point being a corner of lot as described in Deed Book 4341, page 918; thence, in a Norther

- 35 -

September 27, 1993 Ordinance Book 43, Page 251B

direction following along the rear lot lines of lots 55, 52, 51 and 50 Block A as shown on said recorded Map Book 19, page 421 as having a bearing and distance as follows: North 40-45-20 West 30.22 feet, North 15-50-00 East 70.0 feet, North 49-33-10 East 216.56 feet, North 27-16-10 East 166.70 feet, North 2-38-20 East 148.23 feet to a point; said point being the Northeast rear corner of Lot 50, Block A as shown on recorded Map Book 19, page 421; thence, in a northerly direction following along the rear lot line of Lots 44, 43, 42, 34, 33, 32, and 31, Block A as shown on recorded Map Book 19, page 422 as having a bearing and distance as follows: North 2-38-20 East 45.03 feet, North 52-30-00 East 292.13 feet, North 1-15-00 West 245.0 feet, North 7-10-00 West 255.0 feet, North 52-40-43 West 285.0 feet, North 37-19-17 West 510.0 feet to a point; said point being the Northern most corner of Lot 31, Block A as shown on recorded Map Book 19, page 422; thence, in an Easterly direction following along the Southerly line of a tract of land designated as Common Area-Open Space as shown on recorded Map Book 18, page 90 in thirteen (13) courses as follows: 1) North 83-06-50 East 48.86 feet, 2) South 19-54-10 East 63.07 feet, 3) South 75-10-00 East 245.0 feet, 4) South 68-30 East 378.0 feet, 5) South 77-45 East 102.0 feet, 6) South 63-30 East 190.0 feet, 7) North 63-00 East 69.0 feet, 8) South 62-00 East 65.0 feet, 9) North 49-00 East 85.0 feet, 10) South 68-15 East 88.0 feet, 11) North 56-00 East 65.0 feet, 12) South 66-00 East 186.0 feet, 13) North 54-30 East 192.0 feet to a point; said point being the Southeast corner of a tract of land designated as Common Area-Open Space as shown on recorded Map Book 18, page 90; thence continuing in an Easterly direction

- 36 -

following along the Southerly line of said tract of land designated as Common Area-Open Space as shown on recorded Map Book 18, page 93 in eight (8) courses as follows: 1) North 65-15-10 East 444.25 feet, 2) South 40-23-20 East 167.0 feet, 3) North 88-10 East 45.0 feet, 4) North 71-30 East 97.0 feet, 5) North 17-50 East 117.0 feet, 6) South 64-30-00 East 133.0 feet, 7) North 34-30-00 East 79.0 feet, 8) North 51-15-00 East 66.22 feet to a point; said point being the Southeast corner of a tract of land designated as Common Area-Open Space as shown on recorded Map Book 18, page 93; thence, continuing in an Easterly direction following along the Southerly line of said tract of land designated as Common Area-Open Space as shown on recorded Map Book 18, page 105 in seven (7) courses as follows: 1) North 51-15-00 East 178.78 feet, 2) South 71-25-51 East 68.0 feet, 3) South 56-30 East 63.62 feet, 4) North 76-30-00 East 143.52 feet, 5) South 84-00 East 89.0 feet, 6) South 21-30 East 67.0 feet, 7) South 64-30-00 East 122.0 feet to a point; said point being the Southeast corner of a tract of land designated as Common Area-Open Space as shown on recorded Map Book 18, page 105; thence continuing in an Easterly direction following along the Southerly lot lines of lot as described in said Deed Book 3135, page 483 in eight (8) courses as follows: 1) South 18-02-30 East 88.0 feet, 2) South 83-34 East 246.05 feet, 3) North 88-51-20 East 124.28 feet, 4) South 75-07-40 East 402.32 feet, 5) South 48-41-30 East 206.03 feet, 6) South 40-01-20 East 130.71 feet, 7) North 30-45 East 332.0 feet, crossing the Westerly right-of-way margin of Providence Road to a point, 8) South 71-30 East 146.79 feet to a point; said point being the Southeast corner of lot as described in Deed Book 3135,

- 37 -

September 27, 1993 Ordinance Book 43, Page 251D

page 483; thence, in an Easterly direction approximately 30 feet to a point in the centerline of Providence Road (NC 16) to a point in the Easterly right-of-way margin of Providence Road (NC 16) thence crossing Loma Linda Lane; thence in an Easterly direction following along a line 40 feet South of and parallel with the centerline of Country Lane approximately 2,680 feet to a point; said point being the Southeasterly corner of lot as described in Deed Book 2749, page 247, said point also being 40 feet South of and normal to the centerline of Country Lane; thence, in a Southwesterly direction following along the Easterly lot line of lot as described in said Deed Book 2749, page 243, as having a bearing and distance of South 5-23-30 West 159.76 feet to a point; said point being the Southeasterly corner of lot as described in Deed Book 2749, page 243; thence, in a Southeasterly direction following along the Southerly lot line of lot as described in Deed Book 4990, page 288 as having a bearing and distance of South 68-51-20 East 400.05 feet to a point, said point being the Southeasterly corner of lot as described in Deed Book 4990, page 288; thence, in an Easterly direction following along the Southeasterly lot line of lot as described in said Deed Book 4693, page 356 as having a bearing and distance as follows: South 68-43 East 50 feet to a point; thence, North 8-38 East 80.3 feet to a point; thence North 57-46 East 231.45 feet to a point; thence, North 44-40 East 289.1 feet to a point; said point being the Southeasterly corner of lot as described in Deed Book 4693, page 356; thence along the Westerly lot line of Lot 11, Block B as shown on said recorded Map Book 19, page 382 as having a bearing and distance of South 40-44-00 East

- 38 -

September 27, 1993 Ordinance Book 43, Page 251E

1,230.32 feet, crossing Linden Forest Lane and continuing in a Southeasterly direction following along the Westerly lot line of Lots 5 through 8, Block C to a point, said point being the southeasterly corner of Lot 8, Block C as shown on said recorded Map Book 19, page 382; thence, in a Southeasterly direction following along the Westerly lot line of Lots 9 through 16, Block C as shown on recorded Map Book 20, page 425 as having a bearing and distance as follows: South 40-44-00 East 249.28 feet to a point; thence, South 40-48-10 East 855.0 feet to a point; thence, in an Easterly direction following along the Southerly lot lines of Lot 20, Block A and Lot 16, Block C as shown on said recorded Map Book 20, page 425 as having a bearing and distance of North 66-22-36 East 330.38 feet to a point; thence in a Northwesterly direction following along the Easterly lot lines of Lots 20 through 15, Block A as shown on said recorded Map Book 20, page 425 as having a bearing and distance of North 12-00-10 West 1,021.32 feet to a point; thence in a Westerly direction following along a portion of the Northerly lot line of Lot 15, Block A as shown on said recorded Map Book 20, page 425 as having a bearing and distance of South 70-39-30 West 262.69 feet to a point; thence, in a Northwesterly direction following along the Easterly lot line of lot 14, Block A as shown on recorded Map Book 20, page 425, as having a bearing and distance of North 12-24-30 West 85.0 feet to a point; said point being the Northeasterly corner of Lot 14, Block A as shown on recorded Map Book 20, page 425; thence, in a Northwesterly direction following along a portion of the Easterly lot lines of Lots 13 through 7, Block A as shown on said recorded Map Book 19,

- 39 -

September 27, 1993 Ordinance Book 43, Page 251F

page 382, North 12-24-30 West 749.88 feet to a point; thence in a Southwesterly direction following along a portion of the Northerly lot line of Lot 6, Block A as shown on recorded Map Book 19, page 382, South 70-45-30 West 90.87 feet to a point; thence, running in a Northerly direction following along a portion of the Easterly lot line of Lot 6, Block A and along the Easterly lot lines of Lots 5, 4, 3 and 1, Block A as shown on recorded Map Book 19, page 382 as having a bearing and distance as follows: North 12-22-45 West 481.03 feet to a point; thence, North 7-48-00 East approximately 316.0 feet to a point; said point being located in the Easterly lot line of Lot 1, Block A , said point also being located 40 feet South of and normal to the centerline of Kuykendall Road (SR 3441); thence, in a Southeasterly direction crossing McKee Road (SR 3440) and following a line 40 feet West and/or South of and parallel with the centerline of Kuykendall Road (SR 3441) approximately 993.0 feet to the place and point of beginning.

September	27,	1993			
urdinance	Book	43,	Page	252	

2

APPROVED BY CITY COUNCIL DATE 9 7/2

Petition No. <u>93-46C</u> City of Charlotte Elm Lane West/Providence Road West Annexation Area

ORDINANCE NO. <u>3639-Z</u>

MAP AMENDMENT NO. _____

ZONING REGULATIONS

BE IT ORDAINED BY THE CITY COUNCIL OF THE CITY OF CHARLOTTE:

<u>Section 1.</u> That Section 1.104 of the City of Charlotte Zoning Ordinance is hereby amended by change from R-12MF(CD), R-15MF(CD), R-12PUD, R-3, R-15(CD), R-12(CD), R-20MF and B-1SCD to Same on the Official Zoning Map, City of Charlotte, N.C. the following described property:

SEE ATTACHED MAP

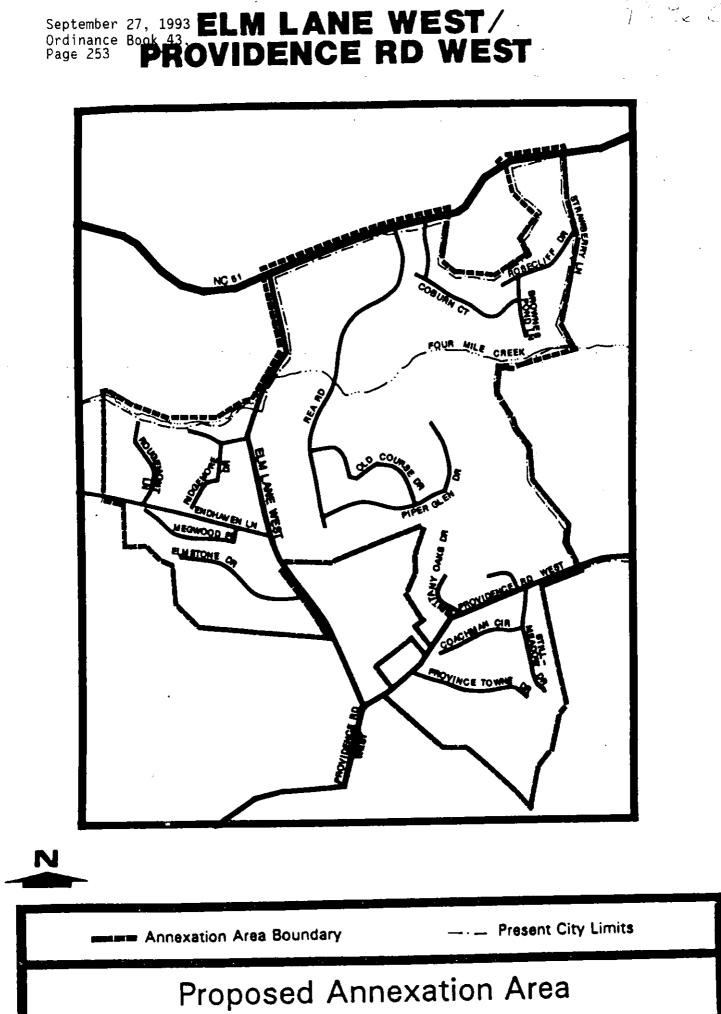
Section 2. That this ordinance shall become effective upon its adoption.

APPROVED AS TO FORM:

W. Ullahil p

Read, approved and adopted by the City Council of the City of Charlotte, North Carolina, in regular session convened on the <u>27th</u> day of <u>September</u>, 19 <u>93</u>, the reference having been made in Minute Book <u>103</u>, xat page xxxxxx And is recorded in full in Ordinance Book 43, Page(s) 252-254Q.

Brenda R. Grage City Clerk



ار بر با کار

PROPOSED ANNEXATION AREA #5 FY 93

ELM LANE/PROVIDENCE ROAD WEST

Beginning at a point in the present Charlotte City Limit line, said point being located 40 feet South of and normal to the centerline of Providence Road West, said point also being on the Northerly boundary of property as described in Deed Book 2840, Page 122, approximately 490 feet from the Northeast most corner of said property; thence from said point of beginning in a Southwesterly direction following along a line 40 feet South of and parallel with the centerline of Providence Road West approximately 1,172 feet to a point; said point being located in the Easterly boundary line of Lot 1, Block 1 as shown on recorded Map Book 20, Page 638; thence, in a Southwesterly direction following along the Easterly lot line of Lots 1 through 8 and a portion of Lot 9, Block 1 as shown on said recorded Map Book 20, page 638 having a bearing and distance of South 13-44-52 West approximately 797 feet to a point; said point being an angle point of Lot 9 as shown on said recorded Map Book 20, Page 638; thence, in a Southeasterly direction following along the Easterly lot line of a portion of Lot 9 and Lots 10 through 13, Block 1 having a bearing and distance of South 19-19-10 East 353.13 feet to a point; said point being the Northeast most corner of Lot 14 as shown on recorded Map Book 20, Page 755; thence, in a Southeasterly direction following along the Easterly lot line of Lots 14 through 25, Block 1 having a bearing and distance of South 19-19-10 East 1003.14 feet to a point; said point being the Northeast most corner of Lot 26 as shown on recorded Map

- 43 -

September 27, 1993 Ordinance Book 43, Page 254A

Book 21, Page 9; thence, in a Southeasterly direction following along the Easterly lot line of Lots 26, 31, 1, 5, 6, 7, 8, 9 and 10, Block 3 and crossing Wild Azalea Lane as shown on said recorded Map Book 21, Page 9 having a bearing and distance of South 19-19-10 East 1116.73 feet to a point; said point being the Southeast most corner of Lot 10, Block 3 as shown on said recorded map; thence, in a Southwesterly direction following along the Southerly lot lines of Lot 10 with the following bearings and distances: South 66-53-34 W 91.33 feet to a point; thence South 31-27-09 West 55.69 feet to a point; South 38-21-25 West 51.46 feet to a point; South 10-22-26 West 48.97 feet to a point; North 76-40 West 30.04 feet to a point; North 32-41-55 West 139.93 feet to a point; said point being the Southeast most corner of Lot 11, Block 3 as shown on said recorded map; thence, in a Southwesterly direction following along the Southerly lot line of Lot 11, Block 3 having a bearing and distance of South 85-57-03 West 189.23 feet to a point; said point being the Northeast most corner of property as described in Deed Book 6655, Page 709; thence, in a Southwesterly direction following along the Southerly property line of said deed having a bearing and distance of South 85-58-44 West approximately 827 feet to a point; said point being the Southeast most corner of Lot 67, Block 6 as shown on recorded Map Book 24, Page 541; thence, in a Southwesterly direction following along the Southerly lot line of Lots 67, 66, 64, 63 and 62, Block 6 having a bearing and distance of South 85-58-44 West 626.62 feet to a point; said point being the Southeast most corner of Lot 61, Block 6 as shown on recorded Map Book 24, Page 592; thence, in a Southwesterly direction following along the

- 44 -

September 27, 1993 Ordinance Book 43, Page 254B

Southerly lot lines of Lots 61 through 59 and a portion of Lot 58, Block 6 having a bearing and distance of South 85-58-44 West 356.53 feet to a point; said point being an angle point on the Southerly lot line of Lot 58, Block 6 as shown on said recorded Map Book 24 Page 592; thence, in a Southwesterly direction following along the Southerly lot line of a portion of Lot 58 and Lots 57, 56 and a portion of Lot 55, Block 6 having a bearing and distance of South 88-15-23 West 239.03 feet to a point; said point being an angle point on the Southerly lot line of Lot 55, Block 6 as shown on said recorded map; thence, in a Northwesterly direction following along the Southerly lot line of a portion of Lot 55 and Lots 54 through 52, Block 6 having a bearing and distance of North 72-28-50 West 385.77 feet to a point; said point being the Southeast most corner of Lot 16, Block 6 as shown on recorded Map Book 21 Page 385; thence, in a Northwesterly direction following along the Southerly lot line of Lot 16 and a portion of Lot 15, Block 6 having a bearing and distance of North 72-26-39 West 210.0 feet to a point; said point being an angle point on the Southerly lot line of Lot 15 on said recorded map; thence, in a Northwesterly direction following along the Southerly lot line of a portion of Lot 15 and Lots 14, 13 and 1, Block 6 North 72-21-49 West 534.81 feet to a point in the Easterly right-of-way of Green Cane Drive; thence, crossing Green Cane Drive North 72-21-49 West 60.0 feet to a point in the Westerly right-of-way; said point being the Southeast most corner of Lot 25, Block 5 as shown on said recorded map; thence continuing along the Southerly lot lines of Lot 25 and a portion of Lot 24, Block 5 as shown on Map Book 21, Page 385 North 72-21-49

- 45 -

September 27, 1993 Ordinance Book 43, Page 254C

West 220.01 feet to a point; said point being an angle point on the Southerly lot line of Lot 24, Block 5 on said recorded map; thence, in a Northwesterly direction following along the Southerly lot line of a portion of Lot 24 and Lots 23 through 17, Block 5 having a bearing and distance of North 72-56-04 West 926.65 feet to a point in the Southerly right-of-way of Providence Road West; thence crossing Providence Road West to a point in the Northerly right-ofway; said point being the Westerly most corner of property as described in Deed Book 5294, Page 211 and also the Southerly most corner of property as described in Deed Book 4665, Page 252; thence, in a Northeasterly direction following the right-of-way of Providence Road West 475.53 feet to a point; said point being the Southeast most corner of Lot 1 as shown on recorded Map Book 24, Page 479; thence, in a Northwesterly direction following along the Southerly lot line of Lots 1 through 5 having a bearing and distance of North 64-10-32 West 435.44 feet to a point; said point being the Southeast most corner of property dedicated to proposed Rea Road Extension as shown on said recorded Map Book 24, Page 479; thence, in a Northwesterly direction with said property having a bearing and distance of North 64-10-32 West 110.69 feet to a point in the Westerly right-of-way of proposed Rea Road Extension; said point being the Southeast most corner of property dedicated to the Home Owners Association as shown on recorded Map Book 24, Page 479; thence, in a Northwesterly direction following along the Southerly property line of said property having a bearing and distance of North 64-10-32 West 78.56 feet to a point; said point being the Southwest most corner of said lot; thence, in a northeasterly

- 46 -

September 27, 1993 Ordinance Book 43, Page 254D

direction with a bearing and distance of North 38-15-40 East 115.72 feet to a point; said point being the Northwest most corner of property dedicated to proposed Rea Road Extension as shown on said recorded map; thence, in a Northeasterly direction having a bearing and distance of North 38-15-40 East 163.05 feet crossing proposed Rea Road Extension to a point; said point being on the Easterly right-of-way of proposed Rea Road Extension; thence, in a Northerly direction following along the Easterly right-of-way of proposed Rea Road Extension approximately 547.4 feet to a point; said point being at the Southeast most intersection of the right-of-ways of proposed Providence Road Extension and proposed Rea Road Extension; thence, in an Easterly direction following along the Southerly right-of-way of Providence Road Extension having a bearing and distance of North 75-05-00 East 366.12 feet to a point; said point being the Northeast most corner of property as described in Deed Book 4727, Page 867; thence, in a Southerly direction following along the Easterly boundary of said property having a bearing and distance of South 55-58-00 East 110.17 feet to a point; said point being the Northeast most corner of Lot 26 as shown on recorded Map Book 24, Page 480, thence, in a Southeasterly direction following along the Easterly lot line of Lot 26 having a bearing and distance of South 55-59-02 East 214.90 feet to a point; said point being an angle point on the Westerly lot line of Lot 27 on said map; thence continuing on the Westerly lot line of Lot 27 having a bearing and distance of North 33-59-21 East 50.01 feet to a point; said point being the northern most point of Lot 27 as shown on said recorded Map Book 24, page 480; thence, in a Southeasterly direction

- 47 -

September 27, 1993 Ordinance Book 43, Page 254E

following along the Northerly lot line of Lots 27 through 31 having a bearing and distance of South 55-57-12 East 490.33 feet to a point on the Westerly right-of-way of Providence Road West; thence, in a Northeasterly direction along the right-of-way of Providence Road West North 34-20-00 East 200.15 feet to a point; said point being the Southwest most corner of property as described in Deed Book 3988, Page 546; thence, in a Westerly direction with the Southerly boundary of said property having a bearing and distance of North 55-59-30 West approximately 491 feet to a point; said point being the Northwest most corner of said property; thence, in a Northerly direction with the westerly boundary of said property having a bearing and distance of North 33-53-30 East 125.0 feet to a point; said point being the Southwest most corner of property as described in Deed Book 4750, Page 99 and also a Northeasterly corner of property as described in Deed Book 5662, Page 589; thence, in a Northwesterly direction following along the Easterly boundary of property as described in Deed Book 5662, Page 589 having a bearing and distance of North 54-05-51 West 463.22 feet to a point; said point being the Westerly most corner of property as described in Deed Book 4750, Page 99 and also a corner in the Easterly line of property as described in Deed Book 5662, Page 589; thence, in a Northerly direction following along the Easterly boundary as described in Deed Book 5662, Page 589 with the following bearings and distances: North 38-31-30 East 342.06 feet to a point; thence North 53-47-22 East 315.16 feet to a point; said point being the Southwest most corner of Lot 52 as shown on recorded Map Book 22, Page 92; thence, in a Northwesterly direction

- 48 -

following along the Southerly lot line of Lots 52, 42 and 41 as shown on said recorded Map Book 22, Page 92 having a bearing and distance of North 59-32-57 West 323.51 feet to a point; said point being an angle point on the Southerly lot line of Lot 41 as shown on said recorded map; thence, in a Northwesterly direction following along the Westerly Lot line of a portion of Lot 41 and a portion of Lot 40 having two bearings and distances as follows: North 20-36-22 West 111.24 feet to a point; North 01-34-48 West 173.09 feet to a point; said point being the Southwesterly most corner of Lot 40 as shown on said recorded map; thence, in a Northerly direction following along the Westerly lot line of a portion of Lot 40 and Lots 39 through 35 with the following bearings and distances: North 32-50-22 East 269.06 feet to a point; thence, North 22-09-22 East 193.81 feet to a point; thence, North 03-48-22 East 155.92 feet to a point; thence, North 02-49-09 West 48.23 feet to a point; said point being the Northwest most corner of Lot 35 as shown on said recorded Map Book 22, Page 92, said point also being on the Southerly right-of-way of the proposed Outer Loop as shown on said map; thence, in a Westerly direction following along the Southerly right-of-way of proposed Outer Loop crossing a proposed public right-of-way of Rea Road Extension approximately 3,350 feet to a point; said point being on the Easterly right-of-way of Elm Lane West; thence, in a Southerly direction following along the Easterly right-of-way of Elm Lane West having an approximate distance of 1,306 feet to a point; said point being located at the intersection of the said right-of-way with the Southerly boundary line as described in Deed Book 3799,

- 49 -

September 27, 1993 Ordinance Book 43, Page 254G

Page 764 if extended; thence crossing said road in a Southwesterly direction along the Southerly boundary line as described in Deed Book 3799, Page 764 if extended to a point; said point being on the Southerly boundary of said property in the Westerly right-of-way of Elm Lane West; said point being the Northeast most corner of said property; thence continuing in a Southwesterly direction following along the Southerly boundary having a bearing and distance of South 37-23-30 West approximately 626 feet to a point; said point being the Northeast most corner of Lot 33, Block 2 as shown on recorded Map Book 23, Page 612; thence, in a Southwesterly direction following along the Easterly lot lines of Lots 33, 32, 21, 20, 18 and 17, Block 2 having a bearing and distance of South 37-15-37 West 1,033.19 feet to a point; said point being the Southerly most corner of Lot 17, Block 2 as shown on said recorded map; thence, in a Northwesterly direction following along the Southerly lot line of Lots 17, 16, and 13 through 10, Block 2 having a bearing and distance of North 35-34-13 West 688.30 feet to a point; said point being the Southeast most corner of Lot 9, Block 2 as shown on recorded Map Book 23, Page 578; thence, in a Northerly direction following along the Southerly lot line of Lots 9 and a portion of Lot 8, Block 2 having a bearing and distance of North 35-34-13 West 152.82 feet to a point; said point being an angle point on the Southerly lot line of Lot 8, Block 2 as shown on said recorded map; thence, in a Westerly direction following along the Southerly lot line of a portion of Lot 8, Block 2 having a bearing and distance of South 84-42-53 West 68.18 feet to a point; said point being the Southeast most corner of Thornhill Amenity Area as shown on

- 50 -

September 27, 1993 Ordinance Book 43, Page 254H

recorded Map Book 24, Page 536; thence, in a Westerly direction following along the Southerly lot line of said Thornhill Amenity Area having a bearing and distance of South 84-42-53 West 213.58 feet to a point; said point being the Southeast most corner of Lot 13, Block 3 as shown on said recorded map; thence, in a Westerly direction following along the Southerly lot lines of Lots 13 through 18, Block 3 having a bearing and distance of South 84-42-53 West 634.96 feet to a point; said point being the Southwest most corner of Lot 18, Block 3 as shown on said recorded map; thence continuing with the Westerly lot line of Lot 18, Block 3 in a Northerly direction as shown on said recorded Map Book 24, Page 536 having a bearing and distance of North 05-17-07 West 194.39 feet to a point on the Southwesterly right-of-way of Thornhill Club Drive; said point being the Northwest most corner of Lot 18, Block 3 as shown on said recorded map; thence, in a Northwesterly direction following along the Southwesterly right-of-way of Thornhill Club Drive having an approximate distance of 542 feet to a point; said point being on the Southerly right-of-way of Elmstone Drive; thence, in a Northwesterly direction following along the Southerly right-of-way of Elmstone Drive with an approximate distance of 195 feet to a point; said point being the Northeast most corner of Lot 1, Block 4 as shown on recorded Map Book 23, page 878; thence, in a Southerly direction following along the Easterly lot line of Lot 1, Block 4 as shown on said recorded map having a bearing and distance of South 25-56-01 West 146.69 feet to a point; said point being the Southeast most corner of Lot 1, Block 4 as shown on said recorded Map Book 23, Page 878; thence, in a Westerly direction

- 51 -

September 27, 1993 Ordinance Book 43, Page 254I

following the rear lot lines of Lots 1 through 12, Block 4, with the following bearings and distances: North 68-29-05 West 158.43 feet; North 69-58-38 West 149.09 feet; North 73-55-08 West 77.73 feet; North 77-37-45 West 156.56 feet; North 87-46-33 West 154.42 feet; South 85-52-50 West 235.28 feet to a point; said point being the Southwest most corner of Lot 12, Block 4, as shown on said recorded Map Book 23, Page 878; thence, in a Northerly direction with the Westerly lot line of Lot 12, Block 4, as shown on said recorded map having a bearing and distance of North 12-02-43 West 134.06 feet to a point on the Southerly right-of-way of Elmstone Drive; said point being the Northwest most corner of Lot 12, Block 4, as shown on said recorded map; thence, in a Westerly direction with the right-of-way of Elmstone Drive having an approximate distance of 14 feet to a point as shown as the terminus of said road on said recorded map; thence, in a Northerly direction with the Westerly end of said road having a bearing and distance of North 12-39-08 West 60 feet to a point on the Northerly right-ofway of Elmstone Drive; said point being the Southwest most corner of Lot 58, Block 5, as shown on said recorded Map Book 23, Page 878; thence, in a Northerly direction following along the Westerly lot line of Lot 58, Block 5, as shown on said recorded map having a bearing and distance of North 16-28-37 West 94.59 feet to a point; said point being the Southwest most corner of Lot 57, Block 5, as shown on recorded Map Book 24, Page 535; thence, in a Northwesterly direction following along a portion of the Westerly lot line of Lot 57, Block 5, as shown on recorded Map Book 24, Page 535 having a bearing and distance of North 16-28-37 West 45.82 feet

- 52 -

September 27, 1993 Ordinance Book 43, Page 254J

to a point; said point being the Southeast most corner of Lot 55, Block 5, as shown on said recorded map; thence, in a Northerly direction following along the rear lot lines of Lots 55 through 44, Block 5, as shown on said recorded Map Book 24, Page 535 with the following bearings and distances: North 65-32-10 West 312.51 feet, North 41-32-20 West 313.52 feet, North 11-11-50 West 161.08 feet, North 06-15-59 East 146.35 feet, North 25-16-04 East 14.16 feet, North 21-33-34 East 106.88 feet, North 26-37-23 East 280.32 feet to a point; said point being the Northern most corner of Lot 44, Block 5, as shown on said recorded map; thence, in a Southeasterly direction following along the Northerly lot lines of a portion of Lot 44 and Lots 43, 32, 31 and 30, Block 5, with the following bearings and distances: South 64-04-26 East 95.06 feet, South 41-53-19 East 100.03 feet, South 62-01-57 East 215.81 feet, South 70-21-10 East 113.25 feet, South 77-07-55 East 332.65 feet, South 70-16-20 East 40.0 feet to a point; said point being the Northern most corner of Lot 14, Block 5, as shown on recorded Map Book 23, Page 878; thence, in an Easterly direction following along the Northerly lot lines of a portion of Lot 14 and Lots 13, 12 and a portion of Lot 11, Block 5, as shown on said recorded Map Book 23, Page 878 with the following bearings and distances: South 70-16-20 East 82.23 feet, South 80-47-37 East 165.53 feet, South 45-34-42 East 71.43 feet, South 54-23-45 East 158.44 feet, South 69-11-22 East 179.90 feet to a point; said point being the Eastern most corner of Lot 11, Block 5, and on the Westerly boundary of property as shown to be dedicated to Mecklenburg County as Greenway on recorded Map Book 23, Page 881; thence, in an Easterly direction following along

٤

- 53 -

the Westerly boundary of said Greenway as shown on said map having two bearings and distances as follows: North 17-54-11 East 31.66 feet to a point, North 50-41-32 East 419.59 feet to a point; said point being on the Southerly right-of-way of proposed Outer Loop; thence, in a Westerly direction following along the Southerly right-of-way of proposed Outer Loop having an approximate distance of 2,120 feet to a point; said point being the Southwest right-ofway of proposed Outer Loop; thence, in a Northerly direction following along the Westerly terminus of proposed Outer Loop having a distance of 348.04 feet to a point on the Northerly right-of-way of proposed Outer Loop; said point being the Southwest most corner of Lot 38, Block 1, as shown on recorded Map Book 24, Page 176; thence, in a Northerly direction following along the Westerly lot line of Lot 38 and a portion of Lot 39, Block 1, having a bearing and distance of North 19-17-21 East 373.60 feet to a point; said point being the Southeast most corner of property as described in Deed Book 6066, Page 316; thence, in a westerly direction following along the Southerly boundary of said property described in Deed Book 6066, Page 316 having a bearing and distance of North 82-21-02 West 250.05 feet to a point; said point being the Southwest most corner of said property; thence, in a Northerly direction following along the Westerly boundary of said property having a bearing and distance of North 04-27-12 West 452.68 feet to a point; said point being on the Southerly right-of-way of Endhaven Lane (S.R. 3647); thence, in a Westerly direction following along the Southerly right-of-way of Endhaven Lane having a distance of 1,197.12 feet to a point; thence crossing Endhaven lane in a Northwesterly direction

- 54 -

September 27, 1993 Ordinance Book 43, Page 254L

to a point in the Northerly right-of-way of Endhaven lane; said point being on the Westerly boundary of property as described in Deed Book 6539, Page 368; thence, in a Northerly direction following along the westerly boundary of said property with the following bearings and distances: North 30-59-23 West 1,170 feet to a point; thence North 09-09-30 West 917 feet to a point; thence North 18-52-00 East 397.0 feet to a point; said point being the intersection of the centerline of Four Mile Creek with the centerline of McAlpine Creek; thence, in a Northerly direction following the centerline of Four Mile Creek approximately 5,757.0 feet to a point; said point being in the centerline of Four Mile Creek; thence, with a Northerly line of Map Book 21, Page 167, South 63-23-30 East approximately 303.0 feet to a point; said point being a Northerly corner of the property as shown on said map; thence, crossing Elm Lane West (SR 3649) in a Easterly direction approximately 40 feet to a point on the Easterly right-of-way margin of Elm Lane West; said point being a corner of a Southerly line as described in Deed Book 4843, page 255; thence, in a Northerly direction with the Easterly right-of-way margin of Elm Lane West crossing Four Mile Creek approximately 3,973 feet to a point; said point being the point of intersection of the Easterly right-of-way margin of Elm Lane West with the Southerly right-ofway margin of Pineville-Matthews Road (NC 51); thence, in an Easterly direction following along the existing Southerly right-ofway margin of Pineville-Matthews Road (NC 51), said right-of-way being approximately 60 feet normal to and parallel with the centerline of Pineville-Matthews Road (NC 51) for a distance of

- 55 -

September 27, 1993 Ordinance Book 43, Page 254M

approximately 4,157 feet to a point; said point being the Northwesterly most corner of property as described in Deed Book 6294, Page 409; thence, in a Southerly direction following along the Westerly boundary of said property described in Deed Book 6294, Page 409 with the following bearings and distances: South 01-07-05 East 193.54 feet, South 00-30-16 East 263.60 feet, South 14-00-09 West 1,056.0 feet, South 51-27-05 East 401.64 feet to a point; said point being the Southwesterly most corner of said property as described in said deed; thence, in an Easterly direction following the Southerly boundary of said deed with the following bearings and distances: North 89-24-17 East 933.46 feet, North 66-45-02 East 148.0 feet to a point; said point being the Southern most corner of property as described in Deed Book 5922, page 120, thence, in an Easterly direction with the Southerly boundary having a bearing and distance of North 66-45-02 East 875.25 feet to a point; said point being the Southeasterly most corner of said property as described in said deed; thence, in a Northerly direction following along the Easterly boundary of said deed having a bearing and distance of North 00-06-52 East approximately 406 feet to a point; said point being the Southern most corner of property as described in Deed Book 6703, Page 98; thence, in a Northeasterly direction following along the Easterly boundary of said property having two bearings and distances as follows: North 34-33-25 East 546.78 feet, North 28-22-49 East 164.83 feet to a point; said point being the Eastern most corner of said property as described in Deed Book 6703, Page 98; thence continuing with said property in a Northwesterly direction having a bearing and distance of North 52-24-57 West

- 56 -

487.98 feet to a point; said point being the Southern most corner of property as described in Deed Book 6703, Page 96; thence, in a Northwesterly direction with said property as described in said deed having a bearing and distance of North 52-25-47 West 508.90 feet to a point; said point being the Southwestern most corner of said property; thence, in a Northern direction with said property as described in said Deed Book 6703, Page 96 having a bearing and distance of North 00-06-04 East 840 feet to a point; said point being on the Southerly right-of-way margin of Pineville-Matthews Road (NC 51); thence, in an Easterly direction following along the existing Southerly right-of-way margin of Pineville-Matthews Road (NC 51), said right-of-way being approximately 60 feet normal to and parallel with the centerline of Pineville-Matthews Road (NC 51) for a distance of approximately 1,219 feet to a point; said point being located 60 feet South of and normal to the centerline of Pineville-Matthews Road (NC 51), said point also being located 40 feet West of and normal to the centerline of Strawberry Lane; thence, in a Southerly direction following along a line 40 feet West of and parallel with the centerline of Strawberry Lane, approximately 1,850 feet to a point; said point being located 40 feet West of and normal to the centerline of Strawberry Lane; thence, in an Easterly direction 10.0 feet to a point; said point being in the Westerly right-of-way margin of Strawberry Lane; thence, in a Southerly direction following along the Westerly boundary line of lot as described in Deed Book 2906, Page 561 and the Westerly boundary line of lot as described in Deed Book 4098, Page 64 with the following bearings and distances: South 20-55-10

- 57 -

East 180 feet, South 5-40-50 West 145.16 feet to a point; said point being the Southwest corner of lot as described in said Deed Book 2906, Page 561; thence, following the Westerly boundary line as shown on recorded Map Book 15, Page 221 as having a bearing and distance of South 7-59 West 1,046.65 feet to a point; said point being the Southwest corner of a tract of land as shown on said recorded Map Book 15, Page 221; thence continuing in a Southerly direction following along the rear lot lines of Lots 13, 14, 16, 17, 18, 19, 20, 21, Block 3 and the rear lot line of Lot 50, Block 1, as shown on recorded Map Book 19, Page 333 as having a bearing and distance of South 16-40-18 West 1,045.22 feet, crossing Drake Terrace to a point; said point being the Southwest rear corner of Lot 50, Block 1, as shown on said recorded Map Book 19, Page 333; thence, in a Southerly direction following along the rear lot lines of Lots 49, 48, 47, 46, 45, and 44, Block 1, with the following bearings and distances: South 16-40-18 West 328.0 feet; South 20-04-40 East 352.38 feet to a point; said point being the Southern most corner of Lot 44 as shown on recorded Map Book 19, Page 334; thence following along the Westerly boundary line of a tract of land designated as Common Area as shown on recorded Map Book 19, Page 105 as having a bearing and distance of South 20-04-40 East 225.92 feet to a point; said point being the Southwest corner of said tract of land designated as Common Area as shown on said recorded Map Book 19, Page 105, said point also being the centerline of Four Mile Creek; thence, in a Westerly direction following along the centerline of Four Mile Creek approximately 1,850 feet to a point; said point being in the centerline of Four

2

- 58 -

Mile Creek; thence with the Westerly boundary line of lot as described in Deed Book 3762, Page 34 with the following nine (9) courses: 1) South 1-45 East 375.0 feet; 2) South 67-30 West 85.0 feet; 3) South 8-00 West 190.0 feet; 4) South 38-30 East 135.0 feet; 5) South 20-04-40 East 65.0 feet; 6) South 43-30 East 130.0 feet; 7) South 81-00 East 85.0 feet; 8) South 34-30 East 135.0 feet; 9) South 14-14-30 East 213.0 feet to a point; said point being in the Westerly boundary of said lot; thence continuing in a Southeasterly direction following along the rear lot lines of Lots 33, 34 and 35 as shown on recorded Map Book 20, Page 8 with the following bearings and distances: South 14-40-25 East 288.30 feet, South 36-15-16 East 213.0 feet to a point; said point being the Southern most corner of Lot 35 as shown on said recorded Map Book 20, Page 8; thence, in a Southeasterly direction following along a portion of the rear lot line of Lot 40 and the rear lot lines of Lots 41, 42, 43, 44 and 45 as shown on recorded Map Book 19, Page 529 with the following bearings and distances: South 36-15-16 East 102.81 feet, South 42-26-15 East 561.74 feet, South 50-54-30 East 32.0 feet to a point; said point being the Southern most corner of Lot 45 as shown on said recorded Map Book 19, page 529; thence, in a Southerly direction along the Westerly boundary line of lot (common open space) as shown on recorded Map Book 21, Page 43 as having a bearing and distance of South 4-44-34 West 221.45 feet to a point; said point being the Northwest corner of Lot 47 as shown on recorded Map Book 20, Page 443; thence continuing in a Southerly direction following along the Westerly lot line of Lot 47, crossing Fairway Ridge Road and following along the Westerly lot lines of

- 59 -

September 27, 1993 Ordinance Book 43, Page 254Q

Lots 48 through 63 as shown on said recorded Map Book 20, Page 443 with the following bearings and distances: South 4-44-34 West 294.0 feet to a point; thence, South 4-32-05 East 354.03 feet to a point; South 29-14 East 1,026.5 feet to a point; said point being the Northwesterly corner of Lot 65 as shown on recorded Map Book 20, Page 442; thence continuing in a Southerly direction following along the Westerly lot lines of Lots 65 through 83 as shown on said recorded Map Book 20, Page 442 with the following bearings and distances: South 29-14 East 545.0 feet to a point; thence, South 0-48-57 West 280.89 feet to a point; thence, South 16-47-18 East 656.54 feet to a point; said point being located 40 feet North of and normal to the centerline of Providence Road West; thence, in a Southerly direction crossing Providence Road West approximately 70 feet to the point of beginning.

ł

- 60 -

September 27, 1993 Ordinance Book 43, Page 255

APPROVED BY CITY COUNCIL 1 - -> DATF

> Petition No. 93-46D City of Charlotte York Road/Beam Road Annexation Area

ORDINANCE NO. 3640-Z

MAP AMENDMENT NO. _

ZONING REGULATIONS

BE IT ORDAINED BY THE CITY COUNCIL OF THE CITY OF CHARLOTTE:

Section 1. That Section 1.104 of the City of Charlotte Zoning Ordinance is hereby amended by change from B-2(CD), B-1SCD, I-1, I-2, R-3, R-12MF, R-17MF, R-12MF(CD) and B-1 to Same on the Official Zoning Map, City of Charlotte, N.C. the following described property:

SEE ATTACHED MAP

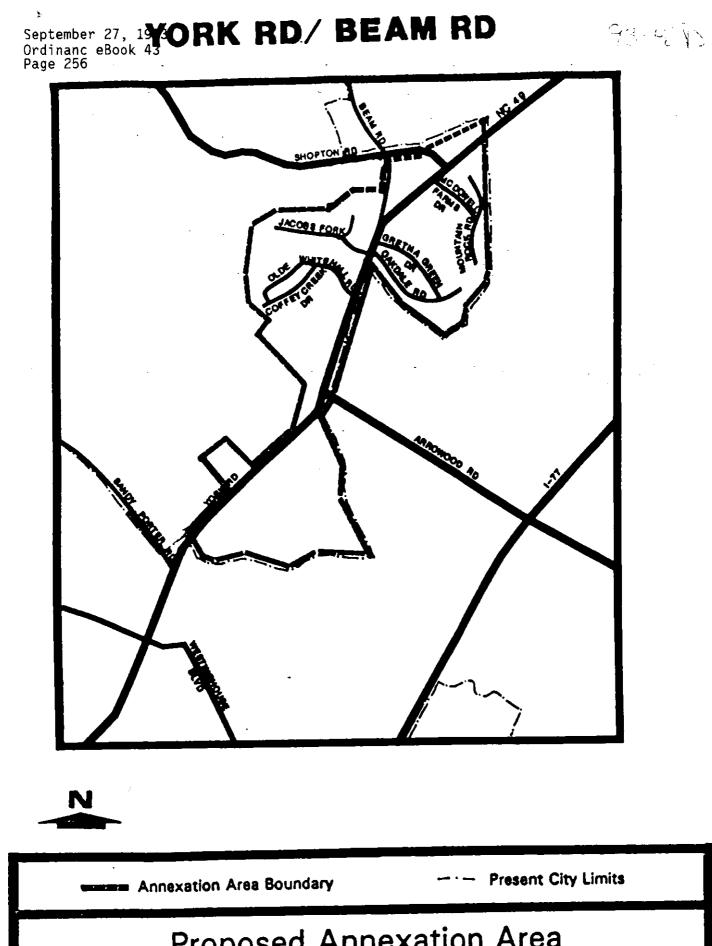
Section 2. That this ordinance shall become effective upon its adoption.

APPROVED AS TO FORM:

W. Underfill f. City Attorney

Read, approved and adopted by the City Council of the City of Charlotte, North Carolina, in regular session convened on the 27th day of September , 1993, the reference having been made in Minute Book 103, at page 2557257XX and is recorded in full in Ordinance Book 43, Page(s) 255-257G.

Bunda R. Freqe



Proposed Annexation Area

APPENDIX B LEGAL DESCRIPTION

amended 1-25-93

93-468

PROPOSED ANNEXATION AREA #6 FY94

YORK ROAD/BEAM ROAD

Beginning at a point in the centerline of Shopton Road; said point being the Northeast most corner of property as described in Deed Book 5608, page 198; thence, in a Northeasterly direction following the centerline of Shopton Road, North 89-44-32 East 1,122.73 feet to a nail in the centerline of Shopton Road and Beam Road; thence in a Northeasterly direction continuing along said Shopton Road North 89-44-30 East 749.61 feet to a nail in the centerline of Shopton Road, thence running in an Easterly direction with the property line of Grady L. Ross, now or formerly, North 76-58-56 East 202.52 feet to a tack; thence North 74-55-35 East 706.87 feet to a tack; thence North 72-59-10 East 100.04 feet to a tack; thence North 70-01-43 East 100.02 feet to a tack; thence North 66-57-06 East 99.95 feet to a tack; thence North 64-55-46 East 100.00 feet to a tack; thence North 64-53-47 East 204.95 feet to a spike; thence North 76-09-09 East 99.98 feet to an iron; thence South 88-14-20 East 59.82 feet to an iron; thence North 67-49-40 East 103.40 feet to an iron; thence South 60-12-23 East 305.22 feet to a point; said point being the centerline of Big Sugar Creek approximately 300 feet from the centerline of York Road, thence in a Southerly direction with the centerline of Big Sugar Creek approximately 5,200 feet, crossing York Road, to a point; said point being where

- 33 -

the Easterly boundary line intersects with the centerline of Big Sugar Creek, as described in Deed Book 3658, page 287; thence in a Northwesterly direction following along the Easterly boundary line said lot and having a bearing of North 38-53-58 West of approximately 200 feet to a point; said point being the most northeasterly corner of the property as described in said Deed Book; thence continuing in a Northwesterly direction following along the Northerly boundary line as described in Deed Book 3658, page 287 in four (4) courses as having a bearing and distance as follows: 1) South 66-47-32 West 492.21 feet to a point, 2) North 50-32-50 West 794.88 feet to a point, 3) North 43-33-02 West 820.64 feet to a point, 4) North 39-32-31 West 643.54 feet to a point; said point being the Northeasterly corner of lot as described in Deed Book 3339, page 315; thence continuing in a Northwesterly direction following along the Northerly boundary line of said lot crossing the Easterly right-of-way margin of York Road as having a bearing of North 37-37-40 West and a distance of 415.46 feet to a point; said point being the Northwesterly corner of lot as described in Deed Book 3339, page 315, said point also being in the centerline of York Road, thence crossing the Westerly right-of-way margin of York Road approximately 98 feet to a point, said point being located where a line 85 feet West of and parallel with the centerline of York Road intersects with the Northerly boundary line of lot as described in Deed Book 3339, page 315 (if extended); thence in a Southerly or Southwesterly direction following along a line 85 feet West of and parallel with the centerline of York Road approximately 3,685 feet to a point; said point being located where

2

- 34 -

September 27, 1993 Ordinance Book 43, Page 2578

ł

the extension of a line 40 feet South of and parallel with the centerline of Arrowood Road intersects with a line 85 feet West of and parallel with the centerline of York Road; thence in a Southwesterly direction along a line 85 feet West of and parallel with the centerline of York Road approximately 500 feet to a point; said point being 85 feet West of and normal to the centerline of York Road; thence in a Southerly direction crossing York Road to a point in the centerline of Coffey Creek to a point; thence meandering with the centerline of Coffey Creek in a Southerly direction approximately 4,800 feet to a point; said point being located at the confluence of the centerline of Coffey Creek and a branch of Coffey Creek; thence in a Westerly direction meandering with the centerline of a branch of Coffey Creek approximately 3,800 feet to a point; said point being in or near the centerline of a branch of Coffey Creek; thence leaving Coffey Creek in a Southwesterly direction along the Southerly line of Tract 2 and Tract 1 as described in said Deed Book 4796, page 579 as having a bearing and distance as follows; South 35-43-41 West 317.86 feet to a point; thence South 67-13-55 West 304.10 feet to a point; thence in a Northerly direction along the Westerly line of Tract 2 and Tract 1 as described in said Deed Book 4796, page 579 as having a bearing and distance as follows: North 65-41-35 West 506.56 feet to a point; thence North 65-40-58 West 318.05 feet to a point; thence North 40-00 East 186.33 feet to a point; thence North 50-00 East approximately 225. feet to a point; said point being in the Westerly line of Tract 1 as described in said Deed Book 4796, page 579; thence in a Northeasterly direction along a line 60 feet south

- 35 -

of and parallel with the centerline of York Road approximately 170 feet to a point, crossing York Road to a point, said point being 60 feet North of and normal to the centerline of York Road, thence with a line 60 feet North of and parallel with the centerline of York Road approximately 1,404 feet to a point; said point being the Southerly most corner of lot as described in Deed Book 4773 page 66; Thence in a Northwesterly direction with the Southerly line of said property a bearing and distance of North 44-09-41 West 410.36 feet to a point; said point being the Westerly most corner of said property as described in Deed Book 4773 page 66 and the Southerly most corner of property as described in Deed Book 6220 page 985; thence in a Northwesterly direction following the Southerly line of property as described in said Deed Book 6220 page 985 a bearing and distance of North 44-09-41 West 498.11 to a point; said point being the Westerly most corner of property as described in Deed Book 6220, page 985, thence in a Northeasterly direction with the Westerly property line North 66-00-04 East 313.8 feet to a point; said point being the Westerly most corner of property as described in Deed Book 6336, page 910, thence, in an Easterly direction with the Northwesterly line of property as described in said Deed Book, North 65-57-25 East 846.36 feet to a point; said point being the Northerly most corner of property as described in said Deed Book 6336, page 910; thence, in a Southerly direction following along the Northeasterly line of property as described in Deed Book 6336, page 910 as having a bearing and distance of South 16-49-30 East 606.86 feet to a point; said point being on the Westerly right-ofway of NC Highway 49 (York Road); thence in a Northeasterly

- 36 -

direction following along the Westerly right-of-way of NC Highway 49 (York Road) a distance of approximately 1,850. feet to a point; said point being approximately 170 feet South of the centerline of Coffey Creek on the right-of-way of NC Highway 49 (York Road); thence in a Northerly direction approximately 300 feet to a point; said point being in the centerline of Coffey Creek and also 300 feet from the centerline of NC Highway 49 (York Road) ; thence, in a Northerly Direction meandering with the centerline of Coffey Creek for a distance of approximately 2,820 feet to a point; said point being in the Northwesterly line of property as described in Deed Book 4936 page 496 and also being in the centerline of Coffey Creek; thence, in a Northeasterly direction with the Northerly property line of property as described in Deed Book 4936 page 496 a bearing and distance of North 64-02-34 East approximately 130 feet to a point; said point being the Southeast corner of property as described in Deed Book 5030 page 793 and the Southerly most corner of lot 58 block 1 as shown on recorded Map Book 21 page 316 and in the Northerly line of property as described in Deed Book 4936 page 496, thence in a Northerly direction with the Easterly property line of property as described in Deed Book 5030 page 793 as having a bearing and distance as follows: North 78-26-50 West 83.88 feet to a point; thence North 40-59-20 West 137.42 feet to a point; thence North 22-55-30 East 71.59 feet to a point; thence North 39-35-30 West 186.3 feet to a point; thence North 9-27-30 East 60.93 feet to a point; thence North 82-48-20 East 71.15 feet to a point; thence North 57-58-40 East 104.77 feet to a point; thence North 04-33-50 West 97.16 feet to a point; thence North 37-

- 37 -

September 27, 1993 Ordinance Book 43, Page 257E

17-20 West 192.53 feet to a point; thence North 23-13-30 West 88.49 feet to a point; thence North 12-12-30 West 91.46 feet to a point; thence North 18-17-10 West 96.92 feet to a point; thence North 12-05-00 West 126.97 feet to a point; thence North 54-40-00 East 52.55 feet to a point; thence North 18-20-00 East 98.33 feet to a point; thence North 21-28-10 East 115.05 feet to a point; thence North 43-03-20 East 96.14 feet to a point; thence North 50-15-10 East 91.92 feet to a point; thence North 60-29-10 East 117.52 feet to a point; thence North 20-33-30 East 116.90 feet to a point; thence North 16-29-20 East 129 feet to a point; said point being the Northeast corner of property as described in Deed Book 5030 page 793 and Southwesterly most corner of lot as shown on Map Book 22 page 558, block 2 lot 64A; thence following along the Westerly boundary of lots 64A, 63A, 62A, 61A, 60A, 59A, 58A, 57A and 56A ten (10) courses as follow: North 10-15-41 West 138.50 feet to a point; thence North 12-17-13 West 73.22 feet to a point; thence North 25-24-55 West 74.79 feet to a point; thence North 35-09-20 West 76.68 feet to a point; thence North 33-50-05 West 53.40 feet to a point; thence North 28-49-30 East 66.64 feet to a point; thence North 30-55-58 East 106.49 feet to a point; thence North 12-14-15 East 73.55 feet to a point; thence North 07-31-13 East 84.04 feet to a point; said point being the Northwest corner of lot 56A block 2 as shown on recorded Map Book 22 page 558, said point is also in the line of property as described in Deed Book 2197 page 217, thence, in an Easterly direction with the Northerly line of lot 56A, 55A, 50A and 49A as shown on recorded Map Book 22 page 558 as having a bearing and distance of North 89-36-02 East 665.20 feet to a point; said

÷

- 38 -

September 27, 1993 Ordinance Book 43, Page 257F

point being in the Northerly line of lot 49A block 2 50.82 feet west of the Northeast corner; thence in an Easterly direction with the Northerly line of lot 49A and 48A block 2, North 89-08-58 East 70.82 feet to a point; said point being the Northeast corner of lot 48A block 2 as shown on recorded Map Book 22 page 558; thence in an Easterly direction with the Northerly line of lot 42A block 2, as shown on Map Book 22 page 559, North 89-08-58 East 94.48 feet to a point; said point being in the Northerly line of lot 42A block 2, 25 feet from the Northeast corner as shown on recorded Map Book 22 page 559; thence, in an Easterly direction with the Northerly line of lots 42A, 41A, 40A, 34A, 33A, 32A, 23A, and 22A block 2 as shown on said recorded Map Book, South 79-47-52 East 1,061.50 feet to a point; said point being in the line of lot 22A block 2 as shown on said recorded Map Book, 40 feet West of the Northeast corner; thence, in an Easterly direction with the Northerly line of lot 22A and 21A block 2 as shown on said recorded Map Book, South 81-17-24 East 200.19 feet to a point; said point being the Northeast corner of lot 21A block 2 as shown on recorded Map Book 22 page 559; thence in a Northerly direction with the Westerly property line of property as described in Deed Book 673 page 194 North 12-45-00 West 709 feet to a point; said point being the Westerly most corner of property as described in Deed Book 673 page 194, thence in an Easterly direction with the Southerly line of property as described in Deed Book 5608 page 198 as having a bearing and distance of South 72-30-00 East 294 feet to a point; said point being the Southwesterly most corner of property as described in Deed Book 1497 page 231 and a Westerly corner of property as described in

- 39 -

September 27, 1993 Ordinance Book 43, Page 257G

Deed Book 5608 page 198; thence, in a Northerly direction following the Westerly line of property as described in Deed Book 1497 page 231 a bearing and distance of North 9-25-00 East 512.4 feet to a point; said point being the Northwesterly most corner of property as described in deed Book 1497 page 231 and also in the Southerly line of property as described in Deed Book 5608 page 198; Thence in and Easterly direction with the Northerly property line of property as described in Deed Book 1497 page 231 a bearing and distance of South 81-49-00 East approximately 600 feet to the Westerly rightof-way margin of Beam Road, thence in a Northerly direction following the Westerly right-of-way margin of Beam Road to a point of intersection with the Southerly right-of-way margin of Shopton Road, said point being 30 feet South of and normal to the centerline of Shopton Road, thence in a Westerly direction following a line 30 feet South of and parallel with the centerline of Shopton Road approximately 1,000 feet to a point; said point being 30 feet South of and normal to the place and point of beginning, thence, in a Northerly direction 30 feet to the place and point of beginning.

- 40 -

September 27, 1993 Ordinance Book 43, Page 258

APPROVED BY CITY COUNCIL DATE 7

Petition No. 93-46E City of Charlotte N.C. 16/N.C. 27 Annexation Area

ORDINANCE NO. <u>3641-Z</u>

MAP AMENDMENT NO. _____

ZONING REGULATIONS

BE IT ORDAINED BY THE CITY COUNCIL OF THE CITY OF CHARLOTTE:

<u>Section 1.</u> That Section 1.104 of the City of Charlotte Zoning Ordinance is hereby amended by change from B-1, B-2, B-1SCD, I-1, I-2, I-1(CD), I-2(CD), R-3, R-4, R-MH, R-17MF, R-9MF(CD) and R-12MF(CD) to Same on the Official Zoning Map, City of Charlotte, N.C. the following described property:

SEE ATTACHED MAP

Section 2. That this ordinance shall become effective upon its adoption.

APPROVED AS TO FORM:

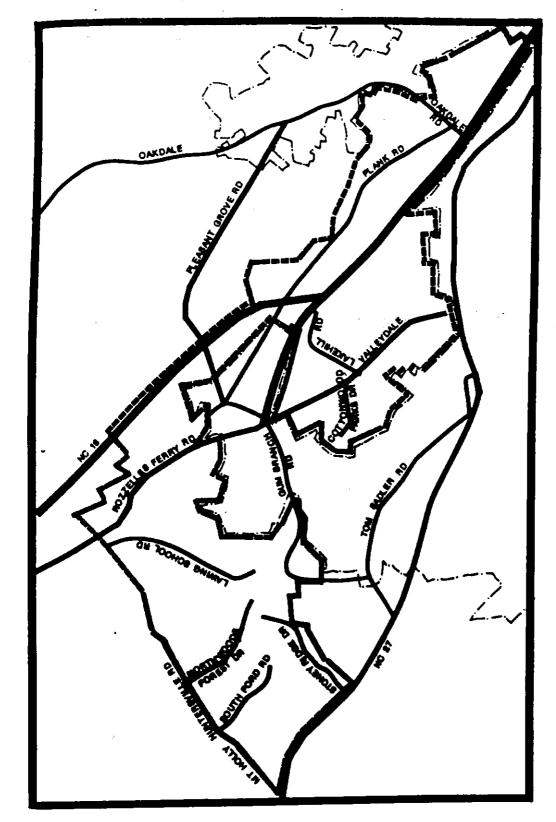
Herry W. 26 ferhill fr.

Read, approved and adopted by the City Council of the City of Charlotte, North Carolina, in regular session convened on the <u>27thday of September</u>, 1993, the reference having been made in Minute Book <u>103</u> xatxpage(xxxxx) and is recorded in full in Ordinance Book 43, Page(s) 258-260V.

Brenda R. Frage City Clerk

93-46 F

September 27, 1993 Ordinance Book 43, Page 259



Annexation Area Boundary

---- Present City Limits

Proposed Annexation Area

September 27, 1993 Ordinanc eBook 43, Page 260

APPENDIX B LEGAL DESCRIPTION

CITY OF CHARLOTTE-ANNEXATION AREA #7

93-46F

NC 16/NC 27

Beginning at a point in the present Charlotte City Limit Line, said point being the Northwest corner of Lot 5 in Block 3 as shown on recorded Map Book 7, Page 763; thence in a Southerly direction following along the Easterly line of Lot as described in Deed Book 2605, Page 10 as having a bearing and distance of South 00-50 East 617.46 feet to a point; thence in a Westerly direction along the Southerly lot line as described in said Deed Book 2605, Page 10 as having a bearing and distance of North 89-30 East 283.70 feet to a point, said point being the Southwesterly corner of Lot as described in said Deed Book 2605, Page 10; thence in a Southerly direction following along the Westerly line of Lot as described in said Deed Book 2605, Page 10, crossing Dale Avenue, as having a bearing and distance of South 2-40 West approximately 290 feet to a point, said point being located where a line 40 feet South of and parallel with the centerline of Dale Avenue intersects with the Westerly line of Lot (if extended) as described in said Deed Book 2605, Page 10; thence in a Easterly direction along a line 40 feet South and/or Easterly of and parallel with the centerline of Dale Avenue approximately 1,137 feet to a point, said point being located 40 feet South of and normal to the centerline of Dale Avenue and being located in the Easterly terminus of Dale Avenue; thence in a Northerly direction following along the Easterly terminus of Dale Avenue approximately 20 feet to a point; thence in a Easterly direction following along the Southerly line of Lot as

- 44 -

September 27, 1993 Ordinance Book 43, Page 260A

described in Deed Book 2974, Page 281 as having a bearing and distance as follows: South 87-32 East 237.78 feet to a point; thence, North 2-28 East 204.87 feet to a point; thence South 87-32 East 207.0 feet to a point; thence in a Northerly direction following along the Easterly lot line as described in said Deed Book 2974, Page 281 as having a bearing and distance as follows: South 32-22-30 West 115.36 feet to a point; thence South 24-50 East 277.96 feet to a point, said point being a point in the line of Lot 14 as shown on recorded Map Book 7, Page 199; thence in a Easterly direction following along a portion of the Southerly line of Lot 14, the Southerly line of Lot 15, and a portion of the Southerly line of Lot 16, as shown on said recorded Map Book 7, Page 199 as having a bearing and distance as follows: South 86-23 East, approximately 244 feet to a point; thence North 37-52 East approximately 117 feet to a point, said point being the Southwesterly corner of Lot as described in Deed Book 2279, Page 370; thence in a Easterly direction following along the Southerly lot line as described in said Deed Book 2279, Page 370 as having a bearing and distance of South 76-15-10 East 269.88 feet to a point, said point being located in the centerline of a branch, said point also being a point in the Westerly line of lot as described in Deed Book 2246, Page 509; thence in a Southeasterly direction along a portion of the Westerly line of lot as described in said Deed Book 2246, Page 509 as having a bearing and distance of South 37-35-50 East approximately 335 feet to a point; thence in a Northeasterly direction following along the Southerly line of lot as described in said Deed Book 2246, Page 509 as having a bearing and distance of

- 45 -

September 27, 1993 Oredinance Book 43, Page 260B

North 56-30-15 East 253.09 feet to a point, said point being a corner of lot as described in Deed Book 2239, Page 24; thence in a Easterly direction along the Southerly line of lot as described in said Deed Book 2239, Page 24 as having a bearing and distance as follows: South 33-29-45 East 261.11 feet to a point; thence North 56-30-15 East 250.62 feet to a point; thence, South 45-30 East 128.24 feet to a point, said point being the Northwesterly corner of Lot 7 as shown on recorded Map Book 4, Page 335; thence in a Southwesterly direction along a portion of the Easterly line of Lot 7 as shown on said recorded Map Book 4, Page 335 as having a bearing and distance as follows: South 32 West approximately 60 feet to a point; thence South 20-15 West 401 feet to a point, said point being on the Northerly line of lot as described in Deed Book 1808, Page 529; thence in a Easterly direction along the Northerly line of lot as described in said Deed Book 1808, Page 529 as having a bearing and distance of South 88 East approximately 270 feet to a point, said point being located 40 feet Northwest of and normal to the centerline of Oakdale Road; thence in a Southerly direction along a line 40 feet West of and parallel with the centerline of Oakdale Road approximately 2162 feet to a point; thence in a Easterly direction crossing Oakdale Road approximately 70 feet to a point, said point being located in the Southeasterly right-of-way margin of Oakdale Road, said point also being located 40 feet South of and normal to the centerline of Auten Road; thence in a Easterly direction along a line 40 feet South of and parallel with the centerline of Auten Road approximately 420 feet to a point, said point being in a Westerly line of lot as described in Deed Book

- 46 -

September 27, 1993 Ordinance Book 43, Page 260C

958, Page 193; thence in a Southerly direction along the Westerly line of lot as described in said Deed Book 958, Page 193 as having a bearing and distance of South 7-30 East approximately 792 feet to a point; thence in a Easterly direction along the Southerly line of lot as described in said Deed Book 958, Page 193 as having a bearing and distance of North 7-30 East 160 feet to a point; thence in a Northerly direction along a portion of the Easterly line of lot as described in said Deed Book 958, Page 193 as having a bearing and distance of North 7-30 West approximately 340 feet to a point, said point being a corner of lot as described in Deed Book 3354, Page 285; thence in a Easterly direction along the Northerly line of lot as described in said Deed Book 3354, Page 285 as having a bearing and distance of North 71-35 East 772.73 feet to a point, said point being a corner of lot as described in Deed Book 4003, Page 397; thence in a Northerly direction along a portion of the Easterly line of lot as described in said Deed Book 4003, Page 397 as having a bearing and distance of due North approximately 246 feet to a point, said point being a corner of Tracts I and II as described in Deed Book 2234, Page 530; thence in a Easterly direction along the Southerly line of Tracts I and II as described in said Deed Book 2234, Page 530 as having a bearing and distance of North 71-37 East approximately 273 feet to a point, said point being located where a line 40 feet Southwest of and parallel with the centerline of Black Satchel Drive intersects with the Southerly line of Tracts I and II as described in said Deed Book 2234, Page 530; thence running in a Southwesterly direction along a line 40 feet Southwest of and parallel with the centerline of Black Satchel

- 47 -

September 27, 1993 Ordinance Book 43, Page 260D

Drive approximately 2523 feet to a point, said point being in the Southerly right-of-way margin of Black Satchel Drive, said point also being a Northerly corner of lots described in Deed Book 3636, Page 345 and Deed Book 3790, Page 978; thence in a Southerly or Southeasterly direction following along the boundary line of lots as described in said Deed Book 3636, Page 345 and said Deed Book 3790, Page 978 in five (5) courses as having a bearing and distance as follows: 1) South 60-01-30 West 440.90 feet to a point; 2) South 45-39-30 East 25.97 feet to a point; 3) South 45-39-30 East 289.23 feet to a point; 4) North 52-11-15 East, 79.15 feet to a point; 5) South 29-50-00 East 699.46 feet to a point, said point being a Northern corner of lot as shown on recorded Map Book 17, Page 324; thence in a Southwesterly direction following the boundary line of said lot in two (2) courses having a bearing and distance as follows: 1) South 29-43-50 East 200.0 feet to a point; 2) South 63-07-20 West 270.8 feet to a point, said point being a Nortneasterly corner of lot as described in Deed Book 3717, Page 266; thence in a Southwesterly direction following along the Northern boundary line of said lot as having a bearing of South 63-07-20 West a distance of 452.22 feet to a point; thence in a Southeasterly direction following along the Western boundary line of said lot as having a bearing of South 21-22-45 East a distance of 359.03 feet to a point, said point being a Southwesterly corner of lot as described in Deed Book 3717, Page 266; thence with the Westerly line of said lot as having a bearing of South 21-22-45 East a distance of approximately 400 feet to a point, said point being 40 feet North of and parallel with the centerline of Lawton Road;

2

- 48 -

September 27, 1993 Ordinance Book 43, Page 260E

thence in a Southwesterly direction following along a line 40 feet North of and parallel with the centerline of Lawton Road approximately 155 feet to a point, said point being located approximately 475 feet East of the centerline of Brookshire Boulevard (NC 16); thence in a Northwesterly direction approximately 900 feet to a point, said point being located 85 feet North of and normal to the centerline of Bellhaven Boulevard (NC 16); thence in a Northwesterly direction with a line 85 feet North of and parallel with the centerline of Bellhaven Boulevard (NC 16) approximately 400 feet to a point, said point being located 85 feet North of and normal to the centerline of Bellhaven Boulevard (NC 16); thence in a Southwesterly direction (crossing Bellhaven Boulevard - NC 16) following along the Easterly boundary line of lot as described in Deed Book 2009, Page 176 as having a bearing of South 4 West a total distance of approximately 590 feet to a point, said point being the Southeasterly rear lot corner of lot as described in said Deed Book 2009, Page 176, said point also being a Northeasterly corner of Lot 1A as shown on recorded Map O and D-19, Page 997; thence with six (6) courses as shown on said recorded Map O and D-19, Page 997 as having a bearing and distance as follows: 1) South 2-30 West 770.55 feet to a point, 2) North 88-30 West 638.55 feet, 3) North 1-30 East 437.25 feet, 4) North 88-30 West 1,229.25 feet, 5) South 8-45 West 438.9 feet, 6) North 88-30 West 1,365.5 feet, said point being an Easterly corner of lot as described in Deed Book 1566, Page 504; thence in a Southerly direction following along the Easterly boundary line of lot as described in said Deed Book 1566, Page 504 in three (3) courses

- 49 -

September 27, 1993 Ordinance Book 43, Page 260F

having a bearing and distance as follows: 1) South 2-26 East 100.0 feet to a point, 2) South 5-19 West 265 feet, 3) South 9-32 East approximately 300 feet to a point, said point being located 40 feet North of and normal to the centerline of Mount Holly Road; thence in a Westerly direction following along a line 40 feet North of and parallel with the centerline of Mount Holly Road approximately 1,600 feet crossing Valley Dale Road to a point, said point being located in the Easterly line of lots as described in Deed Books 2211, Page 71, 2134, Page 188, said point also being located 40 feet North and normal to the centerline of Mount Holly Road; thence continuing in a Northwesterly direction following along the Easterly boundary line of lots described in said Deed Books 2211, Page 71, 2134, Page 188 as having a bearing of North 44-30 West a total distance of approximately 775.0 feet to a point, said point being the Southeasterly rear lot corner of Lot 90 as shown on recorded Map Book 5, Page 101; thence continuing in a Northwesterly direction following along the rear lot lines of Lots 90 through 96 as shown on said recorded Map Book 5, Page 101 North 44-30 West 865 feet to a point, said point being a Southeasterly rear corner of Lot 77 as shown on Recorded Map Book 5, Page 47; thence continuing in a Northeasterly direction following along the rear lot line of Lot 77 as shown on said Recorded Map Book 5, Page 47 as having a bearing of North 45-30 West, a distance of approximately 95.0 feet to a point, said point being a Southeasterly rear corner of lot 88 as shown on Recorded Map Book 5, Page 47; thence in a Northeasterly direction following along the rear lot lines of Lots 88 through 93 as shown on said Recorded Map Book 5, Page 47 as having a bearing

- 50 -

September 27, 1993 Ordinance Book 43, Page 260G

2

of North 25-00 East a total distance of 288.0 feet to a point; thence in a Westerly direction following a Northerly lot line of Lot 93 as shown on said recorded map Book 5, Page 47 as having a bearing of North 65-30 West a distance of approximately 390 feet to a point, said point being a Southeasterly corner of lot as described in Deed Book 3277, Page 321; thence in a Northeasterly direction following along the rear lot line of lot as described in said Deed Book 3277, Page 321 and the rear boundary line of lot as described in Deed Book 3605, Page 700 as having a bearing of North 17-05 East a total distance of 210 feet to a point; thence continuing in a Northwesterly direction along the Northerly lot line as described in Deed Book 3605, Page 700 as having a bearing of North 62-05 West a distance of approximately 190.0 feet to a point, said point being located 40 feet Southeast of and normal to the centerline of Morningside Road; thence in an Easterly or a Northeasterly direction following along a line 40 feet South of and parallel with the centerline of Morningside Road approximately 454.0 feet to a point, said point being located 40 feet south of and normal to the centerline of Morningside Road; thence in a Northwesterly direction crossing Morningside Road then following along the dividing line between lot 38 and 37 as shown on recorded Map Book 5, Page 46 as having a bearing of North 44-30 West a total distance of approximately 411.0 feet to a point; thence in a Southwesterly direction following along the rear lot lines of Lots 38-43 and a portion of the rear lot line of Lot 44 all as shown on recorded Map Book 5, Pages 46 and 47 as having a bearing of South 87-25 West a total distance of 345.0 feet to a point; thence

- 51 -

September 27, 1993 Ordinance Book 43, Page 260H

continuing in a Southwesterly direction along a portion of the rear boundary line of Lot 44 and the rear boundary lines of Lots 45-55 as having a bearing of South 37-05 West a total distance of 916.0 feet to a point, said point being the most Westerly corner of Lot 55 as shown on said Map Book 5, Page 47; thence in a Northwesterly direction following along the Northerly and Easterly boundary line of Lot as described in Deed Book 1732, Page 257 in 4 (four) courses as having a bearing and distance as follows: 1) North 44-28-35 West 834.77 feet, 2) North 61-58-40 West 629.44 feet, 3) North 24-14-30 West 1,535.43 feet, 4) North 78-54-15 West 559.0 feet to a point, said point being a Southeasterly corner of Lot 16 and Block P as shown on said recorded Map Book 7, Page 549; thence in a Northerly direction following along the Easterly boundary line of said Lot 16 and Block P crossing an unnamed 60.0-foot street and continuing along the Easterly boundary line of lots 1, 2, 4, 5, and Block Q, as having a bearing and distance as follows: North 11-32 East approximately 454.0 feet; North 26-32 East 412.0 feet; North 33-56 East approximately 122.0 feet to a point on the Easterly lot line of Lot 5, and Block Q, and said point being located 40 feet South of and normal to the centerline of Birchwood Drive; thence continuing in an Easterly direction following along a line 40 feet South of and parallel with the centerline of Birchwood Drive approximately 70.0 feet to a point in the centerline of Gum Branch; thence in a Easterly direction following along the center of Gum Branch approximately 552.0 feet to a point, said point being a Southeasterly corner of Lot 5, and Block 1, as shown on recorded Map Book 7, Page 269; thence in a Northwesterly direction following

- 52 -

along the Easterly line of Lots 5, 4, 3, 2, and Block I as shown on said recorded Map Book 7, Page 269 as having a bearing of North 21-17 West a total distance of approximately 984 feet to a point, said point being located 40 feet South of and normal to the centerline of Mellwood Drive; thence in a Easterly direction crossing Valleydale Road and following along a line 40 feet South of and parallel with the centerline of Mellwood Drive approximately 1,160 feet to a point, said point being located 40 feet East of and normal to the centerline of Valleydale Road; thence in a Northwesterly direction following along a line 40 feet East of and parallel with the centerline of Valleydale Road approximately 282.0 feet to a point, said point being located 40 feet East of and normal to the centerline of Valleydale Road in the Southwesterly boundary line of lot as described in Deed Book 1229, Page 320; thence with the Southwesterly boundary line of lot as described in said Deed Book 1229, Page 320 as having a bearing and distance of North 64-15 East approximately 380.0 feet to a point, said point being located 10 feet South of and normal to the Southerly rightof-way margin of Bellhaven Boulevard (NC 16); thence in a Easterly direction following along a line 10 feet South of and parallel with the Southerly right-of-way margin of Bellhaven Boulevard (NC 16) approximately 3,040 feet to a point 10 feet South of and normal to the Southerly right-of-way margin of Bellhaven Boulevard (NC 16); thence crossing Bellhaven Boulevard (NC 16) in a Northeasterly direction following along the Easterly boundary line of lot as described in said Deed Book 2721, Page 76 as having a bearing of North 36-27 East approximately 404.0 feet to a point in the

- 53 -

September 27, 1993 Ordinance Book 43, Page 260J

centerline of a 128-foot Duke Power Transmission right-of-way and being the Northeasterly corner of lot as described in said Deed Book 2721, Page 76; thence in a Northwesterly direction following along the centerline of a 128-foot Duke Power Transmission rightof-way and the Northerly boundary line of lot as described in said Deed Book 2721, Page 76 as having a bearing and distance of a North 46-43-40 West 146.22 feet to a point in the centerline of said Duke Power Transmission right-of-way, said point also being the Southeasterly rear corner of Lot 7 and Block I as shown on recorded Map Book 9, Page 325; thence following along the rear boundary lines of Lots 7-1 and Block I as shown on said recorded Map Book 9, Page 325 as having a bearing and distance as follows: 1) North 44-42-20 East 164.05 feet; 2) North 43-16-20 East 323.56 feet; 3) North 24-03-30 East 245.58 feet; 4) North 31-17-10 East 97.63 feet crossing Plank Road to a point located 40 feet and normal to the centerline of Plank Road, said point also being a point in the centerline of Gum Branch; thence in a Northwesterly direction following along a line 40 feet North of and parallel with the centerline of Plank Road approximately 3,345 feet crossing Impala Lane, Benning Street, Pleasant Grove Road, to a point being located 40 feet North of and normal to the centerline of Plank Road; thence crossing Ross Street and following along the rear boundary line of Lots 1, 2, 5, 6, 7, 8, 9, 10, 11, 12, 13, and Block B as shown on recorded Map Book 6, Page 383 as having a bearing and distance as follows: 1) North 7-32- West approximately 1,309 feet to a point; 2) South 69-03 West 1,524.5 feet to a point in the Northerly boundary of lot as described in Deed Book 1644, Page 343; thence

- 54 -

September 27, 1993 Ordinance Book 43, Page 260K

with the boundary line of lot as described in said Deed Book 1644, Page 343 in (three) 3 courses as follows: 1) South 76-02 East South 7-25 East 132.31 feet; 3) 153.3 feet; 2) North 81-37 West 200.1 feet to the Northwesterly rear corner of Lot 15 and Block B as shown on recorded Map Book 6, Page 383; thence in an Easterly direction following along the Westerly boundary and a portion of the Southerly boundary line of Lot 15 and Block B as shown on said recorded Map Book 6, Page 383 as having a bearing and distance as follows: South 9-42 West, 173.8 feet to a point; South 87-16 East 558.9 feet to the Northwesterly rear corner of Lot 17 and Block B as shown on said recorded Map Book 6, Page 383; thence in a Southerly direction following along the Westerly boundary line of Lot 17 and Block B as shown on said recorded Map Book 6, Page 383 as having a bearing of South 0-14 West approximately 160.0 feet to a point being located 40 feet North of and normal to the centerline of Plank Road; thence in a Southwesterly direction following along a line 40 feet North of and parallel with the centerline of Plank Road 40 feet and North of and parallel with the centerline of McClure Circle 40 feet East of and parallel with the centerline of Rozzels Ferry Road (NC 16) approximately 1,532 feet to a point being located 40 feet East of and normal to the centerline of Rozzels Ferry Road (NC 16); thence crossing Rozzels Ferry Road (NC 16) to a point on the Northerly boundary line of lot as described in Deed Book 3740, Page 391 as having a bearing of South 42-06-41 West approximately 80.0 feet to a point; thence in a Southerly direction following along a line 40 feet West and parallel with the centerline of Rozzels Ferry Road (NC 16) approximately 1,026 feet

2

- 55 -

September 27, 1993 Ordinance Book 43, Page 260L

to a point being 40 feet West of and normal to the centerline of Rozzels Ferry Road in the Northerly line of lot as described in Deed Book 4380, Page 130; thence following along the Southerly boundary line of lot as described in said Deed Book 4380, Page 130 in ten (10) courses as follows: 1) South 67-36-09 West approximately 75 feet to a point; 2) South 58-15-01 West 166.31 feet to a point; thence 3) South 59-05-06 West 116.94 feet to a point; thence 4) South 84-48-06 West 80.83 feet to a point; thence 5) North 82-52-39 West 61.35 feet to a point; thence 6) North 59-06-24 West 200.06 feet to a point; thence 7) North 63-47-09 West 102.41 feet to a point; thence 8) North 67-47-09 West 190.87 feet to a point; thence 9) North 52-14-59 West 194.08 feet to a point; North 75-27-05 West 387.02 feet to a point; thence thence 10) continuing in a Southwesterly direction along the Westerly boundary line of lot as described in said Deed Book 4380, Page 130 as having a bearing and distance of South 27-00-00 West 350.0 feet to a point, said point being the Northwest corner of lot as described in Deed Book 2197, Page 82; thence in a Southwesterly direction following along a portion of the Westerly boundary line of lot as described in Deed Book 2197, Page 82 as having a bearing of South 24-19-50 West approximately 24 feet to a point; thence in a Southwesterly direction following along the Northerly boundary line of Lot 17 in Block D as shown on recorded Map Book 14, Page 357 crossing Fallsdale Drive as having a bearing of North 87-21-55 West approximately 353 feet to a point being located 40 feet West and normal to the centerline of Fallsdale Drive; thence in a Southerly direction following a line 40 feet West of and parallel with the

- 56 -

September 27, 1993 Ordinance Book 43, Page 260M

centerline of Fallsdale Drive approximately 38 feet to a point in the Northerly line of Lot 1 in Block J as shown on said recorded Map Book 14, Page 357; thence continuing in a Northerly direction following along the Northerly boundary line of Lot 1 in Block J as shown on said recorded Map Book 14, Page 357 as having a bearing of North 85-38-50 West approximately 160.0 feet to a point in the Easterly lot line of Lot 2 Block J as shown on said recorded Map Book 14, Page 357; thence with a portion of the Easterly lot line and along the rear boundary line of Lots 2-5 in Block J as shown on said recorded Map Book 14, Page 357 as having a bearing of North 2-38-05 East 119.89 feet to a point; thence North 87-21-55 West a total distance of 585.19 feet to a point being the Southeasterly corner of Lot 9 in Block J as shown on recorded Map Book 14, Page 361; thence with the Easterly line of Lot 9 in Block J as shown on said recorded Map Book 14, Page 361 as having a bearing of North 2-38-05 East approximately 160.0 feet to a point being located 40 feet South of and normal to the centerline of Glencurry Drive; thence in a Easterly direction following along a line 40 feet South parallel with the centerline of of and Glencurry Drive approximately 80.0 feet to a point; thence in a Northerly direction crossing Glencurry Drive following along the Easterly and Northerly boundary line of Lots as described in Deed Book 3997, Page 478 and Deed Book 4072, Page 817 as having a bearing and distance as North 15-59-24 West approximately 392.0 feet; North 62follows: 58-24 West 54.87 feet to a point being the Southeasterly corner of Lot 26 in Block G as shown on recorded Map Book 14, Page 361; thence with the Easterly line of Lot 26 in Block G as shown on said

- 57 -

September 27, 1993 Ordinance Book 43, Page 260N

recorded Map Book 14, Page 361 as having a bearing and distance of North 19-25 West 393.54 feet to a point in the centerline of Long Creek; thence in a Southwesterly direction with the centerline of Long Creek also being the rear boundary lines of Lots 26, 25, 24, and a portion of Lot 22 in Block G as shown on said recorded Map Book 14, Page 361 as having a bearing and distance as follows: South 64-05-30 West 111.04 feet; South 50-19-29 West 51 feet; South 34-36-12 West 84.45 feet; South 19-58-20 West 895.95 feet; South 56-30-18 West 14.54 feet to a point being the Northeasterly corner of Lot 13 in Block G as shown on said recorded Map Book 13, Page 117; thence continuing in a Southwesterly direction with the centerline of Long Creek along the rear boundary line of Lots 13, 12, 11 as having a bearing and distance as follows: South 56-30-18 West 102.71 feet; South 83-21-41 West 147.71 feet to a point; South 71-53-41 West 237.24 feet; South 52-13-41 West 155.45 feet to a point being a Northwest corner of Lot 11 in or near the centerline of Long Creek; thence in a Southerly direction following along the rear boundary line of Lots 11, 7, 6, 5, 4, 3 in Block G as shown on recorded Map Book 13, Page 117 as having a bearing of South 2-08-45 West a total distance of 1,067.61 feet to a point being the Southwesterly rear corner of Lot 3 in Block G as shown on said recorded Map Book 13, Page 117; thence in a Southerly direction following along the rear lot lines of Lots 1 and 2 in Block G as shown on said recorded Map Book 12, Page 421 and the rear lot lines of 2-14 Block A on said recorded Map Book 12, Page 421 as having a bearing and distance as follows: South 2-08-45 West 745.06 feet, crossing Fallsdale Drive (Dead End) to a point; South 44-10-55 East

- 58 -

September 27, 1993 Ordinance Book 43, Page 260-0

495.88 feet; South 13-29 West 137.45 feet; South 64-35-20 East 599.11 feet; South 76-23-34 West 283.60 feet to a point; thence with a portion of the Northerly boundary line and with the Southerly boundary line of lot as described in Deed Book 4000, Page 676 as follows: 1) South 64-57-47 East approximately 290.0 feet; South 43-39 West, 134.53 feet; 3) South 57-33-18 West 140.0 2) feet; South 57-33 West 60.0 feet; 4) South 71-39 West 103.95 feet; 5) North 88-56 West 140.0 feet to a point on the Southerly boundary line of lot as described in said Deed Book 4000, Page 676; thence following along the Easterly, Northerly, and Westerly boundary line of lot as described in Deed Book 4210, Page 169 as having a bearing and distance as follows: North 1-06 East 30.0 feet to a point; North 86-34 West 175.78 feet; South 39-57 West 37.30 feet to a point in the Northerly boundary line of lot as described in Deed Book 2507, Page 48; thence following along the Northerly boundary line of lot as described in said Deed Book 2507, Page 48 as having a bearing and distance of North 86-34 West 50.0 feet to a point; thence in a Southwesterly direction following along the Easterly boundary line of lot as described in Deed Book 2507, Page 46 as having a bearing of South 11-35 West, a total distance of approximately 159 feet to a point being located 40 feet North of and normal to the centerline of Gum Branch Road (SR 1775); thence in a Westerly direction following along a line 40 feet North of an parallel with the centerline of Gum Branch Road (SR 1775) approximately 1,019 feet to a point being located 40 feet North of and normal to the centerline of Gum Branch Road (SR 1775); thence crossing Gum Branch Road (SR 1775), and following along the common

- 59 -

September 27, 1993 Ordinance Book 43, Page 260P

dividing boundary line between Lot 4A and Lot 3 as shown on recorded Map Book 1916, Page 587 as having a bearing of South 53-20 West, a total distance of approximately 365 feet to a point being the Southwesterly rear lot corner of Lot 4A as shown on said recorded Map Book 1916, Page 587; thence in a Southerly direction following along the Northerly and Westerly boundary line of Lot 13 in Block F as shown on recorded May Book 2095, Page 569 as having a bearing and distance as follows: 1) South 61-48 West 217.75 South 12-35 East 82.03 feet; 3) South 3-82 West 302.0 feet; 2) feet to a point being the Northeasterly rear corner of Lot 1B in Block L as shown on recorded Map Book 10, Page 55; thence in a Westerly direction following the rear lot lines of 1B, 2, 3, and a portion of Lot 4 in Block L as shown on said recorded Map Book 10, Page 55 having a bearing of South 72-57 West 806.41 feet to a point, said point being a corner in the Southerly line of lot as described in Deed Book 3790, Page 551; thence with the Southerly line of lot as described in said Deed Book 3790, Page 551 as having a bearing of North 85-52-43 West, approximately 426.0 feet to a point being 40 feet West of and normal to the centerline of Gum Branch Road(SR 1775); thence in a Northerly direction following along a line 40 feet West of and parallel with the centerline of Gum Branch Road (SR 1775) approximately 950.0 feet to a point, said point being in the Southerly line of lot as described in Deed Book 3939, Page 720; thence with a portion of the Southerly line and the rear line of lot as described in said Deed Book 3939, Page 720 and the rear line of lot as described in Deed Book 3939, Page 713 as North 85-08 West having a bearing and distance as follows: 1)

÷

- 60 -

September 27, 1993 Ordinance Book 43, Page 260Q

approximately 365.0 feet; 2) North 3-52 East 350.05 feet to a point, said point being in the rear lot line of Lot 5 in Block I as shown on recorded Map Book 21, Page 799; thence with the rear lot lines of a portion of Lots 5, 6, 7 of Block I as shown on recorded Map Book 21, Page 799 and along the rear lot lines of Lots 8, 9, 10, 11, of Block I and the Southerly side lines of Lot 1 Block 2 as shown on recorded Map Book 22, Page 21 as having a bearing and distance of North 81-11-30 West 868.0 feet to a point being the Southeasterly rear lot corner of Lot 36 as shown on recorded Map Book 12, Page 365; thence with the Southern line of Lot 36 and the rear lines of Lots 35 and 34 as shown on said recorded Map Book 12, Page 365 and along the rear lot corners of Lots 33, 32, 31, 30, 29, 28, 27, 26, 25, 24, 23, 22, 21, 20, 19, 17 as shown on recorded Map Book 12, Page 367 and along the rear lot lines of Lots 16, 15, 14, 13, 12, 11, 10, 9, 8, 7, 6, 5, 4, 3 as shown on recorded Map Book 12, Page 369 as having bearings and distances as follows: 1) North 86-13-10 West 153.16 feet; 2) South 5-41 West 791.01 feet; North 84-16-20 West 409.66 feet; 4) South 84-14 West 943.72 3) feet; 5) South 6-42-30 West 316.67 feet; 6) South 51-21-30 West 388.15 feet; 7) South 0-42-40 East 421.64 feet; 8) South 82-58-40 West 200.0 feet; 9) South 6-56-20 East 30.0 feet; 10) South 71-47 South 19-49 West 272.43 feet to a point, West 724.72 feet; 11) said point being a Southeasterly corner of lot as described in Deed Book 5110, Page 879; thence with the Southerly line of lot as described in said Deed Book 5110, Page 879 as having a bearing and distance of South 19-49 West approximately 235.0 feet crossing Mount Holly Road (NC Highway 27) to a point being located on the

- 61 -

September 27, 1993 Ordinance Book 43, Pae 260R

right-of-way of Mount Holly Road (NC Highway 27); thence in a Northwesterly direction following along the Southerly right-of-way of Mount Holly Road (NC Highway 27) approximately 5,760 feet to a point located in the Southerly right-of-way of Mount Holly Road (NC Highway 27); thence in a Northwesterly direction crossing Mount Holly Road (NC Highway 27) approximately 90.0 feet to a point located on the Northwesterly right-of-way as it intersects with the Northwesterly right-of-way of Mount Holly Huntersville Road; thence in a Northeasterly direction following along the right-of-way of Mount Holly-Huntersville Road crossing Harwood Lane and Rozzels Ferry Road (NC 16) for a distance of approximately 14,502 feet to a point located on theNorthwesterly right-of-way of Mount Holly Huntersville Road that intersects with the Easterly line of lot (if extended) as described in Deed Book 1712, Page 409; thence in a Southerly direction following the Easterly line of lot as described in said Deed Book 1712, Page 409 as having a bearing and distance South 18-40 East approximately 288.0 feet; 2) as follows: 1) South 18-54-20 East 751.93 feet to a point being a Easterly corner of lot as described in Deed Book 3967, Page 310; thence with an Easterly line of lot as described in said Deed Book 3967, Page 310 as having a bearing and distance of South 18-40 East 387.11 feet to a point being a Northwesterly corner of Tract 1 as shown on recorded Map Book 7, Page 533; thence with the Northern and Northeasterly line of Tract 1 and the Northeasterly line of Tract 2 and a portion of the Northeasterly line of Tract 3 of said recorded Map Book 7, Page 533 as having a bearing and distance as follows: 1) North 68-14 East 585.67 feet; 2) South 39-29-40 East

2

- 62 -

September 27, 1993 Ordinance Book 43, Page 260S

601.66 feet; 3) South 42-09-50 East approximately 418.0 feet to a point being a Westerly corner of lot as described in Deed Book 3678, Page 263; thence with the Northerly and Easterly line of lct as described in said Deed Book 3678, Page 263 as having a bearing North 54-48 East 552.49 feet; 2) 1) and distance as follows: South 41-06 East 439.86 feet to a point in the Northerly line of lot as described in Deed Book 4472, Page 188; thence with the Northerly line of lot as described in said Deed Book 4472, Page 188 crossing Brookshire Boulevard (NC 16) as having a bearing of North 60-13-50 East, and a total distance of approximately 1,224 feet to a point located in the Northeast right-of-way margin of Brookshire Boulevard (NC 16); thence in a Southeasterly direction following along the Northeast right-of-way margin of Brookshire Boulevard (NC for approximately 7,683 feet to a point located in the 16) Northeast right-of-way margin of Brookshire Boulevard (NC 16) at the terminus of Shadowview Drive; thence along a portion of the terminus of Shadowview Drive and the Northerly lot lines of Lots 12-17 of Block 5 crossing a unnamed street and continuing along the Northerly lot lines of Lots 19, 18, 17, 16, of Block 3 and the Easterly lot lines of Lots 16, 15, 14, 13, 12, 11, 10, of Block 3 as shown on recorded Map Book 8, Page 217 as having a bearing and North 47-57 East approximately 160.0 distance as follows: 1) feet; 2) North 89-18 East 1617.00 feet; 3) South 2-44 West 912.5 feet to a point being a Northerly corner of lot as described in Deed Book 4940, Page 607; thence along the Easterly line of lot as described in said Deed Book 4940, Page 670 as having a bearing of South 2-03 East 878.36 feet to a point being the Northwesterly

- 63 -

Septembe 27, 1993 Ordinance Book 43, Page 260T

corner of a lot as described in Deed Book 1125, Page 466; thence with the Northern line of lot as described in said Deed Book 1125, Page 466 as having a bearing and distance of South 60° East approximately 554.0 feet to a point being the Northwest corner of a lot as described in Deed Book 6451, Page 47; thence with the Northern line of lot as described in said Deed Book 6451, Page 47 as having a bearing and distance of South 58-05-42 East 291.27 feet to a point being the Northwest corner of a lot as described in Deed Book 1125, Page 466; thence with the Northerly and Easterly line of said lot as described in Deed Book 1125, Page 466 as having a bearing and distance as follows: 1) South 60° East approximately 180.0 feet; 2) South 20° West 300.0 feet to a point in the Northerly line of lot as described in Deed Book 699, Page 40; thence with a portion of the Northerly line of lot as described in said Deed Book 699, Page 40 as having a bearing and distance of North 79-01 East approximately 152.0 feet to a point being the Northwesterly corner of lot as described in Deed Book 4411, Page 814; thence with the Northerly line of lot as described in said Deed Book 4411, Page 814 as having a bearing and distance of North 79-01 East 74.16 feet to a point being the Northwest corner of a lot as described in Deed Book 3623, Page 741; thence with the Northerly and Easterly line of lot as described in said Deed Book 3623, Page 741 as having a bearing and distance as follows: 1) North 79-01 East 86.67 feet; 2) South 0-34-40 West approximately 460.0 feet to a point located on the Northeast right-of-way of Old Plank Road; thence following along the Northeast right-of-way of Old Plank Road approximately 340.0 feet to a point in a Northerly

ŀ

- 64 -

September 27, 1993 Ordinance Book 43, Page 260U

line of lot as described in Deed Book 2095, Page 17; thence with the Northerly and Easterly lines of lot as recorded in said Deed Book 2095, Page 17 and having a bearing and distance as follows: North 76-14 East approximately 86.0 feet; 2) North 89-46 East 1) 282.23 feet; 3) South 2-30 West 82.6 feet to a point in the Northerly line of lot as described in Deed Book 3991, Page 04; thence with the Northerly line of lot as described in said Deed Book 3991, Page 04 as having a bearing and distance of South 87-30 East 60.0 feet to a point being a Northwesterly corner of lot as described in Deed Book 5814, Page 655; thence with the Northerly line of lot as described in said Deed Book 5814, Page 655 as having a bearing and distance as follows: 1) South 86-55 East 104.2 feet; 2) North 85-44 East 226.5 feet; 3) North 45-45 East 103.7 feet to a point in the Westerly line of lot as described in Deed Book 2828, Page 486; thence with a portion of the Westerly and Northerly line of lot as described in said Deed Book 2828, Page 486 having a bearing and distance as follows: 1) North 3-52-10 East approximately 85.0 feet; 2) South 84-35-30 East 635.95 feet crossing a 30 foot unnamed street to a point in the Westerly line of lot as described in Deed Book 4022, Page 174; thence with a portion of the Westerly line of lot as described in said Deed Book 4022, Page 174 as having a bearing and distance of South 5-34 West 180.0 feet to a point being the Northwest corner of lot as described in Deed Book 3973, Page 857; thence with the Northerly and Easterly line of lot as described in said Deed Book 3973, Page 857 as having a bearing and distance as follows: 1) South 84-24-10 East 634.13 feet; 2) South 5-16-20 West 430.0 feet to a point

- 65 -

September 27, 1993 Ordinance Book 43, Page 260V

being a Northeasterly corner of lot as described in Deed Book 5965, Page 490; thence with the Easterly line of lot as described in said Deed Book 5965, Page 490 as having a bearing and distance as follows: 1) South 5-16-20 West 323.34 feet; 2) South 88-11-30 East 125.0 feet to a point being a Northwesterly corner of lot as described in Deed Book 5875, Page 726; thence with the Northerly line of lot as described in said Deed Book 5875, Page 726 as having a bearing of South 88-11-30 East 149.85 feet to a point being a Northwesterly corner of lot as described in Deed Book 6399, Page 415; thence with the Northerly line of lot as described in said Deed Book 6399, Page 415 as having a bearing and distance of South 88-11-3 East 573.91 feet to a point in the Westerly line of lot as described in Deed Book 2605, Page 10; thence in a Northerly direction with a portion of the Westerly and Northerly line of lot as described in said Deed Book 2605, Page 10 as having a bearing and distance as follows: 1) North 1-33 East approximately 538.0 feet; 2) South 88-57-30 East 266.0 feet to the point or place of beginning.

- 66 -