June 17,	1991	APPROVED BY CITY COUNC	n North
Ordinance	Book 40, Page 137	DATE 6/17/9/	
ORDINANCE	NO. 2183-Z		
	CITY ZONE CHANGE	Petition No. <u>91-28</u> Hickory Grove Baptist Church	
	MAP AMENDMENT NO.	ZONING REGULATIONS	
	BE IT ORDAINED BY THE	CITY COUNCIL OF THE CITY OF CHARLOTTE:	
	Ordinance is hereby a	tion 1005 of the City of Charlotte Zoning mended by change from R-12 to R-I on the Official Charlotte, N.C. the following described property:	
		BOUNDARY DESCRIPTION HICKORY GROVE BAPTIST CHURCH PHASE I	
	(formerly Delta a tract of land Mecklenburg Publ centerline N.22- feet; thence S.0	Point in the centerline of East Harris Boulevard Road) said point being the southeasterly corner of described in Deed Book 3098, Page 348 of the Lic Registry and running thence with said 43-12W. 151.94 feet; thence S.78-24-52W. 748-08 07-16-10E. 148.10 feet; thence S.78-31-00E. 758.12 at of BEGINNING and containing 2.617 acres.	
	Section 2. That this adoption.	s ordinance shall become effective upon its	
	APPROVED AS TO FORM:		
	City Attorney		
	Charlotte, North Caro day of June	dopted by the City Council of the City of olina, in regular session convened on the <u>17th</u> , 19 <u>91</u> , the reference having been made , at page	
		Pat Sharkey City Clerk	
	-	•	
		•	
		•	

June 17, 1991 Ordinance Book 40, Page 138

APPROVED BY CITY COUNCIL

6/17

ORDINANCE NO. 2184-Z

CITY ZONE CHANGE

Petition No. <u>91-30</u> Presbyterian Health Service Corporation

ZONING REGULATIONS

MAP AMENDMENT NO.

BE IT ORDAINED BY THE CITY COUNCIL OF THE CITY OF CHARLOTTE:

Section 1. That Section 1005 of the City of Charlotte Zoning Ordinance is hereby amended by change from R-6MFH & B-1 to 0-6 on the Official Zoning Map, City of Charlotte, N.C. the following described property:

DATE

## BOUNDARY DESCRIPTION PRESBYTERIAN HEALTH SERVICES CORPORATION

All those two certain tracts of land situate, lying and being in the City of Charlotte, County of Mecklenburg, State of North Carolina and more particularly described as follows:

Tract 1: R-6MF to 0-6

BEGINNING at a point, marking the intersection of the easterly right-of-way margin of East Fifth Street and the southerly right-of-way margin of Clement Avenue, said point also being the northwesterly corner of Lot 1 in Block 7 of the Highland Park property, as shown on map recorded in Map Book 224 at Pages 202 and 203 of the Mecklenburg County Public Registry; running thence from said BEGINNING POINT with the easterly right-of-way margin of East Fifth Street S.42-27-00E. approximately 52 feet to an existing iron pin in the common boundary lines of Lots 1 and 2 in id Block 7; thence with the common boundary line of said Lots 1 and 2 approximately N.46-30-00E. 172 feet to a point in the westerly right-of-way margin of Park Drive; thence with the westerly right-of-way margin of Park Drive N.47-43-45W. approximately 52 feet to an existing iron pin marking the intersection of the westerly right-of-way margin of Park Drive with the southerly right-of-way margin of Clement Avenue; thence with the southerly right-of-way margin of Clement Avenue S.46-30-00W. 167.18 feet to the POINT AND PLACE OF BEGINNING; being all of Lot 1 and a portion of the certain unnumbered lot adjacent to Lot 10, Block 7 of Highland Park Company's Map No. 3 known as Elizabeth Heights, said Map being recorded in Map Book 224 at Pages 202 and 203 of the Mecklenburg County, North Carolina Public Registry.

Tract 2: B-1 to 0-6

BEGINNING at an existing iron pin in the easterly right-of-way margin of east Fifth Street, said existing iron pin marking a common corner of the property described herein and property of Howard McDonald Smith (now or formerly) as described in Deed Book 4069 at Page 315 of the Mecklenburg County Public Registry; running thence form said BEGINNING POINT N.42-27-00W. approximately 105 feet; thence with the common boundary line of Lots 3 and 4 in Block 7 of said Highland Park Property approximately N.46-30-00E. 157.5 feet to a point in the center line of a former 10 foot alleyway; thence with the center line of the former 10 foot alleyway approximately S.42-27-00E. 105 feet to a point; thence with the common boundary line with said property of Howard McDonald Smith (now or formerly) S.46-30-00W. 155 feet to the POINT AND PLACE OF BEGINNING; being all of Lots 4 and 5 and a portion of a former 10 foot alleyway, Block 7 of Highland Park Company's Map No. 3 known as Elizabeth Heights, said Map being recorded in Map Book 224 at Pages 202 and 203 of the Mecklenburg County, North Carolina Public Registry.

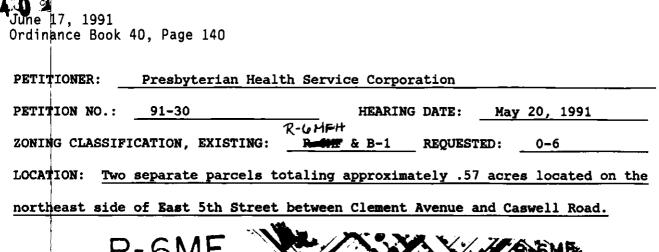
<u>Section 2.</u> That this ordinance shall become effective upon its adoption.

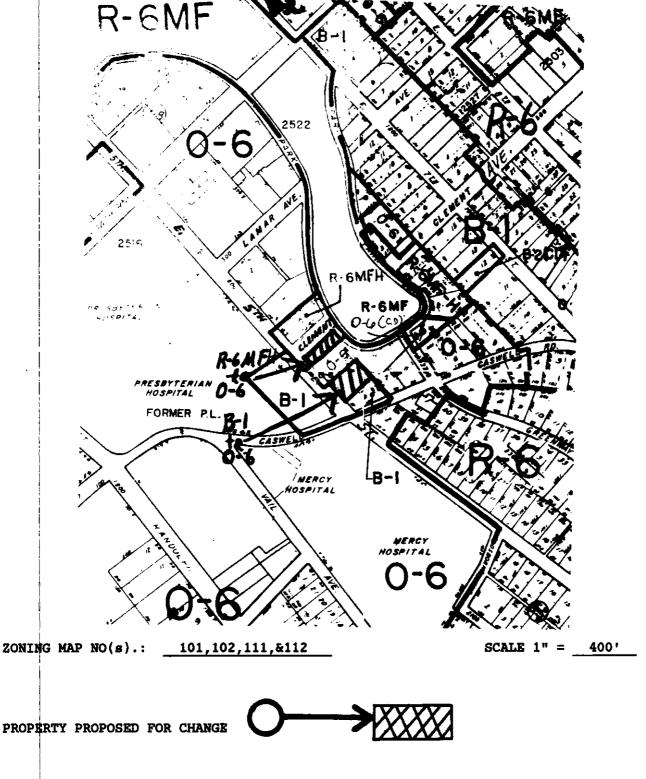
APPROVED AS TO FORM:

( Underhiel ja.

Read, approved and adopted by the City Council of the City of Charlotte, North Carolina, in regular session convened on the <u>17th</u> day of <u>June</u>, 19 <u>91</u>, the reference having been made in Minute Book <u>98</u>, at page \_\_\_\_.

> Pat Sharkey City Clerk



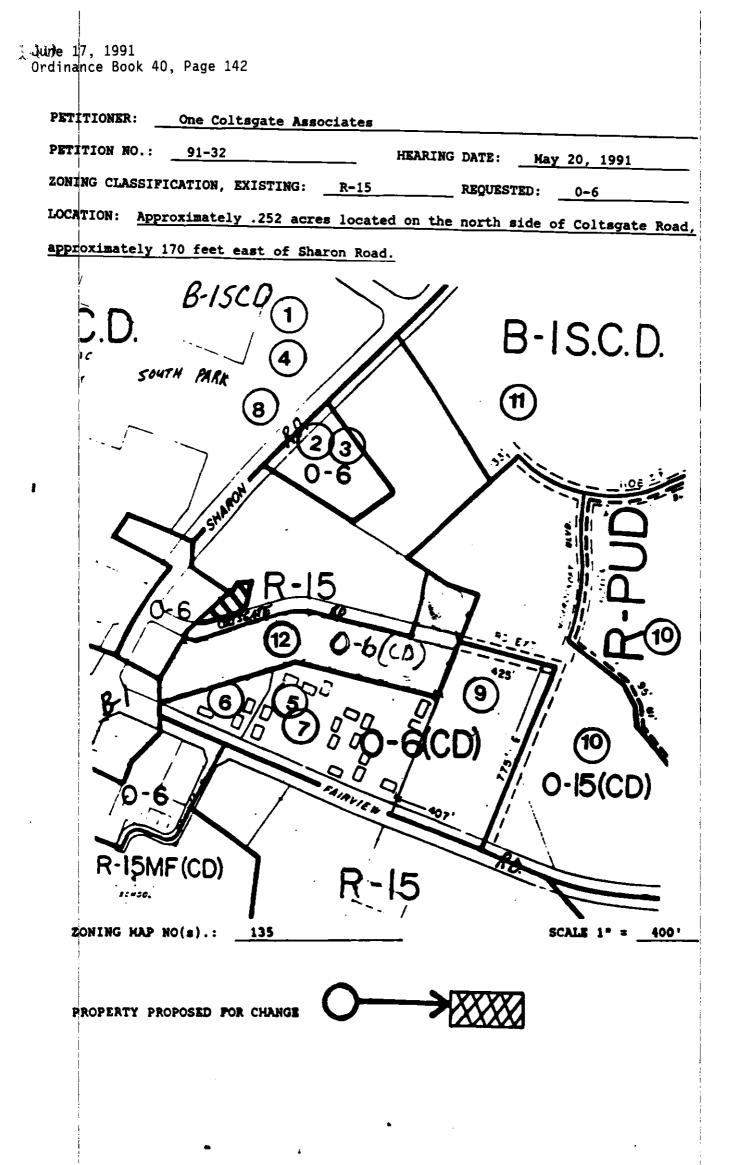


June 17, Ordinanc	1991 e Book 40, Page141	APPROVED BY CITY COL DATE 6/17/91		
ORDINANC	E NO			
	CITY ZONE CHANGE	Petition No. <u>91-32</u> One Coltsgate Assoc.		
	MAP AMENDMENT NO.	ZONING REGULATIONS		
	BE IT ORDAINED BY 1	THE CITY COUNCIL OF THE CITY OF CHARLOTTE:		
	Ordinance is hereby	ection 1005 of the City of Charlotte Zoning y amended by change from R-15 to 0-6 on the Official f Charlotte, N.C. the following described property:		
		BOUNDARY DESCRIPTION ONE COLTSGATE ASSOCIATES		
	BEGINNING at a point in the northerly right-of-way line of Coltsgate Road said point being the southeasterly corner of a tract of land described in Deed Book 4787, Page 333 of the Mecklenburg Public Registry and running thence N.42-37-24E. 198.53 feet; thence S.59-24-36E. 70.55 feet; thence S.42-37-24W. 110.45 feet to a point in the northerly right-of-way line of Coltsgate Road; thence with said right-of-way two (2) courses as follows: (1) S.73-29-24W. 87.49 feet; (2) with the arc of a circular curve to the right having a radius of 120.12 feet an arc distance of 36.86 feet to the BEGINNING and containing .252 acres.			
	<u>Section 2.</u> That the adoption.	his ordinance shall become effective upon its		
	APPROVED AS TO FOR	м:		
	City Attorney			
	Charlotte, North C	adopted by the City Council of the City of arolina, in regular session convened on the <u>17th</u> , 19 <u>91</u> , the reference having been made <u>98</u> , at page		
		Pat Sharkey City Clerk		
		•		
	•	•		

,

•

1



APPROVED BY CITY COUNCIL

19

Uune 17, 1991 Ordinance Book 40, Page 144

> AN ORDINANCE AMENDING APPENDIX A OF THE CITY CODE ZONING ORDINANCE

ORDINANCE NO. 2186

AN ORDINANCE AMENDING THE CITY CODE WITH RESPECT TO THE ZONING ORDINANCE

BE IT ORDAINED BY THE CITY COUNCIL OF THE CITY OF CHARLOTTE:

Section 1. Appendix A, "Zoning" of the Code of the City of Charlotte is hereby amended as follows:

- 1. Amend Section 3053. Uptown Mixed Use Districts, 3053.2 Permitted Uses, by adding the following category in numerical order:
  - 21. Convention centers and halls, conference centers, exhibition halls, merchandise marts, and other similar uses.
- 2. Amend Section 3053.6.7. First floor retail required, by adding the following sentence after the last sentence of this section:

This first floor retail standard is also not applicable to convention centers and halls, conference centers, exhibition halls, merchandise marts, and similar uses.

Section 2. That this ordinance shall become effective upon adoption.

Approved as to form:

Henry W. Chaleshell J-

Read, approved, and adopted by the City Council of the City of Charlotte, North Carolina, in regular session convened on the <u>17th</u> day of <u>June</u>, 19 <u>91</u>, the reference having been made in Minute Book <u>98</u>, and recorded in full in Ordinance Book <u>40</u>, at page <u>144</u>.

Pat Sharkey, City Clerk