## APPROVED BY GITY COUNCIL405 DATE 3/8/70

ORDINANCE NO. 2844-Z

CITY ZONE CHANGE

Petition No. <u>89-98</u> Charlotte-Mecklenburg Planning Commission

ZONING REGULATIONS MAP AMENDMENT NO.

BE IT ORDAINED BY THE CITY COUNCIL OF THE CITY OF CHARLOTTE:

<u>Section 1.</u> That Section 1005 of the City of Charlotte Zoning Ordinance is hereby amended by change from 0-6 and B-2 to R-6, R-6MF and B-1 on the Official Zoning Map, City of Charlotte, N.C. the following described property:

#### . SEE ATTACHED MAP

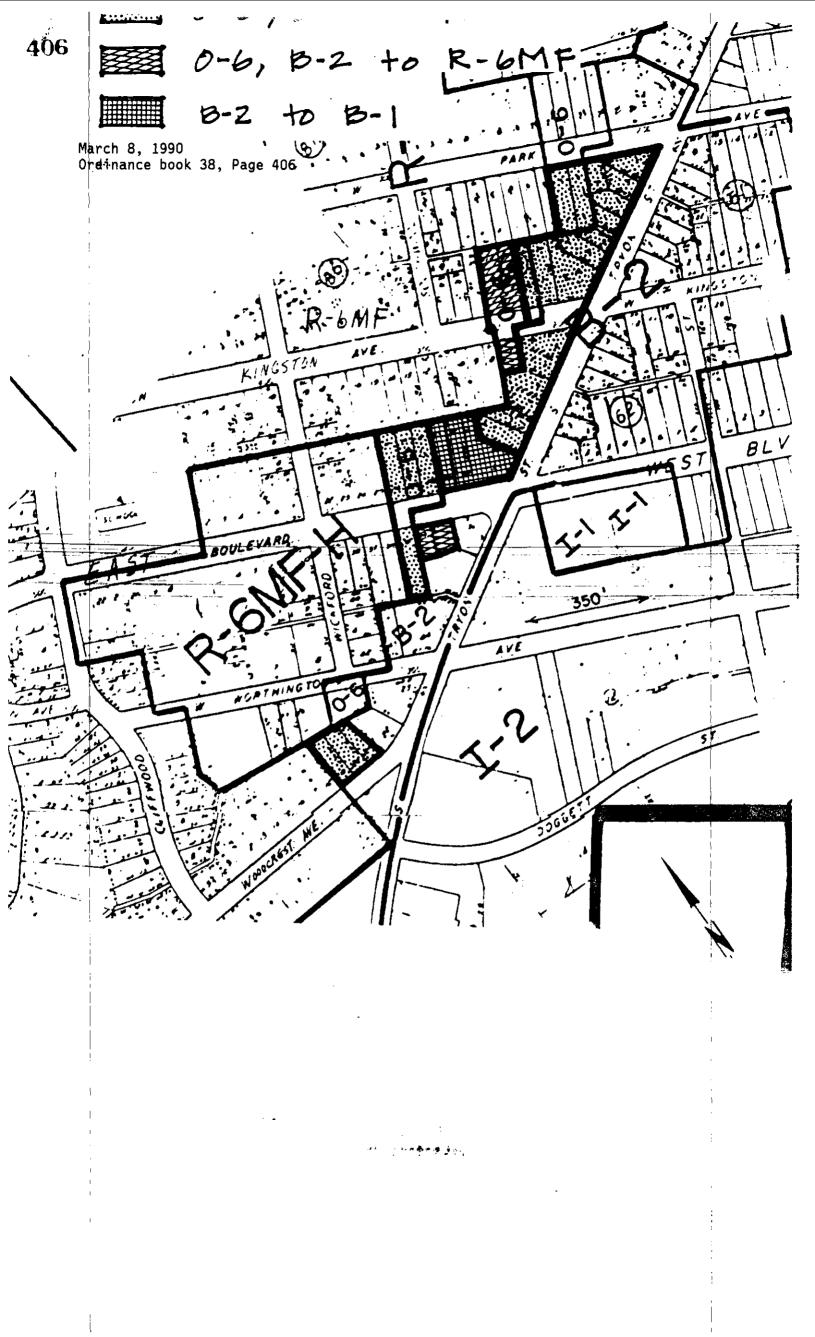
<u>Section 2.</u> That this ordinance shall become effective upon its adoption.

APPROVED AS TO FORM:

1 deung W. Underhill fr.

Read, approved and adopted by the City Council of the City of Charlotte, North Carolina, in regular session convened on the <u>8th</u> day of <u>March</u>, 19 <u>90</u>, the reference having been made in Minute Book <u>95</u>, at page \_\_\_\_\_. and recorded in full in Ordinance Book 38, Page(s) 405-406.

ла — на**ла у ў**а.



# APPROVED BY GITY COUNCIL

ORDINANCE NO. 2845-Z

CITY ZONE CHANGE

Petition No. <u>89-99</u> Charlotte-Mecklenburg Planning Commission

ZONING REGULATIONS MAP AMENDMENT NO.

BE IT ORDAINED BY THE CITY COUNCIL OF THE CITY OF CHARLOTTE:

Section 1. That Section 1005 of the City of Charlotte Zoning Ordinance is hereby amended by change from B-2 and I-2 to R-6, 0-6, and B-1 on the Official Zoning Map, City of Charlotte, N.C. the following described property:

#### . SEE ATTACHED MAP

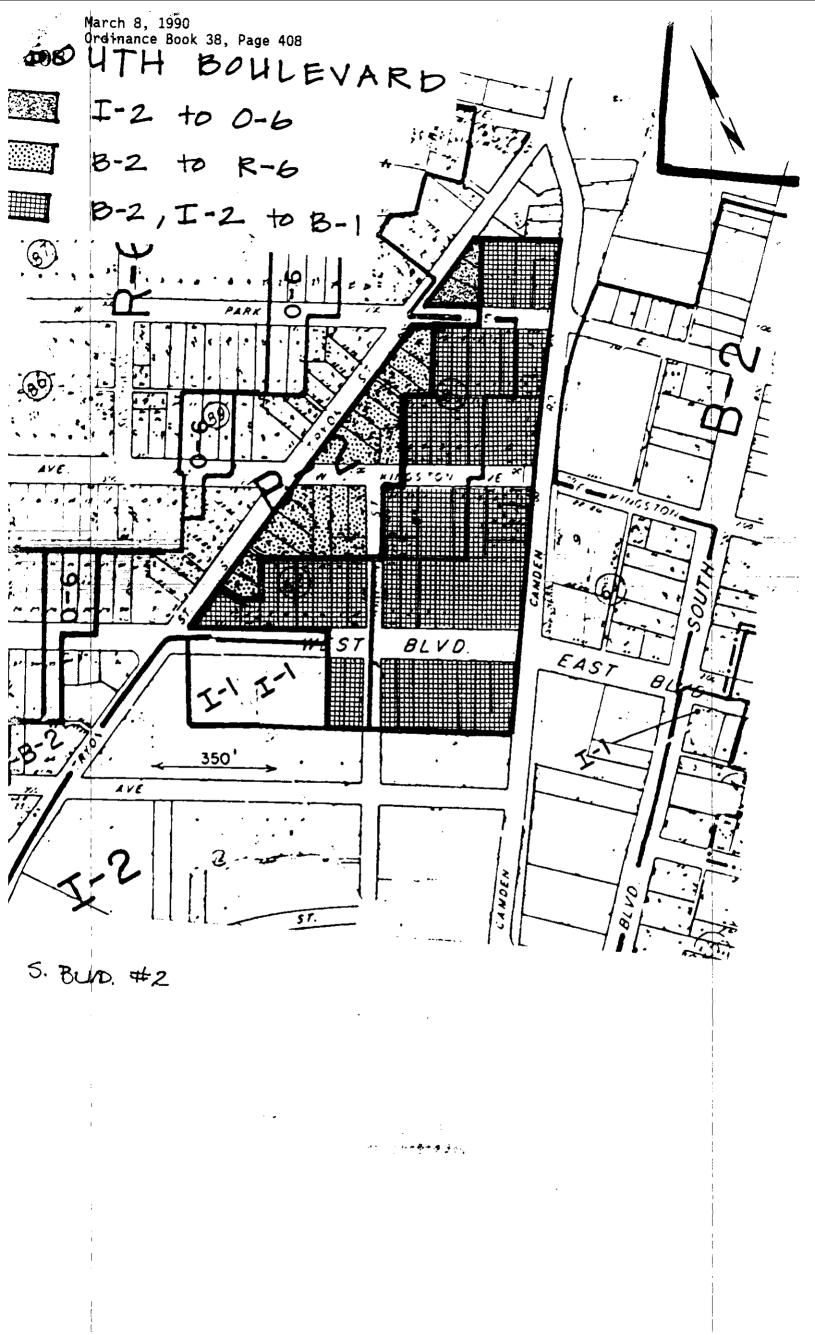
<u>Section 2.</u> That this ordinance shall become effective upon its adoption.

APPROVED AS TO FORM:

Henry W. Clasterhilly. Attorney

Read, approved and adopted by the City Council of the City of Charlotte, North Carolina, in regular session convened on the <u>8th</u> day of <u>March</u>, 19 <u>90</u>, the reference having been made in <u>Minute Book</u> <u>95</u>, at page \_\_\_\_\_. and recorded in full in Ordinance Book <u>38</u>, Page(s) 407-408.

> Pat Sharkey City Clerk



# APPROVED BY CITY COUNCIL

ORDINANCE NO. 2846-Z

CITY ZONE CHANGE

Petition No. <u>89-100</u> Charlotte-Mecklenburg Planning Commission

DATE 3/8/90

ZONING REGULATIONS MAP AMENDMENT NO.

BE IT ORDAINED BY THE CITY COUNCIL OF THE CITY OF CHARLOTTE:

Section 1. That Section 1005 of the City of Charlotte Zoning Ordinance is hereby amended by change from B-2 and I-2 to B-1 on the Official Zoning Map, City of Charlotte, N.C. the following described property:

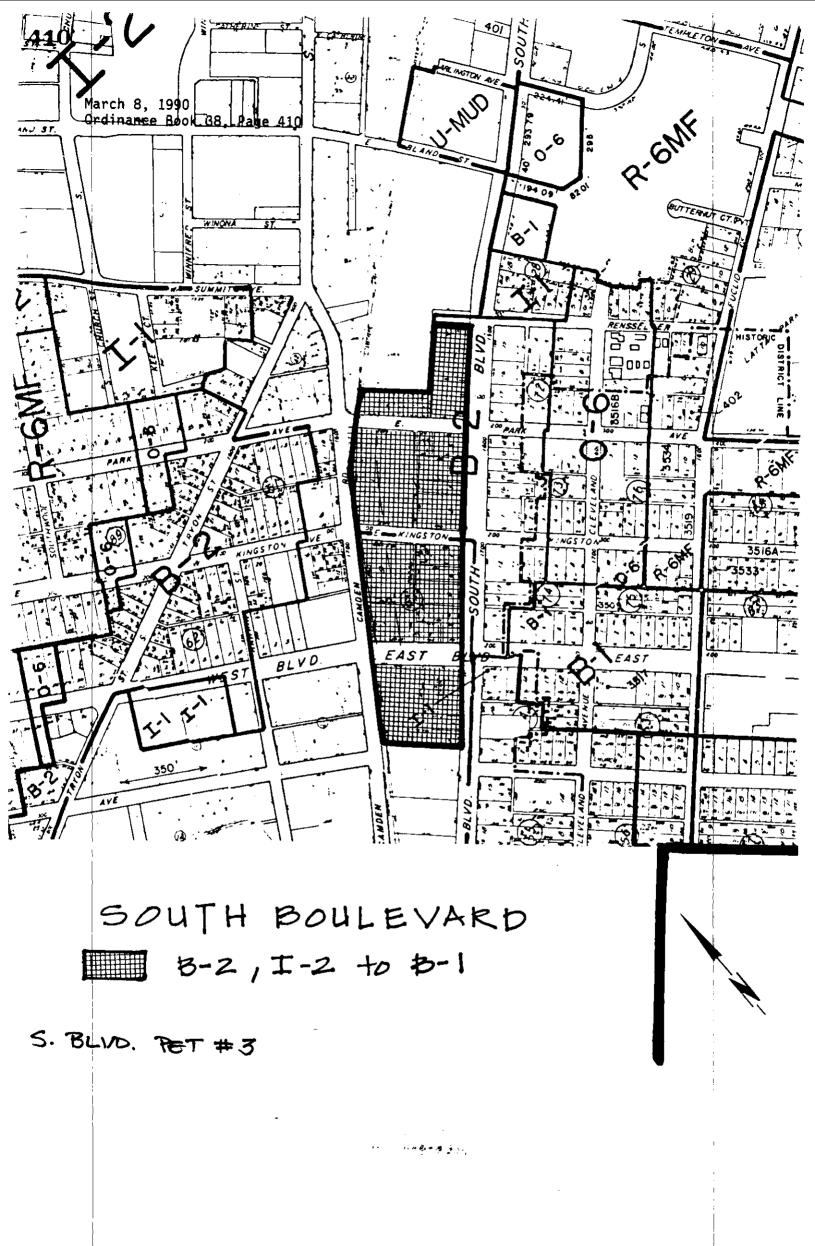
#### . SEE ATTACHED MAP

Section 2. That this ordinance shall become effective upon its adoption.

APPROVED AS TO FORM:

City Attorney

Read, approved and adopted by the City Council of the City of Charlotte, North Carolina, in regular session convened on the <u>8th</u> day of <u>March</u>, 19 <u>90</u>, the reference having been made in Minute Book <u>95</u>, at page \_\_\_\_\_. and recorded in full in Ordinance Book <u>38</u>, Page(s) 409-410.



APPROVED BY CITY COUNCIL411 3/8

90

ORDINANCE NO. 2847-Z CITY ZONE CHANGE

Ordinance Book 38, Page 411

March 8, 1990

Petition No. 89-101 Charlotte-Mecklenburg Planning Commission

**ZONING REGULATIONS** MAP AMENDMENT NO.

BE IT ORDAINED BY THE CITY COUNCIL OF THE CITY OF CHARLOTTE:

Section 1. That Section 1005 of the City of Charlotte Zoning Ordinance is hereby amended by change from I-1 and I-2 to 0-6, B-2, and U-MUD on the Official Zoning Map, City of Charlotte, N.C. the following described property:

#### . SEE ATTACHED MAP

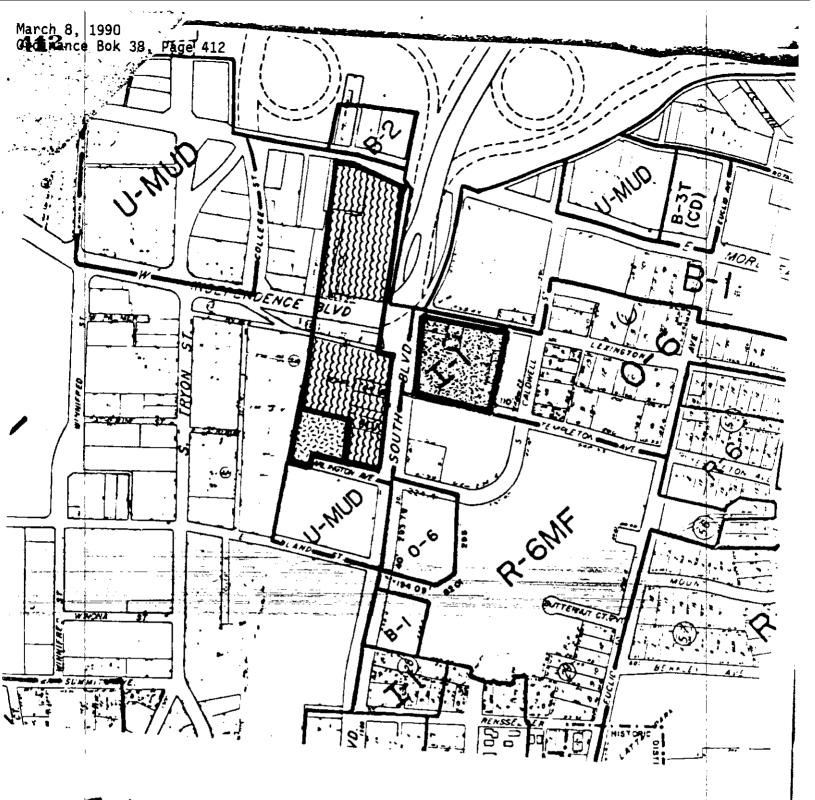
DATE\_\_\_\_

Section 2. That this ordinance shall become effective upon its adoption.

APPROVED AS TO FORM:

Henry W. Cloderleep. City Attorney

Read, approved and adopted by the City Council of the City of Charlotte, North Carolina, in regular session convened on the <u>8th</u> day of <u>March</u>, 19 <u>90</u>, the reference having been made in Minute Book <u>95</u>, at page \_\_\_\_\_. and recorded in full Ordinance Book <u>38</u>, Page(s) 411-412. <u>8th</u> \_. and recorded in full in



. . . **. . . .** . . . .

S. BLVD. #4

## APPROVED BY CITY COUNCIL 413 DATE 3/8/90

ORDINANCE NO. 2848-Z CITY ZONE CHANGE

Petition No. <u>89-102</u> Charlotte-Mecklenburg Planning Commission

ZONING REGULATIONS MAP AMENDMENT NO.

BE IT ORDAINED BY THE CITY COUNCIL OF THE CITY OF CHARLOTTE:

Section 1. That Section 1005 of the City of Charlotte Zoning Ordinance is hereby amended by change from 0-6, B-2, and I-1 to R-6MF, 0-6, and B-1 on the Official Zoning Map, City of Charlotte, N.C. the following described property:

#### . SEE ATTACHED MAP

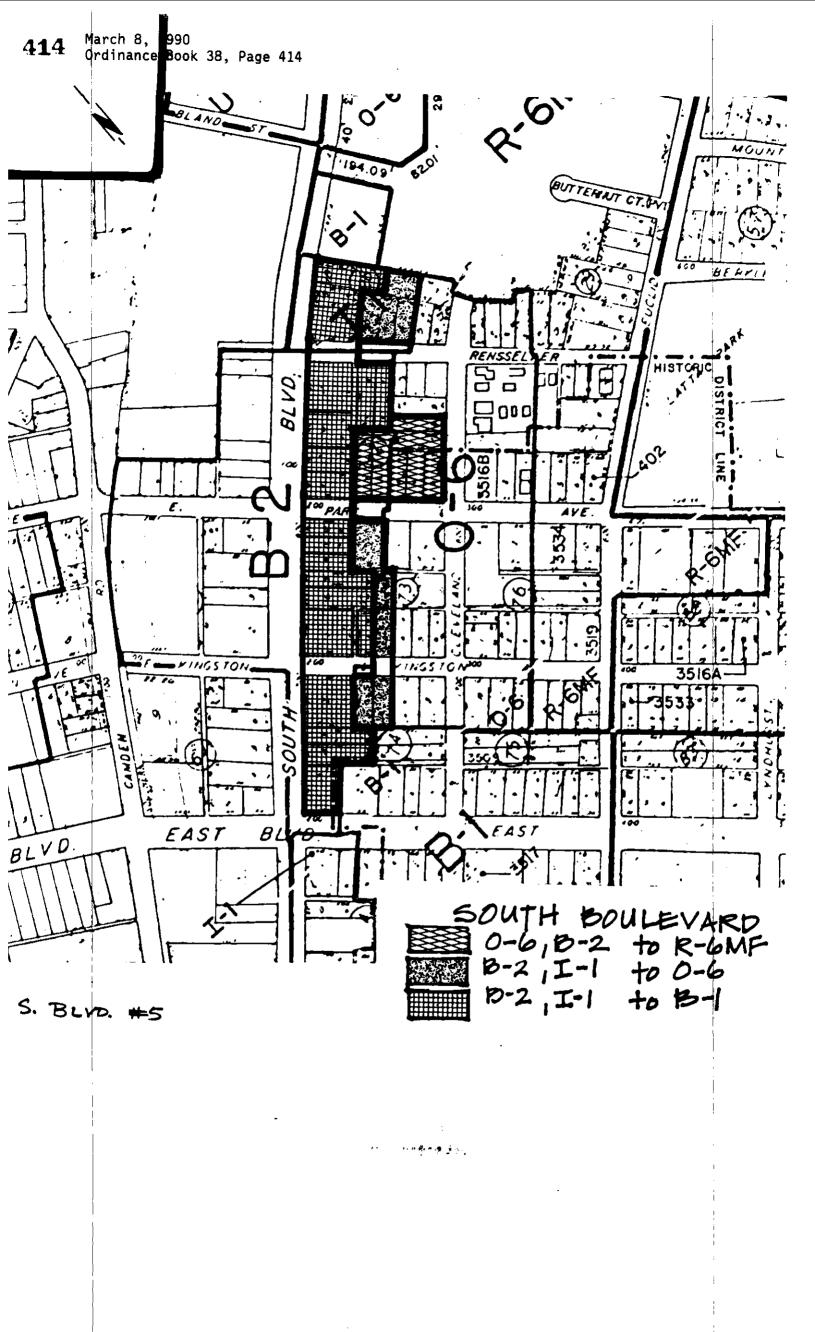
Section 2. That this ordinance shall become effective upon its adoption.

APPROVED AS TO FORM:

Kenny W. Cladenkillep City Attorney

Read, approved and adopted by the City Council of the City of Charlotte, North Carolina, in regular session convened on the <u>8th</u> day of <u>March</u>, 19 <u>90</u>, the reference having been made in <u>Minute Book</u> <u>95</u>, at page \_\_\_\_\_. and recorded in full in Ordinance Book 38, Page(s) 413-414.

·········



### APPROVED BY CITY COUNCIL:15

March 8, 1990 Ordinance Book 38, Page 415

DATE 3/8/90

ORDINANCE NO. 2849-Z

CITY ZONE CHANGE

Petition No. <u>89-103</u> Charlotte-Mecklenburg Planning Commission

ZONING REGULATIONS MAP AMENDMENT NO.

BE IT ORDAINED BY THE CITY COUNCIL OF THE CITY OF CHARLOTTE:

Section 1. That Section 1005 of the City of Charlotte Zoning Ordinance is hereby amended by change from R-6MF and 0-6 to R-6 and R-6MF on the Official Zoning Map, City of Charlotte, N.C. the following described property:

#### . SEE ATTACHED MAP

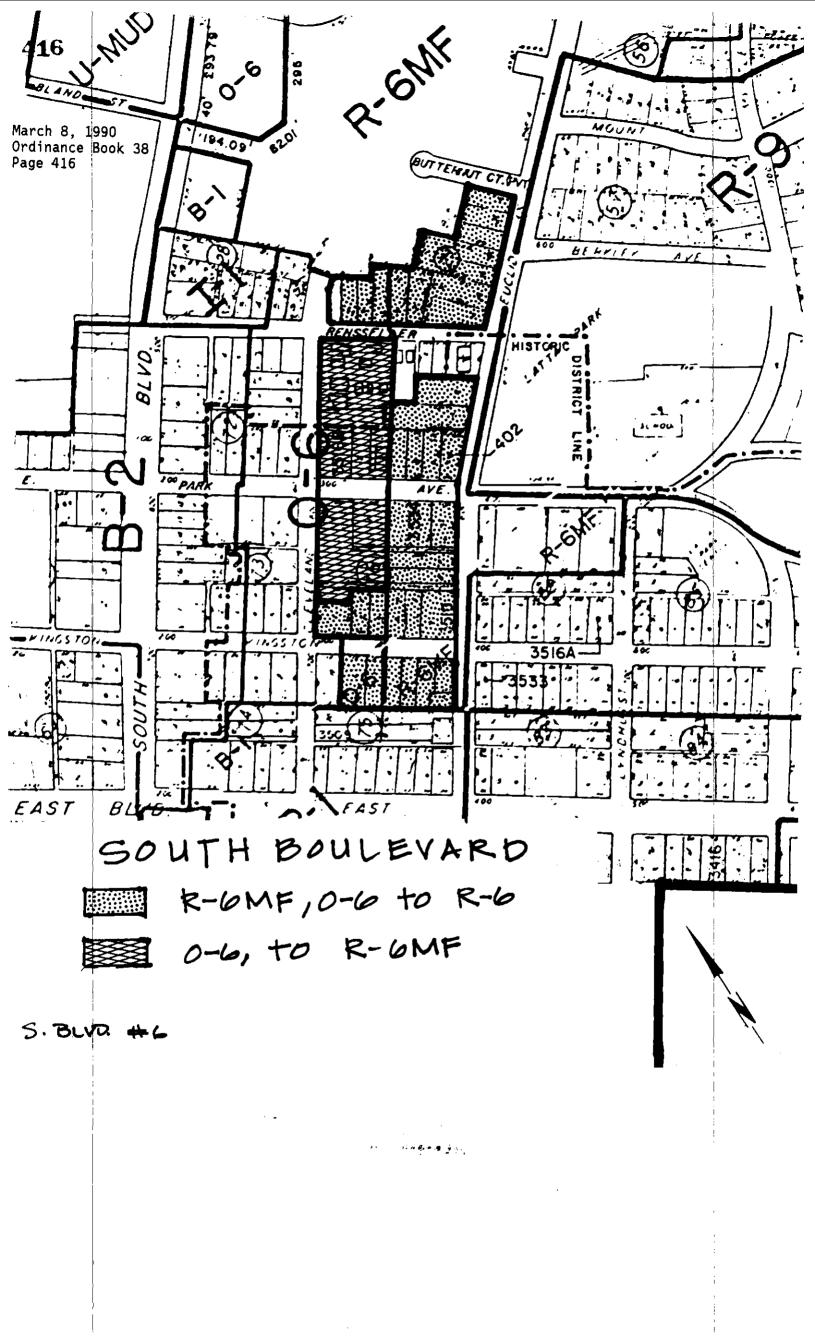
Section 2. That this ordinance shall become effective upon its adoption.

APPROVED AS TO FORM:

Hanny W. Challereicegr. City Attorney

Read, approved and adopted by the City Council of the City of Charlotte, North Carolina, in regular session convened on the <u>8th</u> day of <u>March</u>, 19 <u>90</u>, the reference having been made in Minute Book <u>95</u>, at page \_\_\_\_\_. and recorded in full in Ordinance Book <u>38</u>, Page(s) 415-416.

> Pat Sharkey City Clerk



APPROVED BY CITY COUNCIL 417 3 90

DATE

ORDINANCE NO. 2850-Z CITY ZONE CHANGE

Petition No. 89-104 Charlotte-Mecklenburg Planning Commission

ZONING REGULATIONS MAP AMENDMENT NO.

BE IT ORDAINED BY THE CITY COUNCIL OF THE CITY OF CHARLOTTE:

Section 1. That Section 1005 of the City of Charlotte Zoning Ordinance is hereby amended by change from 0-6 and B-1 to R-6 and R-6MF on the Official Zoning Map, City of Charlotte, N.C. the following described property:

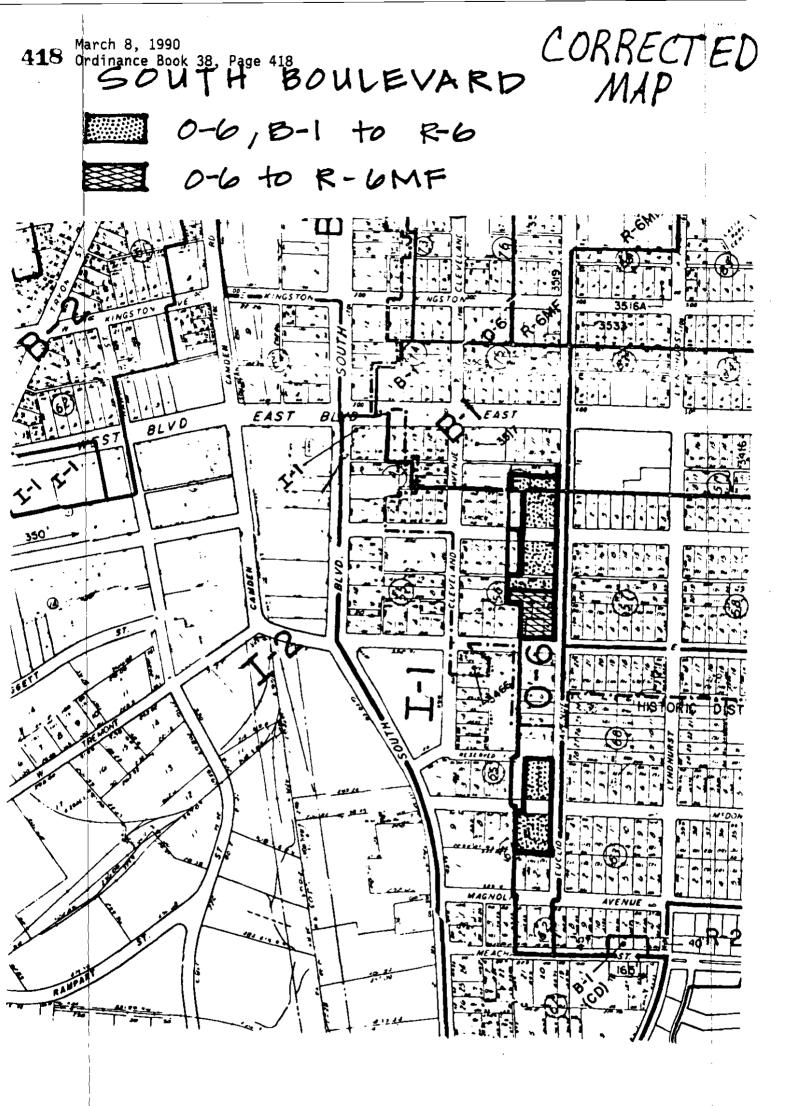
#### . SEE ATTACHED MAP

Section 2. That this ordinance shall become effective upon its adoption.

APPROVED AS TO FORM:


Itemy W. Chelerbill fr. City Attorney


Read, approved and adopted by the City Council of the City of Charlotte, North Carolina, in regular session convened on the 8thday of March \_\_\_\_\_\_, 19 90 , the reference having been made in Minute Book 95 , at page \_\_\_\_\_. and recorded in full i Ordinance Book 38, Page(s) 417-418. \_\_\_\_. and recorded in full in



er en de mense de la company

j čečej





.

# APPROVED BY CITY COUNCIL 421

ORDINANCE NO. 2852-Z

CITY ZONE CHANGE

Petition No. <u>89-106</u> Charlotte-Mecklenburg Planning Commission

ZONING REGULATIONS MAP AMENDMENT NO.

BE IT ORDAINED BY THE CITY COUNCIL OF THE CITY OF CHARLOTTE:

Section 1. That Section 1005 of the City of Charlotte Zoning Ordinance is hereby amended by change from I-1 to 0-6 and B-2 on the Official Zoning Map, City of Charlotte, N.C. the following described property:

DATE

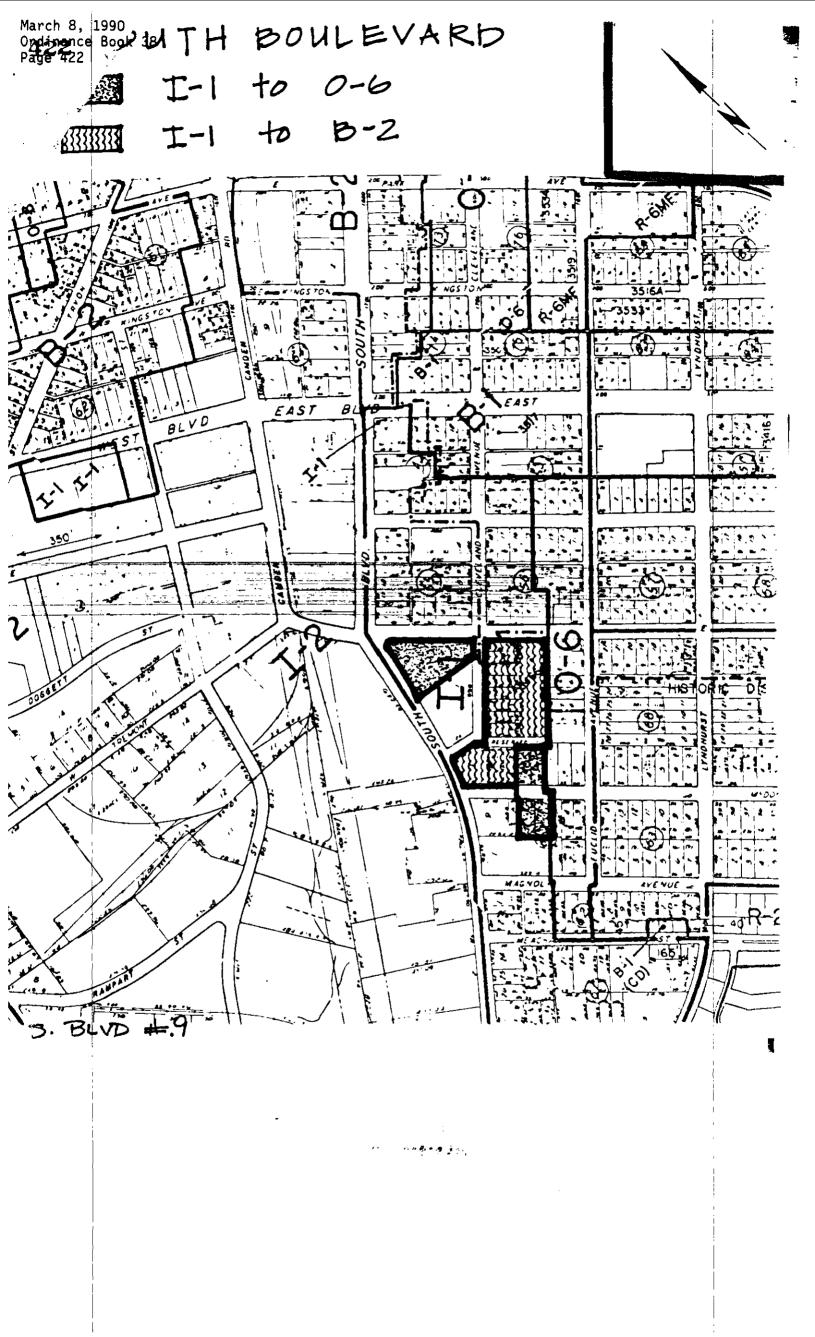
#### . SEE ATTACHED MAP

<u>Section 2.</u> That this ordinance shall become effective upon its adoption.

APPROVED AS TO FORM:

City Attorney

Read, approved and adopted by the City Council of the City of Charlotte, North Carolina, in regular session convened on the <u>8th</u> day of <u>March</u>, 19 <u>90</u>, the reference having been made in Minute Book <u>95</u>, at page \_\_\_\_\_. and recorded in full in Ordinance Book <u>38</u>, Page(s) 421-422.



#### 423 APPROVED BY CITY COUNCI 2

ORDINANCE NO.\_\_\_ 2853-Z

CITY ZONE CHANGE

Petition No. 89-107 Charlotte-Mecklenburg Planning Commission

ZONING REGULATIONS MAP AMENDMENT NO.

BE IT ORDAINED BY THE CITY COUNCIL OF THE CITY OF CHARLOTTE:

Section 1. That Section 1005 of the City of Charlotte Zoning Ordinance is hereby amended by change from I-1 and I-2 to R-6 on the Official Zoning Map, City of Charlotte, N.C. the following described property:

DATE

#### SEE ATTACHED MAP

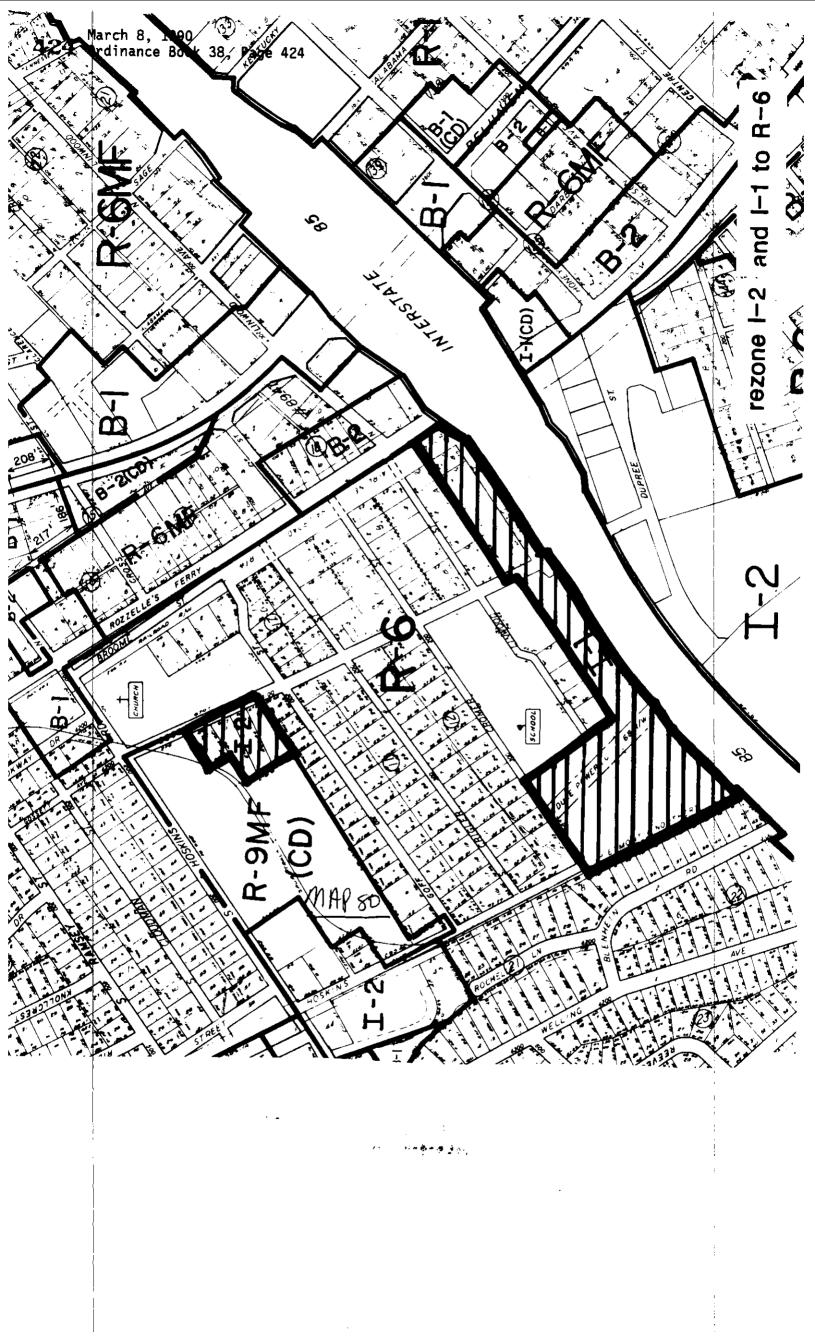
Section 2. That this ordinance shall become effective upon its adoption.

APPROVED AS TO FORM:

Hem W. Clodenhiel .

Read, approved and adopted by the City Council of the City of Charlotte, North Carolina, in regular session convened on the 8th\_ day of <u>March</u>, 19 <u>90</u>, the reference having been made in Minute Book <u>95</u>, at page \_\_\_\_\_. and recorded in full in Ordinance Book <u>38</u>, Page(s) 423-424. \_\_\_\_. and recorded in full in

> Pat Sharkey City Clerk



## APPROVED BY CITY COUNCIL425

DATE 3/8/90

ORDINANCE NO. 2854-Z

CITY ZONE CHANGE

Petition No. <u>89-</u>108 Charlotte-Mecklenburg Planning Commission

ZONING REGULATIONS MAP AMENDMENT NO.

BE IT ORDAINED BY THE CITY COUNCIL OF THE CITY OF CHARLOTTE:

<u>Section 1.</u> That Section 1005 of the City of Charlotte Zoning Ordinance is hereby amended by change from R-6MF and B-2 to R-6 on the Official Zoning Map, City of Charlotte, N.C. the following described property:

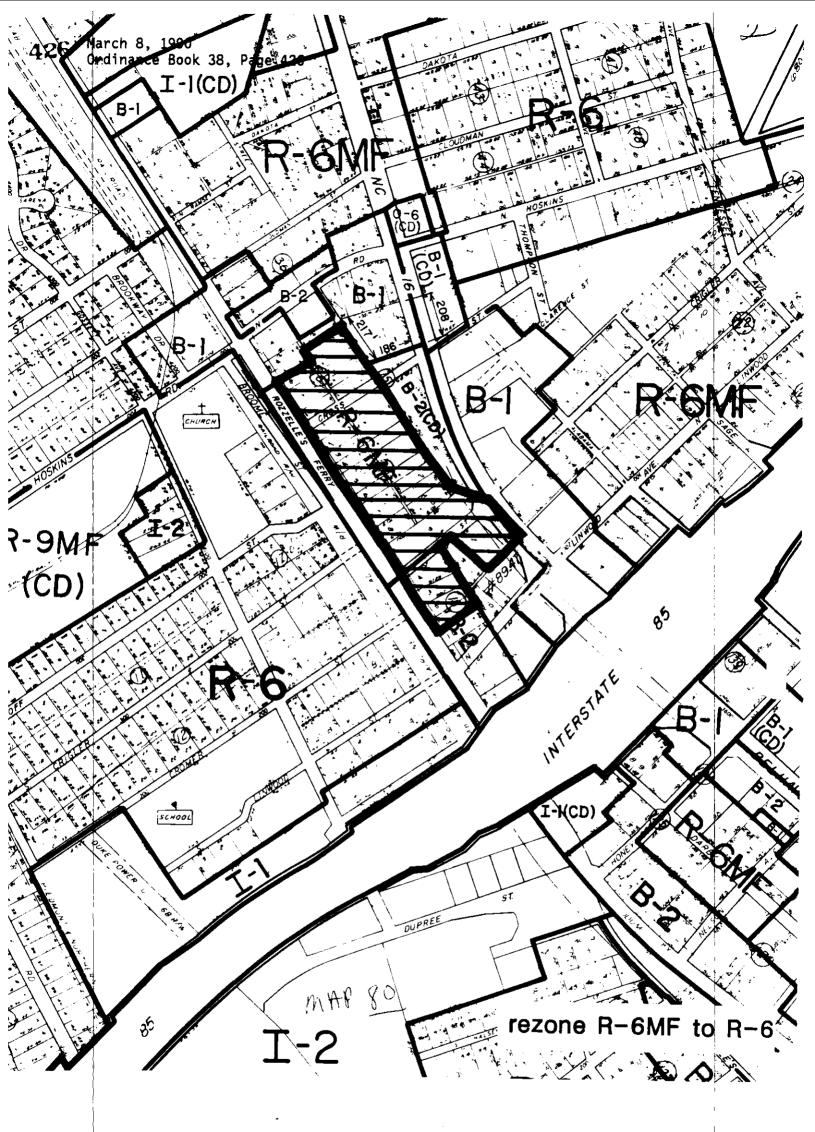
#### . SEE ATTACHED MAP

Section 2. That this ordinance shall become effective upon its adoption.

APPROVED AS TO FORM:

Ifen W. Chileshill fr.

Read, approved and adopted by the City Council of the City of Charlotte, North Carolina, in regular session convened on the <u>8th</u> day of <u>March</u>, 19 <u>90</u>, the reference having been made in Minute Book <u>95</u>, at page \_\_\_\_\_. and recorded in full in Ordinance Book <u>38</u>, Page(s) 425-426.



• • • • • • •

### APPROVED BY CITY COUNCIL 427 DATE $3/8/9^{\circ}$

ORDINANCE NO. 2855-Z

#### CITY ZONE CHANGE

Petition No. <u>89-109</u> Charlotte-Mecklenburg Planning Commission

ZONING REGULATIONS MAP AMENDMENT NO.

BE IT ORDAINED BY THE CITY COUNCIL OF THE CITY OF CHARLOTTE:

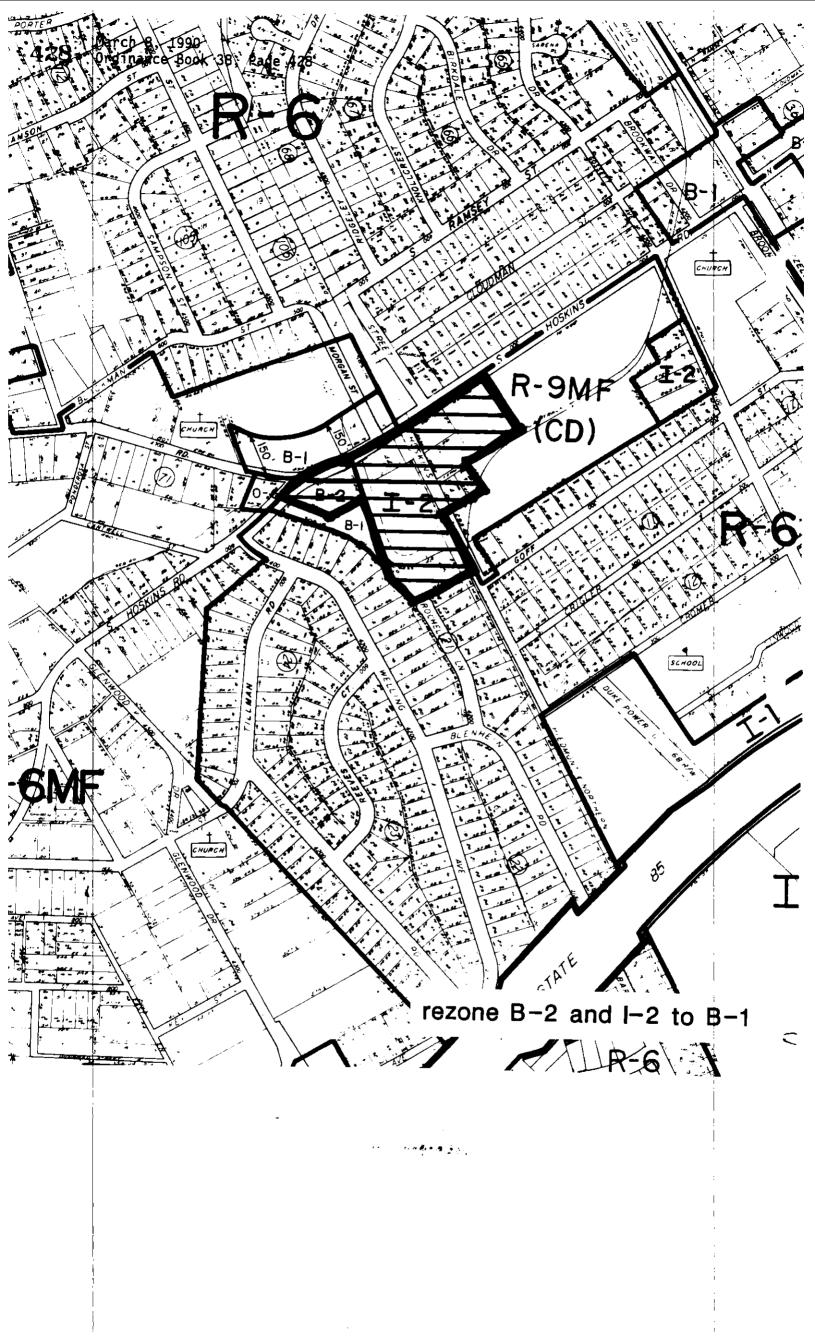
<u>Section 1.</u> That Section 1005 of the City of Charlotte Zoning Ordinance is hereby amended by change from I-2 and B-2 and B-1 on the Official Zoning Map, City of Charlotte, N.C. the following described property:

#### . SEE ATTACHED MAP

<u>Section 2.</u> That this ordinance shall become effective upon its adoption.

APPROVED AS TO FORM:

City Attorney



March 8, 1990 Ordinance Bo <del>o</del> k 38, Page 429	APPROVED BY CITY COUNCILA29	
	DATE 3/8/92	
ORDINANCE NO		
CITY ZONE CHANGE	Detition No. 80 110	

Petition No. <u>89-110</u> Charlotte-Mecklenburg Planning Commission

ZONING REGULATIONS MAP AMENDMENT NO.

Į

BE IT ORDAINED BY THE CITY COUNCIL OF THE CITY OF CHARLOTTE:

Section 1. That Section 1005 of the City of Charlotte Zoning Ordinance is hereby amended by change from I-1 and R-6MF to R-6 on the Official Zoning Map, City of Charlotte, N.C. the following described property:

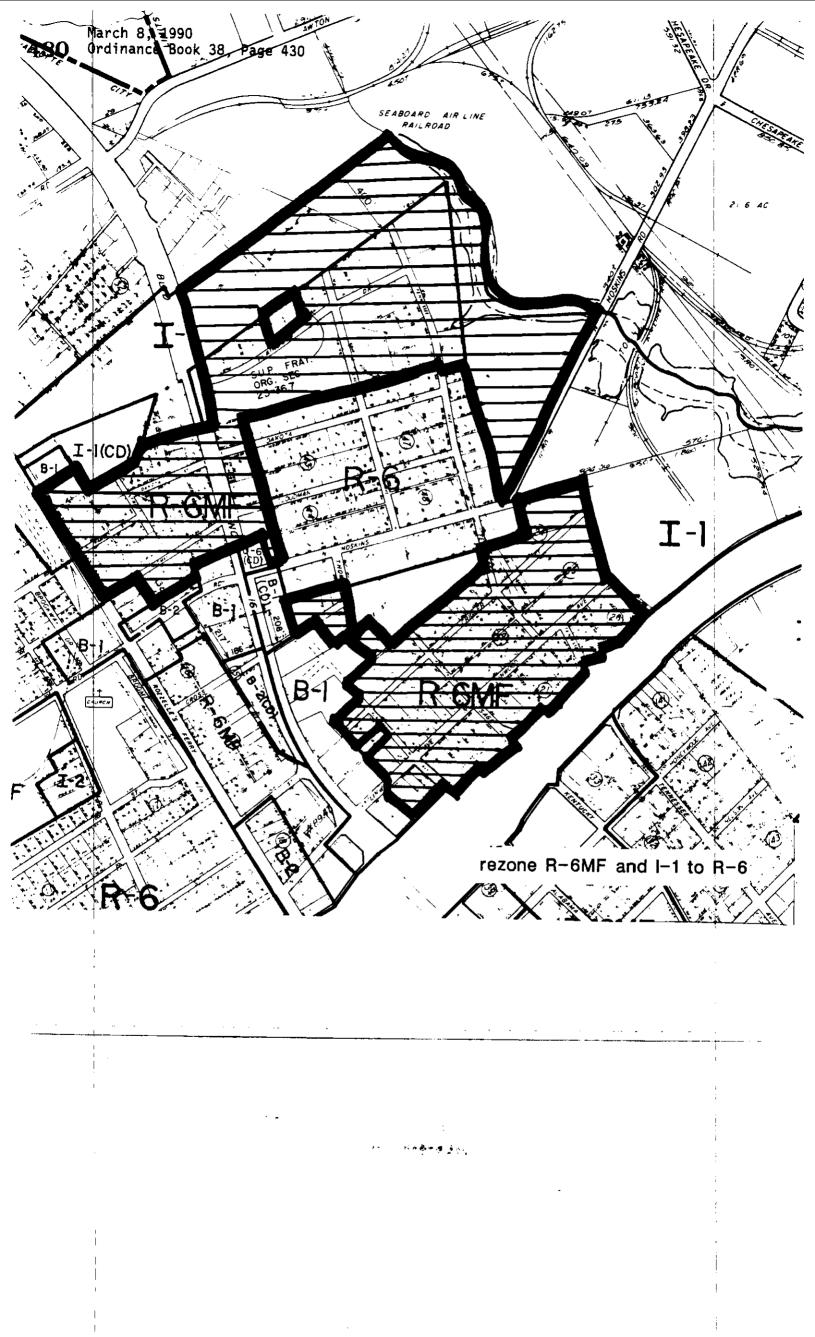
#### . SEE ATTACHED MAP

<u>Section 2.</u> That this ordinance shall become effective upon its adoption.

APPROVED AS TO FORM:

City Attorney

Read, approved and adopted by the City Council of the City of Charlotte, North Carolina, in regular session convened on the <u>8th</u> day of <u>March</u>, 19 <u>90</u>, the reference having been made in Minute Book <u>95</u>, at page \_\_\_\_\_. and recorded in full in Ordinance Book <u>38</u>, Page(s) 429-430.



### APPROVED BY CITY COUNCHES1.

3/8/90

DATE

ORDINANCE NO. 2857-Z

#### CITY ZONE CHANGE

Petition No. <u>89-111</u> Charlotte-Mecklenburg Planning Commission

ZONING REGULATIONS MAP AMENDMENT NO.

BE IT ORDAINED BY THE CITY COUNCIL OF THE CITY OF CHARLOTTE:

<u>Section 1.</u> That Section 1005 of the City of Charlotte Zoning Ordinance is hereby amended by change from I-2 to I-1 on the Official Zoning Map, City of Charlotte, N.C. the following described property:

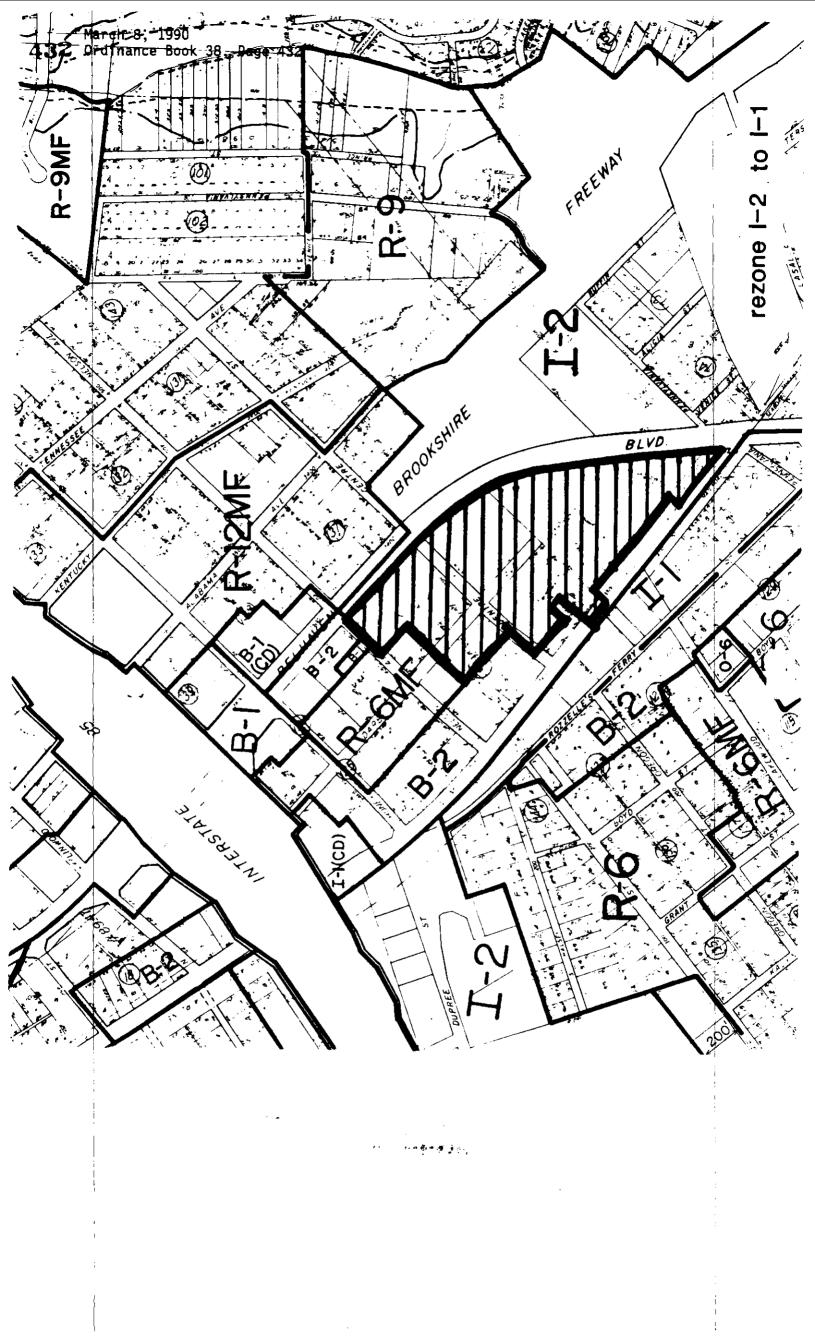
#### SEE ATTACHED MAP

Section 2. That this ordinance shall become effective upon its adoption.

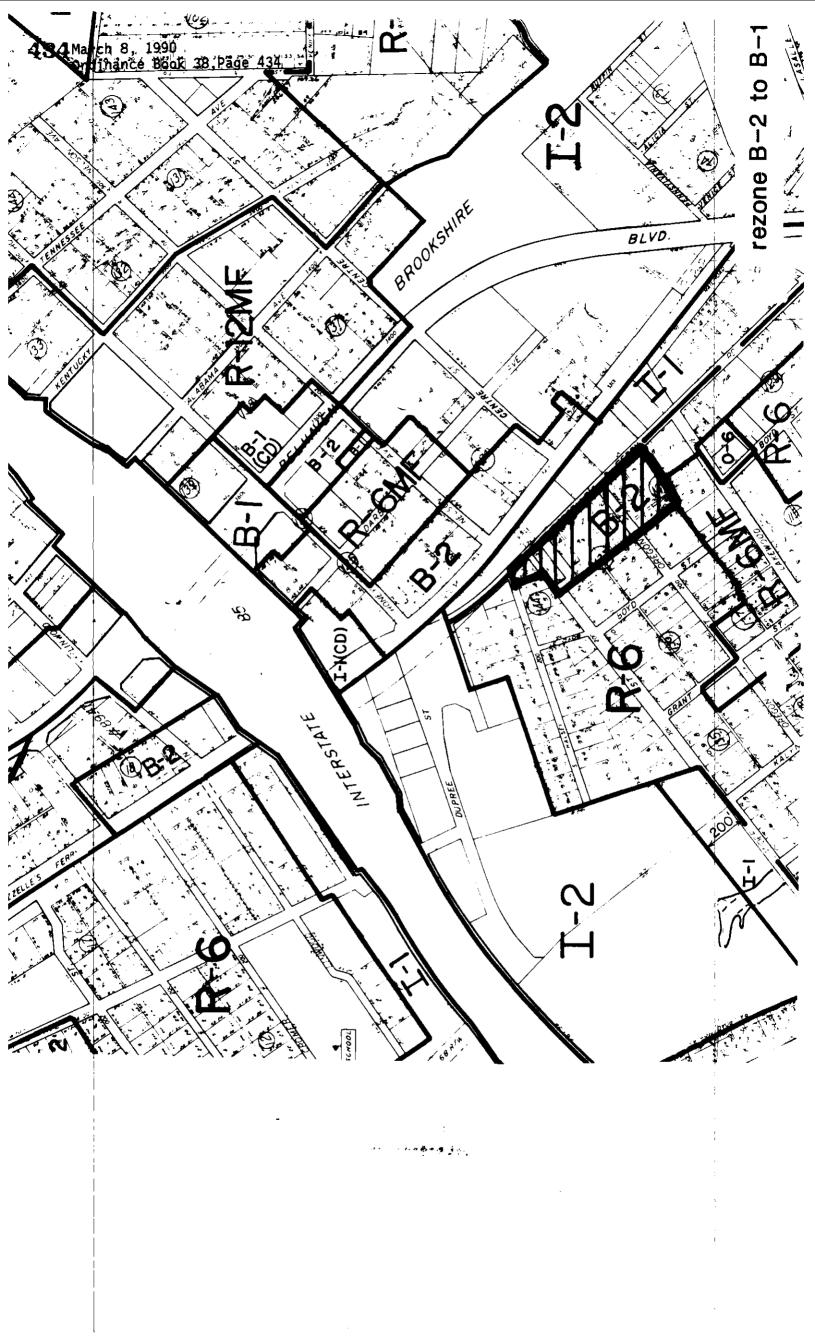
APPROVED AS TO FORM:

1. Cladenhill for. City Attorney

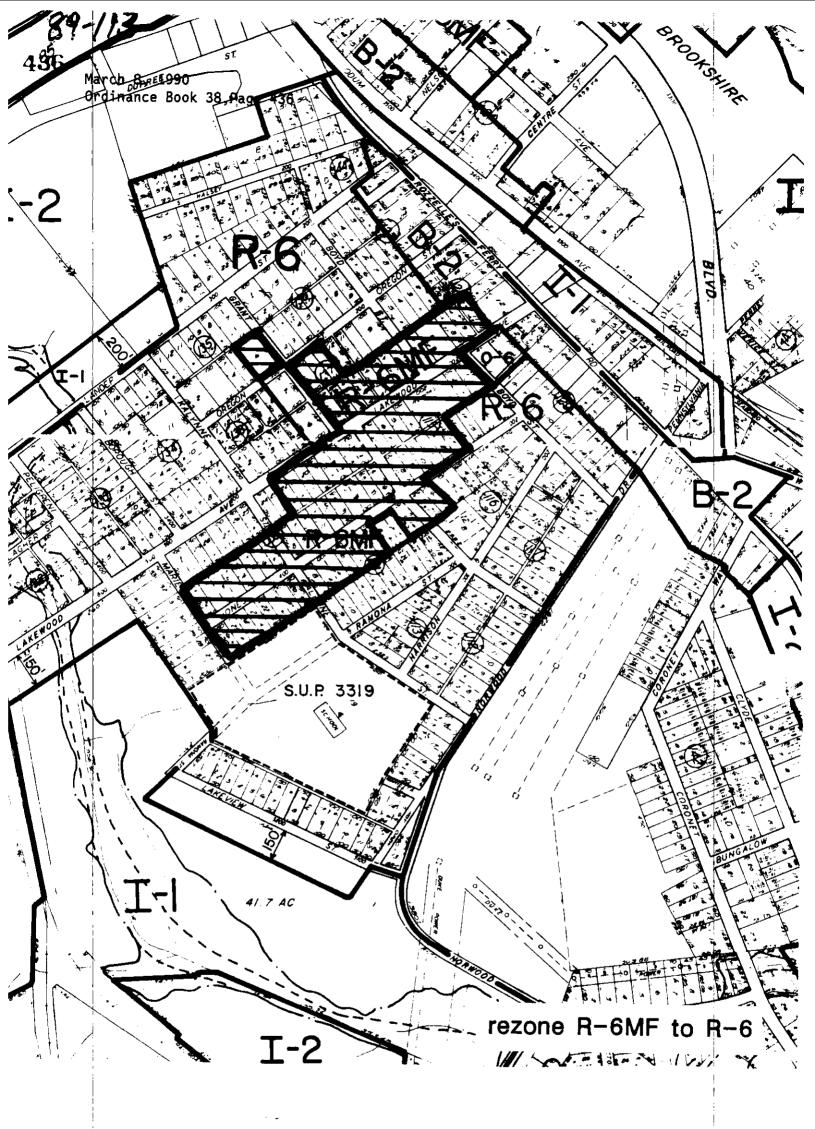
Read, approved and adopted by the City Council of the City of Charlotte, North Carolina, in regular session convened on the <u>8th</u> day of <u>March</u>, 19 <u>90</u>, the reference having been made in Minute Book <u>95</u>, at page \_\_\_\_\_. and recorded in full in Ordinance Book <u>38</u>, Page(s) 431-432.



arch 8, 1990	APPROVED BY CITY COUNCILS
rdinance <del>Bo</del> ok 38, Page 433	DATE 3/8/90
RDINANCE NO. <u>2858-Z</u> CITY ZONE CHANGE	
	Petition No. <u>89-112</u> Charlotte-Mecklenburg Planning Commission
ZONING REGULATIONS MAP AMENDMENT NO	
BE IT ORDAINED BY THE CITY COU	NCIL OF THE CITY OF CHARLOTTE:
Ordinance is hereby amended by	of the City of Charlotte Zoning y change from B-2 to B-1 on the Official N.C. the following described property:
Se.	e attached MAP
Section 2. That this ordinance adoption.	ce shall become effective upon its
APPROVED AS TO FORM:	
Charlotte, North Carolina, in	the City Council of the City of regular session convened on the <u>8th</u> <u>90</u> , the reference having been made
in Minute Book <u>95</u> , at 1 Ordinance Book <u>38</u> , Page(s) 433	page and recorded in full in
	Pat Sharkey City Clerk
	n n n n n n n n n n n n n n n n n n n



APPROVED BY CITY COUNCIL March 8, 1990 DATE Ordinance Book 38, Page 435 3/8/10 ORDINANCE NO. 2859-Z CITY ZONE CHANGE Petition No. 89-113 Charlotte-Mecklenburg Planning Commission ZONING REGULATIONS MAP AMENDMENT NO. BE IT ORDAINED BY THE CITY COUNCIL OF THE CITY OF CHARLOTTE: Section 1. That Section 1005 of the City of Charlotte Zoning Ordinance is hereby amended by change from R-6MF to R-6 on the Official Zoning Map, City of Charlotte, N.C. the following described property: . SEE ATTACHED MAP Section 2. That this ordinance shall become effective upon its adoption. APPROVED AS TO FORM: Henry W. Claderhelp. City Attorney Read, approved and adopted by the City Council of the City of Charlotte, North Carolina, in regular session convened on the 8th day of <u>March</u>, 19 <u>90</u>, the reference having been made in Minute Book <u>95</u>, at page \_\_\_\_\_. and recorded in full in \_\_\_\_. and recorded in full in Ordinance Book 38, Page(s) 435-436. Pat Sharkey City Clerk . . 



### APPROVED BY CITY COUNCIL437

DATE 3/8/90

ORDINANCE NO. 2860-Z CITY ZONE CHANGE

> Petition No. <u>89-114</u> Charlotte-Mecklenburg Planning Commission

ZONING REGULATIONS MAP AMENDMENT NO.

BE IT ORDAINED BY THE CITY COUNCIL OF THE CITY OF CHARLOTTE:

<u>Section 1.</u> That Section 1005 of the City of Charlotte Zoning Ordinance is hereby amended by change from R-6MF to R-6 on the Official Zoning Map, City of Charlotte, N.C. the following described property:

#### . SEE ATTACHED MAP

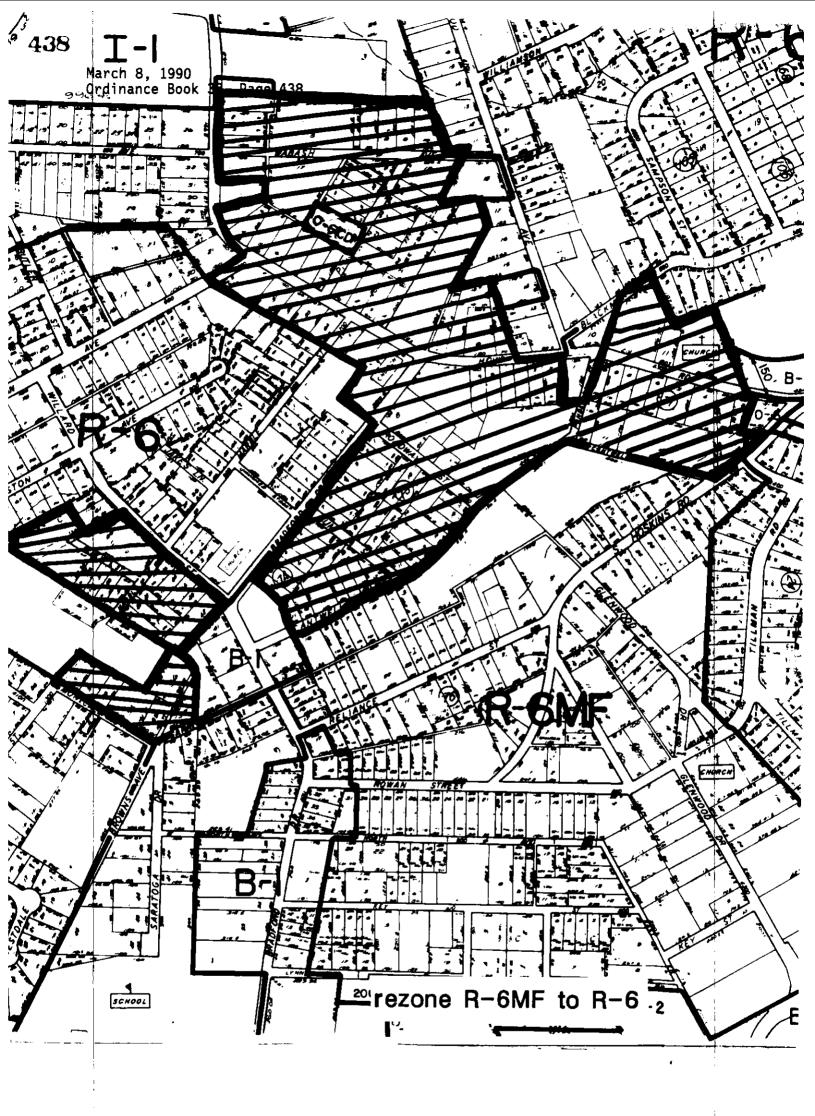
Section 2. That this ordinance shall become effective upon its adoption.

APPROVED AS TO FORM:

Henry W. Chaleslie fr. City Attorney

. .

Read, approved and adopted by the City Council of the City of Charlotte, North Carolina, in regular session convened on the <u>8th</u> day of <u>March</u>, 19 <u>90</u>, the reference having been made in Minute Book <u>95</u>, at page \_\_\_\_\_. and recorded in full in Ordinance Book 38, Page(s) 437-438.



. .

194**4 - 4** (194

ļ

.

### APPROVED BY CITY COUNCIL 439 DATE 3/8/90

ORDINANCE NO. 2861-Z

CITY ZONE CHANGE

Petition No. <u>89-115</u> Charlotte-Mecklenburg Planning Commission

ZONING REGULATIONS MAP AMENDMENT NO.

BE IT ORDAINED BY THE CITY COUNCIL OF THE CITY OF CHARLOTTE:

<u>Section 1.</u> That Section 1005 of the City of Charlotte Zoning Ordinance is hereby amended by change from R-6MF and B-1 to R-6 on the Official Zoning Map, City of Charlotte, N.C. the following described property:

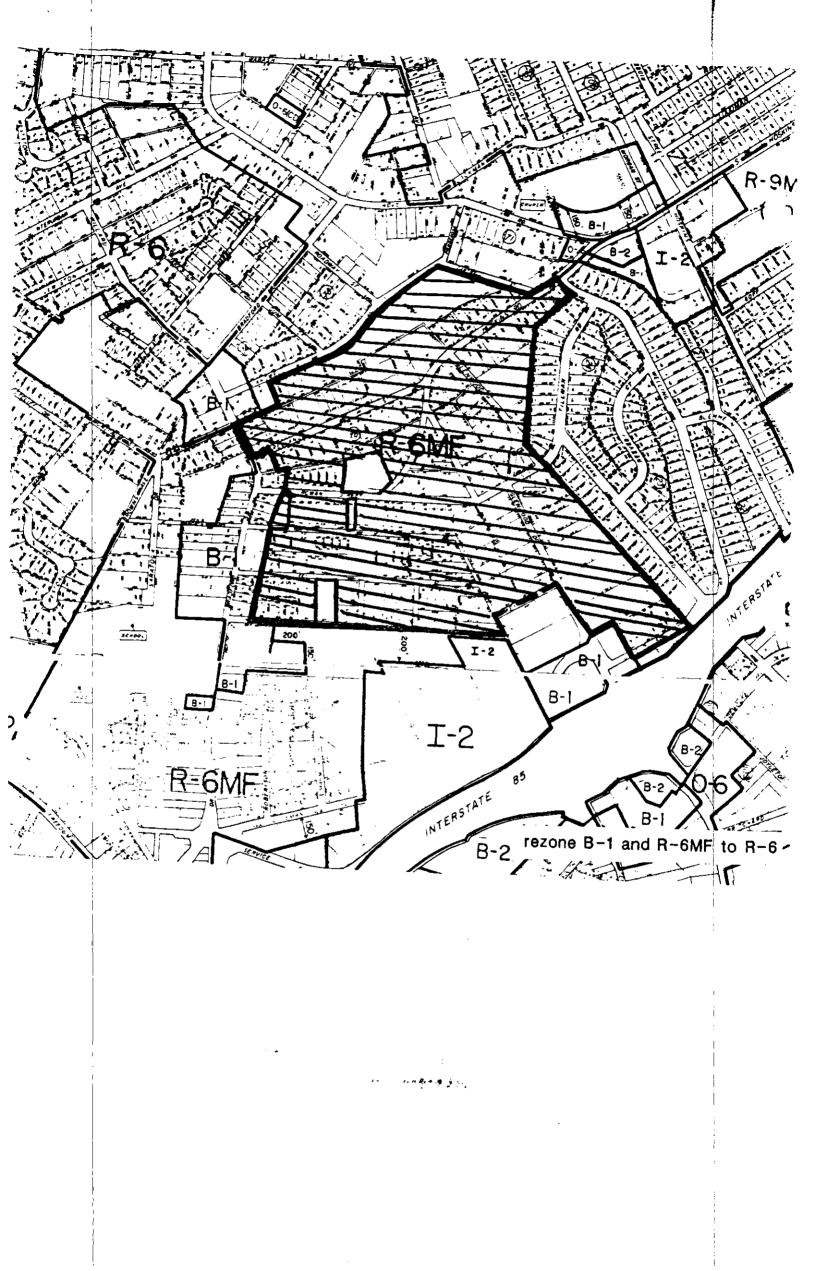
. SEE ATTACHED MAP

<u>Section 2.</u> That this ordinance shall become effective upon its adoption.

APPROVED AS TO FORM:

City Attorney

Read, approved and adopted by the City Council of the City of Charlotte, North Carolina, in regular session convened on the <u>8th</u> day of <u>March</u>, 19 <u>90</u>, the reference having been made in Minute Book <u>95</u>, at page \_\_\_\_\_. and recorded in full in Ordinance Book <u>38</u>, Pages 439-440.



Ordinance Book 38, Page 441 441 ORDINANCE NO. 2862-X AN ORDINANCE TO AMEND ORDINANCE NO. 2648-X, THE 1989-90 BUDGET ORDINANCE, TO CREATE A NEW ANIMAL CONTROL DEPARTMENT AND SOLID WASTE DEPARTMENT; TRANFER STREET MAINTENANCE TO THE CITY DEPARTMENT OF TRANSPORTATION; AND TO TRANSFER THE TRYON STREET MALL COORDINATOR TO THE ECONOMIC DEVELOPMENT DEPARTMENT. BE IT ORDAINED by the City Council of the City of Charlotte, North Carolina; That the sum of \$25,490,010 is hereby Section 1. estimated to be available from the following sources: Source Amount **Operations** Department Sanitation Division (508.00) \$13,017,284 Special Services Division (514.00) 2,474,090 Community Improvement (519.00) 579,384 **Operations Administration** (520.00) 713,035 Animal Control (404.00) 2,132,377 Street Maintenance (513.00) <u>6,57</u>3,840 Total \$25,490,010 That the sum of \$25,490,010 is hereby Section 2. appropriated to the following accounts: Source Amount Solid Waste Department (599.00) \$16,707,255 23,249 Economic Development Dept. (116.00) Animal Control Department (404.00) 2,185,666 Department of Transportation(522.99) Street Maintenance 6,573,840 Total \$25,490,010 Section 3. All ordinances or parts of ordinances in conflict herewith are hereby repealed. <u>Section 4</u>. This ordinance shall become effective upon its adoption. Approved as to form: Henry W. Chlecief.

ad, approved and adopted by the City Council of the City of Charlotte, North rolina, in regular session convened on the 12th day of March, 1990, the reference having an made in Minute Book 95, and is recorded in full in Ordinance Book 38, at page(s) 441.