> RESOLUTION CLOSING A PORTION OF <u>KENSTEAD CIRCLE</u> LOCATED BETWEEN MT. HOLLY ROAD AND THE INTERSECTION OF MT. HOLLY AND TOM SADLER ROADS IN THE CITY OF CHARLOTTE, MECKLENBURG COUNTY, NORTH CAROLINA

WHEREAS, pursuant to the provisions of N.C.G.S.  $^{\parallel}$  160A-299, the City Council has caused to be published a Resolution of Intent to Close a portion of Kenstead Circle which calls for a public hearing on the question;

WHEREAS, a copy of the Resolution of Intent to Close a portion of Kenstead Circle was sent by registered or certified mail to all owners of property adjoining Kenstead Circle and a notice of the closing and public hearing was prominently posted in at least two places along Kenstead Circle, all as required by N.C.G.S. J 160A-299;

WHEREAS, the public hearing was held on the <u>28th</u> day of <u>March</u>, 1988, and City Council determined that the closing of a portion of Kenstead Circle is not contrary to the public interest, and that no individual, firm, or corporation owning property in the vicinity thereof will be deprived of reasonable means of ingress and egress to his or its property;

NOW, THEREFORE, BE IT RESOLVED by the City Council of the City of Charlotte, North Carolina, at its regularly assembled meeting of <u>March 28</u>, 1988, that the Council hereby orders the closing of a portion of Kenstead Circle in the City of Charlotte, Mecklenburg County, North Carolina, as described below:

> BEGINNING at point in the northerly margin of the right-of-way of Mt. Holly Road (S.R. 1784), said point being 30.07 feet from the centerline of Mt. Holly Road and also being the beginning point of the centerline of Kenstead Circle (S.R. 1765); running thence with the centerline of Kenstead Circle as it now exists, and including the 7.5 feet of pavement on either side of the Kenstead Circle right-of-way centerline, N. 17-48-42 W. 86.87 feet to a point; thence N. 22-16-54 W. 74.98 feet to a point; thence N. 26-17-12 W. 25.0 feet to a point; thence N. 32-53-12 W. 25.0 feet to a point; thence N. 48-56-18 W. 25.0 feet to a point; thence N. 70-51-18 W. 25.0 feet to a point; thence N. 87-26-24 W. 25.0 feet to a point; thence N. 87-26-24 W. 25.0

Paw Creek Church Resolution

Page 1

. \*

feet to a point; thence S. 85-38-12 W. 102.60 feet to a point; thence S. 82-46-24 W. 58.19 feet to a point in the westerly boundary of the property conveyed to Trustees of Paw Creek Presbyterian Church by deeds recorded in Book 25 at Page 23 and Book 25 at Page 25 in the Mecklenburg County Public Registry, all as shown on survey of Glenn M. Cathey, N.C.R.L.S., dated September 27, 1986, and revised April 27, 1987.

BE IT FURTHER RESOLVED that a certified copy of this Resolution be filed in the Office of the Register of Deeds for Mecklenburg County, North Carolina.

#### CERTIFICATION

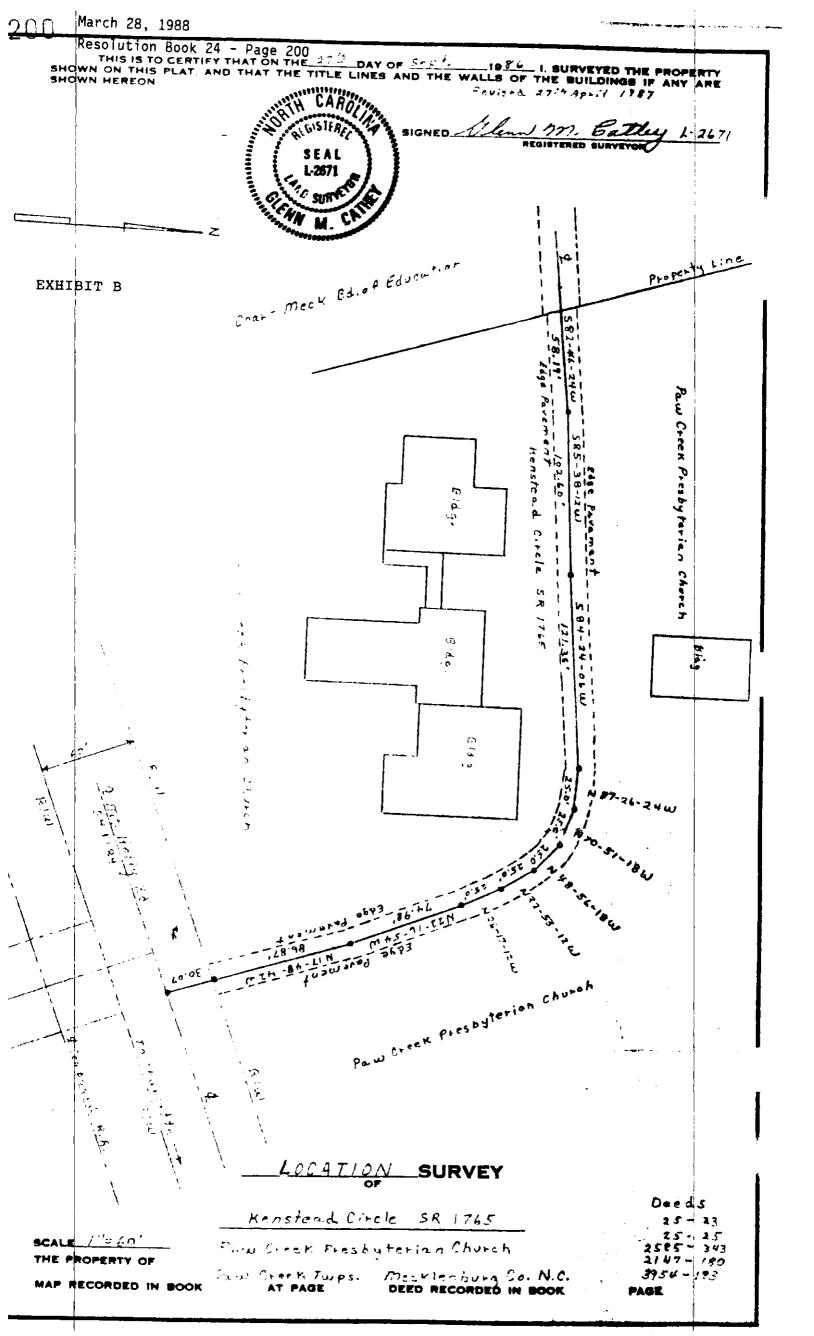
I, Pat Sharkey, City Clerk of the City of Charlotte, North Carolina, do hereby certify that the foregoing is a true and exact copy of a Resolution adopted by the City Council of the City of Charlotte, North Carolina, in regular session convened on the <u>28th</u> day of <u>March</u>, 1988, the reference having been made in Minute Book <u>90</u>, page \_\_\_\_, and recorded in full in Resolution Book <u>24</u>, page <u>198</u>.

This the 29th day of March \_\_\_\_, 1988.

Pat Sharkey, City Clerk

Paw Creek Church Resolution

Page 2



ç

RESOLUTION CLOSING A PORTION OF TEMPLETON AVENUE LOCATED ON THE WEST SIDE OF SOUTH BOULEVARD BETWEEN EAST PALMER STREET AND ARLINGTON AVENUE IN THE CITY OF CHARLOTTE, MECKLENBURG COUNTY, NORTH CAROLINA

WHEREAS, pursuant to the provisions of Chapter 160A-299 of the General Statutes of th Carolina, the City Council has caused to be published a Resolution of Intent to Close portion of Templeton Avenue which calls for a public hearing on the question; and

WHEREAS, the petitioner has caused a copy of the Resolution of Intent to Close a portion of Templeton Avenue to be sent by registered or certified mail to all owners of property adjoining the said street (or portion thereof), and prominently posted a notice of the closing and public hearing in at least two places along Templeton Avenue, all as required by G.S.

WHEREAS, the public hearing was held on the <u>28th</u> day of <u>March</u> 19<u>88</u>, and City Council determined that the closing of a portion of Templeton Avenue is not contrary to the public interest, and that no individual, firm or corporation owning property in the inity thereof will be deprived of reasonable means of ingress and egress to his or its irty.

NOW, THEREFORE, BE IT RESOLVED, by the City Council of the City of Charlotte, North olina at its regularly assembled meeting of <u>March 28</u>, 19<u>88</u>, that the Council mereby orders the closing of a portion of Templeton Avenue in the City of Charlotte, Mecklenburg County, North Carolina, as described below:

BEGINNING at an existing iron pin in the northwesterly margin of the right-of-way of South Boulevard, said existing iron pin marking the most easterly corner of the property conveyed Light Fixtures, Inc. by Deed from Stegall Security & Protective Services, Inc., recorded the Mecklenburg Public Registry in Deed Book 5466, at Page 715; thence, with the south-exterly margin of the right-of-way of Templeton Avenue, N.33-23-23W. 149.79 feet to an existing iron pin, marking the most westerly point of the present terminus of Templeton Avenue; thence with two (2) will be the property conveyed to Light Fixtures, Inc. by Deed from Simpson Electric Company. Inc., recorded in the Mecklenburg Public Registry in Deed Book 3867, at Page 117, as follows: (1) with the present terminus of Templeton Avenue, N.58-56-36E. 57.48 feet to a point; and (2) with the northeasterly margin of the right-of-way of South Boulevard; thence with the northwesterly margin of the right-of-way of South Boulevard; thence with the northwesterly margin of the right-of-way of South Boulevard; thence with the northwesterly margin of the right-of-way of South Boulevard; thence with the northwesterly margin of the right-of-way of South Boulevard; thence with the northwesterly margin of the right-of-way of South Boulevard; S.48-49-30W. 59.33 feet to the point or place of BEGINNING, intaining 8,404.1 square feet or 0.193 acre, all as shown on blueprint of map, dated ber 22, 1987, by R. B. Pharr & Associates (R. B. Pharr, N.C.R.L.S.), reference to which wereby made.

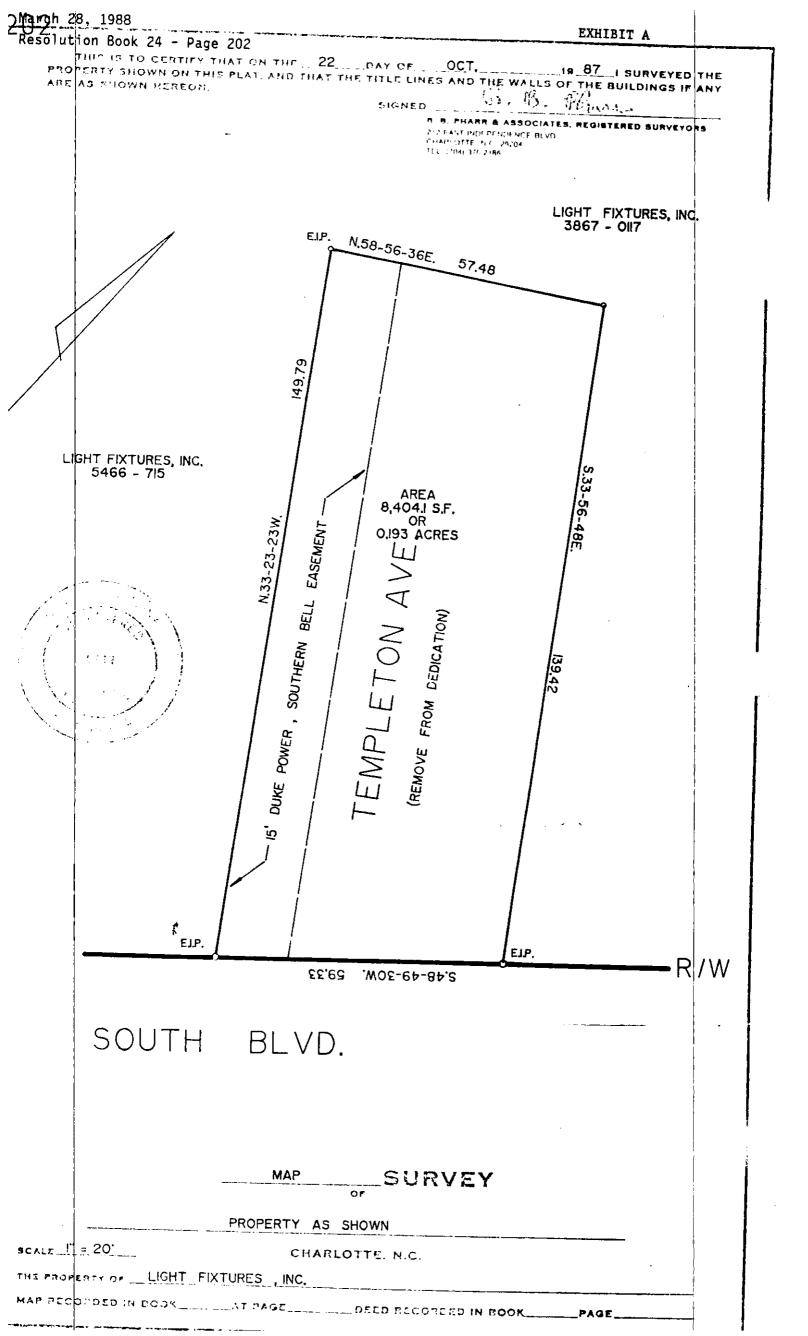
BE IT FURTHER RESOLVED that a certified copy of this Resolution be filed in the Office of the Register of Deeds for Mecklenburg County, North Carolina.

## CERTIFICATION

I, Pat Sharkey, City Clerk of the City of Charlotte, North Carolina, do hereby certify that the foregoing is a true and exact copy of a Resolution adopted by the City Council of the City of Charlotte, North Carolina, in regular session convened on the <u>28th</u> day of "arch \_\_\_\_\_\_, 19 88, the reference having been made in Minute Book 90 \_, Page \_\_\_\_, recorded in full in Resolution Book <u>24 \_\_\_\_\_</u>, Page <u>201</u>.

WITNESS my hand and the corporate seal of the City of Charlotte, North Carolina, ais the 29th day of March, 1988.

Pat Sharkey, City Clerk



¢

ç

RESOLUTION DECLARING AN INTENT TO ABANDON AND CLOSE WALLACE AVENUE OR PORTION THEREOF LOCATED BETWEEN DELTA ROAD AND LAWERENCE ORR ROAD IN THE CITY OF CHARLOTTE, MECKLENBURG COUNTY, NORTH CAROLINA.

WHEREAS, Four Seasons Homeowners Association has filed a petition to close WALLACE AVENUE in the City of Charlotte; and

WHEREAS, WALLACE AVENUE petitioned to be closed lies between DELTA ROAD and LAWRENCE ORR ROAD in east Charlotte as shown on a map marked "Exhibit A", and is more clearly described by metes and bounds in a document marked "Exhibit B", both of which are available for inspection in the office of the City Clerk, City Hall, Charlotte, North Carolina.

WHEREAS, the procedure for closing streets and alleys as outlined in North Carolina General Statutes, Section 160A-299, requires that the Council first adopt a resolution declaring its intent to close the street and calling a public hearing on the question, said Statute further requires that the resolution shall be published once a week for two successive weeks prior to the hearing, and a copy thereof be sent by registered or certified mail to all owners of property adjoining the street as shown on the county tax records, and a notice of the closing and public hearing shall be prominently posted in at least two places along said street, and

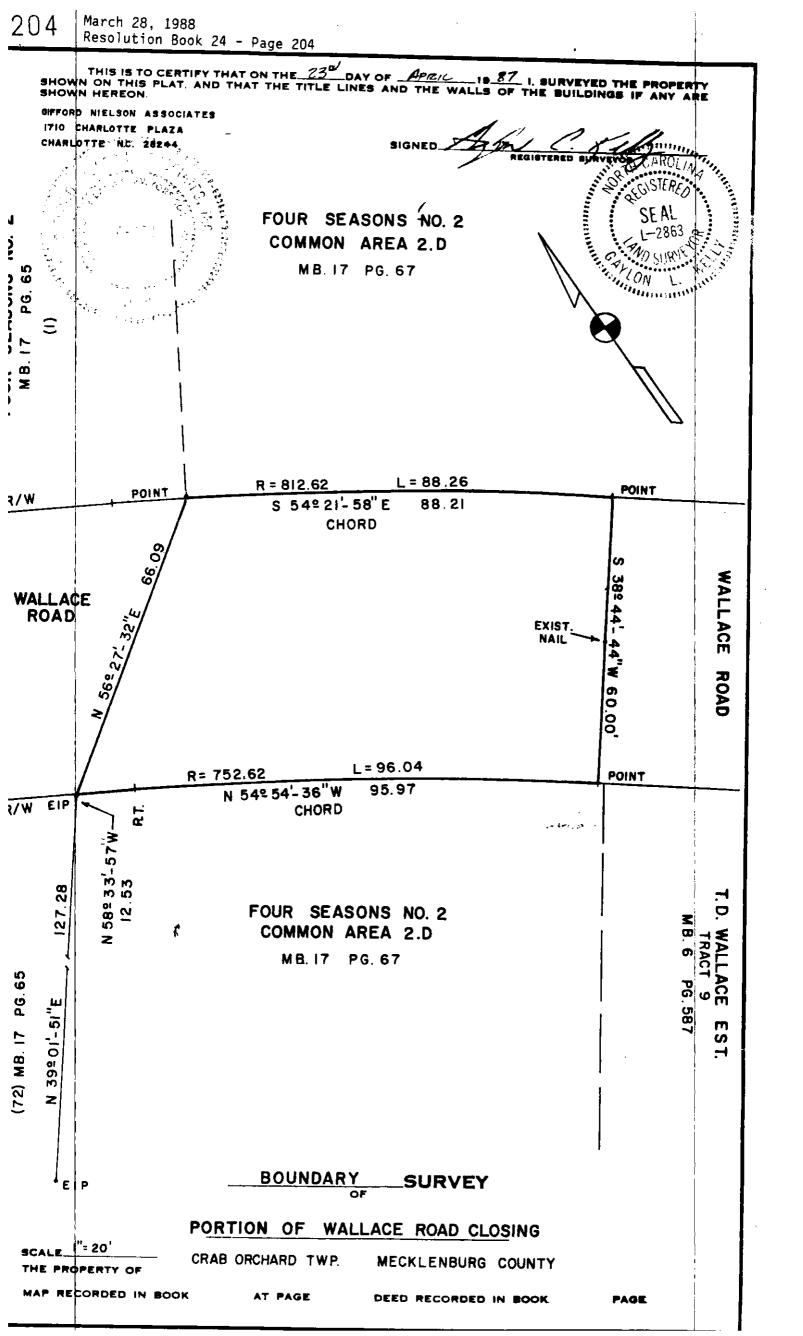
NOW, THEREFORE, BE IT RESOLVED by the City Council of the City of Charlotte, at its regularly scheduled session of <u>March 28</u>, 1988, that it intends to close <u>WALLACE AVENUE</u> lying between <u>DELTA ROAD</u> and <u>LAWRENCE ORR ROAD</u>, said street (or portion thereof) being more particularly described on a map and by a metes and bounds description available for inspection in trace ty Clerks office, and hereby calls a public hearing on the question to be held at 3:00 p.m., on <u>Monday</u>, the <u>25th</u> day of <u>April</u>, 1988, at <u>City Hall</u>. The City Clerk is hereby directed to publish a copy of this resolution in the Mecklenburg Times once a week for two successive weeks next preceding the date fixed here for such a hearing, as required by N.C.G.S. 160A-299.

#### CERTIFICATION

I, Pat Sharkey, City Clerk of the City of Charlotte, North Carolina, do hereby certify that the foregoing is a true and exact copy of a Resolution adopted by the City Council of the City of Charlotte, North Carolina, in regular session convened on the 28th day of March, 1988, the reference having been made in Minute Book 90, and is recorded in full in Resolution Book 24, at page(s) 203-204.

WITNESS my hand and the corporate seal of the City of Charlotte, North Carolina, this the 29th day of March, 1988.

Pat Sharkey, City Clerk



## ABONDONMENT OF RIGHT OF WAY OF A PORTION OF WALLACE AVENUE

Beginning at a point on the northerly right of way margin of Wallace Avenue; said point being approximately 210 feet from its intersection with Lawrence Orr Road; thence in a northerly direction with the arc of a circular curve to the left having a radius of 812.62 feet, an arc distance of 88.26 feet to a point; said point being located along the northerly right of way margin of Wallace Avenue; thence with a new line S. 38-44-44 W., 60.00 feet to a point, said point being located along the southerly right of way margin of Wallace Avenue; thence in a northerly direction\*\*with the arc of a circular curve to the left having a radius of 752.62 feet, an arc distance of 96.04 feet to a point; said point being located along the southerly right of way margin of Wallace Avenue; thence N. 58-33-57 W., 12.53 feet to a point; thence with a new line

N, 56-27-32 E., 66.09 feet to a point; to the point and place of beginning; all as shown on a map located in the Mecklenburg County Register of Deeds Office in Map Book 17 at page 65 dated July, 1972 and Map Book 17 at page 67 dated August, 1972 and Map Book 6 at page 587 dated August, 1951.

#### RESOLUTION DECLARING AN INTENT TO MAKE STORM DRAINAGE IMPROVEMENTS IN THE MONTIBELLO SUBDIVISION IN THE CITY OF CHARLOTTE, MECKLENBURG COUNTY, NORTH CAROLINA

WHEREAS, Robb W. Rowe has filed a Petition to make storm drainage improvements in the Montibello Subdivision in the City of Charlotte; and

WHEREAS, the storm drainage improvements shall be made within the right of way and on private property in or near the 3500 block of Broadfield Road to the 3500 block of Foxridge Road, the 3400 block of Foxridge Road, 4700-4800 blocks of McAlpine Farm Road, the 5100 block of McAlpine Farm Road, the 4800-4900 blocks of Montibello Drive, and the 5000 block of Sentinel Post Road, as shown on the maps marked "Exhibit A" which are available for inspection in the Office of the City Clerk, City Hall, Charlotte, North Carolina; and

WHEREAS, one-fifth of the cost of the storm drainage improvements constructed in accordance with City standards, of a character, size, type and material to be determined by the City and including grading or regrading, exclusive of the cost incurred in maintained street rights of way and the share of railroads (if any) and the State of North Carolina (if any) be assessed upon the lots and parcels of land in the drainage basin as authorized by N.C.G.S. 160A-218 and listed on the preliminary assessment roll marked "Exhibit B" which is available for inspection in the office of the City Clerk, City Hall, Charlotte, North Carolina; and

WHEREAS, the final assessments, based on the actual total cost of constructing the improvements or the cost estimated by the City Engineer at the time of City Council approval, whichever is less, and published by the Mecklenburg County Tax Collector, may be paid without interest within 30 days of the publication, or in ten annual installments accruing 8% interest on the unpaid balance, due and payable each year on the date property taxes are due; and

WHEREAS, the procedure for making storm drainage improvements as outlined in North Carolina General Statutes, Section 160A-223, requires that City Council first adopt a resolution declaring its intent to make the improvements and calling a public hearing on the matter; said statute further requires that the resolution shall be published at least 10 days prior to the hearing, and copy thereof be sent by registered or certified mail to all owners of property subject to assessment as shown on the County tax records.

NOW, THEREFORE, BE IT RESOLVED by the City Council of the City of Charlotte, North Carolina at its regularly assembled meeting of March 28, 1988, that it intends to make storm drainage improvements in the Montibello Subdivision, said location being more particularly described on a map available for inspection in the City Clerk's office, and hereby calls a public hearing on the matter to be held at 3:00 p.m. on Monday, the 25th of April, 1988 in City Hall. The City Clerk is hereby directed to publish a copy of this Resolution in the Mecklenburg Times at least 10 days preceding the date fixed here for such hearing, as required by N.C.G.S. 160A-223.

Approved as to Form:

Henry W. Clasterhill fr.

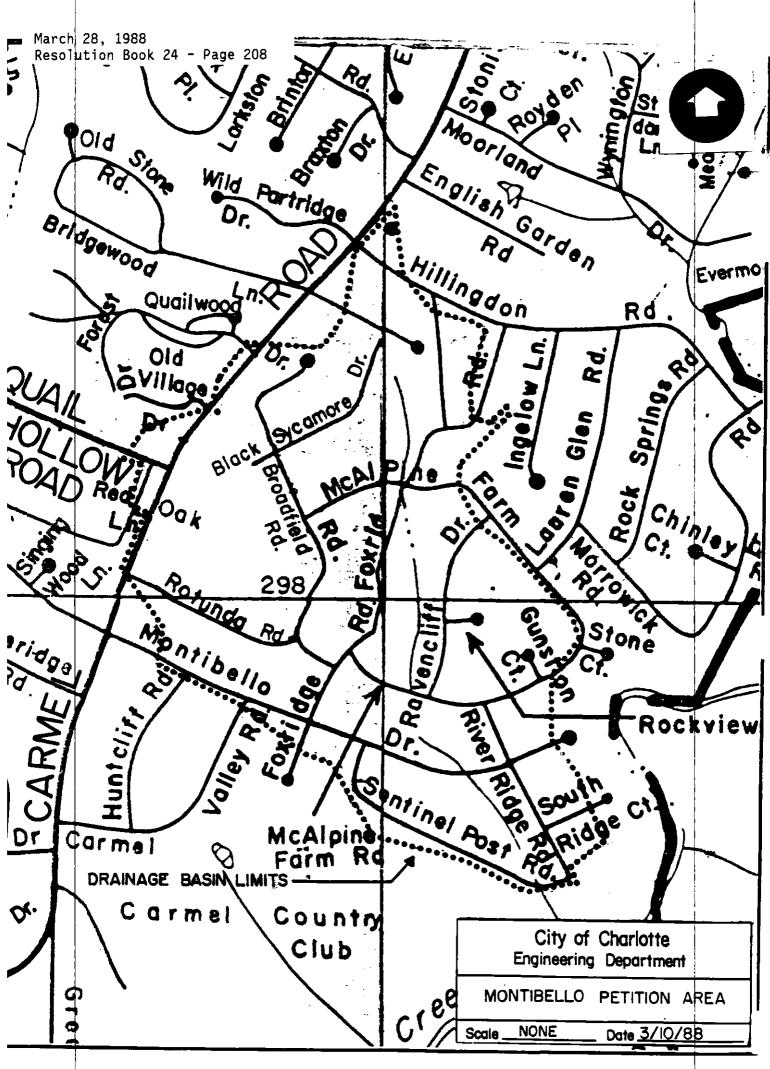
# CERTIFICATION

I, Pat Sharkey. City Clerk of the City of Charlotte, North Carolina, do hereby certify that a foregoing is a true and exact copy of a Resolution adopted by the City council of the City of Charlotte, North Carolina, in regular session convened on the 28th day of <u>March</u>, 1988, the reference having been made in Minute Book <u>90</u>, Page \_\_\_\_, and recorded in full in Resolution Book <u>24</u>, Page <u>206</u>.

WITNESS my hand and the corporate seal of the City of Charlotte, North Carolina, the the 29th day of <u>March</u>, 1988.

Pat Sharkey, City Clerk

kf



#### RESOLUTION DECLARING AN INTENT TO MAKE STORM DRAINAGE IMPROVEMENTS IN THE LAKEVIEW COMMUNITY IN THE CITY OF CHARLOTTE, MECKLENBURG COUNTY, NORTH CAROLINA

WHEREAS, Stephen G. Cornwell has filed a Petition to make storm drainage improvements in the Lakeview Community in the City of Charlotte; and

WHEREAS, the storm drainage improvements shall be made within the right of way and on private property in or near the 3300 block of Boyd Street, 300 block of Jones Street, 100-200 blocks of Lakewood Avenue, 3200 block of Grant Street, 300 block of Ramona Street, and 3100-3200 blocks of Kalynne Street as shown on a map marked "Exhibit A" which is available for inspection in the Office of the City Clerk, City Hall, Charlotte, North Carolina; and

WHEREAS, one-fifth of the cost of the storm drainage improvements constructed in accordance with City standards, of a character, size, type and material to be determined by the City and including grading or regrading, exclusive of the cost incurred in maintained street rights of way and the share of railroads (if any) and the State of North Carolina (if any) be assessed upon the lots and parcels of land in the drainage basin as authorized by N.C.G.S. 160A-218 and listed on the preliminary assessment roll marked "Exhibit B" which is available for inspection in the office of the City Clerk, City Hall, Charlotte, North Carolina; and

WHEREAS, the final assessments, based on the actual total cost of constructing the improvements or the cost estimated by the City Engineer at the time of City Council approval, whichever is less, and published by the Mecklenburg County Tax Collector, may be paid without interest within 30 days of the publication, or in ten annual installments accruing 8% interest on the unpaid balance, due and payable each year on the date property taxes are due; and

WHEREAS, the procedure for making storm drainage improvements as outlined in North Carolina General Statutes, Section 160A-223, requires that City Council first adopt a resolution declaring its intent to make the improvements and calling a public hearing on the matter; said statute further requires that the resolution shall be published at least 10 days prior to the hearing, and copy thereof be sent by registered or certified mail to all owners of property subject to assessment as shown on the County tax records.

NOW, THEREFORE, BE IT RESOLVED by the City Council of the City of Charlotte, North Carolina at its regularly assembled meeting of March 28, 1988, that it intends to make storm drainage improvements from Oregon and Boyd Streets to Lakeview Center, said location being more particularly described on a map available for inspection in the City Clerk's office, and hereby calls a public hearing on the matter to be held at 3:00 p.m. on Monday, the 25th of April, 1988 in City Hall. The City Clerk is hereby directed to publish a copy of this Resolution in the Mecklenburg Times at least 10 days preceding the date fixed here for such hearing, as required by N.C.G.S. 160A-223.

Approved as to Form: Henry W. Underhill fr.

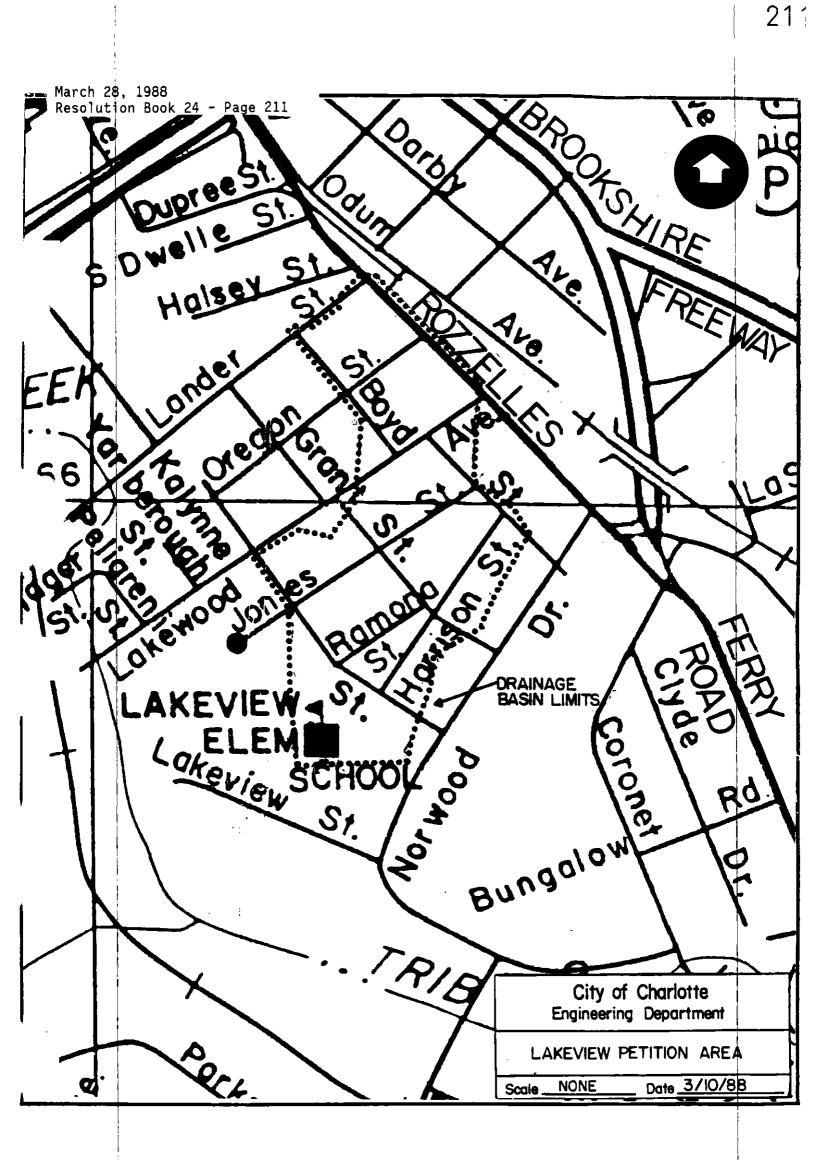
## CERTIFICATION

I, Pat Sharkey, City Clerk of the City of Charlotte, North Carolina, do hereby certify that the foregoing is a true and exact copy of a Resolution adopted by the City Council of the City of Charlotte, North Carolina, in regular session convened on the <u>28th</u> day of <u>March</u>, 1988, the reference having been made in Minute Book <u>90</u>, Page \_\_\_\_\_, and recorded in full in Resolution Book <u>24</u>, Page <u>209</u>.

WITNESS my hand and the corporate seal of the City of Charlotte, North Carolina, this the 29th day of \_\_\_\_\_\_, 1988.

Pat Sharkey, City Clerk

kf



### A RESOLUTION AUTHORIZING THE REFUND OF CERTAIN TAXES

Reference is made to the schedule of "Taxpayers and Refunds Requested" attached to the Docket for consideration of the City Council. On the basis of that schedule, which is incorporated herein, the following facts are found:

1. The City-County Tax Collector has collected certain taxes from the taxpayers set out on the list attached to the Docket.

2. The City Tax Collector has certified that those taxpayers have made proper demand in writing for refund of the amounts set out on the schedule within eight years from the date the amounts were due to be paid.

3. The amounts listed on the schedule were collected through clerical error or by a tax illegally levied and assessed.

NOW, THEREFORE, BE IT RESOLVED by the City Council of the City of Charlotte, North Carolina, in regular session assembled this 10th day of February, 1986, that those taxpayers listed on the schedule of "Taxpayers and Refunds Requested" be refunded in the amounts therein set out and that the schedule and this resolution be spread upon the minutes of this meeting.

Approved as to form:

Harry W. Unserhill

Read, approved and adopted by the City Council of the City of Charlotte, North Carolina, in regular session convened on the <u>28th</u> day of <u>March</u> 19<u>88</u>, the reference having been made in Minute Book <u>90</u> and recorded in full in Resolution Book <u>24</u>, page(s) <u>212-215</u>.

> Pat Sharkey City Clerk

ļ

# TAXPAYERS AND REFUNDS REQUESTED

|                               | TERS AND REFUNDS REQUESTED |              |
|-------------------------------|----------------------------|--------------|
|                               |                            |              |
|                               | AMOUNT OF                  |              |
| NAME                          | REFUND REQUESTED           | REASON       |
| ľ                             |                            |              |
|                               |                            |              |
| Charles Thomas Gamble         | \$ 4.20                    | Clerical     |
| Andrew E. & Alberta Garland   | 78.68                      | Clerical     |
| Lindsey B. and Mary N. Hailey | 140.77                     | Illegal Levy |
| John G. and Nancy E. Hudson   | 63.23                      | Illegal Levy |
| Bennie R. and Linda S. Jones  | 29.10                      | Clerical     |
| Steven B. and Betty E. Leak   | 66.56                      | Clerical     |
| Melvin and Gerri S. Lewis     | 79.87                      | Clerical     |
| Jesse E. and Nancy L. Lippard |                            | Clerical     |
| Jeanette L. Luethye           | 67.75                      | Clerical     |
| Anthony A. and Christa Milne  | 64.30                      | Clerical     |
| John F. Moore                 | 94.30                      | Clerical     |
| Leonard L. Nixon              | 36.91                      | Illegal Levy |
| James T. and Doris Oliphant   | 72.71                      | Clerical     |
| James A. & Virginia Parker    | 28.67                      |              |
|                               |                            | Clerical     |
| Frederick J. & Mary Quick     | 69.64                      | Clerical     |
| Royce Rahe                    | 80.11                      | Clerical     |
| Willie L. Rogers              | 67.77                      | Clerical     |
| Gail M. Rosenfeld             | 28.85                      | Clerical     |
| Mary N. Saunders              | 92.54                      | Clerical     |
| Hal J. & Anne R. Shinn        | 76.04                      | Clerical     |
| R. Naomi Smith                | 76.60                      | Clerical     |
| Carla W. Stafford             | 94.61                      | Clerical     |
| Gameron & Patricia Taylor     | 45.35                      | Clerical     |
| Betty W. Teaque               | 72.14                      | Illegal Levy |
| Michael & Michele Terry-Lloyd | 85.45                      | Clerical     |
| Mikel E. & Anne Tompkins      | 57.71                      | Clerical     |
| Ronald L. Waddle              | 86.01                      | Clerical     |
| Donald W. & Elizabeth White   | 49.18                      | Clerical     |
| Baith Landscaping             | 24.07                      | Clerical     |
| Capital Lease Plan Corp.      | 17.98                      | Clerical     |
| Gen. Electric Credit Auto     | 12.99                      | Clerical     |
| Lease, Inc.                   |                            | 0.00.2002    |
| Ruan Leasing Co.              | 3,633.94                   | Clerical     |
| Charles P. Acord              | 66.11                      | Illegal Levy |
| Dorothy F. Alexander          | 41.47                      | Clerical     |
| Kenneth P. Anderson           | 32.35                      | Clerical     |
|                               | 32.87                      |              |
| Becky H. Bishop               |                            | Clerical     |
| Sharon G. Bolten              | 73.91                      | Clerical     |
| Luck H. Brown                 | 31.04                      | Clerical     |
| Robert A. Brown               | 38.23                      | Clerical     |
| John P. Bryne                 | 126.43                     | Clerical     |
| Thomas A. Coogan              | 32.35                      | Clerical     |
| Thomas A. Coogan              | 46.64                      | Clerical     |
| Edward K. Fleming             | 27.18                      | Clerical     |
| Charles H. Flora, Sr.         | 2.31                       | Clerical     |
| Dewey W. Gant                 | 60.93                      | Clerical     |
| Alberta C. Henderson          | 93.37                      | Clerical     |
|                               |                            |              |

-

,

214

# TAXPAYERS AND REFUNDS REQUESTED

-

|           |   | AMOUNT OF        |              |
|-----------|---|------------------|--------------|
|           | NAME  | REFUND REQUESTED | REASON       |
| ~         | M Delega Ta                                     |                  |              |
|           | . M. Baker, Jr.                                 | \$41.46          | Illegal Levy |
|           | ames A. and Virginia Parker                     | 20.92            | Clerical     |
|           | ames A. and Virginia Parker                     | 21.25            | Clerical     |
|           | ikel E. and Anne Tompkins                       | 57.80            | Clerical     |
|           | haw Color Graphics, Inc.                        | 77.68            | Clerical     |
|           | endell Loran Harris                             | 31.76            | Illegal Levy |
|           | endell Loran Harris                             | 11.20            | Illegal Levy |
|           | endell Loran Harris                             | 14.59            | Illegal Levy |
|           | regory R. George                                | 111.94           | Clerical     |
|           | ames A. and Virginia Parker                     | 21.25            | Clerical     |
|           | ikel E. and Anne Tompkins<br>ick Keffer Pontiac | 54.92            | Clerical     |
|           |   | 41.67            | Illegal Levy |
|           | haw Color Graphics, Inc.                        | 69.92            | Clerical     |
|           | endell Loran Harris                             | 42.53            | Illegal Levy |
|           | endell Loran Harris                             | 10.14            | Illegal Levy |
|           | homas W. and Sandra Cochran                     | 96.52            | Clerical     |
|           | Lonel Crisco                                    | 65.93            | Clerical     |
|           | regory R. George                                | 121.15           | Clerical     |
|           | ichard P. and Loretta Healey                    | 74.23            | Clerical     |
|           | heresa J. Kienle                                | 47.16            | Clerical     |
|           | eanette L. Luethye                              | 60.99            | Clerical     |
|           | mes A. and Virginia Parker                      | 22.91            | Clerical     |
|           | ary Nell Saunders                               | 110.74           | Clerical     |
|           | kel E. and Anne Tompkins                        | 52.96            | Clerical     |
|           | ris E. Warren                                   | 67.38            | Clerical     |
|           | ick Keffer Pontiac                              | 54.36            | Illegal Levy |
| SI        | haw Color Graphics, Inc.                        | 66.56            | Clerical     |
|           | ndell Ioran Harris                              | 10.69            | Illegal Levy |
|           | ndell Loran Harris                              | 27.01            | Illegal Levy |
|           | ndell Loran Harris                              | .84              | Illegal Levy |
|           | vin Lee Alexander                               | 66.00            | Clerical     |
|           | bbie C. and Helen Allen                         | 11.80            | Clerical     |
|           | lliam Warren Atkins                             | 75.41            | Clerical     |
|           | unie H. Banks                                   | 49.49            | Clerical     |
|           | nda M. Bishop                                   | 32.36            | Illegal Levy |
|           | max and Vera Brooks                             | 81.68            | Clerical     |
|           | dney T. and Ann Butz                            | 127.93           | Clerical     |
|           | pero William Calos, Jr.                         | 20.00            | Clerical     |
|           | ndall Joseph Campbell                           | 177.94           | Illegal Levy |
|           | chael J. and Mary W. Castano                    |                  | Clerical     |
|           | omas W. and Sandra Cochran                      | 70.70            | Clerical     |
|           | ter K. & Teresa B. Copses                       | 280.65           | Clerical     |
|           | drew E. Betsy D. Craig                          | 78.36            | Clerical     |
|           | onel Crisco                                     | 57.65            | Clerical     |
|           | n R. and Rebecca H. Dunlap                      | 68.07            | Clerical     |
|           | omas O. and G. Edwards                          | 28.85            | Clerical     |
|           | lliam Lee and Joanne Elman                      | 62.42            | Clerical     |
| <b>F1</b> | ances T. Erhart                                 | 39.94            | Clerical     |
|           |   |                  |              |

# TAXPAYERS AND REFUNDS REQUESTED

| NAME  | AMOUNT OF<br>REFUND REQUESTED   | REASON   |
|---|---|--|
| NAME<br>John V. Hoosan<br>Vernon F. Knox<br>Maryann H. Lail<br>Velma D. Leake<br>Lizzie O. McKenzie<br>Phillip C. Moody<br>Beverly T. Pharr<br>Ricky L. Sheppard<br>Phillip M. Sherrill<br>Leonard J. Sidorski<br>Gregory J. Stone<br>Larry R. Teaque | \$ 46.64<br>39.47<br>31.74<br>140.72<br>60.24<br>60.24<br>2.59<br>80.40<br>68.66<br>74.18<br>84.89<br>32.35 | Clerical<br>Clerical<br>Clerical<br>Clerical<br>Clerical<br>Clerical<br>Clerical<br>Clerical<br>Clerical<br>Clerical<br>Clerical<br>Clerical |
| Ann B. Terry<br>Baxter L. Thomas<br>William A. & Elizabeth White<br>Bruck Enterprises, Inc.<br>Best Western Motel Downtown<br>Cartwright & Assoc.<br>K-Engineering  | 23.86<br>50.85<br>20.00<br>55.68<br>172.39<br>95.30<br>71.28  | Clerical<br>Clerical<br>Clerical<br>Clerical<br>Clerical<br>Clerical<br>Clerical   |

Total

\$ 10,466.27

# A RESOLUTION AUTHORIZING CONDEMNATION PROCEEDINGS FOR THE ACQUISITION OF CERTAIN REAL PROPERTY

WHEREAS, the City Council of The City of Charlotte finds as a fact that it is necessary to acquire certain property as indicated below for the 1987 Annexation Sewer-Oakdale Area 16 Sanitary Sewer; and

WHEREAS, the City has in good faith undertaken to negotiate for the purchase of this property but has been unable to reach an agreement with the owners for the purchase price.

NOW, THEREFORE, BE IT RESOLVED by the City Council of The City of Charlotte, that condemnation proceedings are hereby authorized to be instituted against the property indicated below, under the authority and procedures of the laws of the State of North Carolina:

| <u>Parties in Interest</u>                                     | Property Description   | Appraised Value |
|--|--|-----------------|
| Frances Lorraine<br>Crowford Zimmerman<br>(and spouse, if any) | 11,361.15 s.f., plus<br>temporary construction<br>easement, for Tax Par-<br>cel No. 037-015-42 | \$ 1,000.00     |
| Any Other Parties in<br>Interest                               | (Same)   | (Included)      |

IT IS FURTHER RESOLVED that the appraised value of the property is hereby authorized to be deposited in the Office of the Clerk of Superior Court, Mecklenburg County, North Carolina, together with the filing of the Complaint and Declaration of Taking.

Approved as to form: Henry W. Underhiel ....

#### CERTIFICATION

I, Pat Sharkey , City Clerk of The City of Charlotte, North Carolina, do hereby certify that the foregoing is a true and exact copy of a Resolution adopted by the City Council of The City of Charlotte, North Carolina, in regular session convened on the 28th day of March , 19 88 , and the reference having been made in Minute Book 90 , Page \_\_\_\_\_, and recorded in full in Resolutions Book 24 , Page 216 \_\_\_\_.

WITNESS my hand and the corporate seal of The City of Charlotte, North Carolina, this the <u>29th</u> day of <u>March</u> 1988.

City Clerk

# A RESOLUTION AUTHORIZING CONDEMNATION PROCEEDINGS FOR THE ACQUISITION OF CERTAIN REAL PROPERTY

WHEREAS, the City Council of The City of Charlotte finds as a fact that it is necessary to acquire certain property as indicated below for the McIntyre Creek Outfall Sanitary Sewer Project; and

WHEREAS, the City has in good faith undertaken to negotiate for the purchase of this property but has been unable to reach an agreement with the owners for the purchase price.

NOW, THEREFORE, BE IT RESOLVED by the City Council of The City of Charlotte, that condemnation proceedings are hereby authorized to be instituted against the property indicated below, under the authority and procedures of the laws of the State of North Carolina:

| <u>Parties in Interest</u>               | Property Description   | Appraised Value |
|--|--|-----------------|
| Carolina Water Service,<br>Inc.          | 11,033.55 s.f., plus<br>temporary construction<br>easement, for Tax Par-<br>cel No. 037-137-37 and<br>037-137-38 | \$ 1,850.00     |
| North Carolina National<br>Bank, Trustee | (Same)   | (Included)      |
| Derita Holding, Inc.                     | (Same)   | (Included)      |
| Any Other Parties in<br>Interest         | (Same)   | (Included)      |

IT IS FURTHER RESOLVED that the appraised value of the property is hereby authorized to be deposited in the Office of the Clerk of Superior Court, Mecklenburg County, North Carolina, together with the filing of the Complaint and Declaration of Taking.

Approved as to form: City Attorney

#### CERTIFICATION

I, <u>Pat Sharkey</u>, City Clerk of The City of Charlotte, North Carolina, do hereby certify that the foregoing is a true and exact copy of a Resolution adopted by the City Council of The City of Charlotte, North Carolina, in regular session convened on the <u>28th</u> day of <u>March</u>, 1988, and the reference having been made in Minute Book <u>90</u>, Page \_\_\_\_, and recorded in full in Resolutions Book <u>24</u>, Page <u>217</u>.

WITNESS my hand and the corporate seal of The City of Charlotte, North Carolina, this the <u>29th</u> day of <u>March</u> 1988.

City Clerk