Belmont/Optimist Park Wastewater System Improvements

Community Meeting: January 9, 2020









Agenda/Overview

- Meet key project team members
- Wastewater project overview
- Stormwater and streetscape projects overview
- Breakout groups and discussion



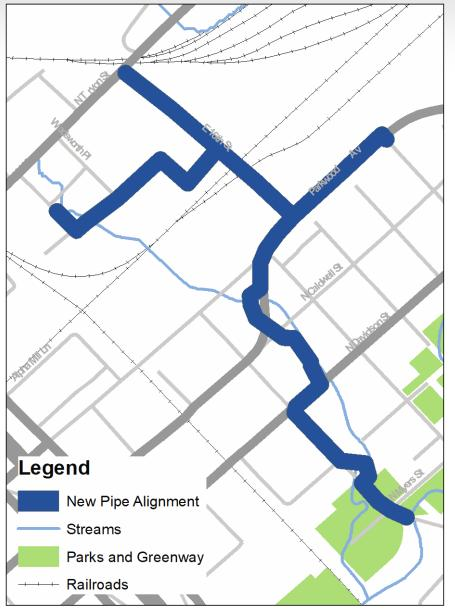


Why are Improvements Needed?

- Improve the wastewater system worn by age, high use, and natural and man-made obstructions.
- Increase wastewater capacity to meet future needs.
- Reduce the risk of sewer overflows.



Belmont & Optimist Park Neighborhood Wastewater Pipe Project





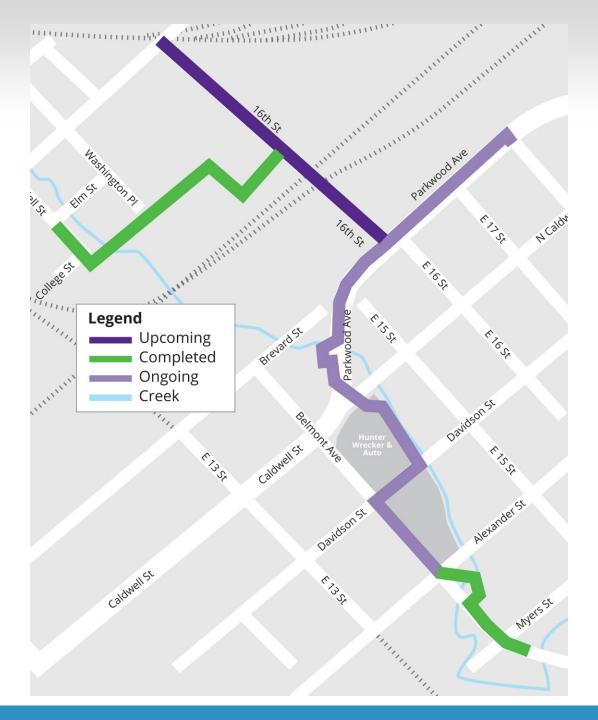




What Has Been Done So Far?

- Pipe installation and restoration along Belmont Ave. from Myers St. to Alexander St.
- Tunneling along Hunter Wrecker & Auto property and under N. Davidson St.
- Pipe installation from E. Liddell St. to E. 16th St., parallel to the railroad
- Pipe installation along Parkwood Ave.











Ongoing and Upcoming Work

- Complete tunneling and pipe installation on Hunter Wrecker & Auto and under N. Davidson St. (expected completion spring 2020)
- Complete Parkwood Ave. pipe installation and restoration (spring 2020)
- E. 16th St. between Parkwood Ave. and N. Tryon pipe installation and restoration *(end of 2020)*





E. 16th Street: Construction Activities

- Moving equipment on site
- Pipe delivery and storage
- Establishing a safe work zone
- Trench digging, placing pipe and back filling
- Blasting (if needed)
- Construction traffic in easements
- Pipe installation is estimated to be complete by the end of 2020











Communications

- Your contact
 - Matt Bedford, Charlotte Water,
 mbedford@charlottenc.gov, 704-336-1009
- Mailers
- Website: CharlotteWater.org, click on "construction projects"





Storm Water Services

Project Characteristics

- Drainage area = 120 acres
- System age = 50+ years
- Replace system with 1,500 feet of 8'x10' to 10'x12' RCBC



Stormwater concerns to be addressed

- Undersized pipes
- Street and structure flooding
- Deteriorating and failing infrastructure





16th Street Streetscape

Project Purpose



To provide enhancements for pedestrians and cyclists to enjoy, such as sidewalk improvements, the addition of bike lanes and street lighting



To provide an improved connection across the railroad/light rail tracks and to the Blue Line Extension





16th Street Streetscape

Improvements





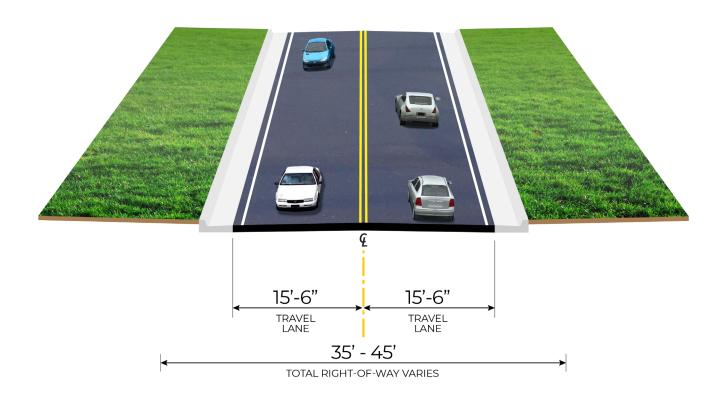


- New bike lanes in both directions
- New sidewalk with a planting strip for trees
- Addition of pedestrian lighting
- Improvement of street lighting
- Realignment of portion of 16th St between the light rail tracks and Parkwood Ave (completed)





16th St Existing Typical Section







16th St Proposed Typical Section

