









Agenda

- 1. Welcome & Introductions
- 2. Project History
- 3. What's Changed
- 4. Project Benefits
- 5. Current Design Phase
- 6. Q&A





WELCOME & INTRODUCTIONS



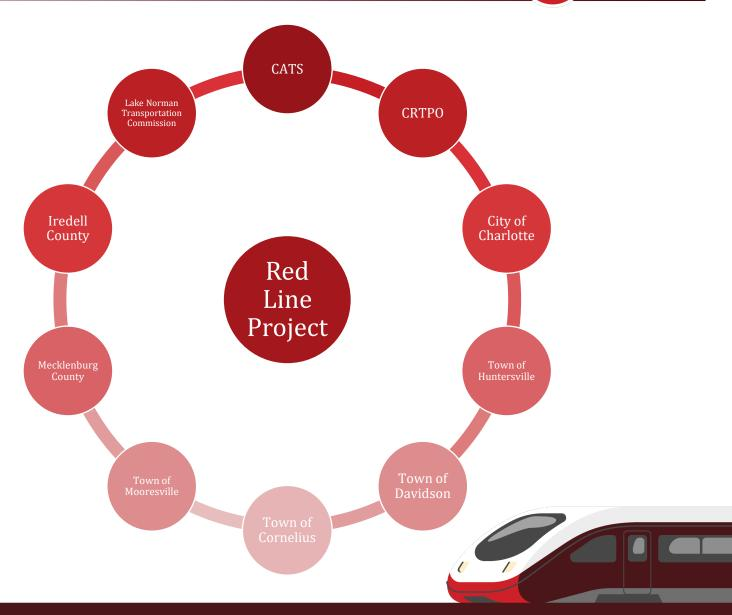




Who's at the table

Technical Planning Team:

- CATS
- CRTPO
- Charlotte
- Huntersville
- Cornelius
- Davidson
- Mooresville
- Iredell County
- Mecklenburg County
- Lake Norman Transportation Commission





PROJECT HISTORY





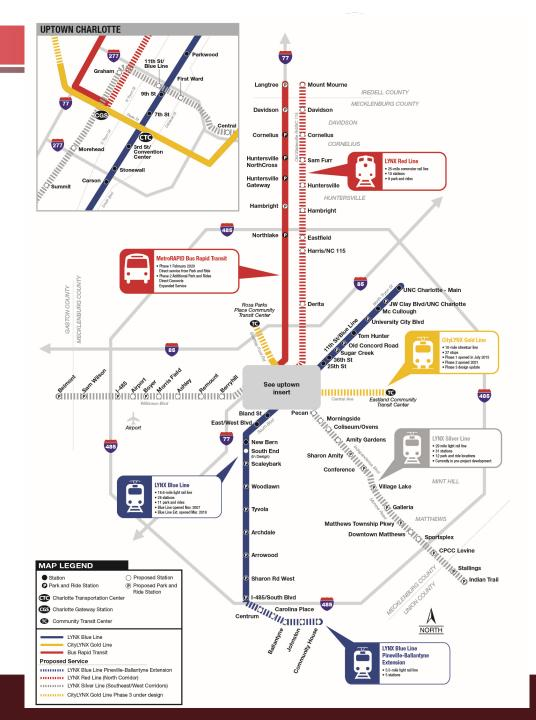
Transit System Plan

Operating

- Blue Line Light Rail 2007
- Gold Line Phase 1 2015
- Blue Line Extension 2018
- North Corridor Bus Rapid Transit 2020
- Gold Line Phase 2 2021

Under Design

- Red Line Commuter Rail
- Silver Line Light Rail
- Gold Line Phase 3







Original Design

- 25 Miles of track
- 10 Stations:
 - Mount Mourne
 - Davidson
 - Cornelius
 - Sam Furr
 - Huntersville
 - Hambright
 - Eastfield
 - Harris/NC 115
 - Derita
 - Charlotte
- Frequency:
 - 16-28 daily trains
 - 30-minute headway during peak
 - Hourly service off-peak















What is the "O" Line?

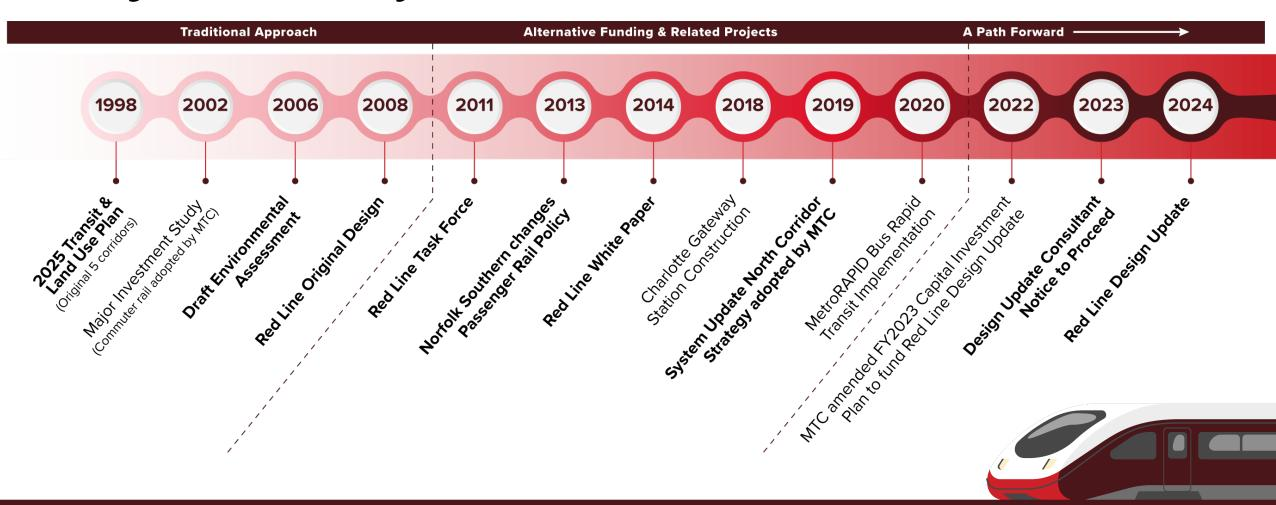
- The Norfolk Southern (NS) "O" Line is a single-track rail line that runs through Charlotte, Huntersville, Cornelius, Davidson, and Mooresville.
- Currently used for low-volume freight with local customers.







Project History Timeline







2019 System Plan Update

North Corridor Recommendations

Short Term

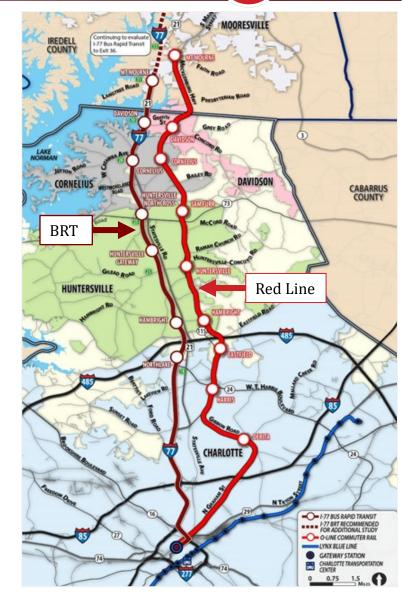
- Village Rider and Express bus stop amenity improvements
- Continued express lane bus service improvements

Medium Term

- Implementation of an I-77 Bus Rapid Transit service from Charlotte Gateway Station to Mooresville to include:
 - All day service including nights and weekends
 - Additional park and rides and express lane direct connects
 - Integrated BRT stations into mixed use developments that also incorporate emerging mobility technologies for first/last mile.

Long Term

 Continue dialogue with Norfolk Southern on use of the "O" Line corridor for a Rapid Transit project



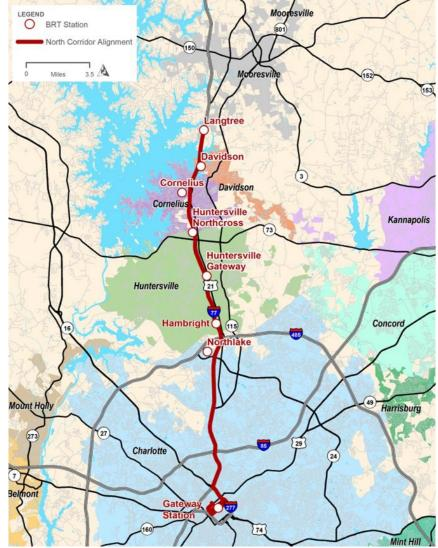




Bus Rapid Transit (BRT) Implementation

- New MetroRapid BRT Express Service in 2020
- BRT Improvement Study completed in 2022
 - Park and Rides
 - Direct Connects and access improvements
- Hambright Park and Ride currently in design, planned for construction in 2025









The Path Forward

Local Process

Transportation System Plan

- Mobility package for rail, roads, buses and bikes
- Request additional funding for **Mecklenburg County**
- Coordinate through Local and State officials

Federal Transit Administration Grant Process

Project Development

- Approximately 2 years
- **Enter Federal Process**
- Continue Design to 65%

Construction

Approximately 3-6 years



Design Update

- Approximately 15 months
- Uptown alignment analysis
- Confirm station locations
- Update operations plan
- Update cost estimate

30% Design & NEPA Process

- Approximately 2 years
- **Environmental Document**
- Preliminary Design

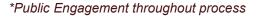


Project Engineering

- Approximately 1-3 years
- Complete Design
- **Acquire Property**
- Federal Funding Agreement









WHAT'S CHANGED









Why Now?

2013

Norfolk Southern passed a new passenger rail policy. Under the new policy's requirements, the Red Line was not feasible.

2023

Norfolk Southern and the City of Charlotte entered good faith discussions about whether a potential transaction of the "O" Line is reasonable at this time.

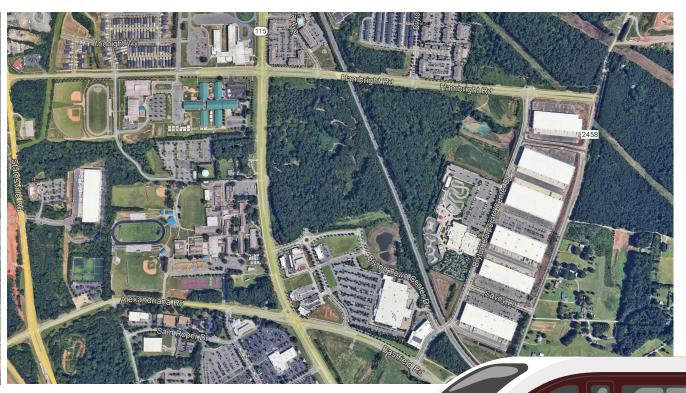




Station Area Land Use

Hambright Station Area (Bryton Development)





2009 2023





New Development

Camp North End

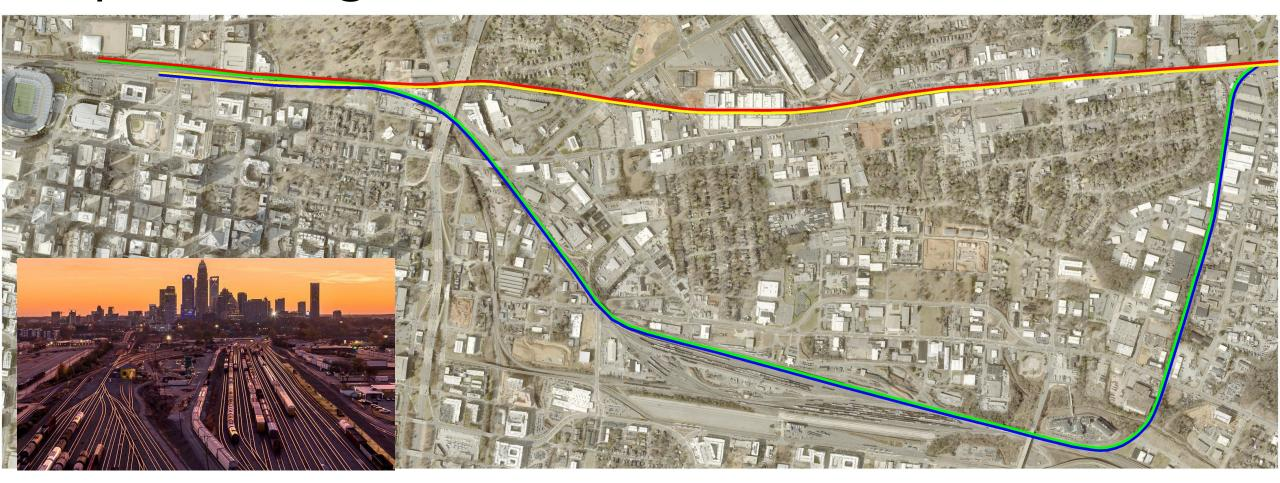








Uptown Alignment








Charlotte Gateway Station

- Connections to Gold Line, Silver Line, Red Line, Amtrak, Greyhound, local and express buses, and taxi/rideshare
- Access to entertainment and sports venues
- Phase 1 Infrastructure
 - Construction completed in October 2022.
- Phase 2 Master Developer
 - Transit hub, residential, commercial, retail, and transportation infrastructure.





PROJECT BENEFITS







Project Benefits

- Provides a direct transit service between Charlotte, Huntersville, Cornelius and Davidson, extending to Mount Mourne in Iredell County.
- Drives economic development along the route.
- Stations will offer park and ride, mobility hubs and first/last mile connections and maximized with Transit Oriented Development.
- Provides the opportunity for expansion into Iredell County serving key destinations like Lowes Headquarters.
- Allows commuters to comfortably work while travelling.







The Pre-77 Commuter Corridor

"Train used to be the way to get to Charlotte. My late grandma took it during the 40's"

Winston-Salem	Nos.	TIME TABLE NO. 56 In effect April 24, 1938 STATIONS Lv.	Minimum Time in min. bet'n Stations		FIRST CLASS				THIRD CLASS			
	Station 1				1 Daily	13 Daily	21 Daily	Mixed 15 Daily	59 Daily	65 Mon.Wed.Fri.	69 Ex. Sun.	53 Daily
	Dall		1	(lieC	A.M.	A.M.	P.M.	P.M.	A.M.	A.M.	A.M.	P.M.
55.0	O 29	WY MOORESVILLE JCT	6	10	10 38 12	MOLTATE	3 22	6 55	2 5052		12 45	1 15
55.8	0 28	MOORESVILLE N)		s10 42		s 3 25	a 7 00	2 55	14	2 0422	1 2052
59.5	O 25	MOUNT MOURNE	5	8	f10 47		f 3 30	f 7 05	3 07		2 12	A.M.
32.6	0 22	W DAVIDSOND)	6	s10 52		s 3 35	. 7 10	3 15	1 61	2 25	
64.0	0 21	CORNELIUSD	8	10	s10 55		s 3 38	s 7 13	3 18		2 35	
66.7	0 18	CALDWELL	···:		f10 59 ⁶⁸		f 3 42	f 7 17	3 24		2 45	
69.4	0 15	HUNTERSVILLED			s11 03		s 3 46	s 7 21	3 30		2 55	
74.5	0 10	CROFT	6	10	f11 10		f 3 53	1 7 28	3 40		3 10	
78.9	0 5	DERITA		9	f11 17		f 3 59	f 7 34	3 49		3 20	S
81.5		ATANDO JCT	4	6	11 23		4 05	7 40	3 55		3 30	
		WC AIR LINE JCTN							4 05		3 40	
83.5		S.A.L.R.R. CROSS	4		11 29		4 10	7 45				
84.3	380	W CHARLOTTE N (Trade St.)Ar.			11 35 A.M.	A.M.	4 15 P.M.	7 504 P.M.	Ä.M.	A.M.	P.M.	'A.M.
		1	-		Daily	Daily 13	Daily 21	Daily 15	Daily 59	Mon.Wed. Fri.	Ex. Sun. 69	Daily 53







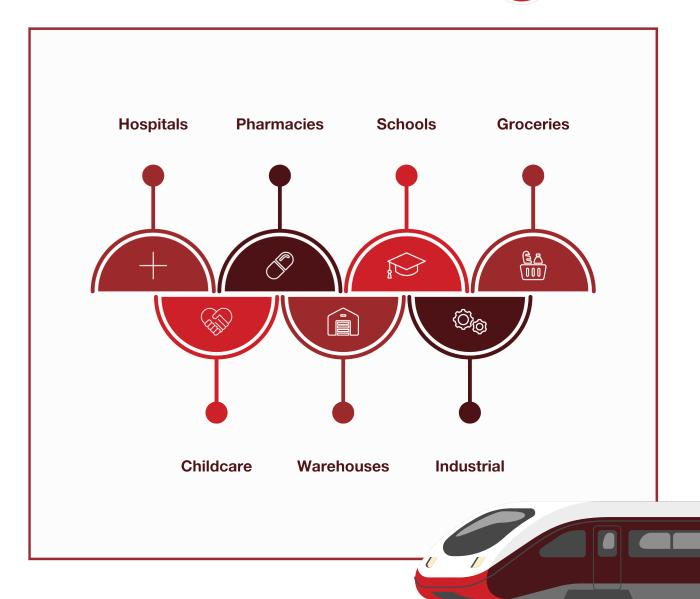
The Post-Pandemic Commuter Corridor

Get essential employees to work, affordably:

- Hospitals
- Pharmacies
- Schools
- Groceries
- Childcare
- Warehouses
- Industrial

Get remote workers to leisure and education:

- Central Piedmont Community College, Davidson College, Johnson C. Smith, Johnson & Wales
- Sports
- Music and Events
- Museums
- Dining and Retail







Regional Mobility Network

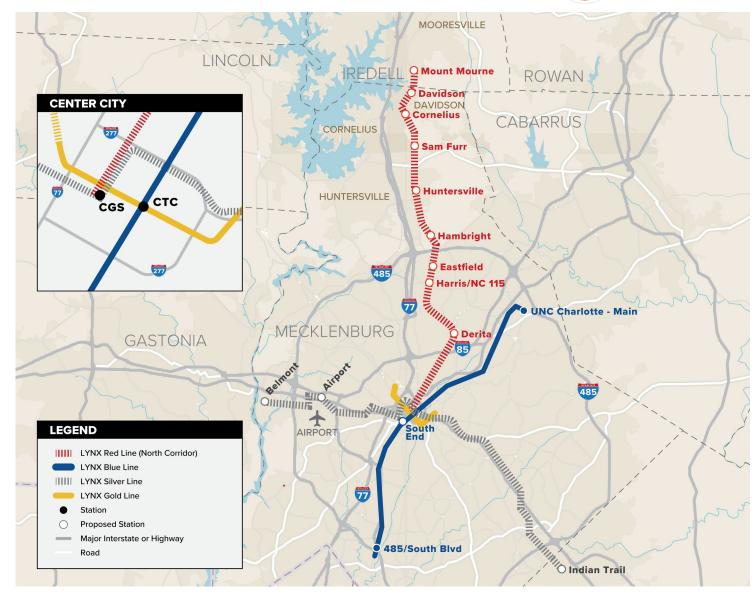
Transit Journey to the Airport:

- Red Line to Charlotte Gateway Station (CGS)
- Walk to the Silver Line platform in CGS

Transit Journey to UNCC or South End:

- Red Line to CGS
- Walk to Gold Line and take it to Charlotte Transportation Center (CTC), or walk to CTC
- Get on Blue Line at CTC







Transportation Equity

Benefits to the community:

- Increase upward mobility
- Stimulate the economy
- Improve access to higher education
- Improve access to healthcare and groceries



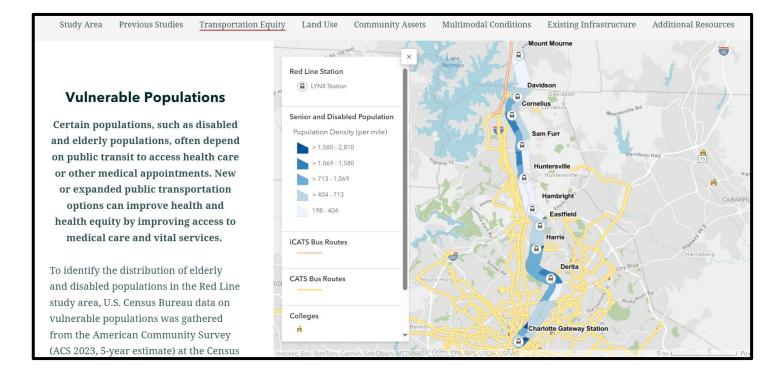




Transportation Equity

Looks at regional trends and metrics to inform study recommendations and ensure that the Red Line is accessible to those who need it most:

- Limited access to vehicles and reliance on public transit
- Disabled, Senior, and Vulnerable populations with limited transportation access to healthcare



Areas with high projections for future population and employment growth



10 April 2024

05

CURRENT DESIGN PHASE







Project Scope



Updated design and Uptown alignment



Station Locations



Cost Estimate



Public Involvement and Stakeholder Coordination



Vehicle Maintenance Facility



Vehicle Technology



Service Frequency




15% Design by Early-2025







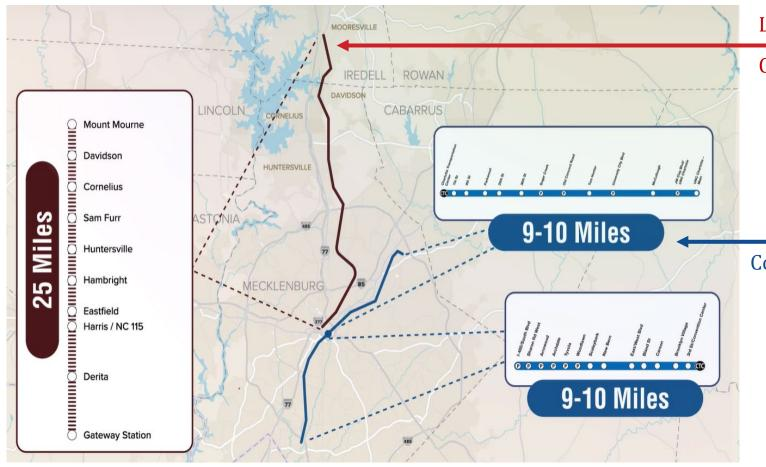


Scan the QR Code to watch video

Or go to Project Resources at charlottenc.gov/CATS/Red-Line







Longer Distance

Connects Suburbs

Shorter Distance

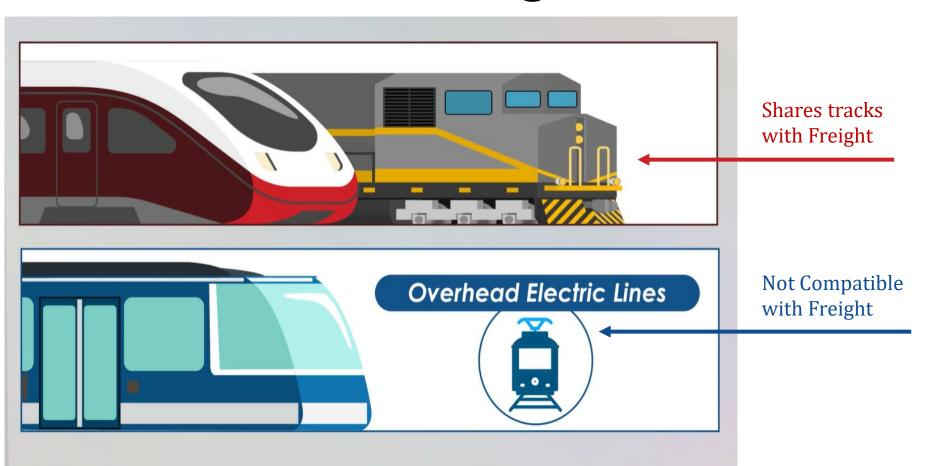
Connects Neighborhoods

Scan the QR Code to watch video



Or go to Project Resources at charlottenc.gov/CATS/Red-Line





Scan the QR Code to watch video Or go to Project Resources at charlottenc.gov/CATS/Red-Line









More Seating



More Standing

Scan the QR Code to watch video Or go to Project Resources at charlottenc.gov/CATS/Red-Line















Mobility Hubs

- Designated spaces to connect residents with several transit options for first/last mile connections
- Transit options can include express and local bus services, rail service, park and rides, rideshare, electric scooters and bikes, and access to sidewalks and greenways
- Amenities can include Electric Vehicle (EV) charging stations, wifi, bike racks and greenspaces.
- Collaborating with the <u>Seam Trail</u>







Vehicle Technology

An early decision point is to select the most appropriate vehicle type:



Locomotive with coaches traditional train engine pulling coach cars



Multiple unit trainset

each car has its own engine and can run independently or connected

Evaluation factors:

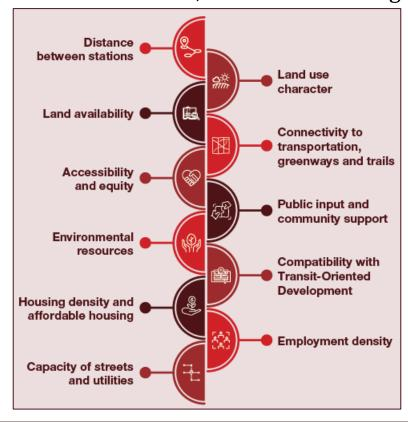
- Ridership
- Service frequency and trip times
- Emission requirements
- Station quantity, spacing, and platforms
- Signaling
- Track type, class and limits
- Bridge limits and vehicle clearances
- Compatible with freight traffic
- Fuel type (diesel, biodiesel, electric battery or hydrogen)





Station Location Evaluation

The previously identified station locations are being re-evaluated. In collaboration with the Towns, we are considering:



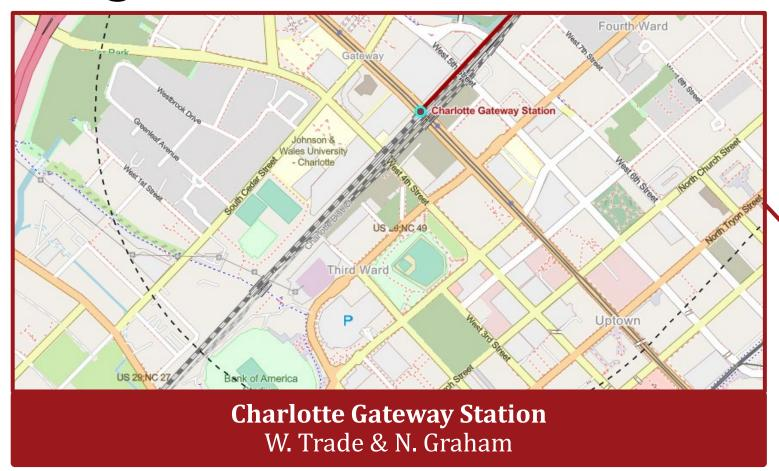


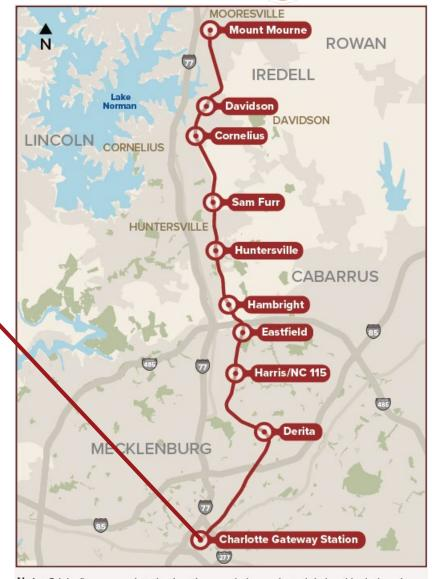
Note: Originally proposed station locations are being evaluated during this design phase.





Original Station Locations:

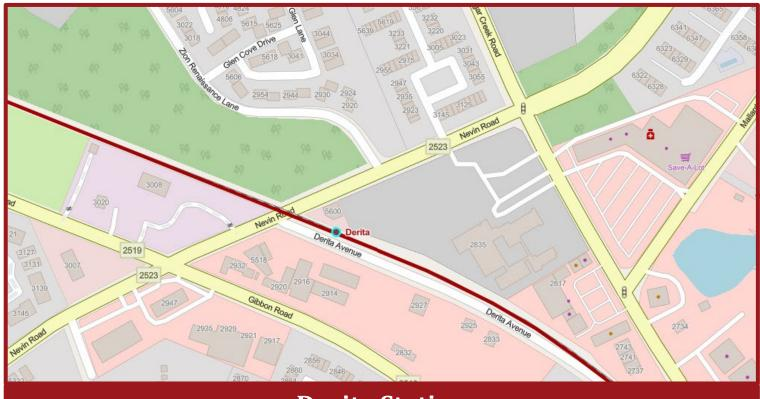




Note: Originally proposed station locations are being evaluated during this design phase.

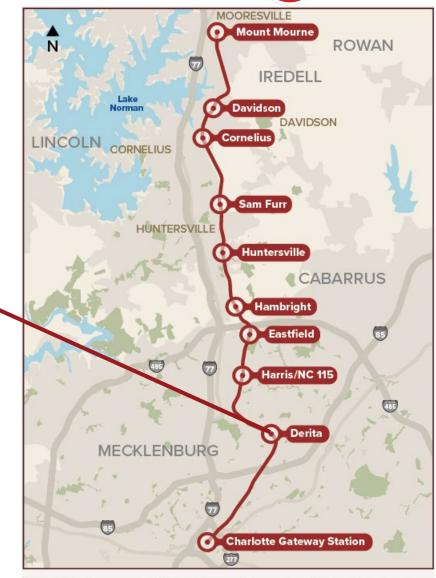






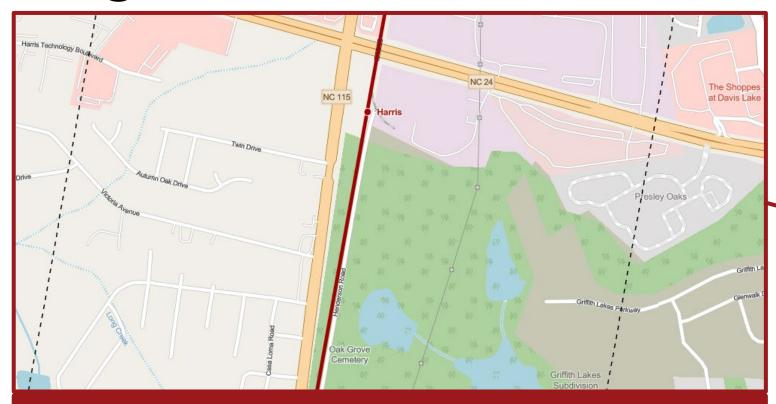
Derita Station

Derita Avenue & Nevin Road (Near West Sugar Creek Road)

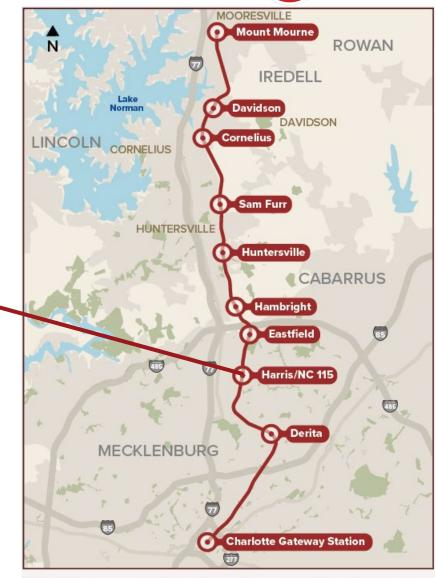






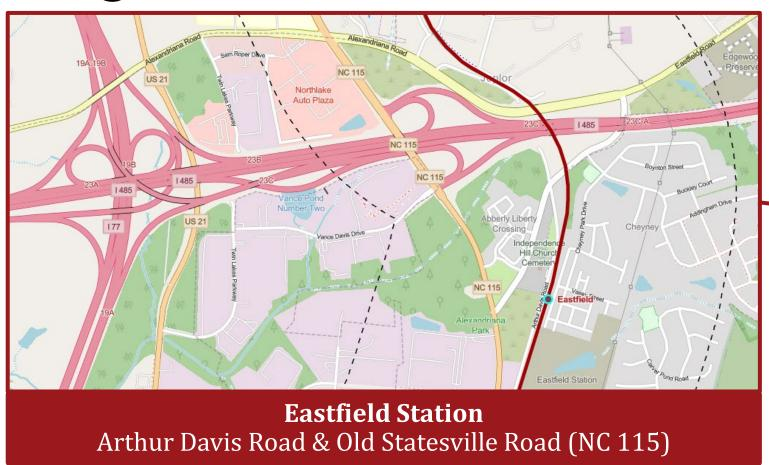


Harris/NC 115 Station
West W.T. Harris Avenue & Old Statesville Road (NC 115)





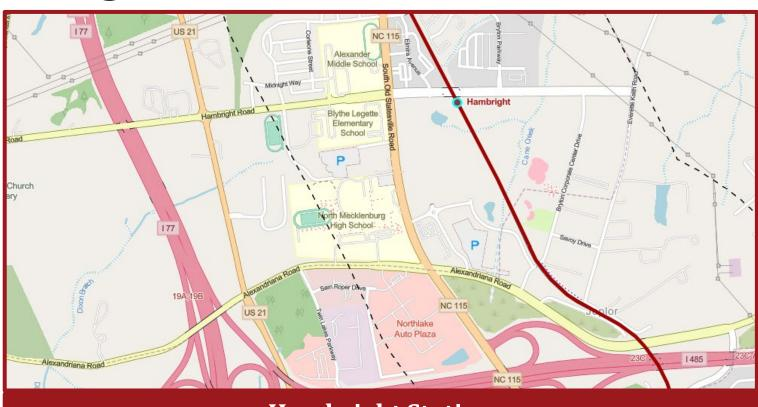










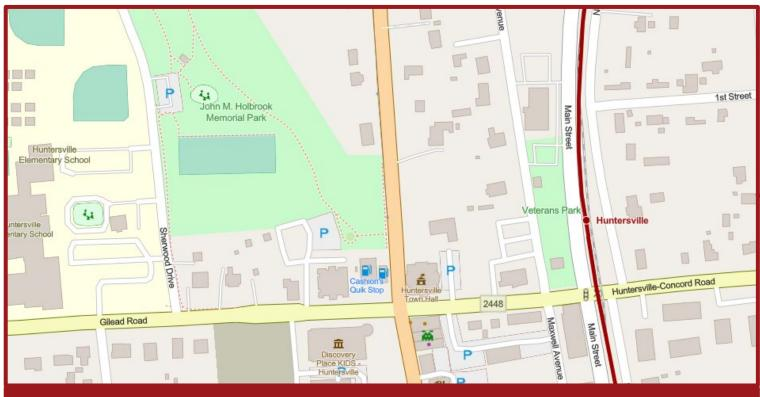


Hambright Station
Hambright Road & Old Statesville Road (NC 115)







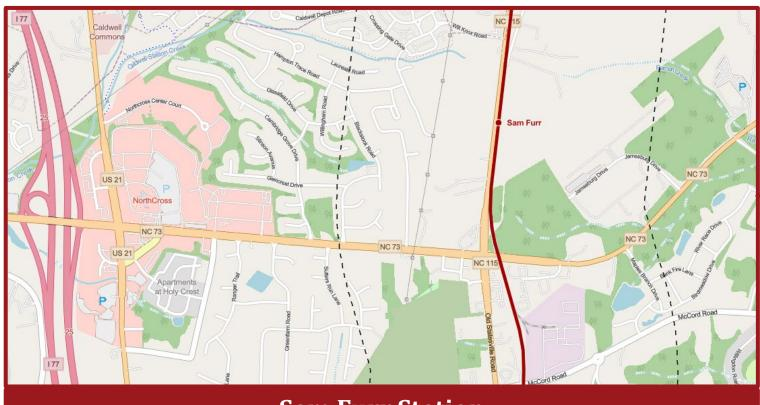


Huntersville Station
Hambright Road & Old Statesville Road (NC 115)







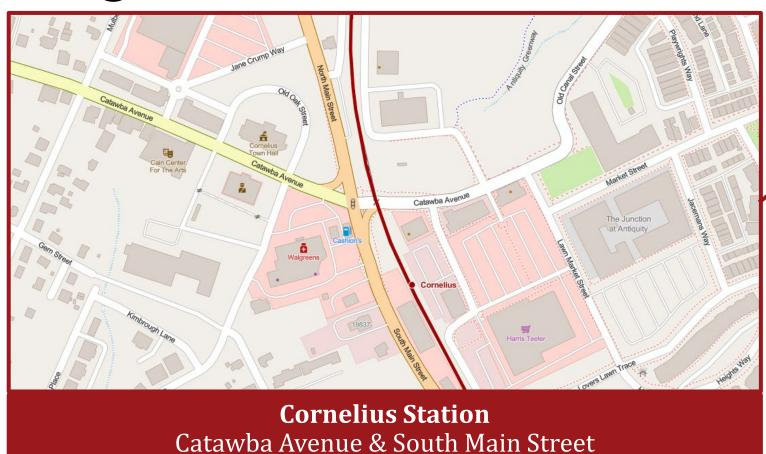


Sam Furr Station
Sam Furr Road & Old Statesville Road (NC 115)





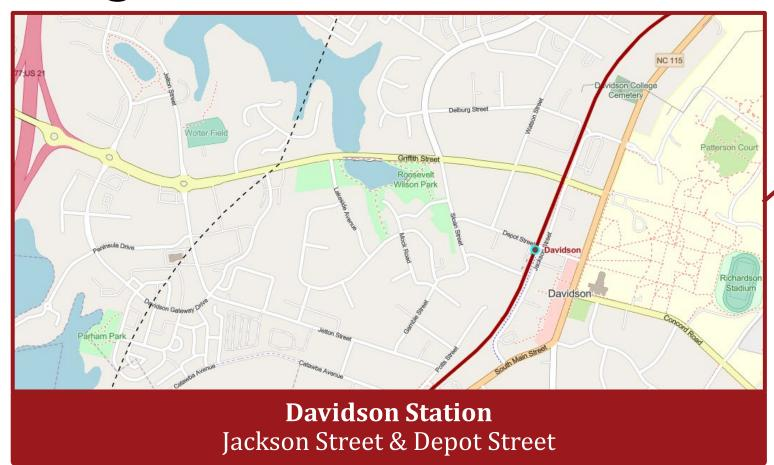








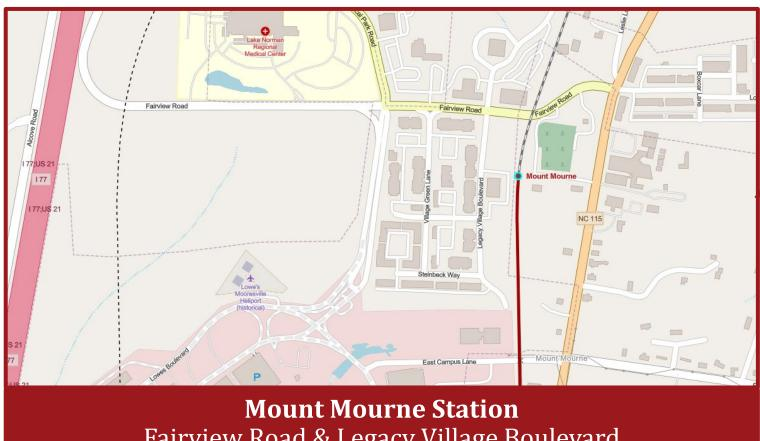












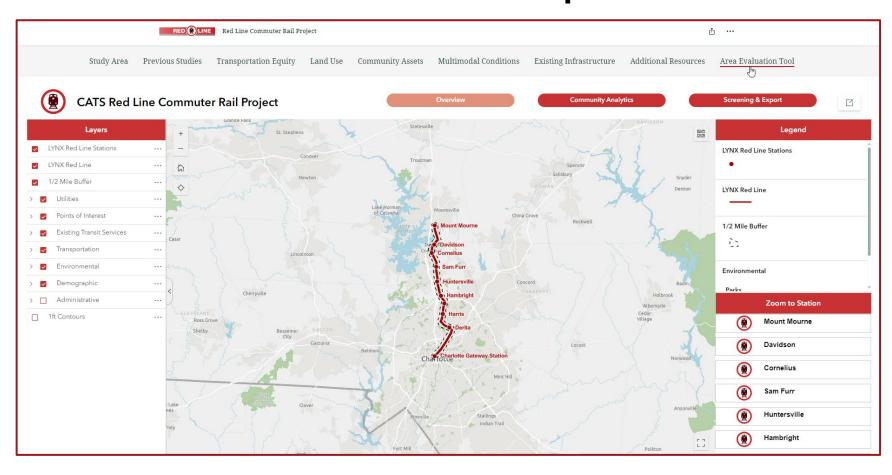
Fairview Road & Legacy Village Boulevard







Virtual Interactive Map



Scan the QR Code to view map



Or go to Project Resources at charlottenc.gov/CATS/Red-Line

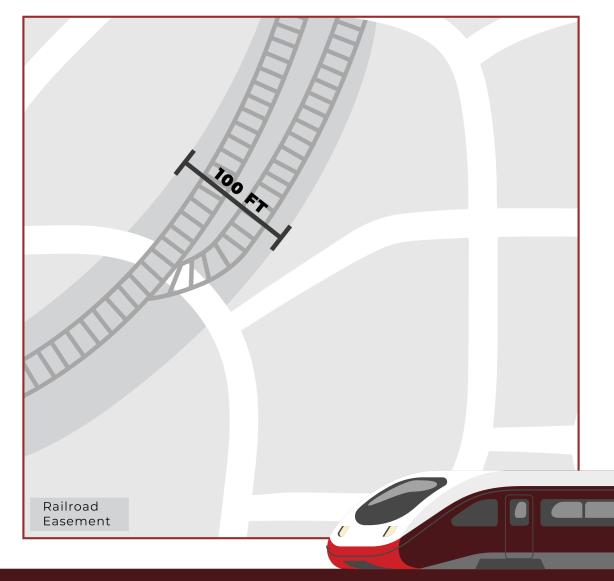






Tracks and Right of Way

- Norfolk Southern has a 100-foot wide railroad easement from Charlotte to Mooresville.
- Currently a single-track line with existing areas of double track for passing sidings.
- The tracks would be upgraded for the commuter rail service.
- Collaborating with Norfolk Southern on where additional passing sidings would be needed to maintain freight service to local customers and to improve commuter rail service.







Grade Crossings

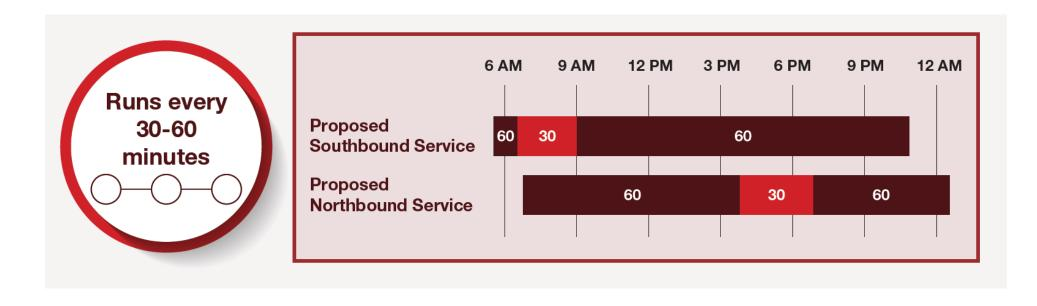
- Project Team is assessing grade crossings to see what's changed.
- Grade crossing protections will be evaluated with the stakeholders and railroad.
- At a minimum protection for public road crossings will include gates and flashing lights.







Proposed Service Frequency



- Peak times for 30-minute service
- Off-peak times for 60-minute service
- Weekend Service and Special Events

- About 42 Trips per day (21 in each direction)
- About 45 Minutes from Mount Mourne to Charlotte Gateway Station





Vehicle Maintenance Facility (VMF)

- Assessing locations throughout corridor because the original location is no longer feasible.
- Typically, VMFs are located closer to the end of lines but can be sited anywhere along the route.
- Incorporate building design into existing community character.







Get Involved!

Submit Comments and Questions:

RedLine@publicinput.com

855-925-2801; Project Code 1752

Charlotte Area Transit System C/O Mr. Brian Nadolny 600 E. 4th St., 14th Floor Charlotte, NC 28202



Subscribe & take our Community Survey:
PublicInput.com/RedLine

06

Q&A



Get Involved!

Submit Comments and Questions:

RedLine@publicinput.com

855-925-2801; Project Code 1752

Charlotte Area Transit System C/O Mr. Brian Nadolny 600 E. 4th St., 14th Floor Charlotte, NC 28202



Subscribe & take our Community Survey:
PublicInput.com/RedLine